## **Equity Considerations**

-BRT

-Transit Network Redesign

TPPB 2021-11-15





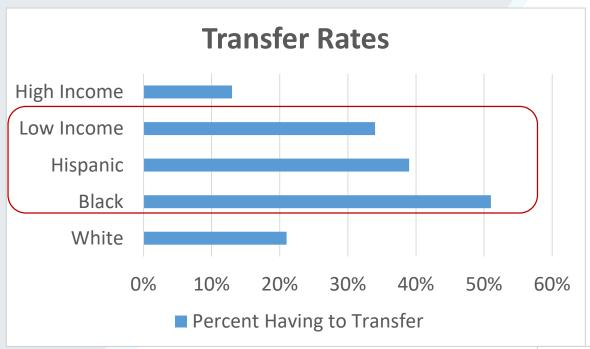


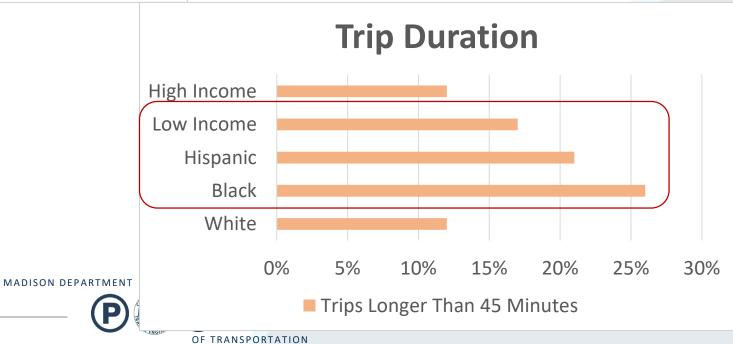
## Existing Metro Network











#### The limitations of the network fall hardest on outlying low-income areas...

There are two kinds of poverty that are most prevalent in Madison:

- Students in poverty. Because it's hard to work and outlying full-time, college and university students often have low incomes. But statistically, most students will go on to lead mid- to high-income lives. Reflecting the broader situation, they tend to be mostly White, with a substantial Asian minority.
- Generational poverty. People born in lowincome or low-wealth households are more likely to experience low incomes for much of their lives. Although people of all races and ethnicities experience generational poverty, it is statistically more prevalent among Black and Latino people, as well as certain Asian groups such as the Hmong.

Students in poverty tend to live in areas well served by transit. They are heavily concentrated within 2 miles of the University of Wisconsin.

In contrast, people who experience generational poverty are much more likely to live outside central Madison, such as on the South and North Side, pockets of the northeast, and in areas south of the Beltline. They are concentrated in the areas where transit provides the least access to the city.

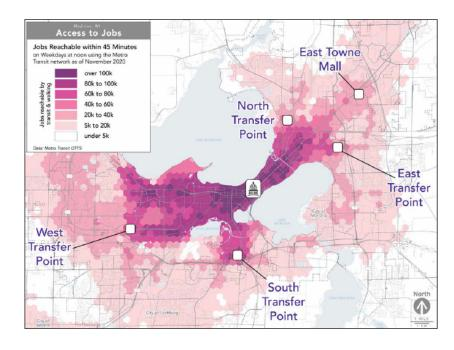
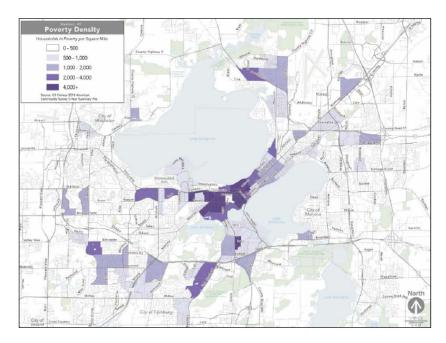
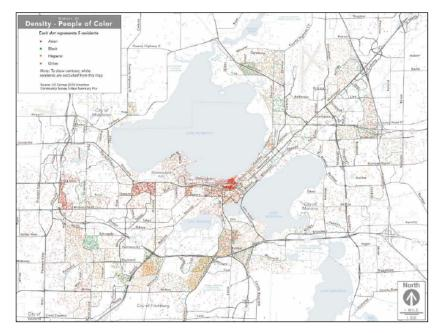


Figure 52: (Top Left) Map of jobs accessible in 45 minutes or less by transit and walking, on a weekday at noon.

Figure 53: (Top Right) Map of density of people in poverty in different parts of Madison.

Figure 54: (Bottom Right) Map showing density of people of color in different parts of Madison.





# BRT vs. Network Redesign





### **Separate Efforts**



Local routes being converted to BRT

## Network Redesign

#### Routes could:

- Stay the same
- Ridership network
- Coverage network
- Blend

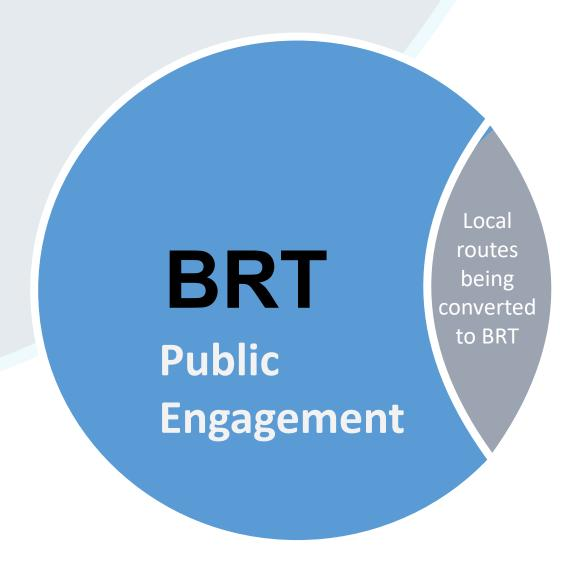
2013-present DISON DEPARTMENT

2021 to 2023









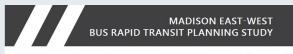
2013-present







## Phase 1 BRT Engagement





Public Engagement Final Summary Report November 8, 2019

> Prepared for: City of Madison Department of Transportation

> > Prepared by: Urban Assets, LLC

5,071
RESPONSES TO SURVEYS 1 & 2

262
LISTSERV
SIGN-UPS ON
WEBSITE

2,030
PROJECT
LISTSERV
CONTACTS

15 SMALL GROUP MEETINGS

5 PUBLIC MEETINGS 9 MOBILE ENGAGEMENT STATIONS



## **BRT Mobile Engagement Stations**

- » January 24, 2019: Warner Park Community Center
- » January 27, 2019: Mount Zion Baptist Church, after Sunday service
- » February 6, 2019: Mount Zion Baptist Church, after evening bible study
- » June 5, 2019: Centro Hispano Mercadito
- » June 8, 2019: Dane County Farmers Market
- » June 12, 2019: East and West Transfer Points
- » June 15, 2019: Elver Park Farmers Market
- » October 10, 2019: UW-Madison





248 total interactions50 intercept interviews38 surveys taken29 listserv sign-ups

N DEPARTMENT







### **BRT Intercept Surveys**

December 2019. 55 surveys, 25 of those were identified as "persons of color".

- Transfers The number of riders transferring was more numerous than anticipated, tending towards persons of color, low income, and the elderly.
- Location of transfers The location of transfers (e.g. different alighting and boarding locations) was a concern, particularly for those with mobility concerns who strongly opposed having transfers be one block away.
- In regards to the Outer Loop for transfers, there were greater concerns expressed by those with mobility concerns as the Outer Loops is hillier and harder to walk on.



### **BRT Intercept Surveys**


- Shelters Shelters with walls were important to most of those interviewed. Since the interviews were conducted in the winter, having a wind block was a commonly expressed desire. Some wished that the walls would meet the ground.
- Detours Most respondents did not feel the detours were much of a problem. Some had missed a bus because of a detour, but they considered it an infrequent event (e.g. once every couple of years.)

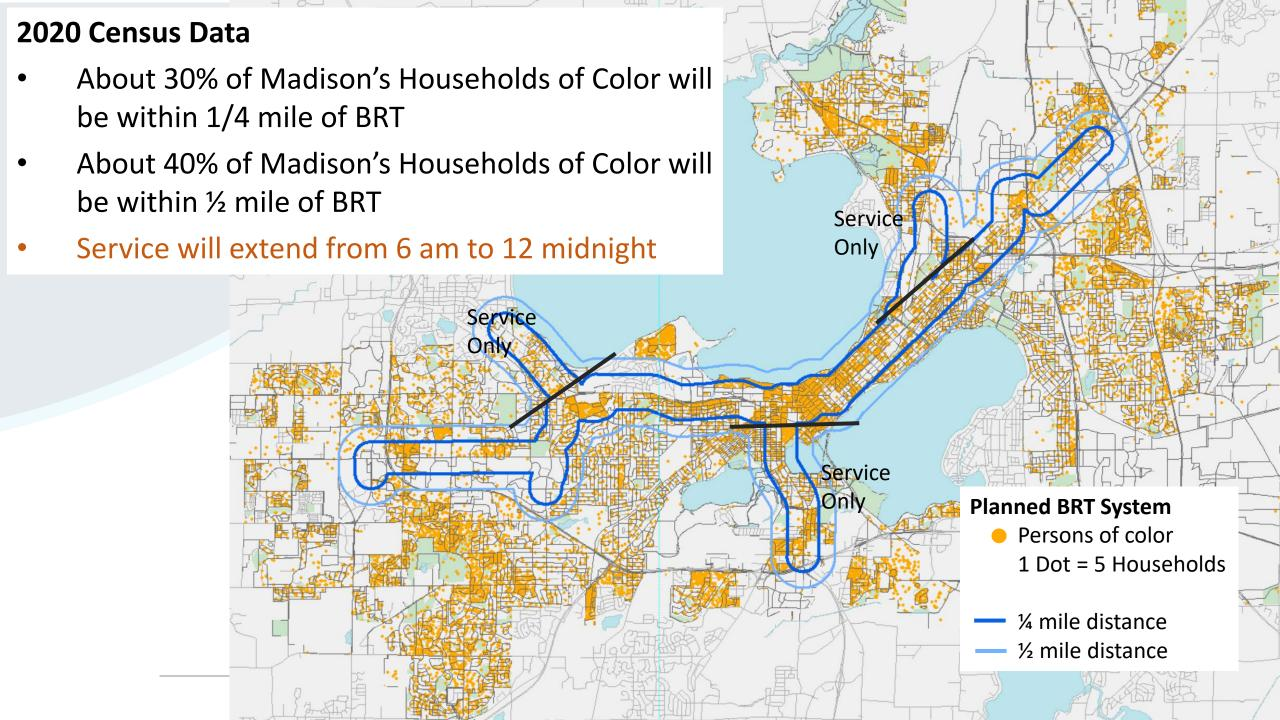




### **BRT Intercept Surveys**

 Safety – Safety was not a large concern for men who were interviewed. Conversely, for women it was a very high concern. Factors that made women feel safe included lighting and the amount of pedestrian traffic. Motor vehicle traffic contributed less to the feeling of safety. One woman expressed safety concerns on the outer loop, corresponding to problems that are occurring on the top of State Street.





## **Separate Efforts**

Local routes being converted to BRT

## Network Redesign

#### Routes could:

- Stay the same
- Ridership network
- Coverage network
- Blend

2021 to 2023







### **Transit Network Redesign Public Engagement**

#### Phase I – Choices Activities

- 1. Public survey (English & Spanish) distributed through a variety of online and in-person efforts from March 2 to June 25, 2021. Over 2,800 responses received and analyzed
- 2. Small group meetings
  - 1. Madison Area Bus Advocates
  - 2. Specialized Transportation Commission
  - 3. UW Hospital
  - 4. Bayview Community
  - 5. Latino Academy
  - 6. Sun Prairie Neighborhood Navigators
- 3. Tabling and intercept interviews at community events and a variety of locations
  - 1. Wash and Tune-Up Event (Madison Bikes) Brittingham Park
  - 2. Summer Concert Series Olbrich Gardens
  - 3. Juneteenth Celebration Penn Park
  - 4. Food pantry Catholic Multicultural Center
  - 5. Luna's Groceries
  - 6. North Transfer Point
  - 7. East Transfer Point (2)
  - 8. UW Memorial Union
- 4. Transit choices public information meeting held virtually on March 3, 2021.









### **Transit Network Redesign Public Engagement**

#### Phase II – Alternatives Activities

- 1. Public survey (English & Spanish) distributed through a variety of online and in-person efforts from August 1 to September 15, 2021. Over 3,000 responses received and analyzed.
- 2. Small group meetings:
  - 1. Catholic Multicultural Center
  - 2. Badger Rock
  - 3. UW Hospital
  - 4. Madison Area Bus Advocates
  - 5. ASM UW Student Transportation Committee
  - 6. Access to Independence
  - 7. DMI Transportation Committee
  - 8. Northside Neighbors
  - 9. Crawford Marlborourgh Nakoma Neighborhood Association
    - a. Focus group
    - b. Annual meeting
  - 10. Joint City/UW Planning Committee
- 3. Tabling and intercept interviews at community events and a variety of locations:
  - 1. All Transfer Points
  - 2. Olbrich Gardens Summer Concert Series
  - 3. Foward FC Breese Stevens
  - 4. Neighborhood Resource Teams Lift Leopold Event (2)
  - 5. Capitol Square
- 4. Transit alternatives public information meeting held virtually on September 23rd, 2021

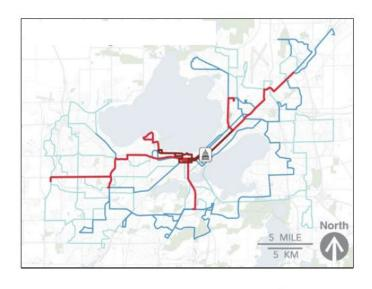




### Ridership Alternative

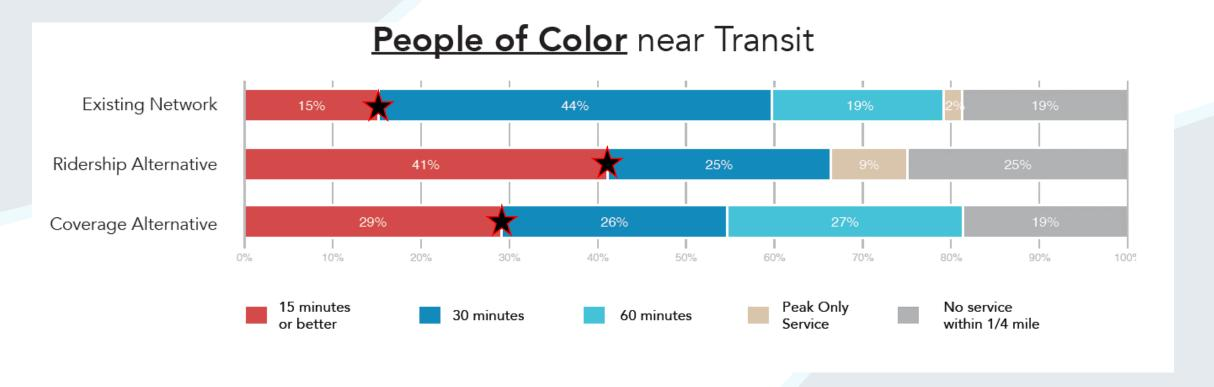


### Coverage Alternative



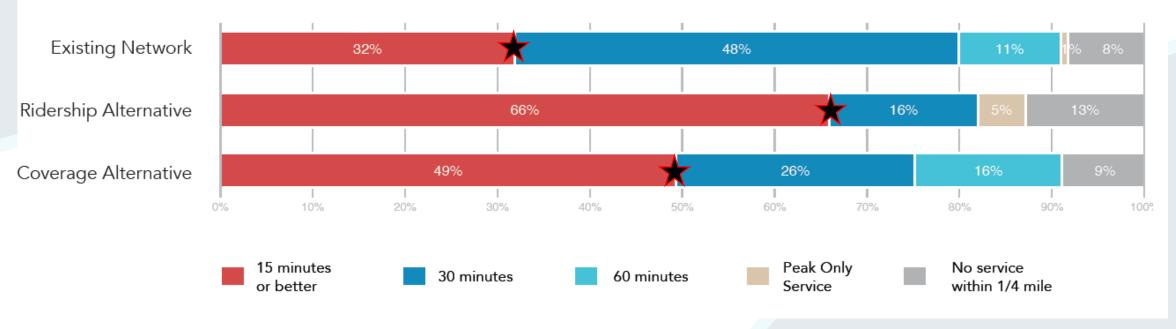


## More people of **color** will be near frequency transit with the two alternatives being investigated



## More people with **low income** will be near high frequency transit with the two alternatives being investigated

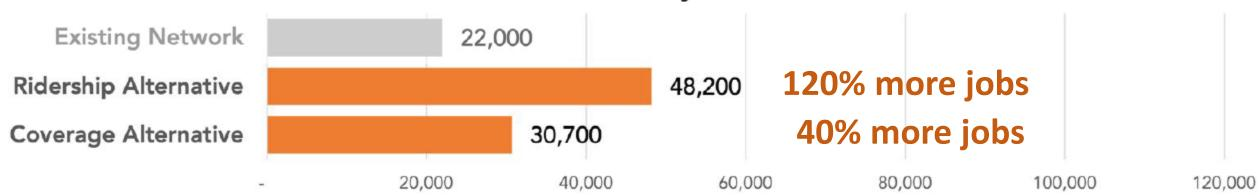


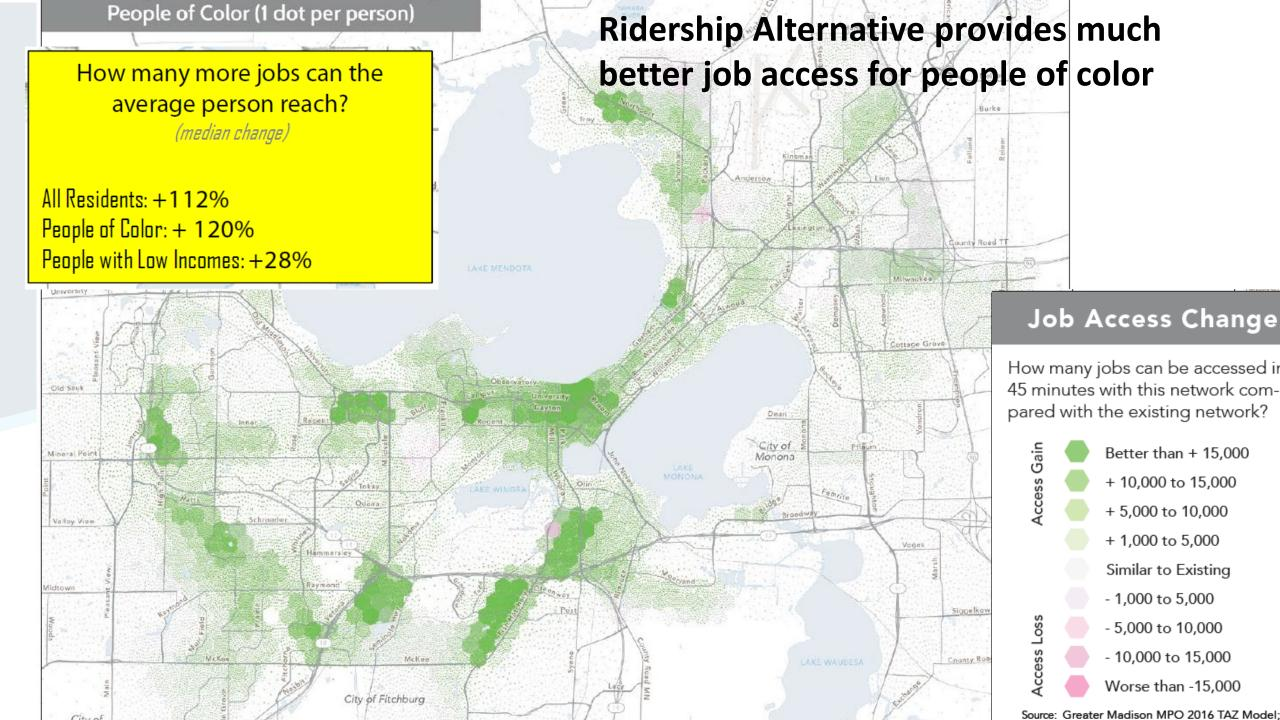


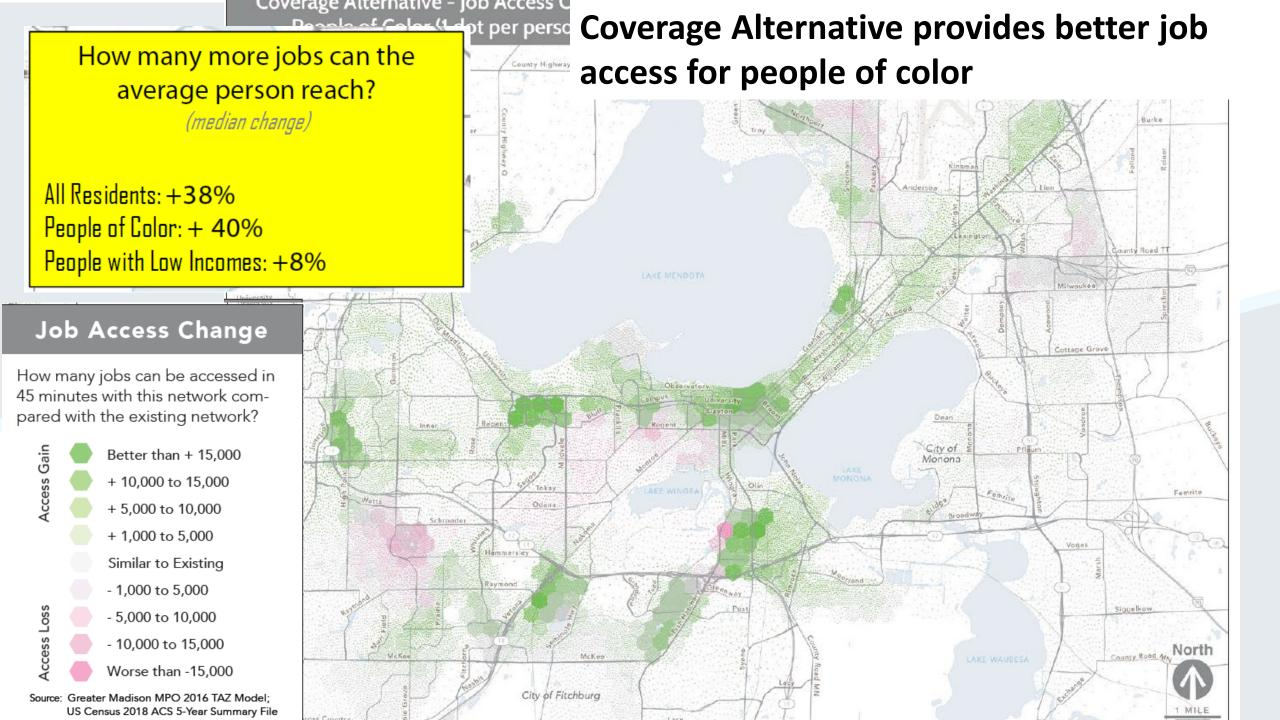


# People of color will have access to <u>significantly</u> more **jobs** with both networks being considered

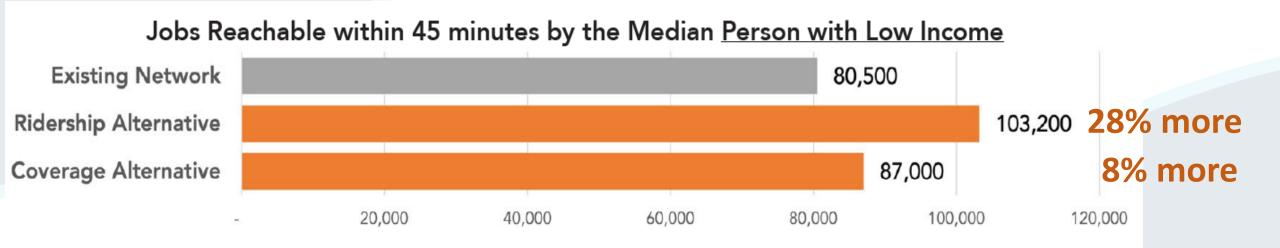


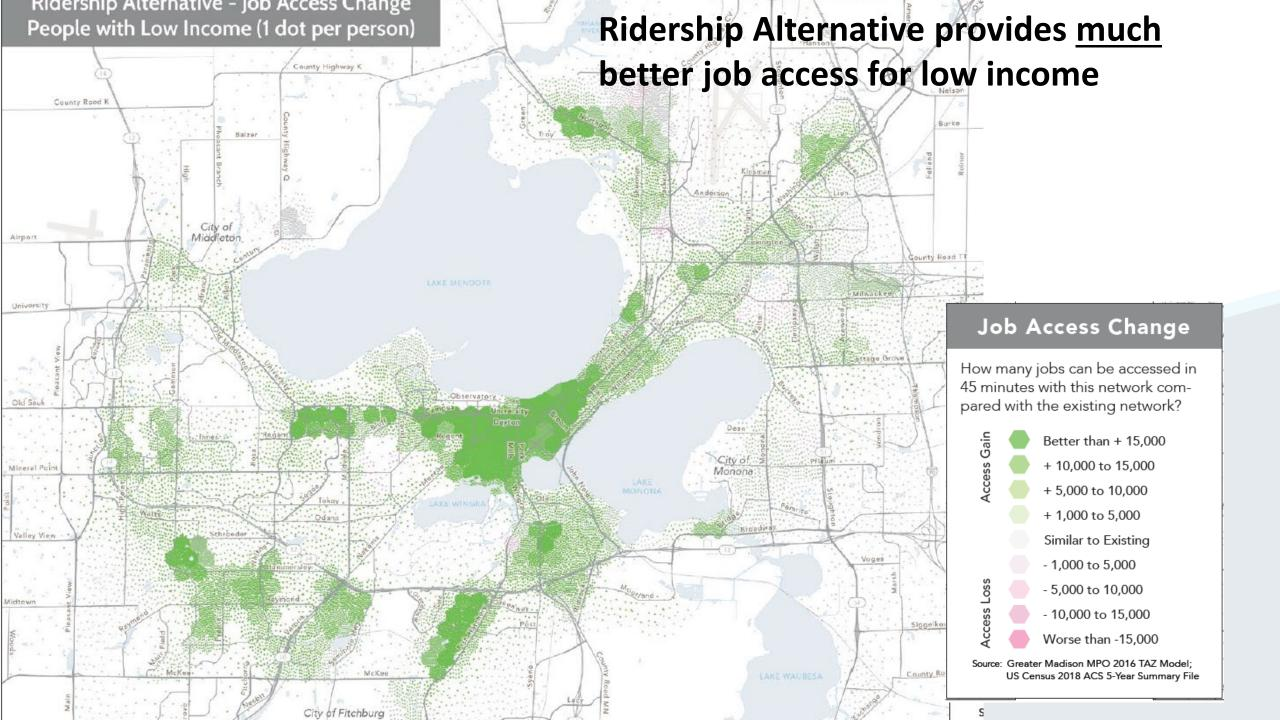


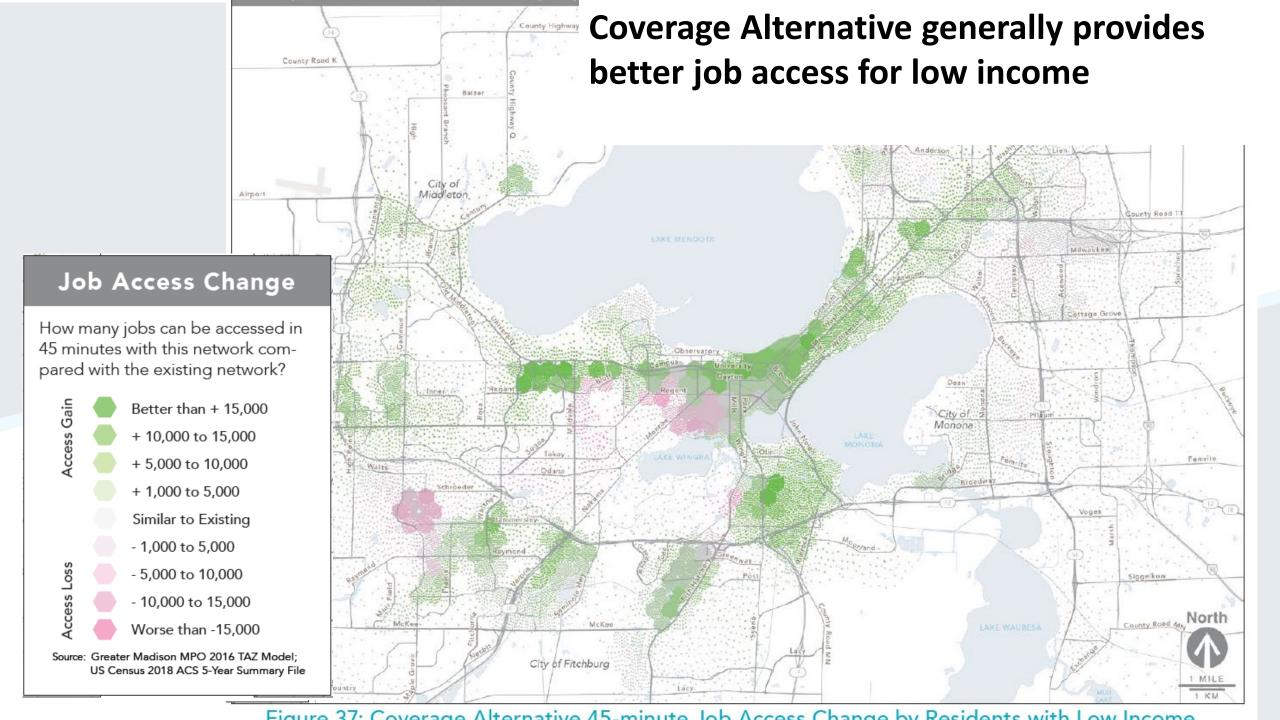




# People of low income will have access to more jobs with both networks being considered







# BRT Routing Process







### **Downtown Routing Process**

2019

Alt 1, 2

5/14/2019 Senior Center

PIM 2

PIM 3

8/29/2019 Senior Center Alt 1, 2, 3

PIM 4

9/26/2019 MATC Alt 1, 2, 3

PIM 5

10/29/2019 MATC Alt 1, 1A, 2, 3 10/31/2019 Report 1 Released

11/4/2019 MMB Alt 1, 1A, 2, 3

**TPPB** 

**TPPB** 12/2/2019 **MMB** Alt 1, 1A, 1B, 1C, 2, 3, 3A

Survey 1

Survey 2

**Mobile Engagement Stations** 

**P 6** m

Rider Intercept Surveys

1/27/2020 Report 2 Released



**TPPB** 

2/3/2020 MMB Alt 1, 1A, 3A Dismiss 2, 3 Rec Alt 1

CC

2/25/2020 CCB Introduction **DRC** 

2/27/2020 CCB Rec 1

DCC

3/19/2020 CCB Rec 1 & explore **TPPB** 

3/30/2020 Virtual Rec 1

CC

3/31/2020 Virtual Rec 1



### **Downtown Routing Process – LPA Revision**

2020

Univ Ave Analysis East Washington Analysis

June

**TPPB** 

8/31/2020 Virtual Introduce Center Running TPPB

10/19/2020 Virtual Center Running Left Tn Restrict Mendota St West & East Terminal **PIM 1** 

10/22/2020 Virtual Center Running Left Tn Restrict Mendota St West & East PIM 2

10/28/2020 Virtual Mendota St

2020

10/31/2020 Running Way Report Released

March



PIM 3

11/16/2020
Virtual
East
Washington
Mendota
East Terminal

CC

**August** 

12/1/2020 Virtual Revised LPA **PIM 4** 

12/3/2020 Virtual Mineral Pt West Terminal **BPW** 

3/19/2020 Virtual Revised LPA **PIM 5** 

Terminal

12/17/2020 Whitney Way **TPPB** 

1/04/2021 Virtual Revised LPA 1/5/2025 Virtual Revised LPA

CC

