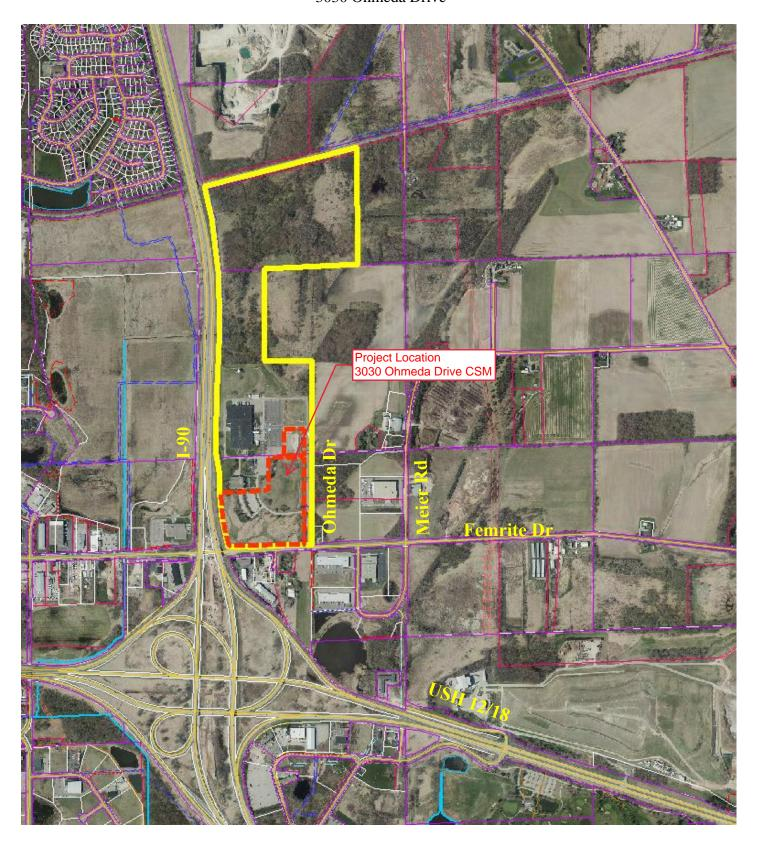
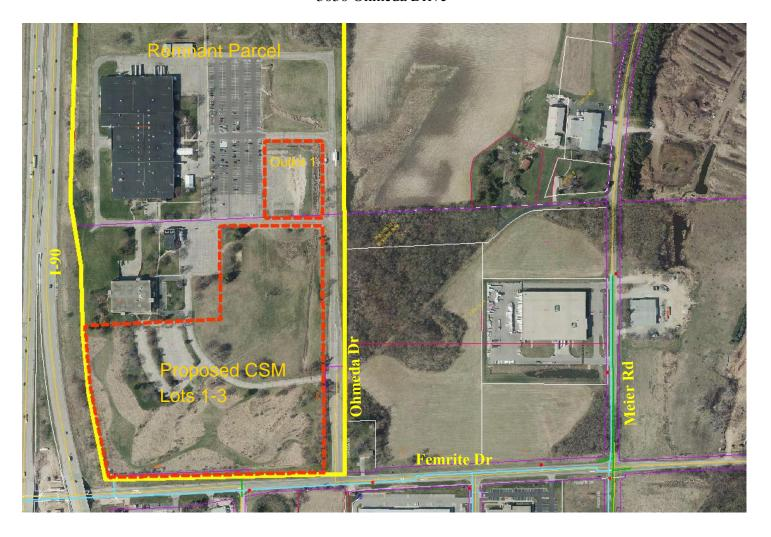
3030 Ohmeda Drive CSM Project: 13825 Contract: 9082

Project Location Map 3030 Ohmeda Drive

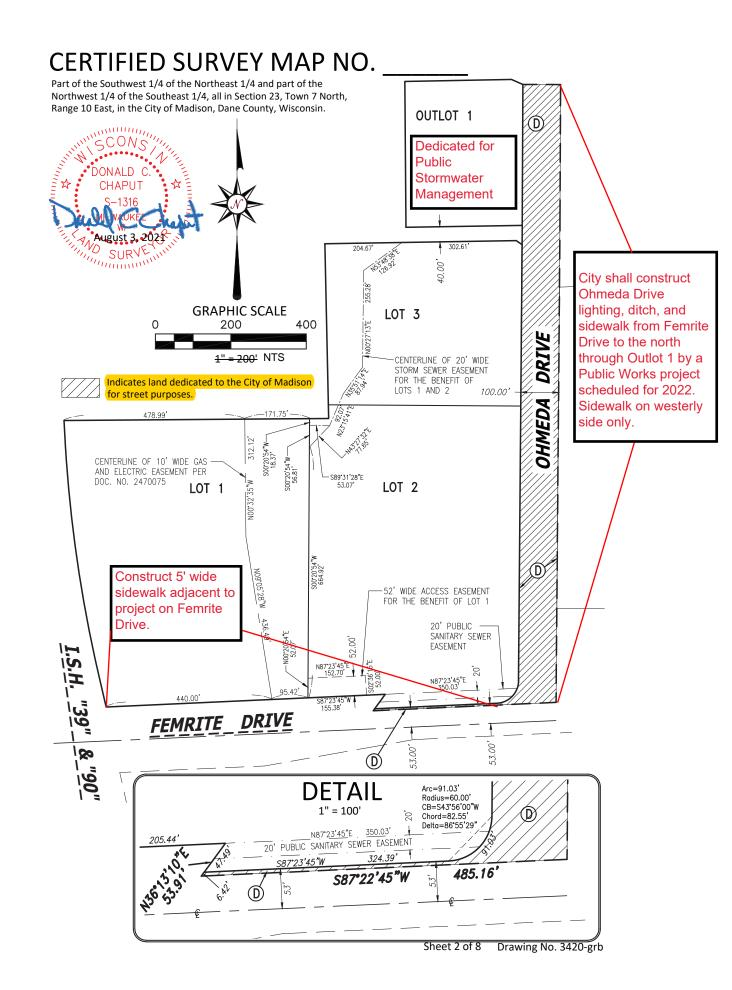


Zoomed in Location Map 3030 Ohmeda Drive



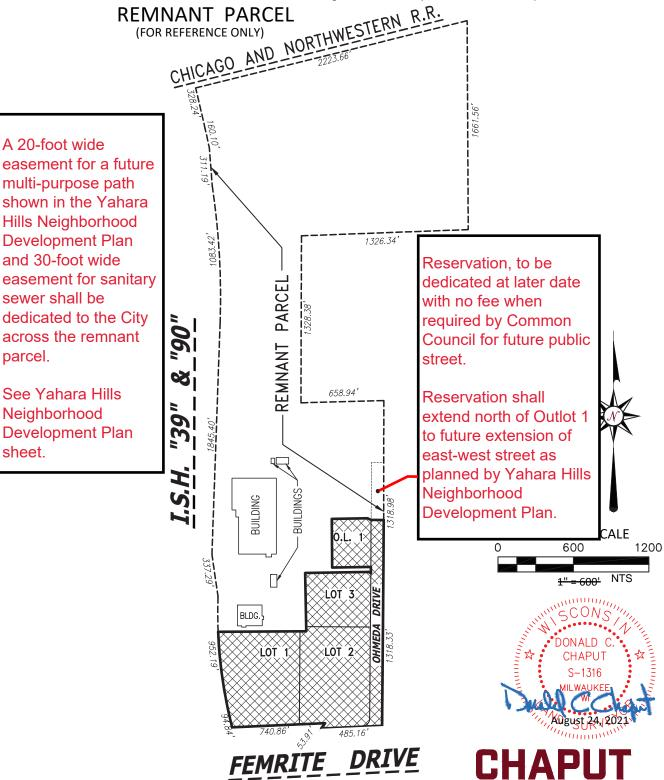
Work covered with Developer Agreement:

- Outlot 1 shall be dedicated to the public for Stormwater Management.
- Construction of 5' wide sidewalk on Femrite Drive adjacent to development.
- Dedication of right of way for the northern extension of Ohmeda Drive to the northern boundary of Outlot 1.
- Dedication of needed additional right of way along Femrite Drive, 53 feet from centerline.
- The City shall construct Ohmeda Drive lighting, ditch, and sidewalk (sidewalk along westerly side of Ohmeda Drive) from Femrite Drive to the north through Outlot 1 by a public works contract, currently scheduled for 2022. The developer shall pay for assessable portion of project costs.
- Reservation of future right of way from Ohmeda Drive north of Outlot 1 to the future intersection of the east-west street as planned by Yahara Hills Neighborhood Development Plan. The reservation shall be dedicated at a later date, with no fee to the City, when required by Common Council for the future public street.
- A 20-foot easement for a future multi-purpose path shown in Yahara Hills Neighborhood Development Plan.
- A 30-foot wide easement for public sanitary sewer across the remnant parcel.
- Construction of public sanitary sewer from Meier Road to the west to serve the development.



CERTIFIED SURVEY MAP NO.

Part of the Southwest 1/4 of the Northeast 1/4 and part of the Northwest 1/4 of the Southeast 1/4, all in Section 23, Town 7 North, Range 10 East, in the City of Madison, Dane County, Wisconsin.



234 W. Florida Street Milwaukee, WI 53204 Donald C. Chaput

414-224-8068 www.chaputlandsurveys.com

