



VIEW FROM REAR OF BUILDING LOOK TOWARDS BEDFORD



VIEW FROM REAR OF BUILDING LOOK TOWARDS W MIFFLIN



VIEW FROM BEDFORD LOOKING AT REAR ENTRY



VIEW FROM BEDFORD LOOKING AT MAIN ENTRY



VIEW FROM W MIFFLIN LOOKING AT REAR OF BUILDING & MAIN ENTRY



VIEW FROM W MIFFLIN LOOKING AT MAIN ENTRY



VIEW FROM BEDFORD & W
MIFFLIN LOOKING AT MAIN ENTRY

The state of the



222 WEST WASHINGTON AVE. SUITE 310 MADISON, WI 53703 PH: 608.268.1499 www.Destreegrchitects.com

555 WEST MIFFLIN STREET DEMOLITION & SITE PLAN 555 WEST MIFFLIN STREET MADISON, WI 53703

ISSUANCES:

10/01/2021

SHEET NUMBER

AD101



VIEW FROM THE FRONT ENTRANCE LOOKING AT THE MAIN CORRIDOR



VIEW FROM THE BACK ENTRANCE LOOKING AT THE OPEN SPACE



VIEW FROM MAIN CORRDIOR TOWARDS THE RESTROOM



VIEW FROM THE BACK ENTRANCE LOOKING AT THE OPEN SPACE



VIEW FROM THE BACK ENTRANCE LOOKING AT THE OPEN SPACE

 $1^{\frac{\text{EXISTING INTERIOR PHOTOS}}{\text{NOT TO SCALE}}}$



222 WEST WASHINGTON AVE. SUITE 310 MADISON, WI 53703 PH: 608.268.1499 www.Destreegrchitects.com

DESTREE DESIGN ARCHITECTS, INC.
HOLDS ALL RIGHTS INCLUDING THE
COPYRIGHT OF THIS DOCUMENT, AS
WELL AS THE CONCEPTS AND DESIGN:
INCORPORATED HEREIN AS AN
INSTRUMENT OF SERVICE. AS PROPERT
OF DESTREE DESIGN ARCHITECTS, INC.
IS NOT TO BE COPIED, DISTRIBUTED, OT
USED IN WHOLE OR PART WITHOUT TH
EXPRESS WRITHEN CONSENT OF DESTRE

555 WEST MIFFLIN STREET
DEMOLITION & SITE PLAN
555 WEST MIFFLIN STREET
MADISON, WI 53703

ISSUANCES:

10/01/2021

SHEET NUMBER

AD102

Surveyed for: Soft Water Supply Co. Inc.
555 W. Mifflin St., Madison 3, Wisconsin
Description-Location: Survey and Building Location of Part of
Lot 1, Block 33, Original Plat of Madison,
Dane County, Wisconsin GEORGE A. WEIR

DANE COUNTY SURVEYOR

City-County Building, Madison, Wisconsin

Phone: Office 266-4251 Home 238-2852 107 SURVEYORS CERTIFICATE

I, George A. Weir, registered land surveyor No. S 843 of the State of Wisconsin, do hereby certify that I have surveyed and mapped according to the official records the property described and pictured hereon. I further certify that this plat is a true scaled and dimensioned representation of the boundaries, buildings, improvements and existing encroachments if any. 23 120N FOUND 5.7 0099 MIFFLIN WEST 100 € € 00'EE 33.00 CHISLED T-IRON FOUND 55083 com of the found building which out about 0.10". iron stakes found iron stakes driven Map printed Approved by GA W Field Book 442 Page 21 Date of SurveyPeb, 17, 1967 and s IS OYOJOJE All measu from bote atten of extends o Surveyed by Drawn by Traced by Checked by 5770 LEGEND Scale: Map No NOTE: 1,39 10' 20' 40' 1" = 20'-0"

DESTREE architecture & design

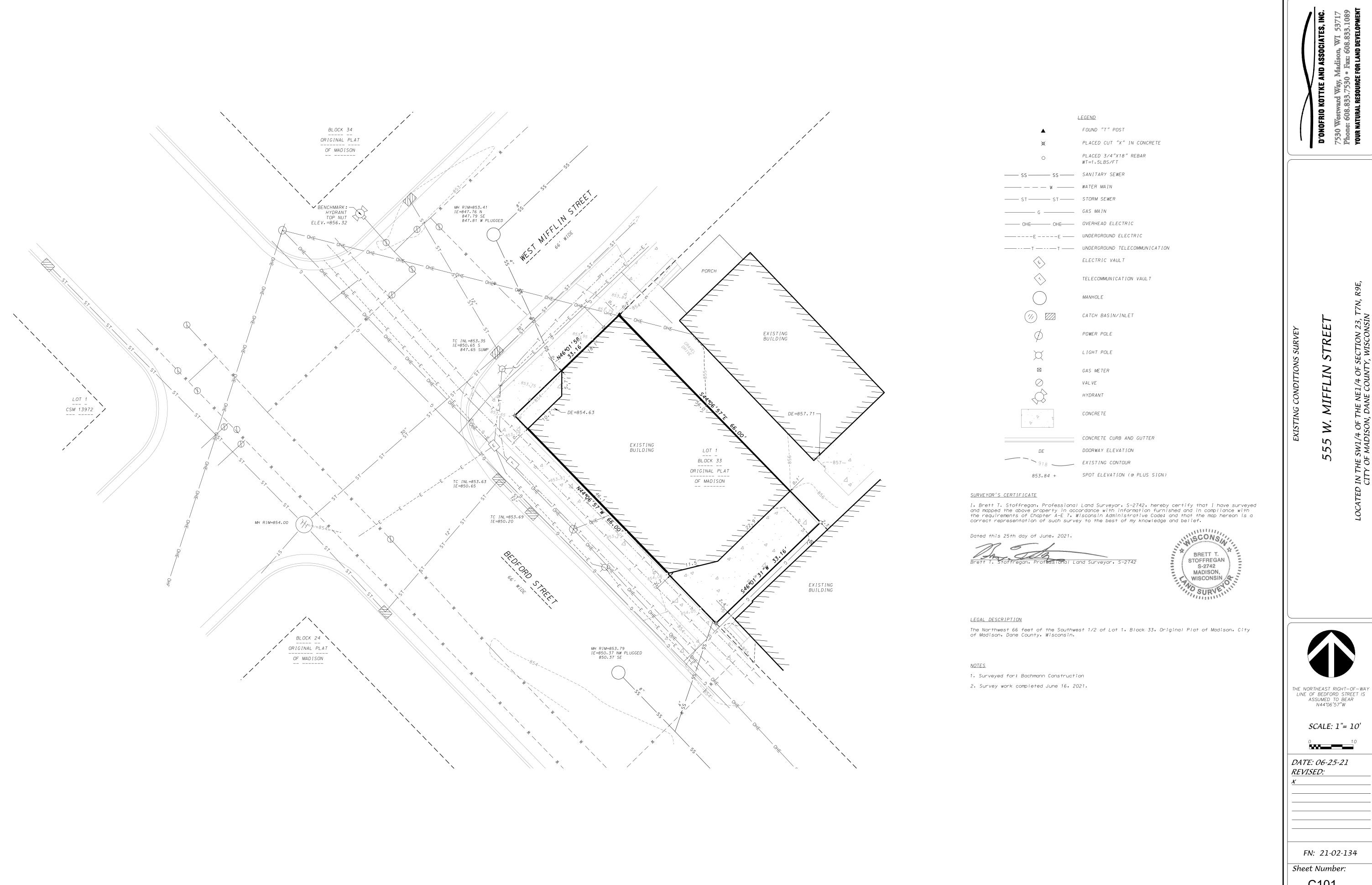
222 WEST WASHINGTON AVE. SUITE 310 MADISON, WI 53703 PH: 608.268.1499 www.Destreegrchitects.com

ISSUANCES: 10/01/2021

555 WEST MIFFLIN STREET

DEMOLITION & SITE PLAN 555 WEST MIFFLIN STREET MADISON, WI 53703

SHEET NUMBER C100



U:/USER/2102134/DRAWINGS/2012134 EXISTING TOPO.DWG

555

SCALE: 1"= 10'

DATE: 06-25-21 REVISED:

FN: 21-02-134

1" = 10'-0"



555 WEST MIFFLIN STREET
6 UNIT APARTMENT BUILDING
555 WEST MIFFLIN STREET
MADISON, WI

ISSUANCES:

UDC MEETING: 10.06.2021

SHEET NUMBER





6 UNIT APARTMENT BUILDING 555 WEST MIFFLIN STREET MADISON, WI 555 WEST MIFFLIN STREET

ISSUANCES: UDC MEETING: 10.06.2021

SHEET NUMBER

©2021 DESTREE Design Architects, Inc

XTG SIDEWALK XTG DRIVEWAY-

LANDSCAPE REQUIREMENTS SUMMARY

DEVELOPED AREA REQUIREMENT:

(5 POINTS PER 300 SQ FT OF DISTURBED AREA)

NEW DEVELOPED AREA = 2189 SQ FT POINTS REQUIRED = 40 POINTS

LANDSCAPE POINTS PROVIDED = 244 POINTS

				PTS PER	SUB-
CODE	SCIENTIFIC NAME	COMMON NAME	QTY	PLANT	TOTAL
PEREN	INIALS				
HA	Aster sp.	Hardy Asters	14	2	28
HT	Hosta sp.	Hosta	3	2	6
PMD	Hemerocallis 'Pardon Me'	Pardon Me Daylily	15	2	30
ORNA	MENTAL GRASS				
NSO	Chasmanthium latifolium	Northern Sea Oats	4	2	8
SHRUE	3S				
AC	Ribes alpinum	Alpine Currant	6	3	18
BSJ	Juniperus squamata	Blue Star Juniper	15	4	60
GFS	Spiraea x bumalda 'Goldflame'	Goldflame Spirea	12	3	36
LG	Thuja occidentalis	Little Giant Arborvitae	4	10	40
VINES		*			
BV	Parthenocissus tricuspidata	Boston ivy	9	2	18
Points Total					244



1" = 10'-0"

TRUE

PLAN NORTH

LANDSCAPE PLAN
1"=10'-0"





DESTREE DESIGN ARCHITECTS, INC. HOLDS ALL RICHITS INCLUDING THE COPYRIGHT OF THIS DOCUMENT, AS WELL AS THE CONCEPTS AND DESIGNS INCORPORATED HERBIN AS AN INSTRUMENT OF SERVICE. AS PROPERTY OF DESIGNED SEION ARCHITECTS, INC. IT BE DESIGN ARCHITECTS, INC. IT BE SERVICE OF THE SERVICE OF THE EXPRESS WITHING CONSENT OF DESIGNED AS CONCEPTS. AND THE EXPRESS WITHING CONSENT OF DESIGNED DESIGN ARCHITECTS, INC.

555 WEST MIFFLIN STREET
6 UNIT APARTMENT BUILDING
555 WEST MIFFLIN STREET
MADISON, WI

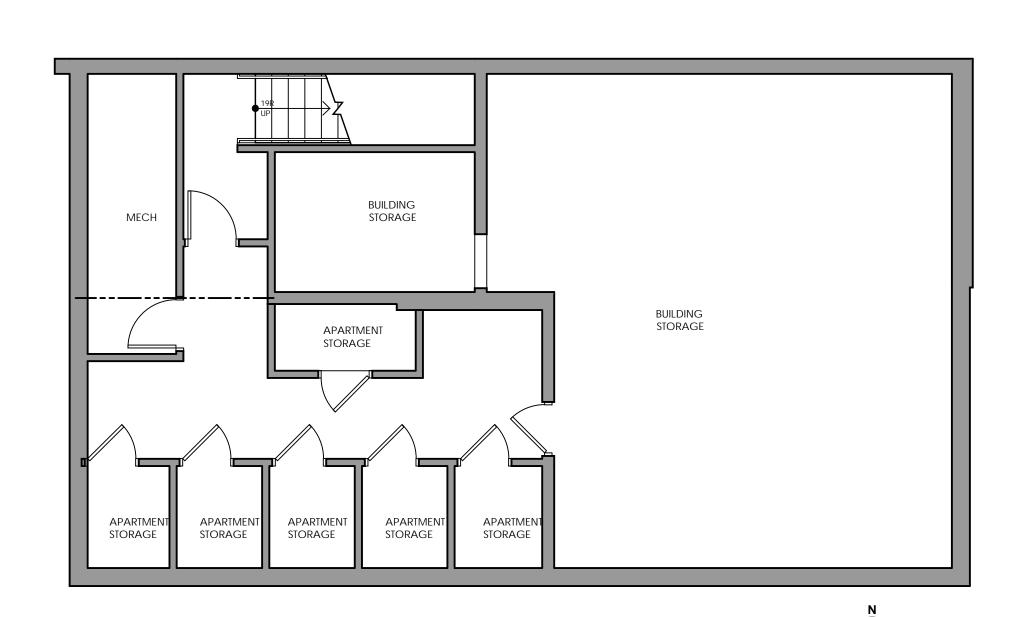
ISSUANCES:

UDC MEETING: 10.06.2021

SHEET NUMBER

A100

©2021 DESTREE Design Architects, Inc.



0' 2'8 5'4 10'8

SCALE: 3/16" = 1'-0"

 $\frac{1}{3} \frac{\text{BASEMENT LEVEL}}{3/16" = 1'-0"}$

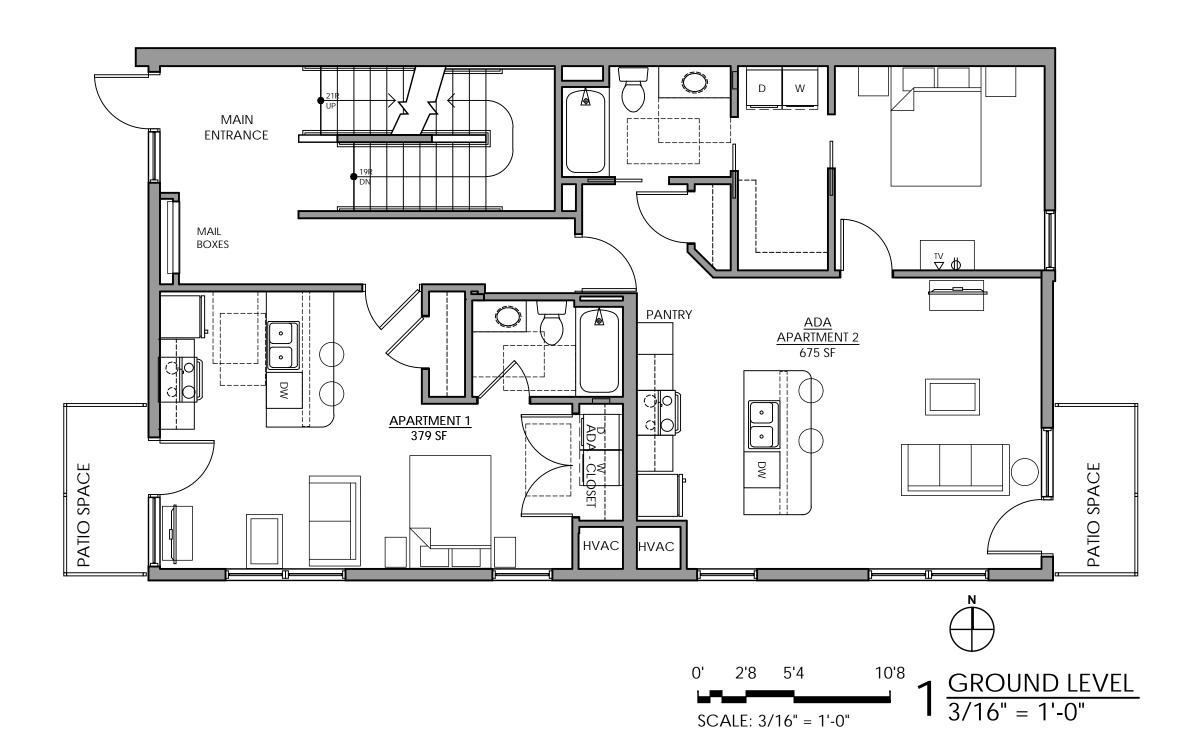




555 WEST MIFFLIN STREET 6 UNIT APARTMENT BUILDING 555 WEST MIFFLIN STREET MADISON, WI

ISSUANCES: UDC MEETING: 10.06.2021

SHEET NUMBER A101







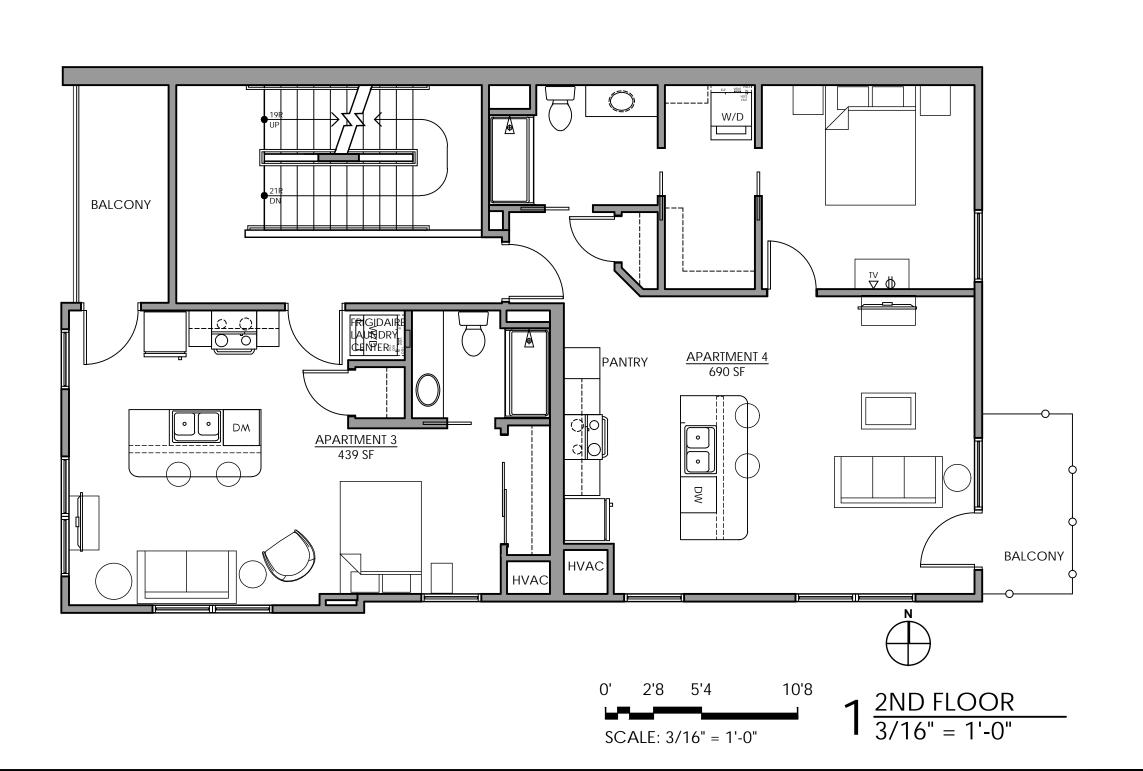
DESIREE DESIGN ARCHITECTS, INC. HOLDS ALL RIGHTS INCLUDING THE COPYRIGHT OF THIS DOCUMENT, AS VELL AS THE CONCEPTS AND DESIGNS INCORPORATED HEREIN AS AN SITRUMENT OF SERVICE. AS PROPERTY DESIRED EDESIGN ARCHITECTS, INC. IT NOT 10 BE COPIED, DISTIBULIED, OR SED IN WHOLE OR PART WITHOUT THE PRESS WRITTER CONSENT OF DESIREE

555 WEST MIFFLIN STREET 6 UNIT APARTMENT BUILDING 555 WEST MIFFLIN STREET MADISON, WI

ISSUANCES:

UDC MEETING: 10.06.2021

SHEET NUMBER







DESIRE DESIGN ARCHITECTS, INC. HOLDS ALL RIGHTS INCLUDING THE COPYRIGHT OF THIS DOCUMENT, AS WELL AS THE CONCEPTS AND DESIGN SINCORPORATED HEREIN AS AN INCORPORATED HEREIN AS AN INSTRUMENT OF SERVICE. AS PROPERTY OF LOSS TO SERVICE AS PROPERTY OF LOSS TO SERVICE AS PROPERTY OF LOSS TO SERVICE AS THE CONTRACT OF DESIRE EXPRESS WRITTEN CONSENT OF DESIRE DESIGN ARCHITECTS, INC.

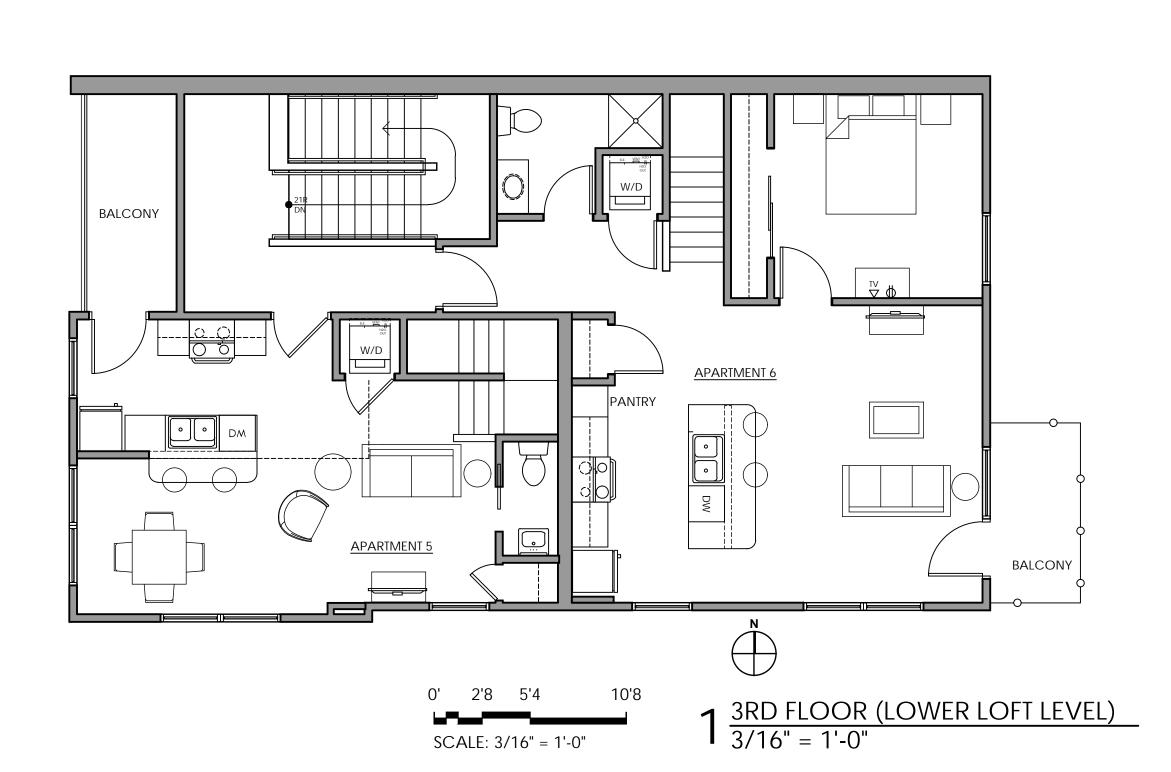
555 WEST MIFFLIN STREET
6 UNIT APARTMENT BUILDING
555 WEST MIFFLIN STREET
MADISON, WI

ISSUANCES:

UDC MEETING: 10.06.2021

SHEET NUMBER

A103





DESTREE DESIGN ARCHITECTS, INC. HOLDS ALL RIGHTS INCLUDING THE COPPRIGHT OF THIS DOCUMENT, AS WELL AS THE CONCEPTS AND DESIGNS INCORPORATION HER HER HOLDS AND ASSEMBLY OF SERVICE. AS PROPERLY OF THE HOLD ASSEMBLY OF THE HOLD ASSEMBLY OF THE HOLD ASSEMBLY OF THE HOLD ASSEMBLY OF THE PROPERTY OF THE HOLD ASSEMBLY OF THE PROPERTY OF THE CONCENT OF DESTREE DESIGN ARCHITECTS, INC.

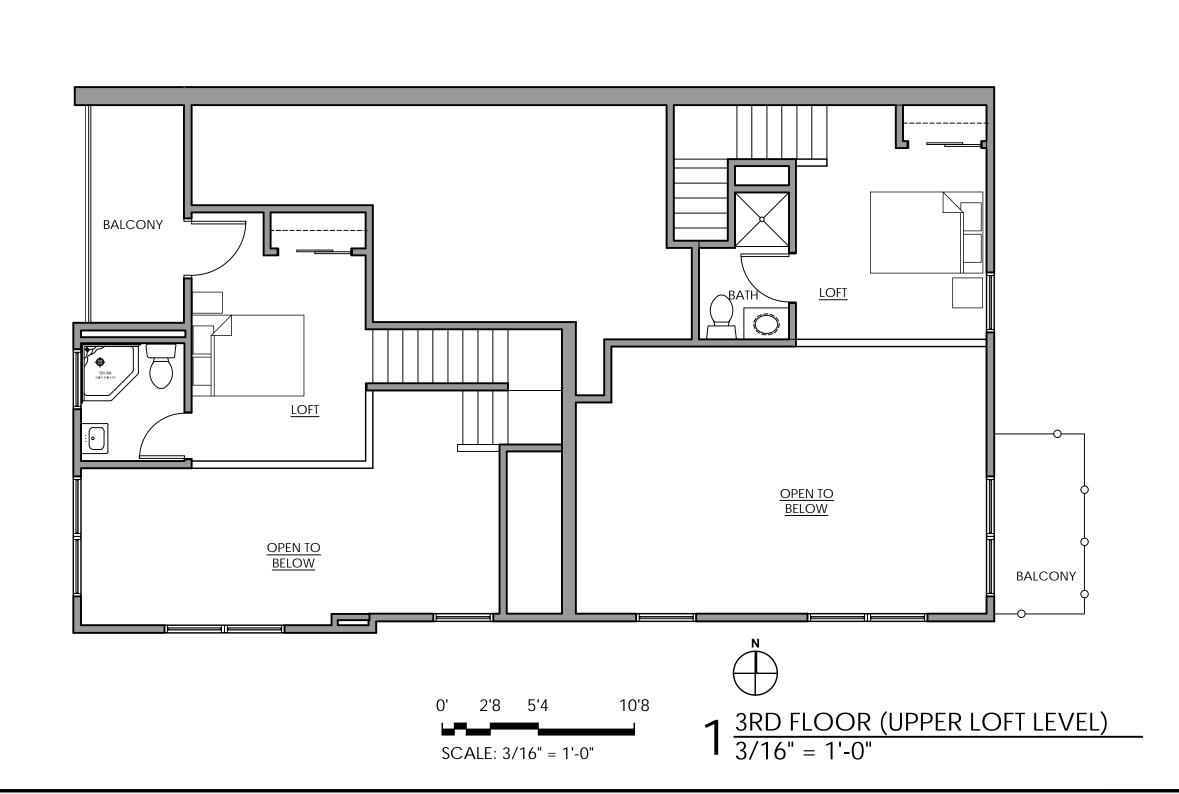
555 WEST MIFFLIN STREET
6 UNIT APARTMENT BUILDING
555 WEST MIFFLIN STREET
MADISON, WI

ISSUANCES:

UDC MEETING: 10.06.2021

SHEET NUMBER

A104







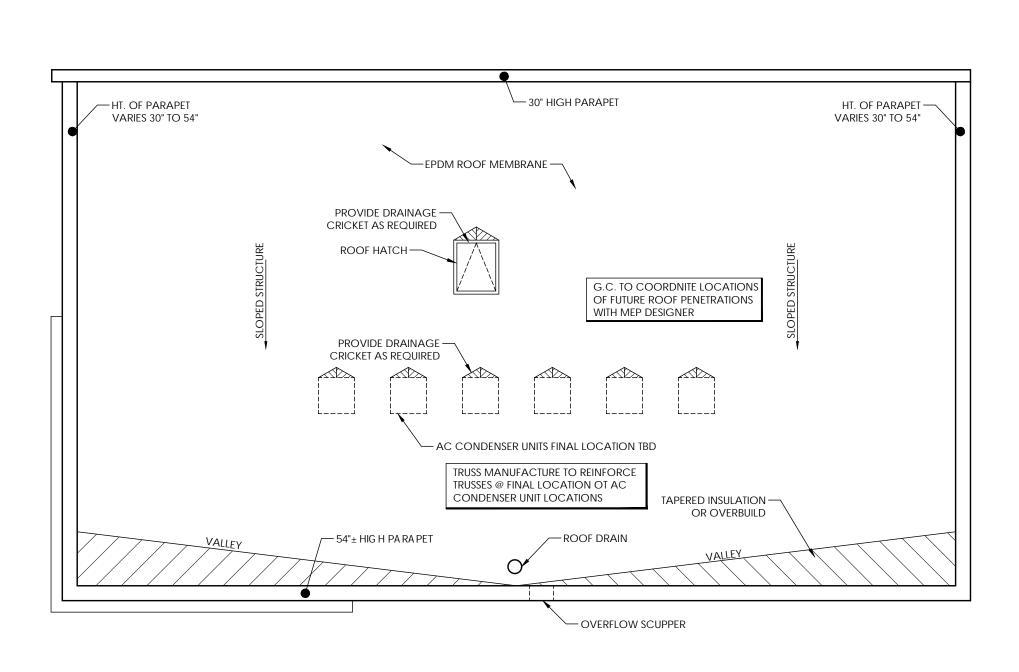
DESTREE DESIGN ARCHITECTS, INC. HOLDS ALL RIGHTS INCLUDING THE COPPRIGHT OF HIS DOCUMENT, AS WELL AS THE CONCEPTS AND DESIGNS INCORPORATED HERRIN AS AN INSTRUMENT OF SERVICE. AS PROPERTY OF DESTREE DESIGN ARCHITECTS, INC. IT SEED THE COPPED DESTREMENT OF THE COPPED DESTREMENT OF DESTREE EXPRESS WINTER COPPED THE EXPRESS WINTER COPPED THE EXPRESS WINTER COPPED THE EXPRESS WINTER COPPED THE DESIGN ARCHITECTS, INC.

555 WEST MIFFLIN STREET
6 UNIT APARTMENT BUILDING
555 WEST MIFFLIN STREET
MADISON, WI

ISSUANCES: UDC MEETING: 10.06.2021

SHEET NUMBER
A 105

©2021 DESTREE Design Architects, Inc.



0' 2'8 5'4 10'8

SCALE: 3/16" = 1'-0"



 $1 \frac{ROOF PLAN}{3/16" = 1'-0"}$



