UNIVERSITY OF WISCONSIN-MADISON Computer, Data & Information Sciences (CDIS) PROJECT

JOINT CAMPUS AREA COMMITTEE

INFORMATIONAL PRESENTATION OCTOBER 7, 2021



GITY AND CAMPUS

UW-MADISON

Smpus Dr

Regent-St

Rate of the second seco

CDIS SITE







A NEW NEIGHBORHOOD

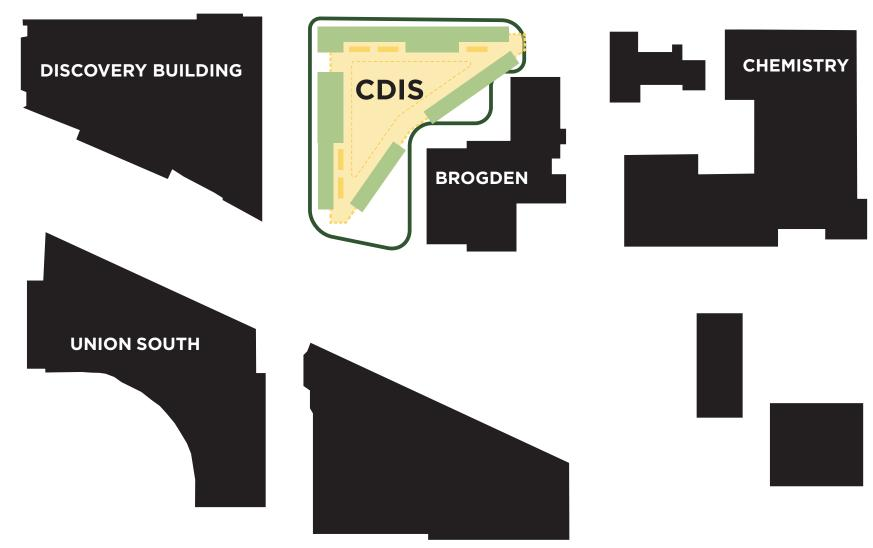





















UNIVERSITY OF WISCONSIN-MADISON CDIS PROJECT - VISION

TO CATALYZE INNOVATIONS THAT BENEFIT SOCIETY TO CREATE A "LIGHTHOUSE" FOR HIGH TECH IN WISCONSIN TO CREATE A TECH HUB for the state of Wisconsin, promoting research, teaching, and training to:

- Create a more diverse and inclusive tech community
- Enable computational fluency and depth across all disciplines
- Support research to drive discovery and impact
- Attract entrepreneurs to the region as a locus of innovation
- Attract businesses to a highly skilled local workforce

THE BUILDING WILL SUPPORT:

THE CORE | Binding the core units of CDIS to leverage mixing and to reinforce disciplinary excellence. **CONNECTIONS** | Extending reach across campus and across the state to ensure diverse contributions. **ENRICHMENT** | Teaching and Researching on the societal impacts of computing.



UNIVERSITY OF WISCONSIN-MADISON CDIS PROJECT - OVERVIEW

- Computer, Data & Information Sciences (CDIS) brings together the departments of Computer Sciences, Statistics, and the iSchool under one roof enabling broad collaborations.
- CDIS will set an example for sustainability and resiliency considering both human and environmental ecologies.
- CDIS will support and serve K-12 and the existing workforce in addition to campus. -
- 7-story 322,301 GSF / 181,463 ASF = 56% efficiency
- Block 5, Brooks Addition
 - LOT 1: Wisconsin Alumni Research Foundation (WARF)
 - LOT 2: Board of Regents
- Identified in 2015 Master Plan: "S-03B" Wisconsin Institute for Discovery, Ph.2 (392,000 GSF)
- Total Project Cost \$225M
- Project is 100% Gift/Grant funded.



UNIVERSITY OF WISCONSIN-MADISON CDIS PROJECT - SCHEDULE

Phase 1 - Pre-DesignPhase 2 - Design + ConstructionSchematic Design

- DD
- CD
- Bid date
- Construction

Demolition & Abatement

- Documentation
- Bid
- Demolition

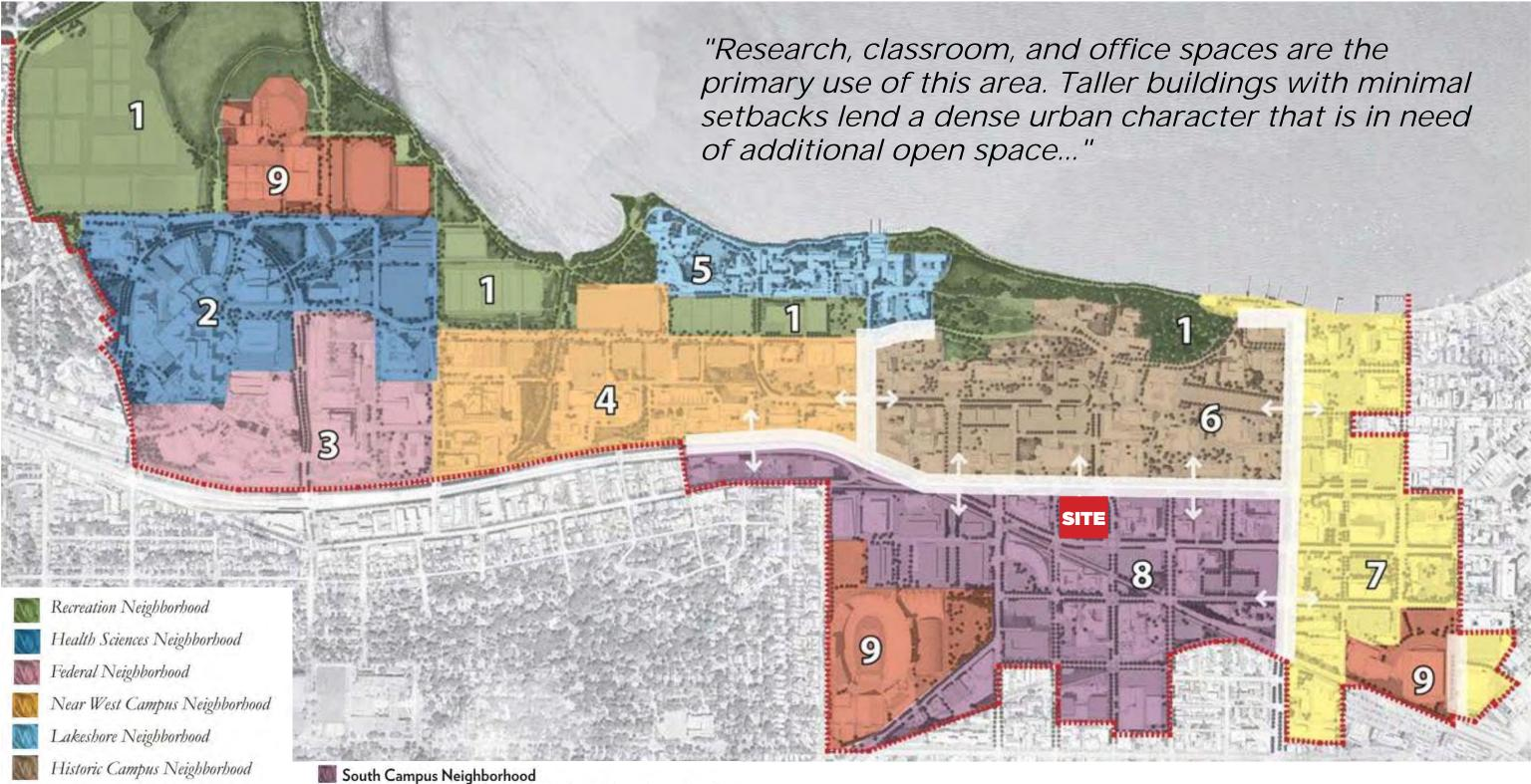
January – June 2021

July – September 2021 September – February 2022 March – August 2022 November 2022 January 2023 – December 2024

September 2021 – January 2022 February 2022 July – December 2022



CAMPUS NEIGHBORHOODS



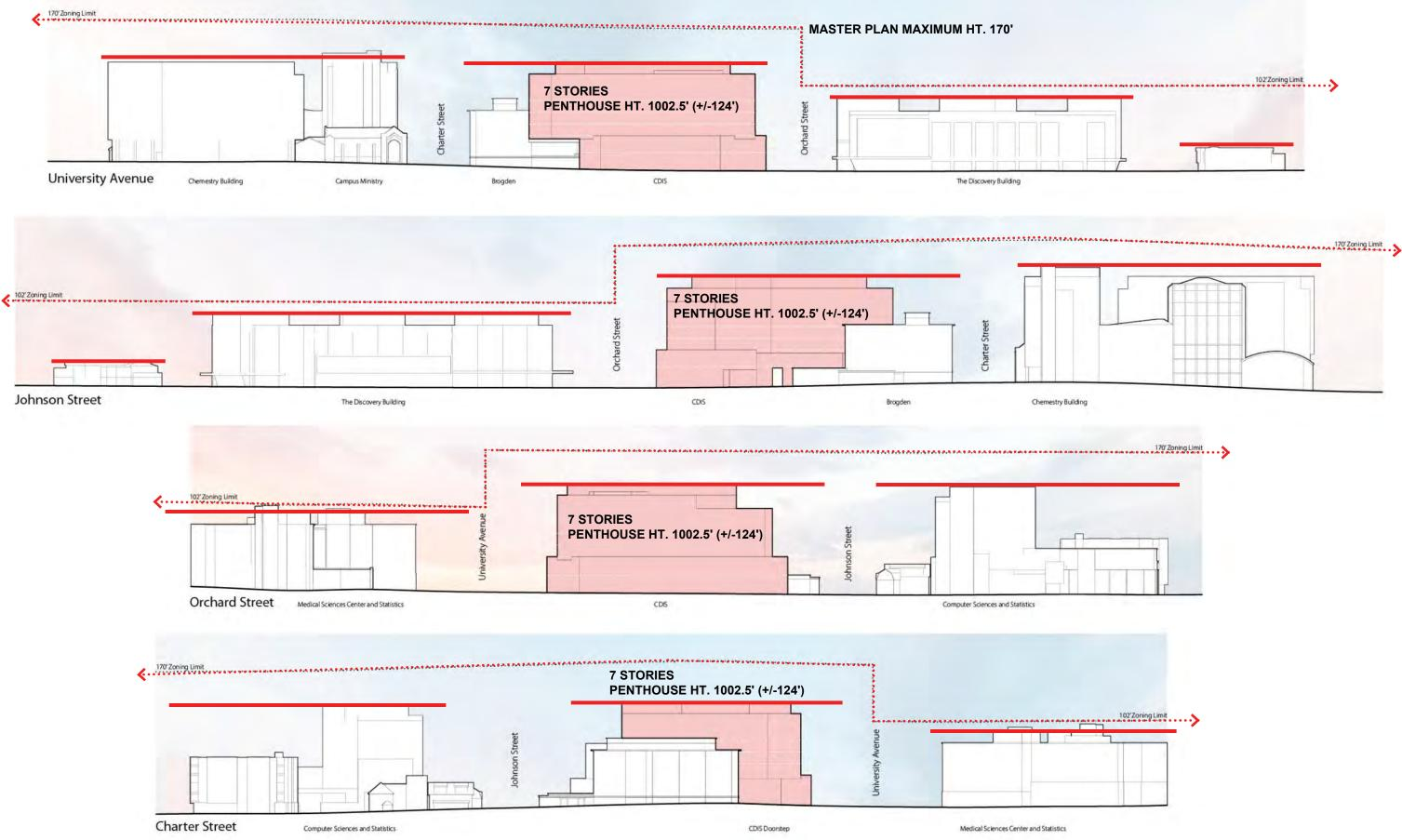
Defined generally as the area south of University Avenue, this contains a number of individual schools and departments in buildings based around the urban street grid. Research, classroom, and office spaces are the primary use of the area. Taller buildings with minimal setbacks lend a dense urban character that is in need of additional open space. This area should maintain active street frontage uses to encourage a sense of civic life and keep "eyes on the street."

East Campus Neighborhood

South Campus Neighborhood

Event Center Neighborhood

HEIGHT AND ZONING



EXISTING SITE



VIVARIUM LOCATION



EXISTING BUILDINGS TO BE REMOVED





SERVICE BUILDING

SERVICE BUILDING ANNEX

GRADE LEVEL LEARNING ECOSYSTEM **UNIVERSITY AVE** 6.3 0 1280 (X-LARGE 320P 1260 12001 1200 1259 1200M 129 1338 2 4 1336 13005 N ORCHARD ST 1251 1346 165 1330 1300F CEDIS HEART **CDIS COURT** 29 191 Q1 3 59 55 121 6 25 44 44 BROGDEN NOOL 26 06 07 (LARGE 200,000,000,000,000,000 (2012) (2012) (2012) (2012) (2012) 04 1512 1010 1010 1010 1010 1010 1777 INC 1979 INC 1977 INC 05 101 03 W. JOHNSON ST.



COMMUNITY AND COLLABORATION

GRADUATE & PHD SPACE 50SF OFFICE MODULE 150SF OFFICE MODULE

VIEW NORTHWEST

DRAFT





VIEW WEST N. CHARTER ST & UNIVERSITY AVE

-

VIEW SOUTHWEST UNIVERSITY AVE

ALE.



12.8.0

VIEW NORTHEAST ORCHARD ST

D





VIEW SOUTHWEST COURTYARD

SCHEDULE OVERVIEW

