SOUTH MADISON PLAN

1

DRAFT South Madison Plan Review

October 4, 2021

Plan Commission



South Madison Plan

(s)

Restart & Refocus

Guiding Principles

- Anti-Displacement and Gentrification
- Community Wealth Building
- Opportunities to Thrive

Plan Chapters

- Economic Development
- Housing
- Land Use, Transportation & Parks
- Equitable Access & Capacity Building
- Park Street Corridor



Community Feedback

Top Community Issues/Concerns

• Displacement/Gentrification

- Preserving single family homes
- Need for additional opportunities for community wealth building, affordable housing
- Need opportunities to age in place in South Madison
- Preserve the mobile home park
- Preserve affordable spaces for businesses, preserve existing local businesses
- Provide spaces for neighborhood serving retail

Community Center

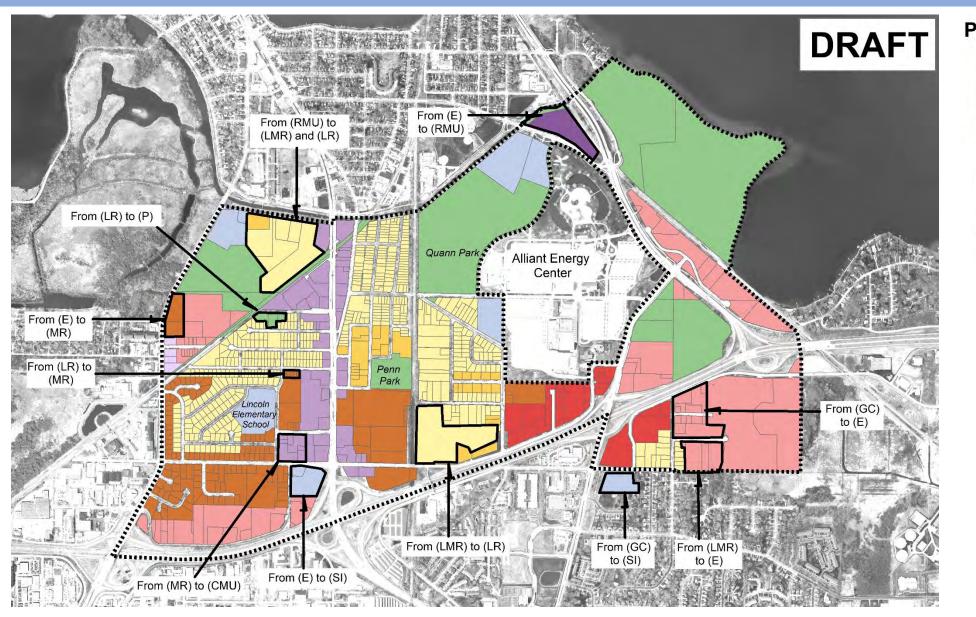
- Need for neighborhood gathering space
- Youth programing
- Senior programing
- Affordable, quality childcare
- Improve bicycle/pedestrian infrastructure
 - Create east/west bike route
 - Create north/south bike route
 - Extend Cannonball Path

• Improve Connectivity

- Between neighborhoods
- Railroad and major road corridors barriers
- Parks
 - Improve access
 - Need for amenities/equipment
 - Programing for youth and seniors
- Improve lighting for pedestrians
- Transit Service
 - More frequent transit service
 - Service for 3rd shift workers



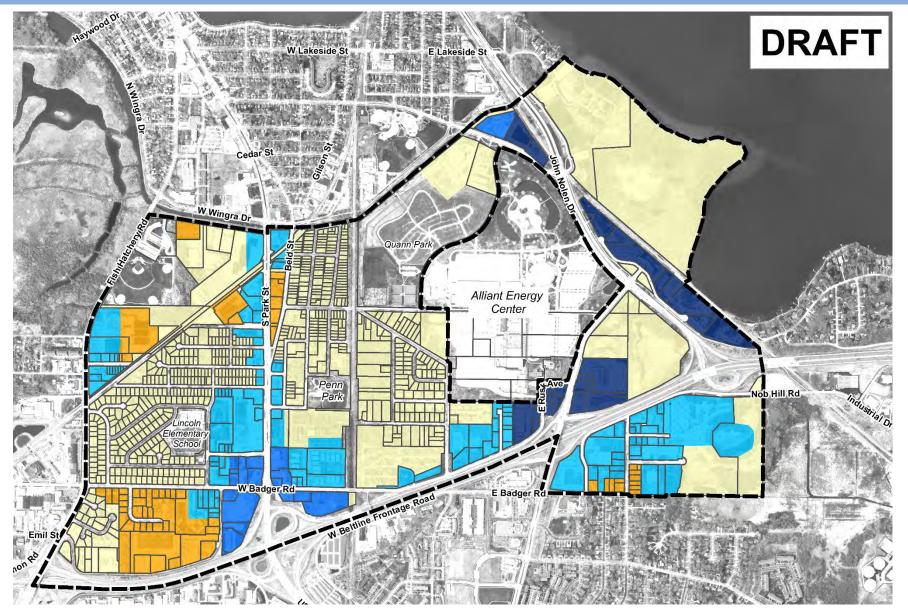
Future Land Use Map






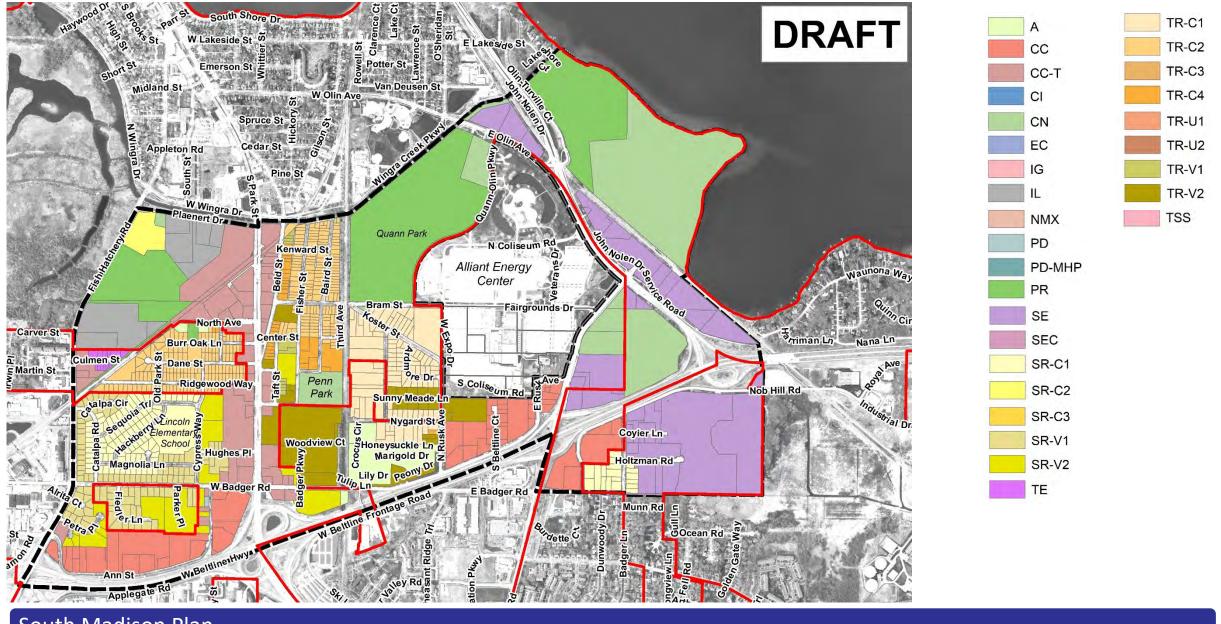


Maximum Building Height Map



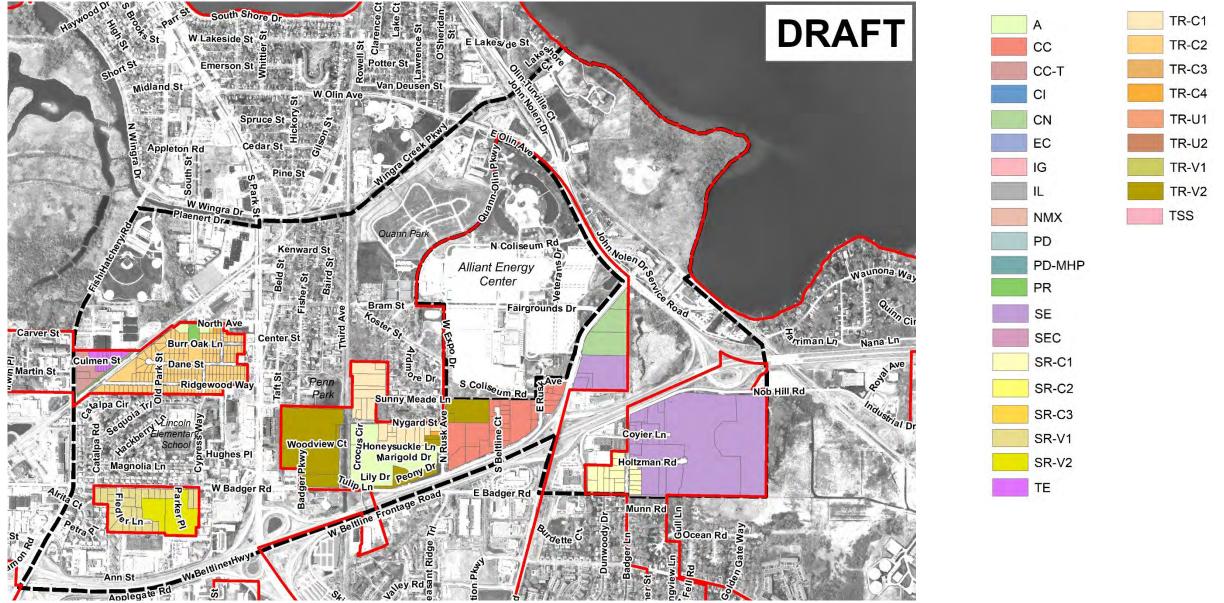


Zoning Map



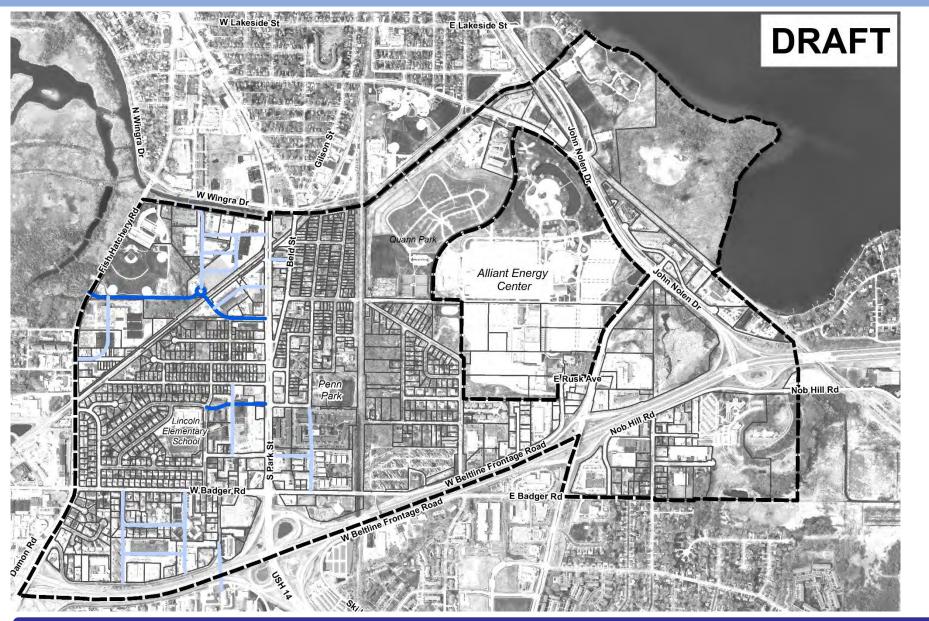


Zoning Map – Town of Madison





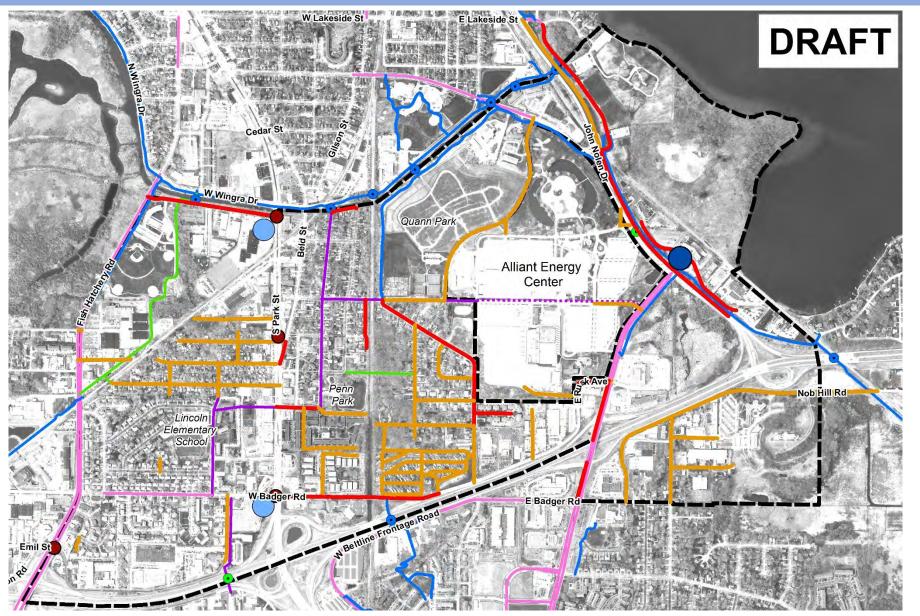
Future Street Network



Priority Street Connections
 Secondary Street Connections



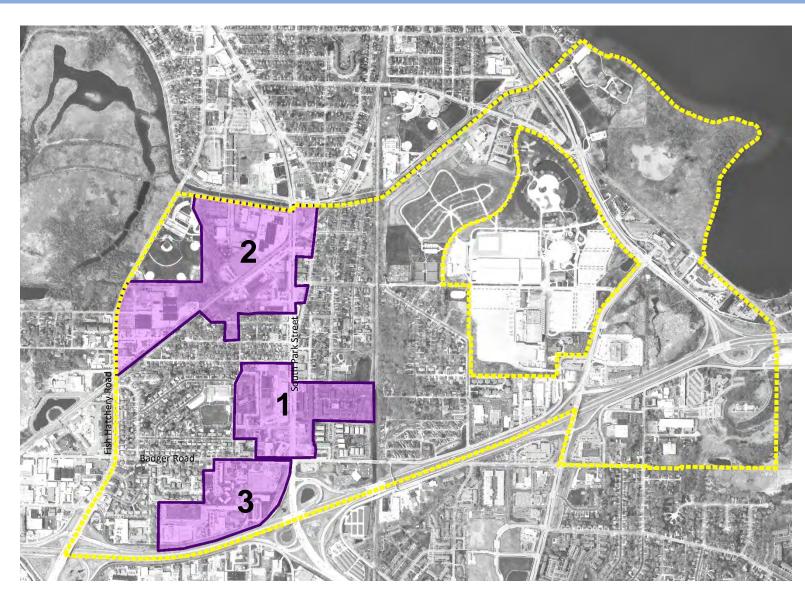
Pedestrian & Bicycle Network



Existing Off-Street Path
Proposed Off-Street Path
Proposed Bridge
Existing Bike Lane
Proposed Bike Boulevard
Existing Bridge
Existing Bikeshare Station
Proposed Bikeshare Station
AEC Proposed Bike Lane
Intersection Improvements
Gap in Sidewalk Network (both sides)
Gap in Sidewalk Network (one side)



Focus Areas



- 1. Village on Park Focus Area
- 2. Thorstad Focus Area
- 3. Perry/Ann Street Focus Area



Village on Park Focus Area











Concept Highlights

The Village on Park is the 'town center' for the south side with anticipated phased improvements over the coming years. The "north building" of the Village on Park is slated for demolition in early 2022. A surface parking lot will be constructed where the "north building" stood. A four-story mixed-use building will be constructed in late 2021 at the corner of Park Street and Hughes Place. The building will have a mix of retail, restaurant, and office space. To support the parking needs of the mixed-use building and Village on Park a parking structure will be constructed at the south end of the Village on Park building.

Future phases of development on the Village on Park site include a 50-80 unit affordable housing multifamily building and the extension of Buick Street to Cypress Way to improve the connection between Bram's Addition and Burr Oaks, to Lincoln Elementary School, and to Penn Park.

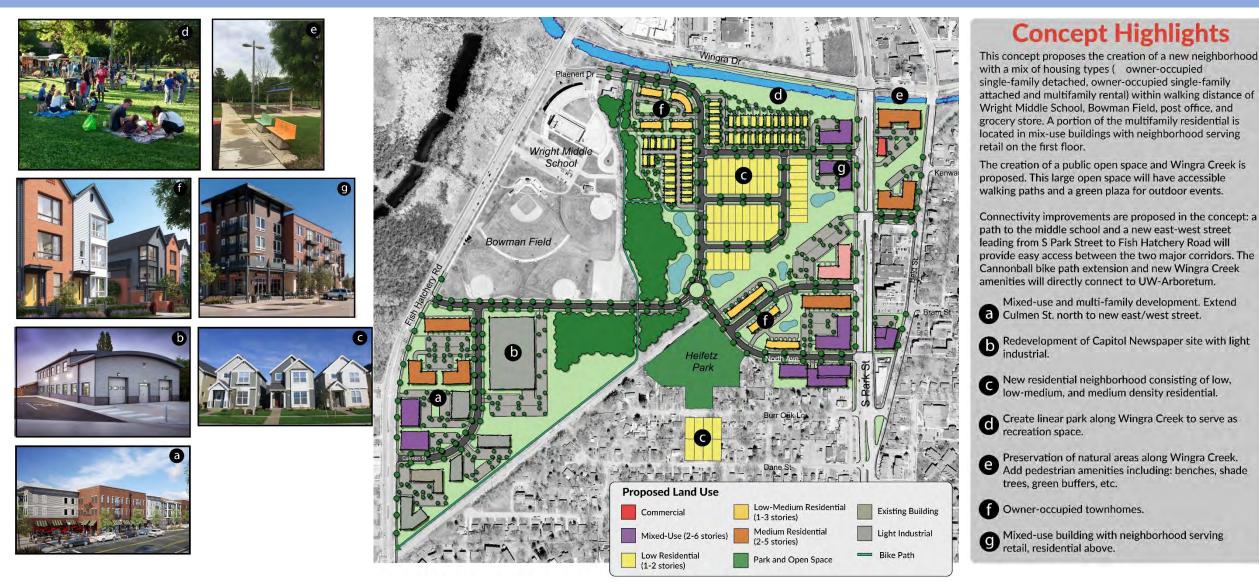
Along with the extension of Buick Street, the concept plan proposes the extension of Fisher Street south to Badger Road, the extension of Hughes Place to the east to Fisher Street extended, and the development of a new north/south street west of the Village on Park. The proposed street extensions/new street are intended to improve pedestrian, bicycle, and vehicular connectivity.

This concept also recommends an expansion of existing Transfer Point in the form of a mixed-use transit center with structured parking, commercial, office, and residential uses above. As well as a mix of owner-occupied and rental housing.

a 2-3 story owner occupied townhomes.
b Medium density residential apartments.
c Plaza/outdoor gathering spot.
d New street connections to bring improved connectivity to the focus area.
e Parking structure.
f Mixed-Use building including: Metro Transfer Point, structured parking, commercial, and residential.
g Gateway mixed-use building, commercial on the first floor, residential above.



Thorstad Focus Area





Perry Street Focus Area









Concept Highlights

Growing new employment opportunities with career wage earning jobs is a priority. New industrial/flex buildings along Ann Street would offer affordable space to start-up and grow businesses. A new north-south street connection between Ann Street and Fiedler Lane will improve neighborhood connectivity. Low-medium residential is proposed as a transition between the proposed employment uses along Ann Street and the existing residential units in the neighborhood. The extension of Perry Street over the Beltline is proposed and will allow vehicles, buses, and pedestrians to access the businesses located south of the Beltline.

 Low-medium density residential to buffer neighborhood from employment uses along Ann Street.

Medium density residential fronting on new street grid.

G A comprehensive street network to facilitate circulation, with pedestrian and bike amenities.

• New bridge over Beltline with ped/bike amenities connecting to Perry St. south of the Beltline.

e New employment or institutional development that complements Madison College.

Ann St. would not continue through Perry St. in order to allow space for bridge retention wall.

The new grid pattern would offer more space for higher density residential area. Including cooperative housing that serves as a middle ground pathway to home ownership.





Questions for Plan Commission Consideration

- The SMP proposes a number of changes to the Comprehensive Plan GFLU Map. Proposed areas of change include: "Olin Triangle", Madison Mobile Home Park, Thorstad Focus Area, Badger and South Park Street.
- 2. Maximum Building Height Map Tallest building heights along major transportation corridors.
- 3. Proposed Town of Madison zoning
- 4. Future street network Highlighting the critical future street network needed to improve neighborhood connectivity.
- 5. Pedestrian/Bicycle Network Proposed Improvements

