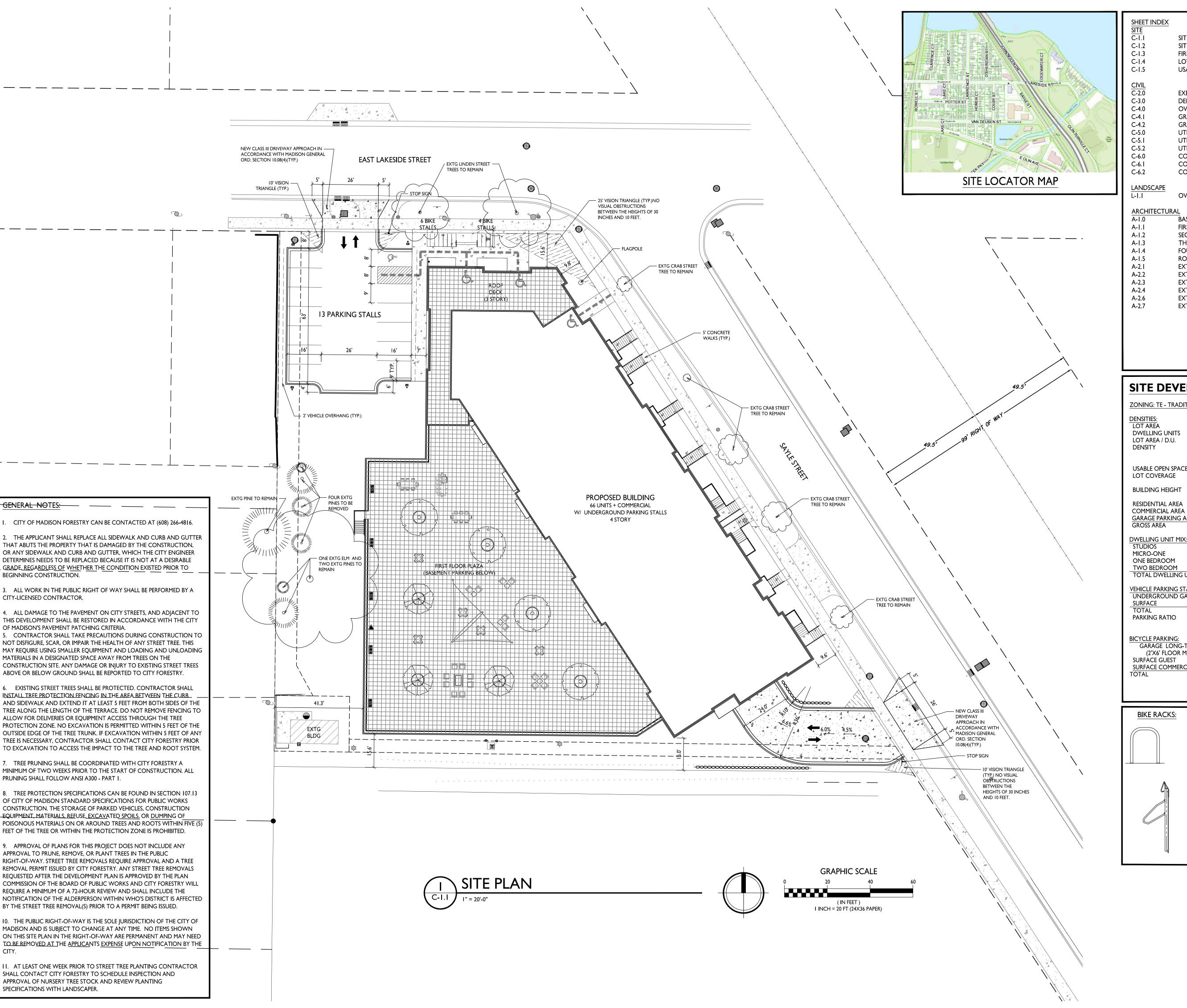
133 E Lakeside Street Contract 9043 MUNIS 13555

Developer: Avante Properties, LLC



Summary of Improvements:

- Sidewalk on E Lakeside Street and Sayle Stree
- Private service laterals for sanitary, storm, and water
- Street tree removals and replacements as approved by City Forestry





SITE DEVELOPMENT DATA

ZONING: TE - TRADITIONAL EMPLOYMENT DISTRICT

SITE PLAN

SITE LIGHTING FIRE ACCESS PLAN LOT COVERAGE USABLE OPEN SPACE

EXISTING CONDITIONS PLAN

GRADING PLAN - NORTH

GRADING PLAN - SOUTH

CONSTRUCTION DETAILS

CONSTRUCTION DETAILS

CONSTRUCTION DETAILS

OVERALL LANDSCAPE PLAN

BASEMENT PLAN FIRST FLOOR PLAN SECOND FLOOR PLAN

THIRD FLOOR PLAN

FOURTH FLOOR PLAN

EXTERIOR ELEVATIONS

EXTERIOR ELEVATIONS

EXTERIOR ELEVATIONS

EXTERIOR ELEVATIONS COLOR

EXTERIOR ELEVATIONS COLOR

EXTERIOR ELEVATIONS COLOR

ROOF PLAN

OVERALL GRADING & EROSION CONTROL PLAN

UTILITY PLAN - SANITARY SEWER & WATER UTILITY PLAN - STORM SEWER - NORTH

UTILITY PLAN - STORM SEWER - NORTH

DEMOLITION PLAN

LOT AREA 58,750 S.F./I.35 ACRES **DWELLING UNITS** 66 UNITS LOT AREA / D.U. 890 S.F./UNIT 48.8 UNITS/ACRE

ZONING REQUIREMENTS 1,480 S.F.(20 S.F./BEDROOM **USABLE OPEN SPACE** 38,736 S.F. (66%) 49,938 S.F. (85% MAX.) LOT COVERAGE

3-4 STORIES/60 5 STORIES/68

RESIDENTIAL AREA 61,138 S.F.

COMMERCIAL AREA 1,240 S.F. GARAGE PARKING AREA 27,750 S.F GROSS AREA

MICRO-ONE ONE BEDROOM TWO BEDROOM TOTAL DWELLING UNITS

VEHICLE PARKING STALLS UNDERGROUND GARAGE PARKING RATIO 1.3 STALLS/UNIT

ZONING REQUIREMENTS PROVIDED **BICYCLE PARKING:** GARAGE LONG-TERM (2'X6' FLOOR MOUNT) SURFÀCE GUEST 7 (10% OF TOTAL UNITS) SURFACE COMMERCIAL 2 (1/2,000 S.F. OR 2 MIN.) 76 BIKE STALLS 75 BIKE STALLS REQ'D

THE POST

PROJECT TITLE

ISSUED

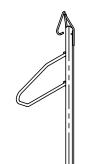
Issued for Land Use & UDC - May 6, 2020

Issued for UDC Submittal - July 15, 2020 Issued for Site Plan Review - January 29, 2021

BIKE RACKS:



INTERIOR & EXTERIOR FLOOR MOUNTED: "INVERTED U" TYPE. MADRAX UX OR SARIS BIKE DOCK



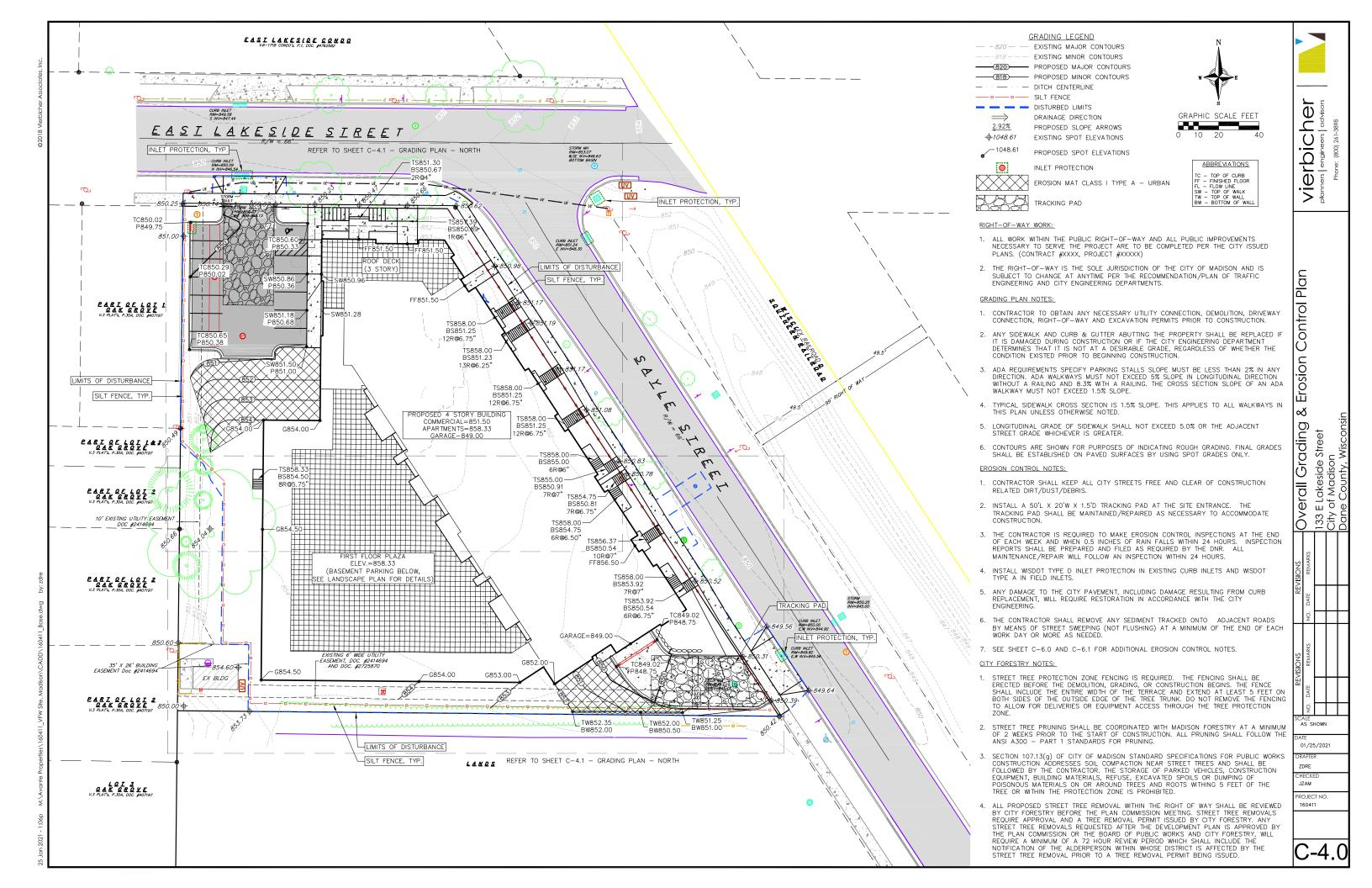
INTERIOR WALL MOUNTED: MADRAX VERTICAL RACK OR SARIS BIKE TRACK 131 E Lakeside Street Madison, WI

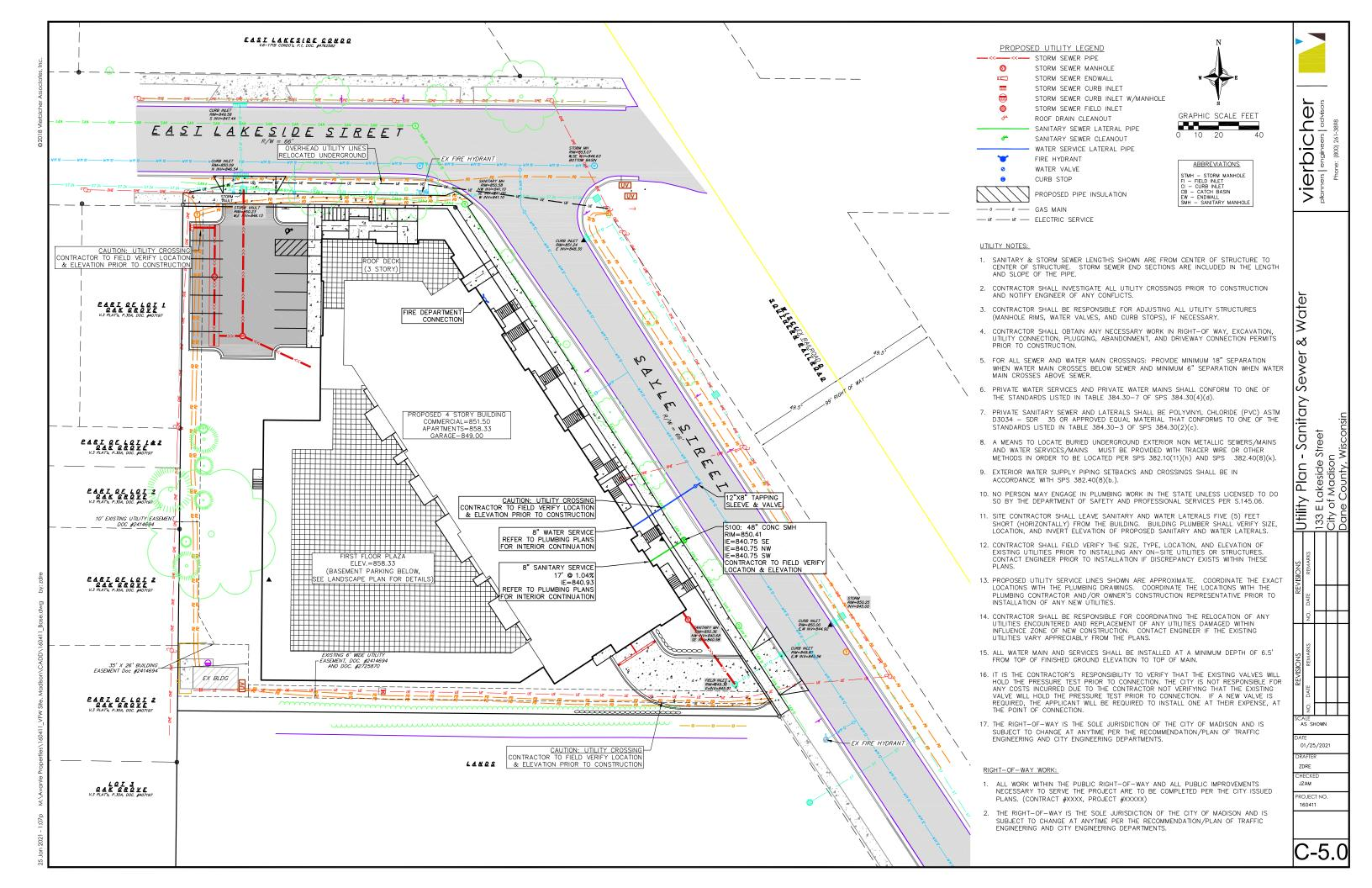
SHEET TITLE Site Plan

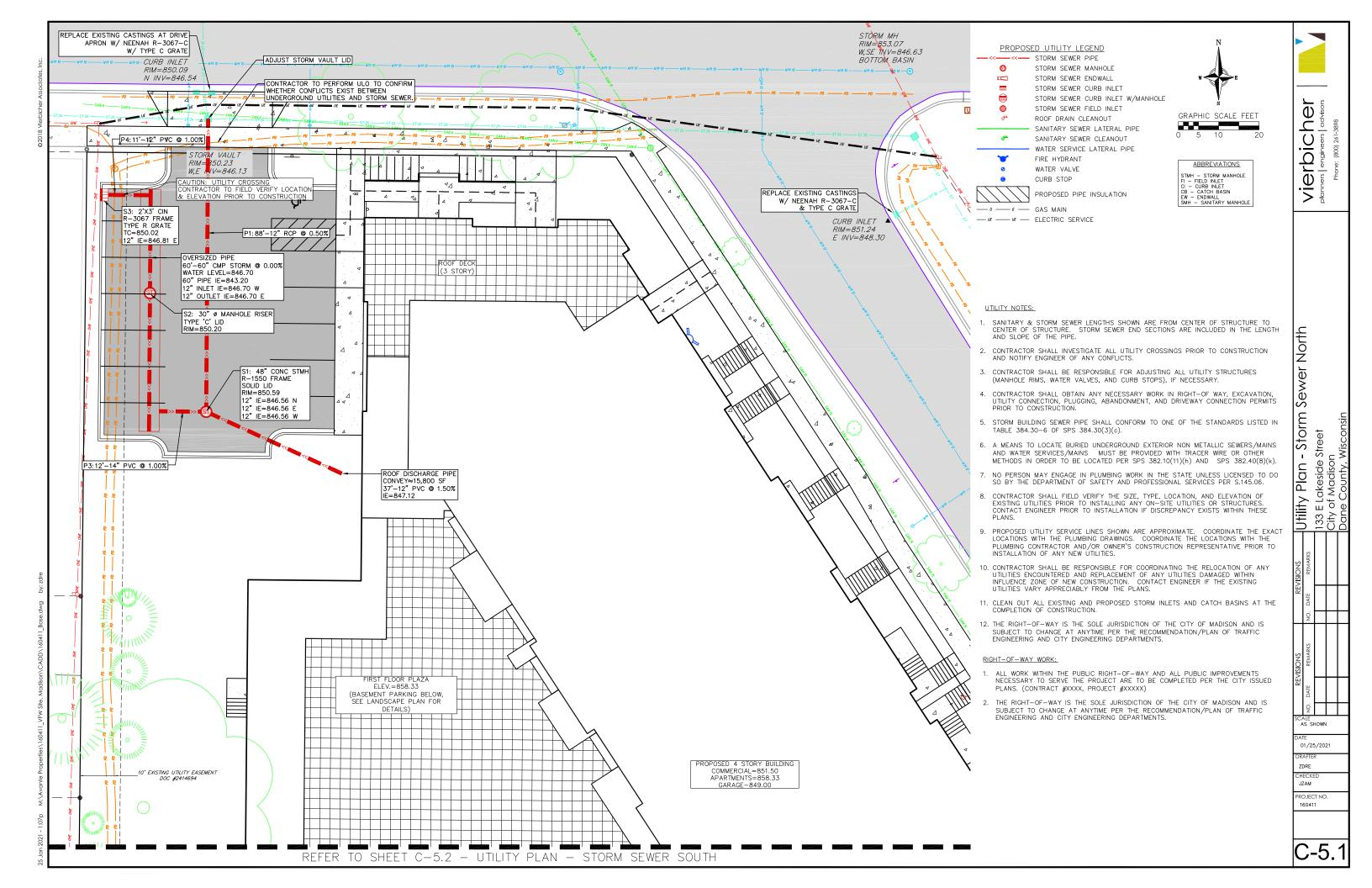
SHEET NUMBER

PROJECT NO.

© 2013 Knothe & Bruce Architects, LLC







GENERAL NOTES

A) Areas labeled "Brown Colored Wood Mulch" to receive a mixture of recycled wood

Plant Material List


Broadleaf Dec	ciduous			
Quantity	Code Name	Common Name	Scientific Name	Planting Size
4	RPM	Redpointe Red Maple	Acer Rubrum 'frank Jr.'	2" B&B
3	AHH	Amer Hornbeam	Carpinus Caroliniana	2 I/2" B&B
I	СНВ	Common Hackberry	Celtis Occidentalis	2" B&B
4	TCHT	Thnls Cockspur Hawthorn (tf)	Crataegus Crus-Galli Var Iner (tf)	2" B&B
5	GPO	Green Pillar Pin Oak	Quercus Palustris 'pringreen'	2" B&B
1	RO	Red Oak	Quercus Rubra	2 I/2" B&B
Conifer Everg	green			
Quantity	Code Name	Common Name	Scientific Name	Planting Size
22	MBJ	Mountbatten Juniper	Juniperus Chinen 'mountbatten'	5' B&B
3	DAR	Danica Arborvitae	Thuja Occidentalis 'danica'	#3 CONT.
Perennial				
Quantity	Code Name	Common Name	Scientific Name	Planting Size
44	KFG	Karl Foerster's Feather Reed Grass	Calamagrostis Acutiflora 'karl Foerster'	#I CONT.
15	SBOG	Sapphire Blue Oat Grass	Helictotrichon Sempervirens 'saphirsprudel'	#I CONT.
21	GBES	Goldsturm Black-Eyed Susan	Rudbeckia Ful Var Sullivan 'goldsturm'	#I CONT.
79	PRD	Prairie Dropseed	Sporobolus Heterolepis	#I CONT.
Shrub				
Quantity	Code Name	Common Name	Scientific Name	Planting Size
20	GBC	Glossy Black Chokeberry	Aronia Melanocarpa Var Elata	#5 CONT.
2	TWN	Tiny Wine Ninebark	Physocarpus Opulifolius 'smpotw'	#3 CONT.
13	LJAV	Little Joe Arwd Viburnum	Viburnum Dentatum 'klmseventeen'	#5 CONT.
10	NV	Nannyberry Viburnum	Viburnum Lentago	4' B&B

MADISON LANDSCAPE WORKSHEET

Zoning District: Current is SE and Proposed is TE Total square footage of developed area	7,120 SF
Total square footage of first 5 acres of developed area ÷ 300 squar	e feet =24 Landscape Units
Total square footage of 0 additional acres of developed area ÷ 100	square feet =0 Landscape Units
NUMBER OF LANDSCAPE POINT REQUIRED	
24 Landscape Units x 5 landscape points for first 5 acres	120 points
	• • • • • • • • • • • • • • • • • • •
0 Landscpe Units x I landscape point for additional 0 acres	
TOTAL LANDSCAPE POINTS REQURED	120 points

	Point	N	EW	EXIS	TING		
PLANT TYPE or ELEMENT	Value	Qty.	Points Achieved	Qty.	Points Achieved		
Overstory Deciduous Tree : 2-1/2" (dbh)	35	14	490		35		
Tall Evergreen Tree : 5-6 feet tall	35	0	0	6	210		
Ornamental Tree : I-I/2" Caliper (dbh)	15	4	60				
Upright Evergreen Shrub : 3-4 feet tall	10	22	220				
Shrub, deciduous : 3 gallon / 12"-24"	3	45	135				
Shrub, evergreen : 3 gallon / 12"-24"	4	3	12				
Ornamental grass/perennial :Igallon / 8"-18"	2	159	318				
Ornamental / Decorative fencing or wall	4 per 10 l.f.						
Existing significant specimen tree	I4 per Cal. In.					TOTAL	
Landscape furniture for public seating and /or transit connections	5 per 'seat'					POINTS PROVIE	
	Sub	Totals	1,235	+	245	= 1,48	

Street Frontage Landscape Required	
Street Frontage = 422 LF	
Canopy Trees Required: I per 30 LF Frontage =	. 14
Shrubs Required : 5 per 30 LF Frontage =	70
Street Frontage Landscape Supplied	
Proposed Canopy Trees = 16	
Proposed Shrubs = 70	





20 40 60 ALE, I"=20' 0"

the bruce company
OF WISCONSIN INC.

LANDSCAPE ARCHITECTS
LANDSCAPE CONTRACTORS

2830 PARMENTER STREET
P.O. BOX 620330
MIDDLETON, WI 53562-0330

TEL (608) 836-7041
FAX (608) 831-6266

33 EAST LAKESIDE ST

Ш

Checked By: SS Drawn By: 5/01/20 RS

Revised: 7/15/20 RS Revised: 7/23/20 RS Revised: 1/25/21 RS Revised: Revised: Revised: Revised:

Revised:
Revised:
Revised:
Revised:
Revised:
Revised:

L-1.1

This plan made exclusively for the party named in the title block. It remains the property of The Bruce Company of Wisconsin, Inc. and may not be reproduced or implemented in whole or part by any method without prior written consent of The Bruce Company of Wisconsin, Inc.