

0.01-B PROPOSED OVERALL SITE PLAN 0.01-SC PROPOSED STREET/SIDEWALK CLOSURE

0.02 ZONING ANALYSIS (T-1 SITE CONTEXT

SITE CONTEXT XT-3 SITE CONTEXT

XT-4 SITE CONTEXT

2.01 SITE GRADING PLAN

2.02 EROSION CONTROL PLAN

C6.01 SITE DETAILS

C6.02 SITE DETAILS

.01 STREETSCAPE AND LANDSCAPE PLAN

.01 FIRST (GROUND) FLOOR PLAN

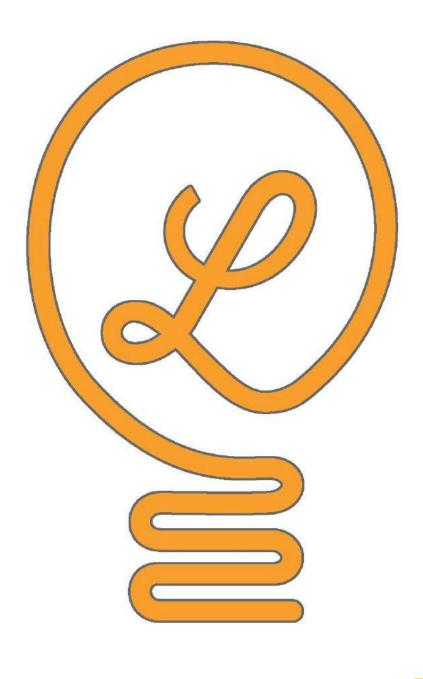
02 SECOND FLOOR PLAN

DI BUILDING ELEVATIONS BUILDING ELEVATIONS

BUILDING RENDERINGS

BUILDING RENDERINGS .03 BUILDING RENDERINGS

UNIT MIX			
UNIT NUMBER		BEDROOMS	BATHROOMS
101		1	2
102		1	2
103		1	2
104		1	2
COMMERCIAL		0	0
4 UNITS	TOTALS	4	8



216 S. HAMILTON ST.

DEVELOPER LUMINOUS, LLC 216 S. HAMILTON STREET, MADISON, WI 53703

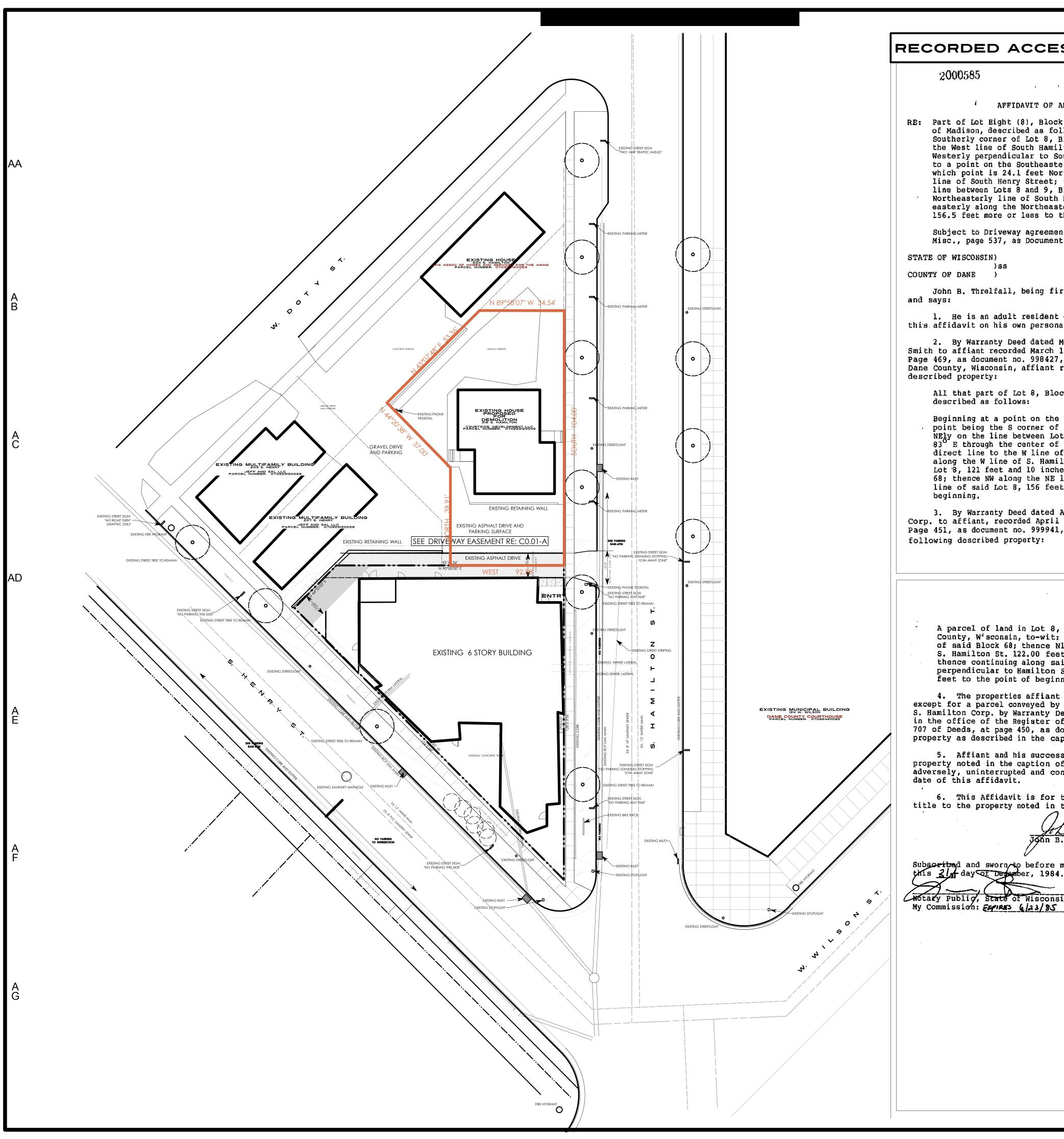
ARCHITECT POPULANCE, LLC 216 S. HAMILTON STREET, MADISON, WI 53703

STRUCTURE FINK/HOREJSH N9494 STATE ROAD 69, NEW GLARUS, WI 53574

CIVIL WYSER ENGINEERING, INC. 999 FOURIER DRIVE, MADISON, WI 53717

LANDSCAPE POPULANCE, LLC 216 S. HAMILTON STREET, MADISON, WI 53703

SURVEYING
ISTHMUS SURVEYING
450 N. BALDWIN ST., MADISON, WI 53717



RECORDED ACCESS/DRIVEWAY EASEMENT

2000585

VOL 9603 PAGE 93

AFFIDAVIT OF ADVERSE POSSESSION

RE: Part of Lot Eight (8), Block Sixty-eight (68), in the City of Madison, described as follows: Beginning at the Southerly corner of Lot 8, Block 68; thence Northerly along the West line of South Hamilton Street 128.33 feet; thence Westerly perpendicular to South Hamilton Street 92.88 feet to a point on the Southeasterly line of Lot 9, Block 68, which point is 24.1 feet Northeast of the Northeasterly line of South Henry Street; thence Southwesterly on the line between Lots 8 and 9, Block 68, 24.1 feet to the Northeasterly line of South Henry Street; thence Southeasterly along the Northeasterly line of South Henry Street . 156.5 feet more or less to the point of beginning.

Subject to Driveway agreement as set forth in Volume 347 of Misc., page 537, as Document No. 999942.

STATE OF WISCONSIN)

) នន COUNTY OF DANE)

John B. Threlfall, being first duly sworn, on oath deposes and says:

1. He is an adult resident of Madison, Wisconsin, and makes this affidavit on his own personal knowledge.

2. By Warranty Deed dated March 15, 1960, from Elizabeth Walker Smith to affiant recorded March 16, 1960, in Volume 706 of Deeds, at Page 469, as document no. 998427, Office of the Register of Deeds for Dane County, Wisconsin, affiant received title to the following described property:

All that part of Lot 8, Block 68, in the City of Madison, described as follows:

Beginning at a point on the NE line of S. Henry St., said point being the S corner of Lot 9 in said Block 68; thence NELy on the line between Lots 8 and 9, 32.0 feet; thence S 83° E through the center of a well, as now located, in direct line to the W line of S. Hamilton St.; thence S along the W line of S. Hamilton St. and the E line of said Lot 8, 121 feet and 10 inches to the S corner of said Block 68; thence NW along the NE line of S. Henry St. and the SW line of said Lot 8, 156 feet and 6 inches to the point of beginning.

3. By Warranty Deed dated April 11, 1960, from 204 S. Hamilton Corp. to affiant, recorded April 11, 1960, in volume 707 of Deeds, at Page 451, as document no. 999941, affiant received title to the following described property:

VOL 9603 PAGE 94

A parcel of land in Lot 8, Block 68, City of Madison, Dane County, Wisconsin, to-wit: Commencing at the Sly corner of said Block 68; thence Nly along the W line of S. Hamilton St. 122.00 feet to the point of beginning; thence continuing along said W line 6.33 feet; thence Wly perpendicular to Hamilton St. 46.27 feet; thence SEly 46.70 feet to the point of beginning.

4. The properties affiant received as noted in 2 and 3 hereof except for a parcel conveyed by affiant and his wife to 204 S. Hamilton Corp. by Warranty Deed dated April 11, 1960, and recorded in the office of the Register of Deeds on April 11, 1960, in volume 707 of Deeds, at page 450, as document no. 999940, comprise the same property as described in the caption hereof.

5. Affiant and his successors in title have occupied the property noted in the caption of this affidavit openly, notoriously, adversely, uninterrupted and continuously, from April 11, 1960 to the date of this affidavit.

6. This Affidavit is for the purpose of clearing any clouds on title to the property noted in the caption hereof.

3 9 30 RUL II. MAH ISTER OF Subscribed and sworn to before me this 21 day of December, 1984.

This instrument was drafted by: Louderman, Hayes, Van Camp, Priester, Strother & Schwartz, S.C. 222-S.Bedford Mad, WI 53-703



LEGAL DESCRIPTION

ORIGINAL PLAT, PRT LOTS 7, 8 AND 9 DESC AS FOL COM AT S COR LOT 8 TH N 128.33 FT TO POB; TH S 89 DEG 30 MIN 38 SEC W 45.5 FT; TH N 00 DEG 29 MIN 22 SEC W 39.91 FT; TH N 44 DEG 50 MIN W 37 FT; TH N 45 DEG 07 MIN 48 SEC E 54.21 FT; TH E 34.54 FT; TH S 103.97 FT TO POB, BLOCK 68

PLAN COMMISSION SUBMITTAL: DEMOLITION REQUEST

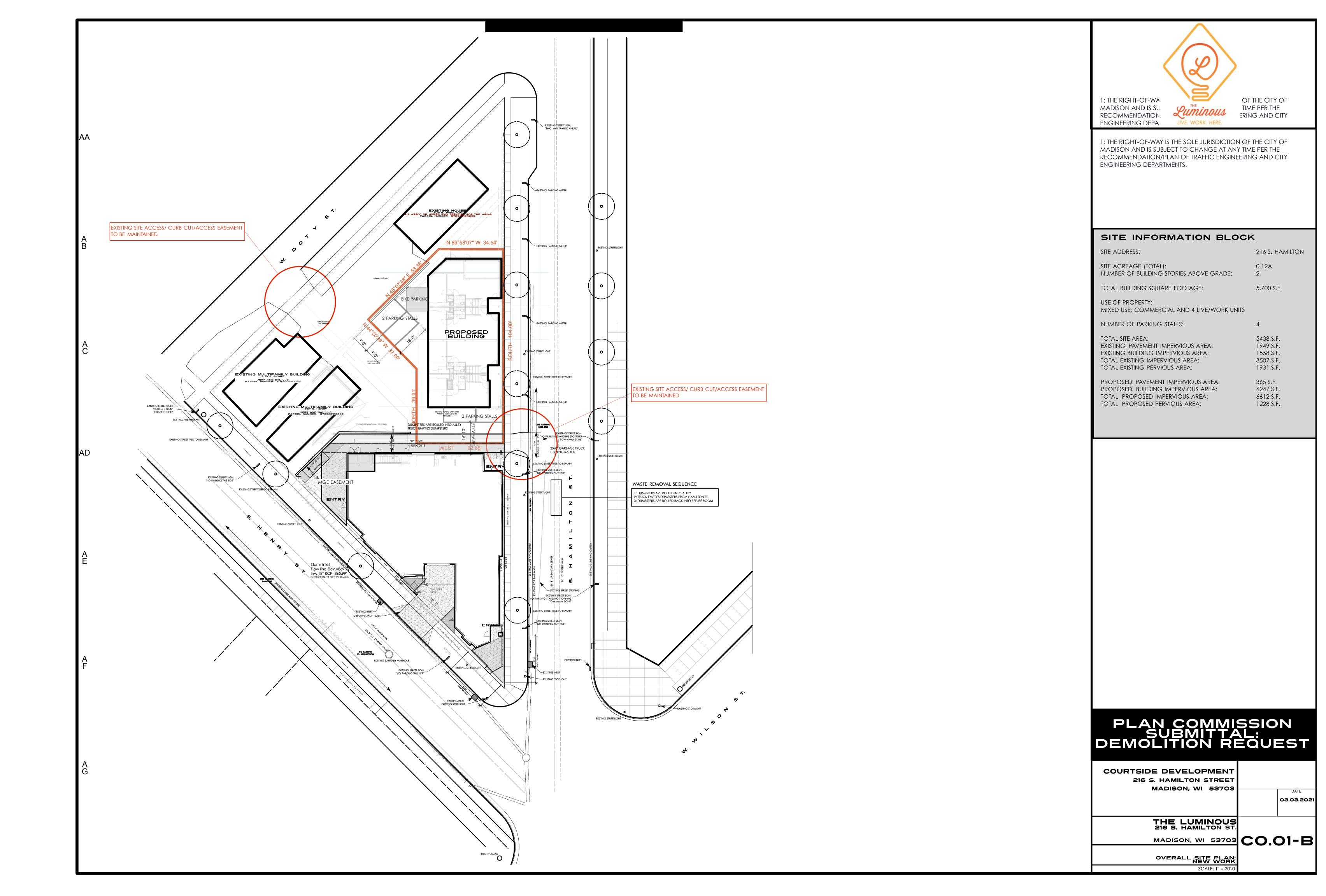
COURTSIDE DEVELOPMENT 216 S. HAMILTON STREET MADISON, WI 53703

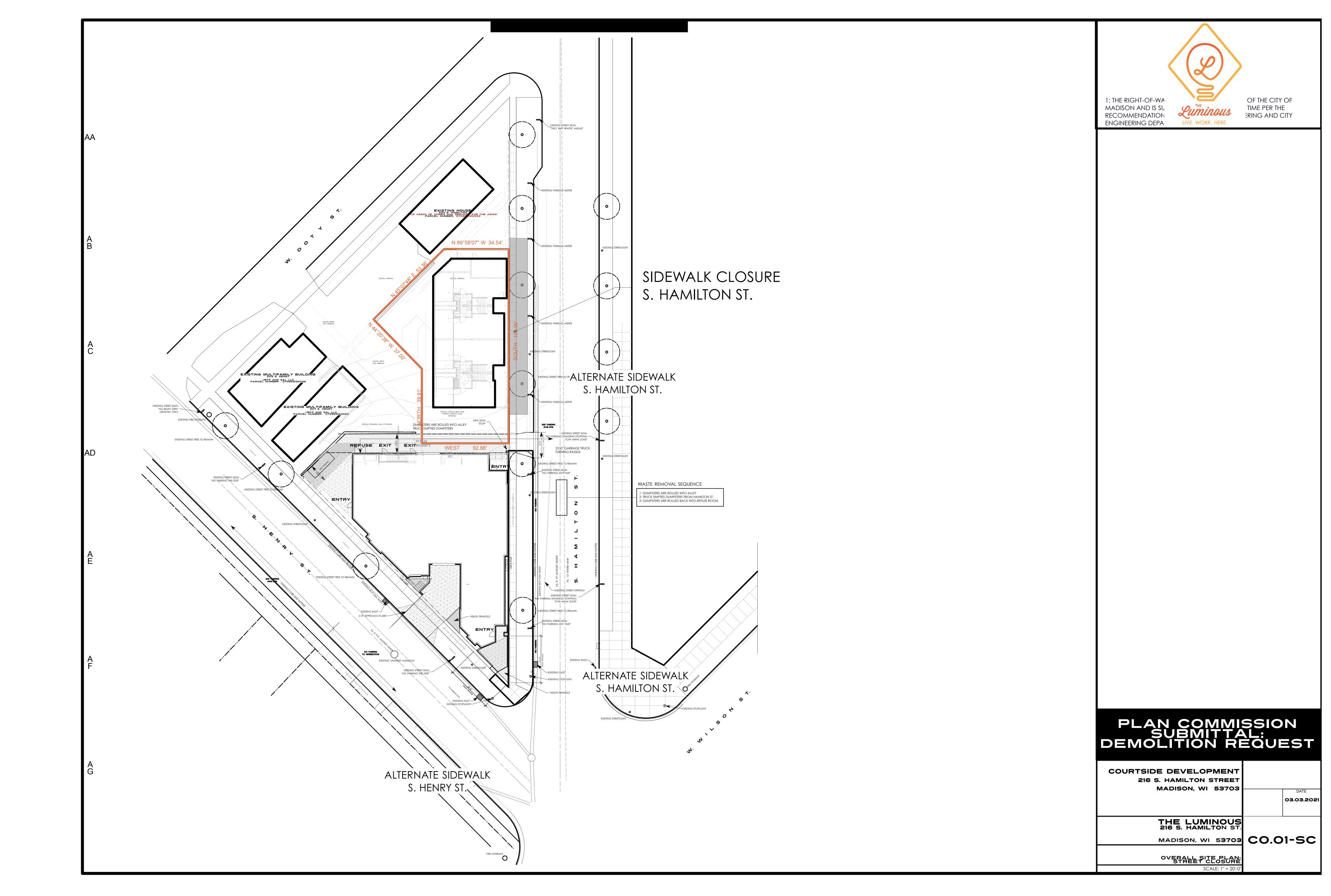
03.03.2021

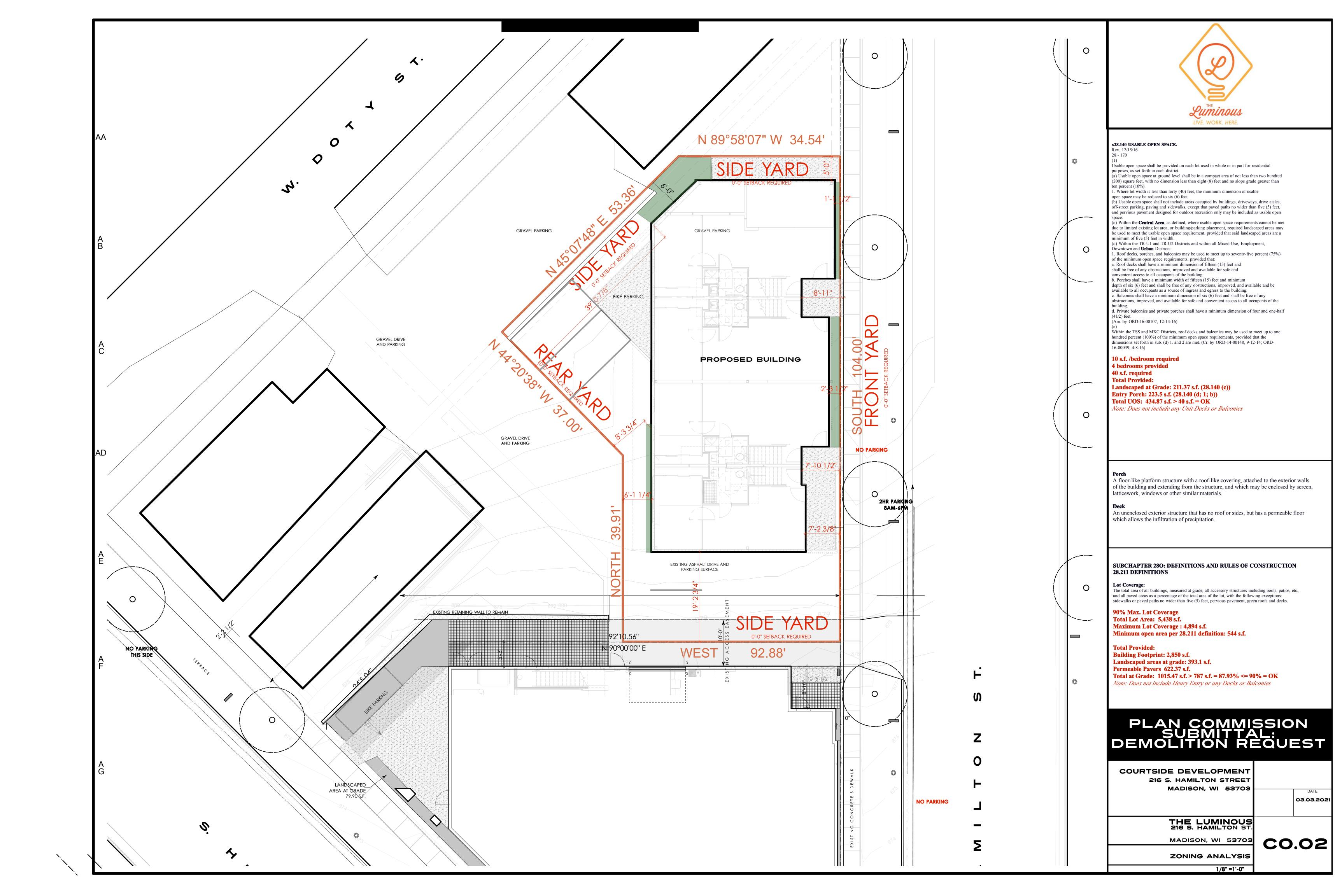
THE LUMINOUS 216 S. HAMILTON ST.

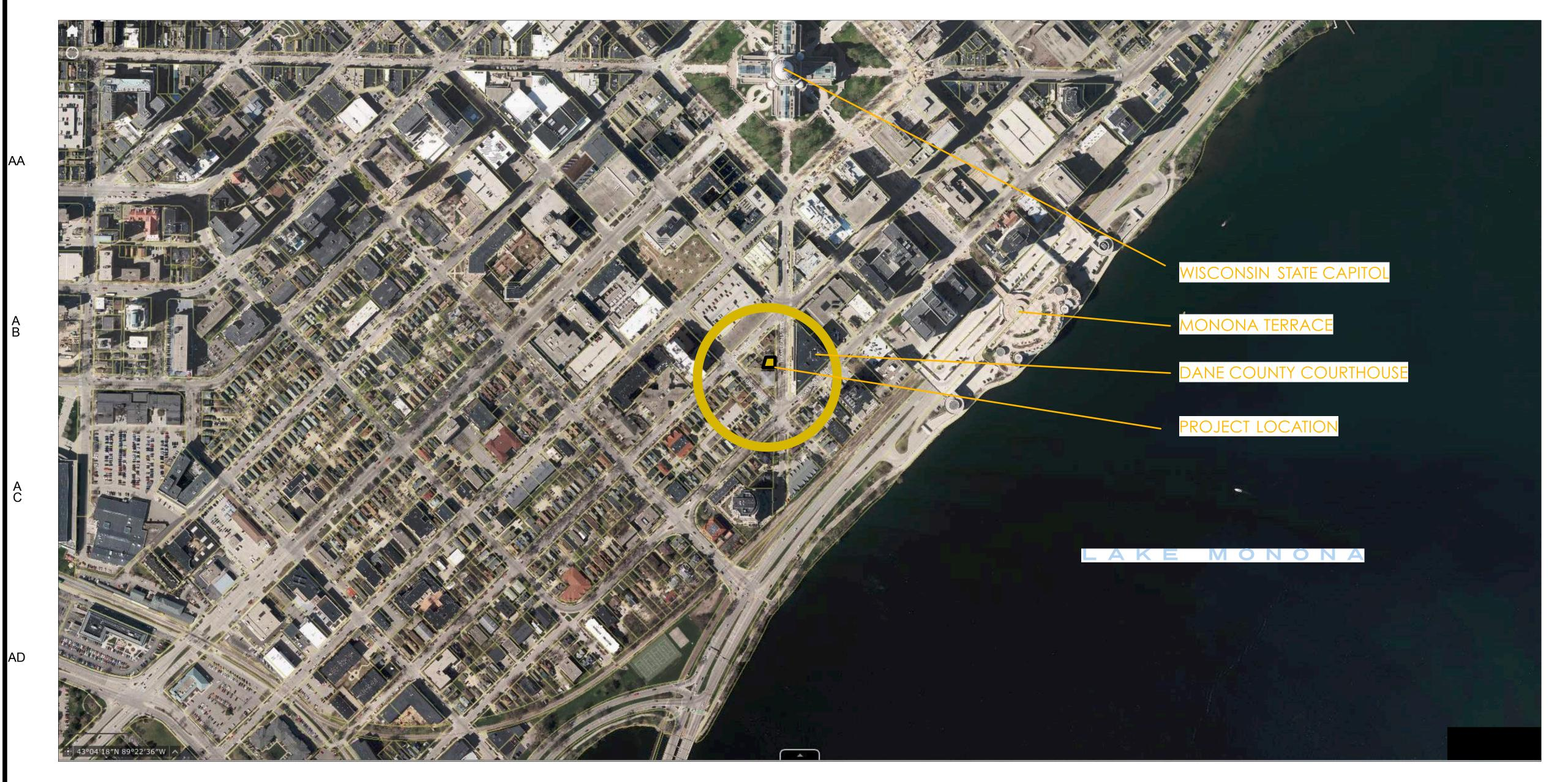
MADISON, WI 53703 CO.OI-A OVERALL SITE PLAN: EXISTING CONDITIONS

SCALE: 1" = 20
















PARCEL INFORMATION

ADDRESS

216 S. Hamilton Street

EXISTING IMPROVEMENTS2 story wood and masonry office building built in 1858.

Current structure has been modified extensively over the years from single family to commercial use.

CURRENT ENTRIES

Front entry at Hamilton St. and rear entry in Alley

CURRENT AUTOMOBILE PARKING

Gravel/asphalt surface lot for 6 cars. Entry off Hamilton and Doty Streets via shared access easement with adjacent property

EXISTING RESIDENTIAL UNITS PROPOSED FOR DEMOLITION

PLAN COMMISSION SUBMITTAL: DEMOLITION REQUEST

COURTSIDE DEVELOPMENT 216 S. HAMILTON STREET MADISON, WI 53703

03.03.2021

THE LUMINOUS 216 S. HAMILTON ST.

CONTEXT

CXT.1





UP HAMILTON TO CAPITOL





Luminous

LIVE WORK HERE

PROJECT CONTEXT

Project site is in an intensive urban corridor surrounded by a mixture of uses that are essential for a dynamic urban environment.

Directly east of the site is the Dane County Courthouse (2003) which provides a modern and stable backdrop to the Bassett neighorhood. during the weekday. There is a great deal of pedestrian activity at the main entrance to the Courthouse along Hamilton, however, after 4:00 pm, the amount of activity decreases substantially and the Hamilton corridor is very quiet.

West of the site is a mix of owner occupied and rental houses and new structures. These structures vary in height from 2-5 stories and date from before the turn of the 20th century to the past 15 years.

The current mix of housing options is essential to maintain a vibrant and active neighborhood and Downtown.

The massing of the existing neighborhood is perfectly aligned with the proposed project, stepping down from east to west, allowing sunlight and views to be maintained for all existing properties.

PLAN COMMISSION SUBMITTAL: DEMOLITION REQUEST

COURTSIDE DEVELOPMENT 216 S. HAMILTON STREET MADISON, WI 53703

DATE 03.03.2021

THE LUMINOUS 216 S. HAMILTON ST. MADISON, WI 53703

CONTEXT

CXT.2

G

P HAMILTON TO CA







COURTHOUSE ACROSS HAMILTON





UP ON HAMILTON



PLAN COMMISSION SUBMITTAL: DEMOLITION REQUEST

COURTSIDE DEVELOPMENT 216 S. HAMILTON STREET MADISON, WI 53703

03.03.2021

THE LUMINOUS 216 S. HAMILTON ST.

CONTEXT

MADISON, WI 5**3703** CXT.3



HENRY STREETSCAPE







PLAN COMMISSION SUBMITTAL: DEMOLITION REQUEST

COURTSIDE DEVELOPMENT

216 S. HAMILTON STREET MADISON, WI 53703

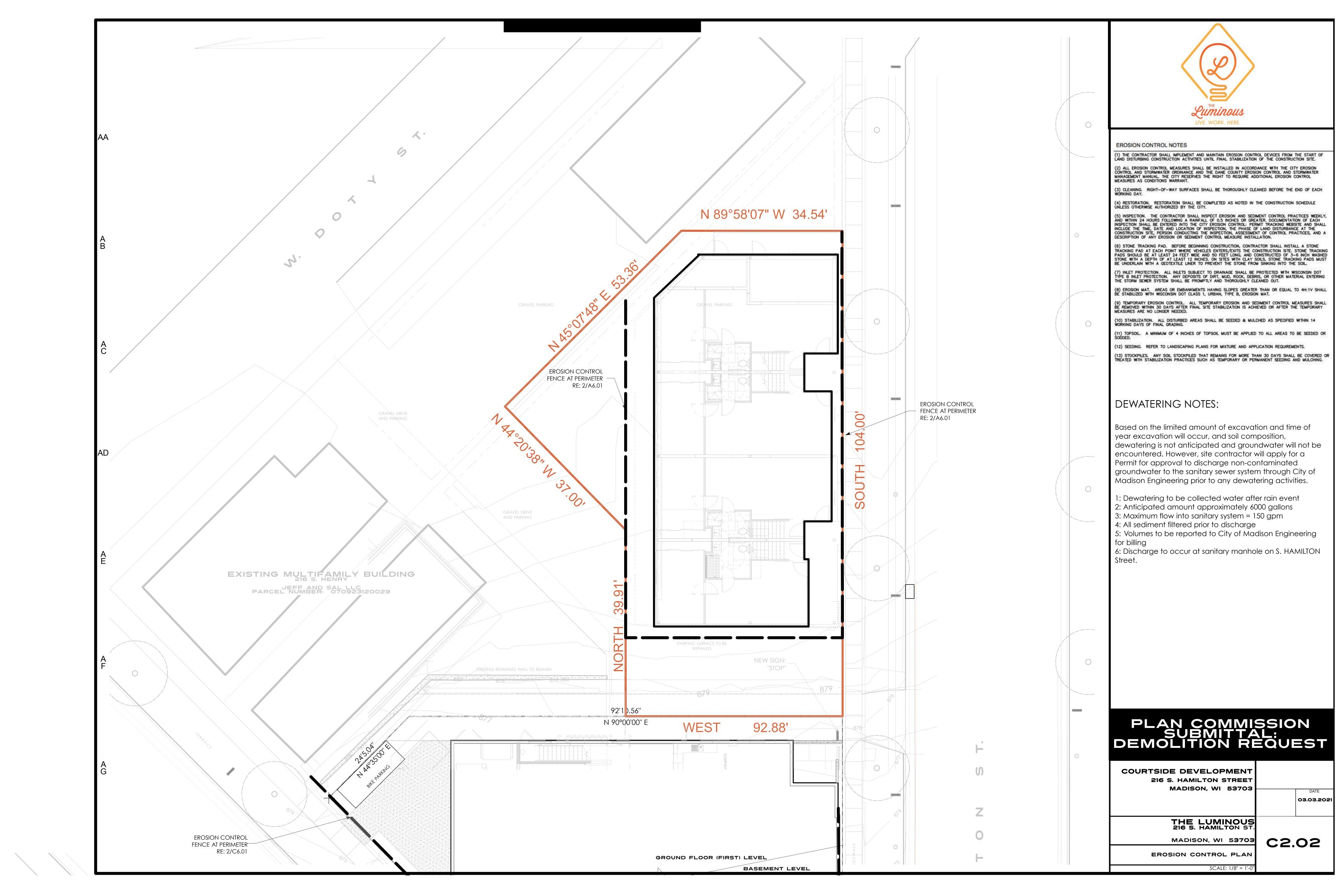
03.03.2021

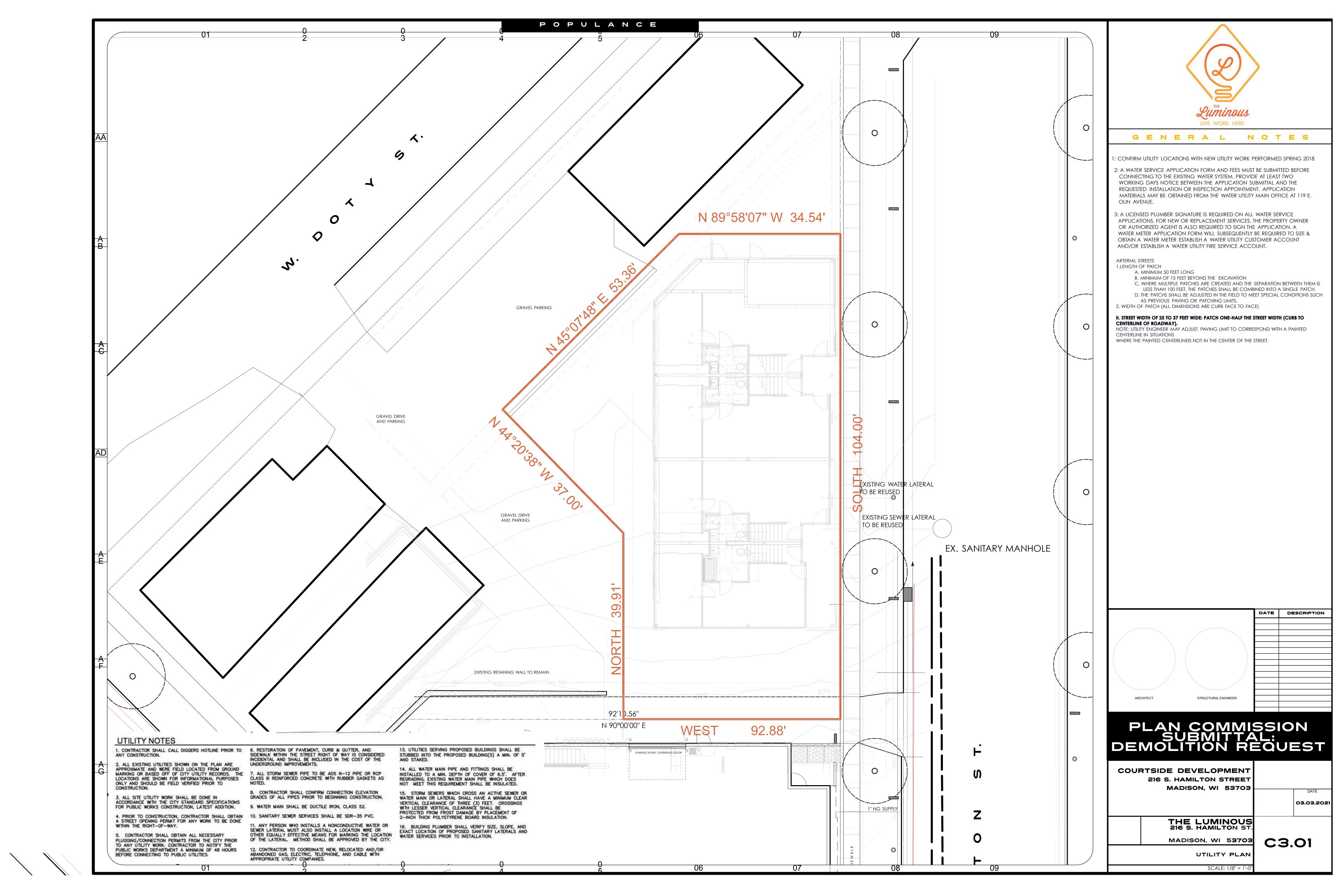
THE LUMINOUS 216 S. HAMILTON ST.

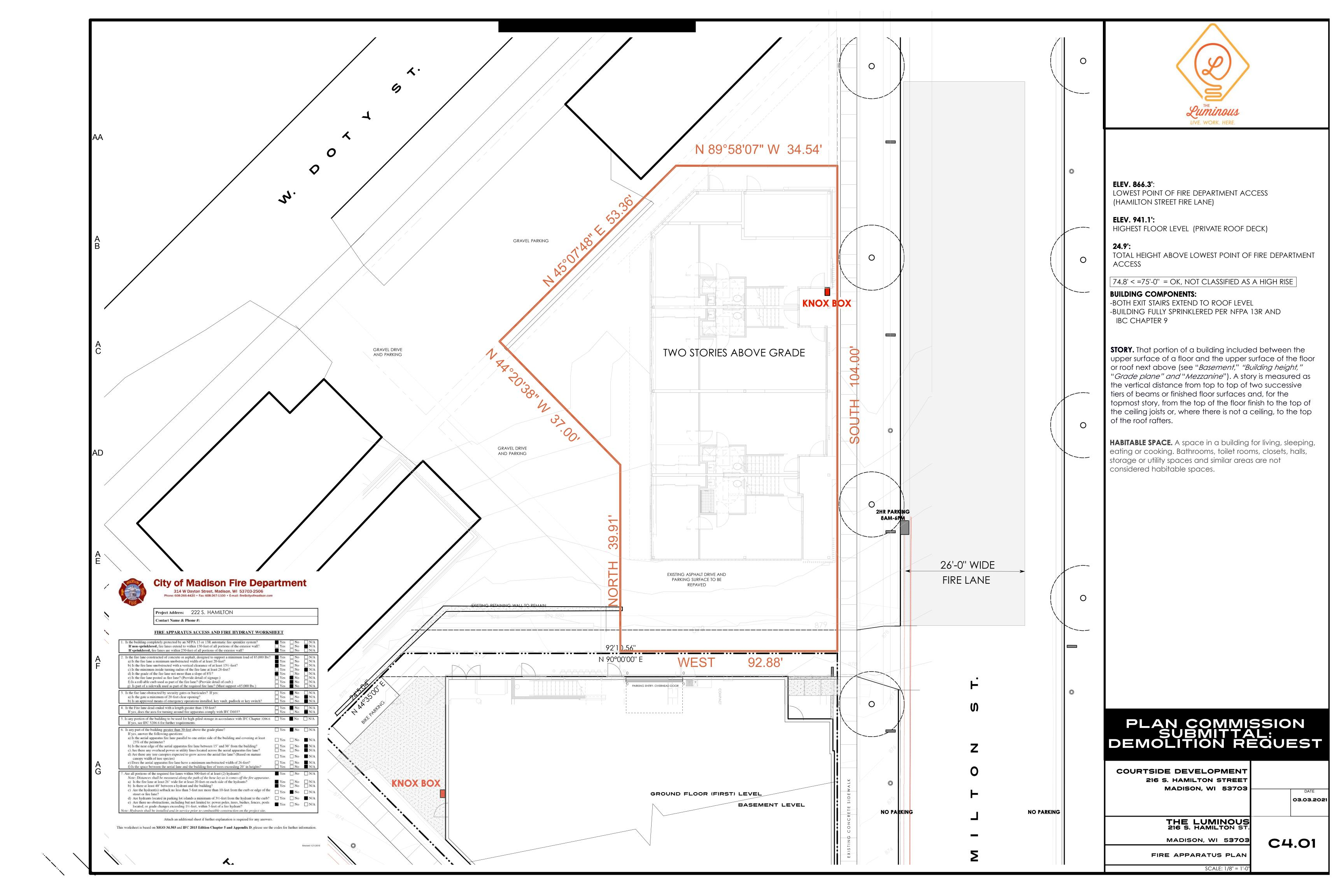
CONTEXT

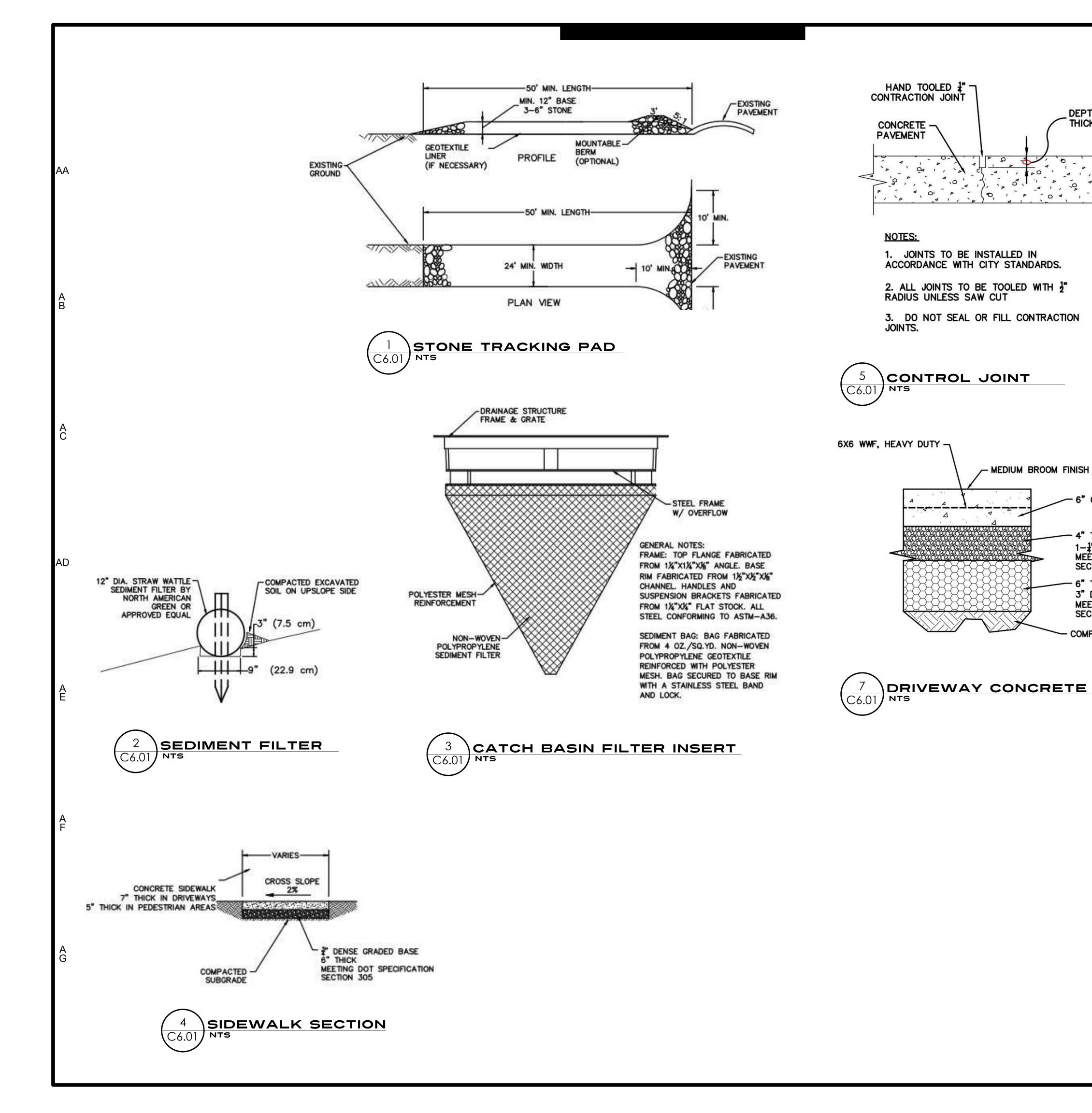
CXT.4













DEPTH 1 TO 3 SLAB

- 6" CONCRETE PAVEMENT

1-₹" DENSE GRADED BASE MEETING DOT SPECIFICATION

3" DENSE GRADED BASE

MEETING DOT SPECIFICATION

4" THICK -

SECTION 305

6" THICK -

SECTION 305

- COMPACTED SUBGRADE

THICKNESS

PLAN COMMISSION SUBMITTAL: DEMOLITION REQUEST

COURTSIDE DEVELOPMENT 216 S. HAMILTON STREET MADISON, WI 53703

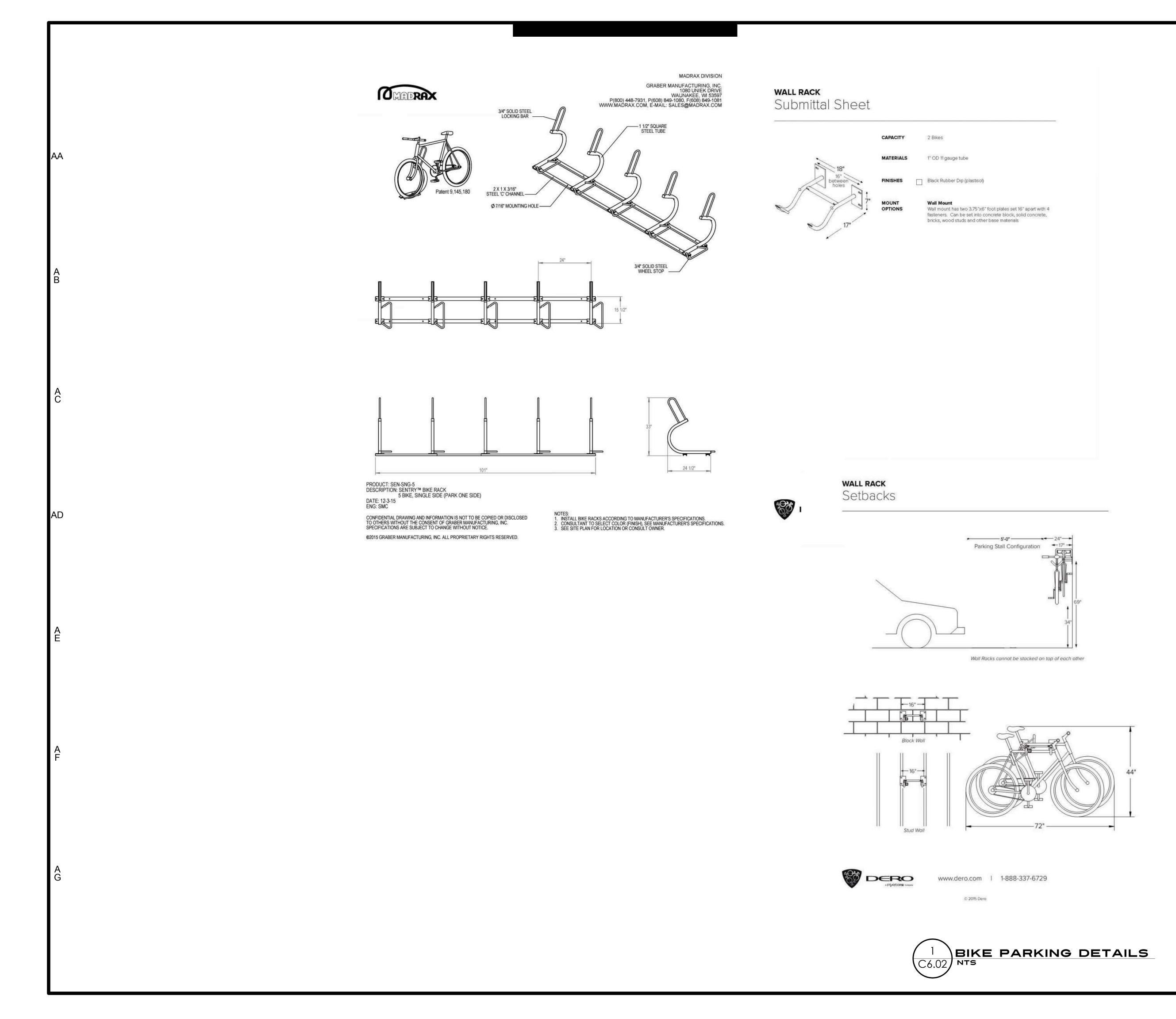
O3.O3.2O21

THE LUMINOUS 216 S. HAMILTON ST. MADISON, WI 53703

C6.01

SITE DETAILS

SCALE: NTS





PLAN COMMISSION SUBMITTAL: DEMOLITION REQUEST

COURTSIDE DEVELOPMENT 216 S. HAMILTON STREET

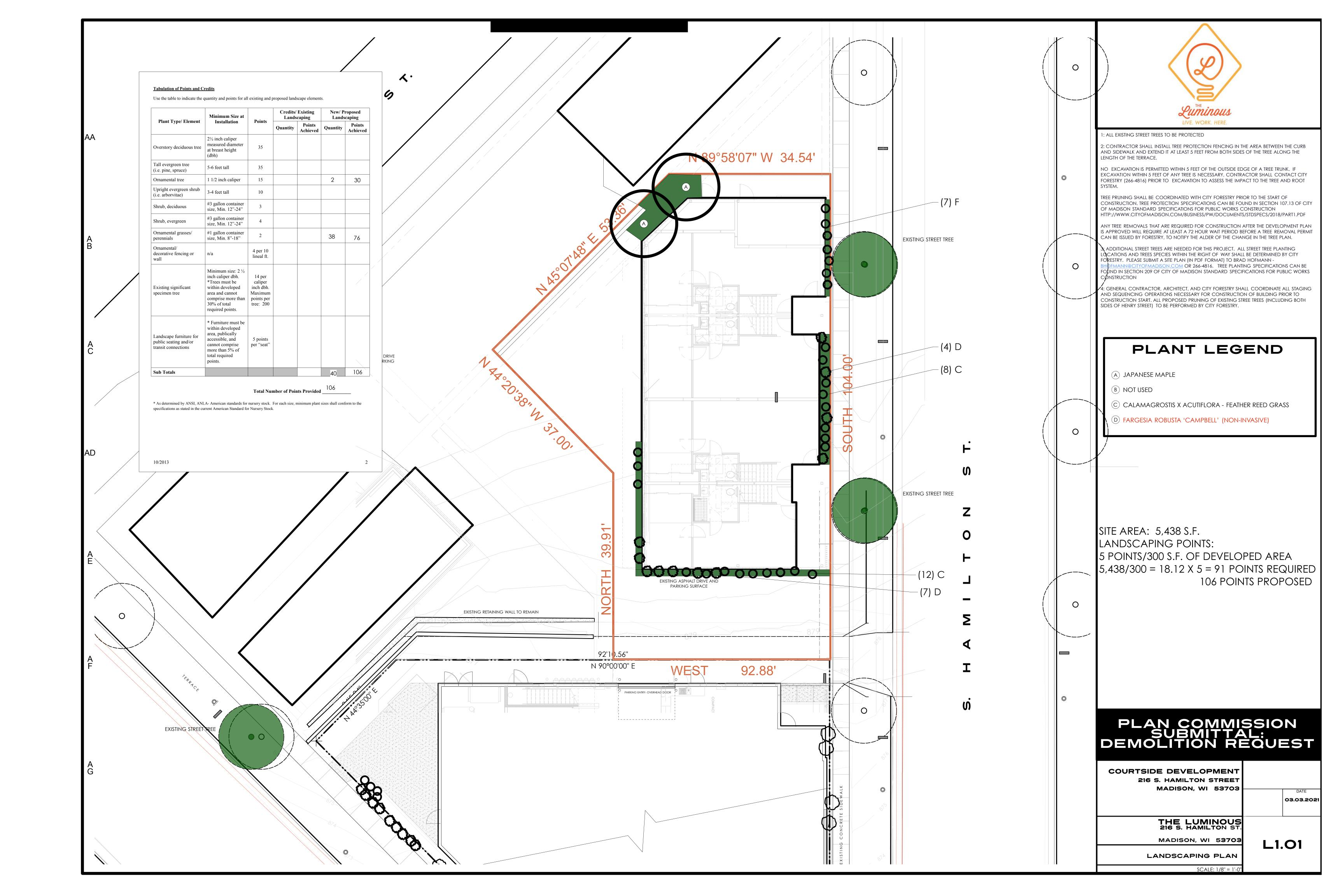
> MADISON, WI 53703 03.03.2021

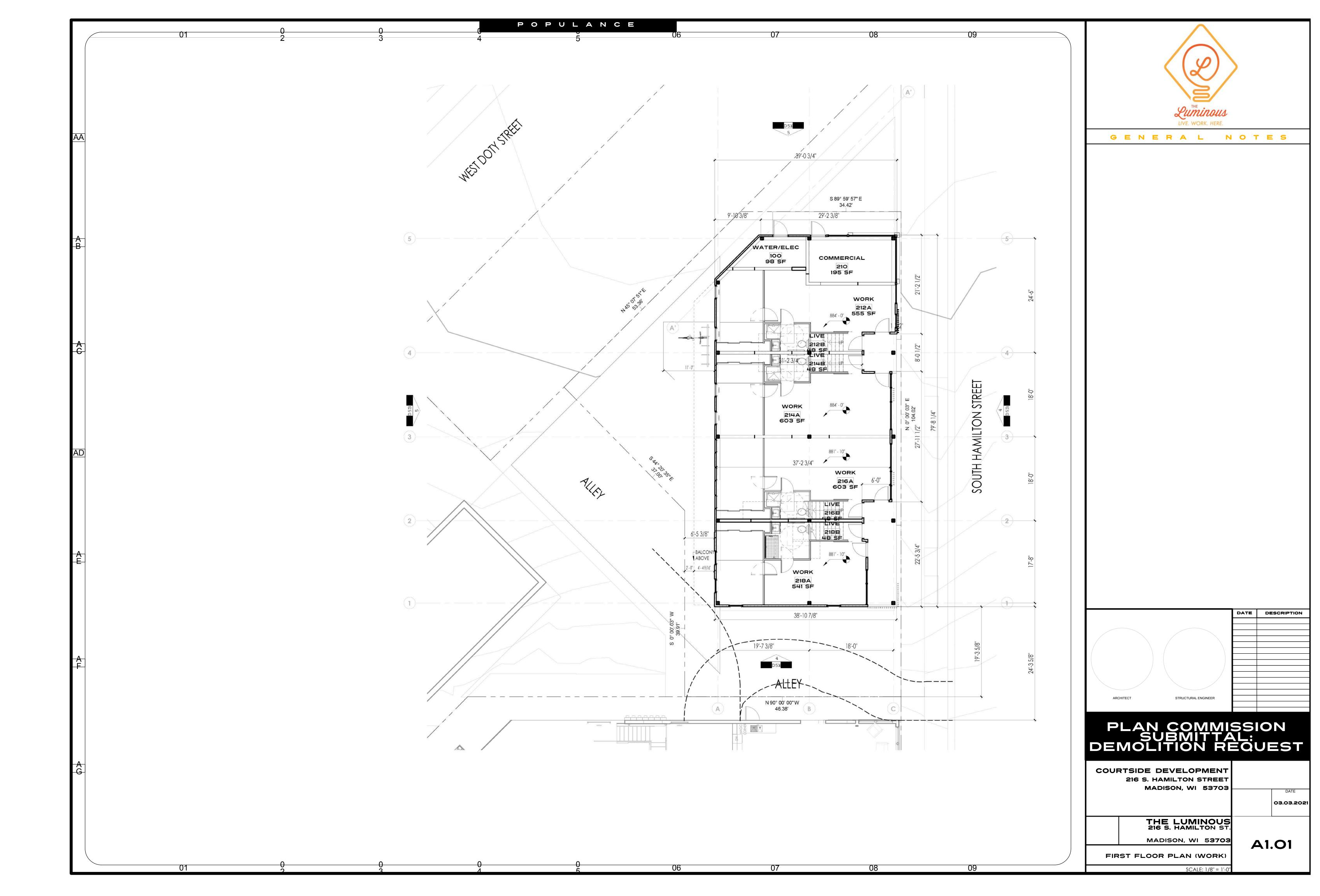
THE LUMINOUS 216 S. HAMILTON ST.

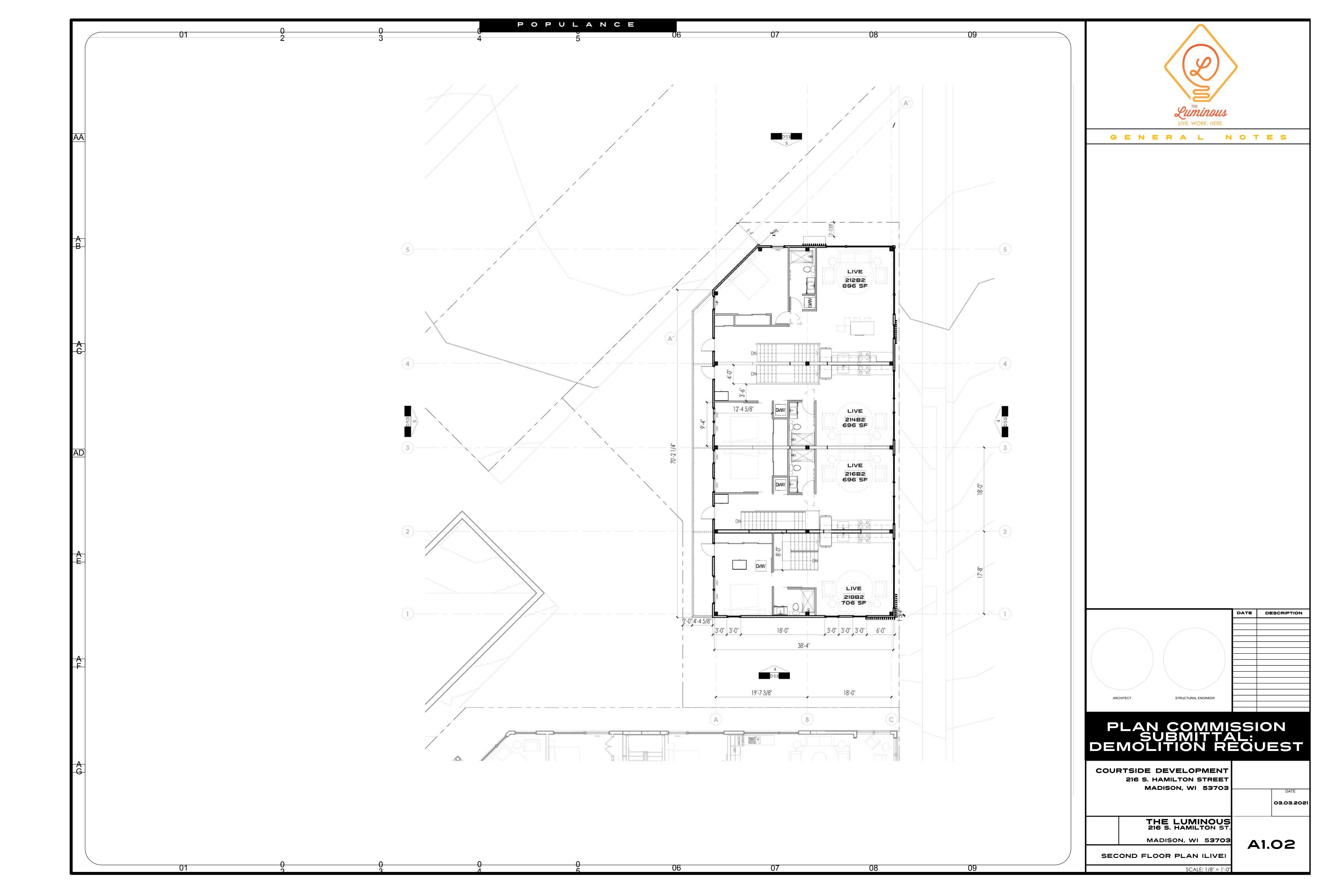
MADISON, WI 5**3703** C6.02

SITE DETAILS

SCALE: NTS



















PLAN COMMISSION SUBMITTAL: DEMOLITION REQUEST

COURTSIDE DEVELOPMENT 216 S. HAMILTON STREET

MADISON, WI 53703

THE LUMINOUS 216 S. HAMILTON ST.

MADISON, WI 5**3703**

RENDERINGS

A5.02

03.03.2021

A

A

A

AD

P

Ą

G

