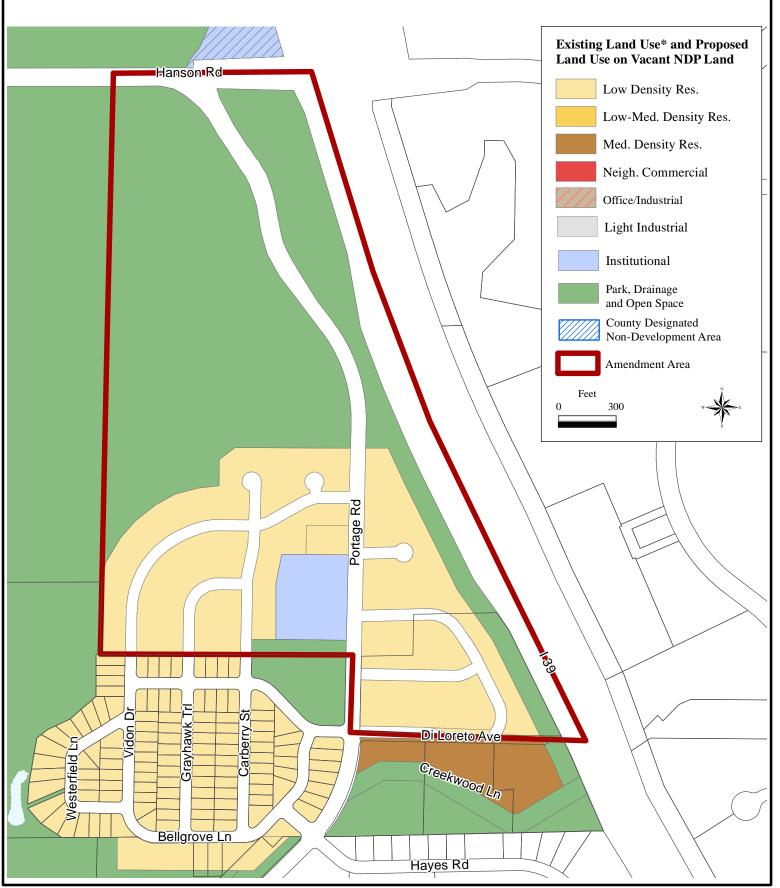
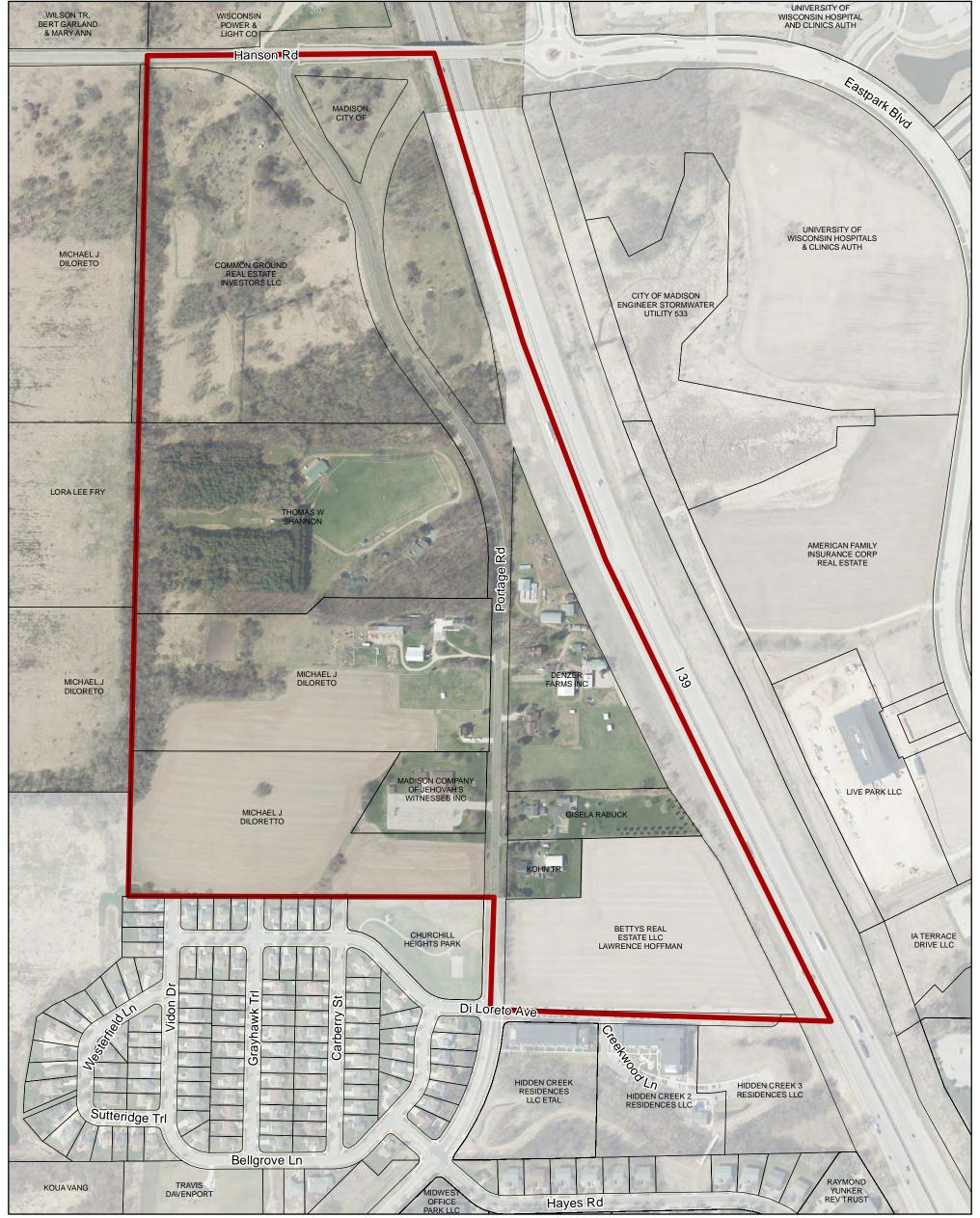
Hanson Neighborhood Development Plan

As Adopted August 2000 and *implemented through subdivision and zoning approvals



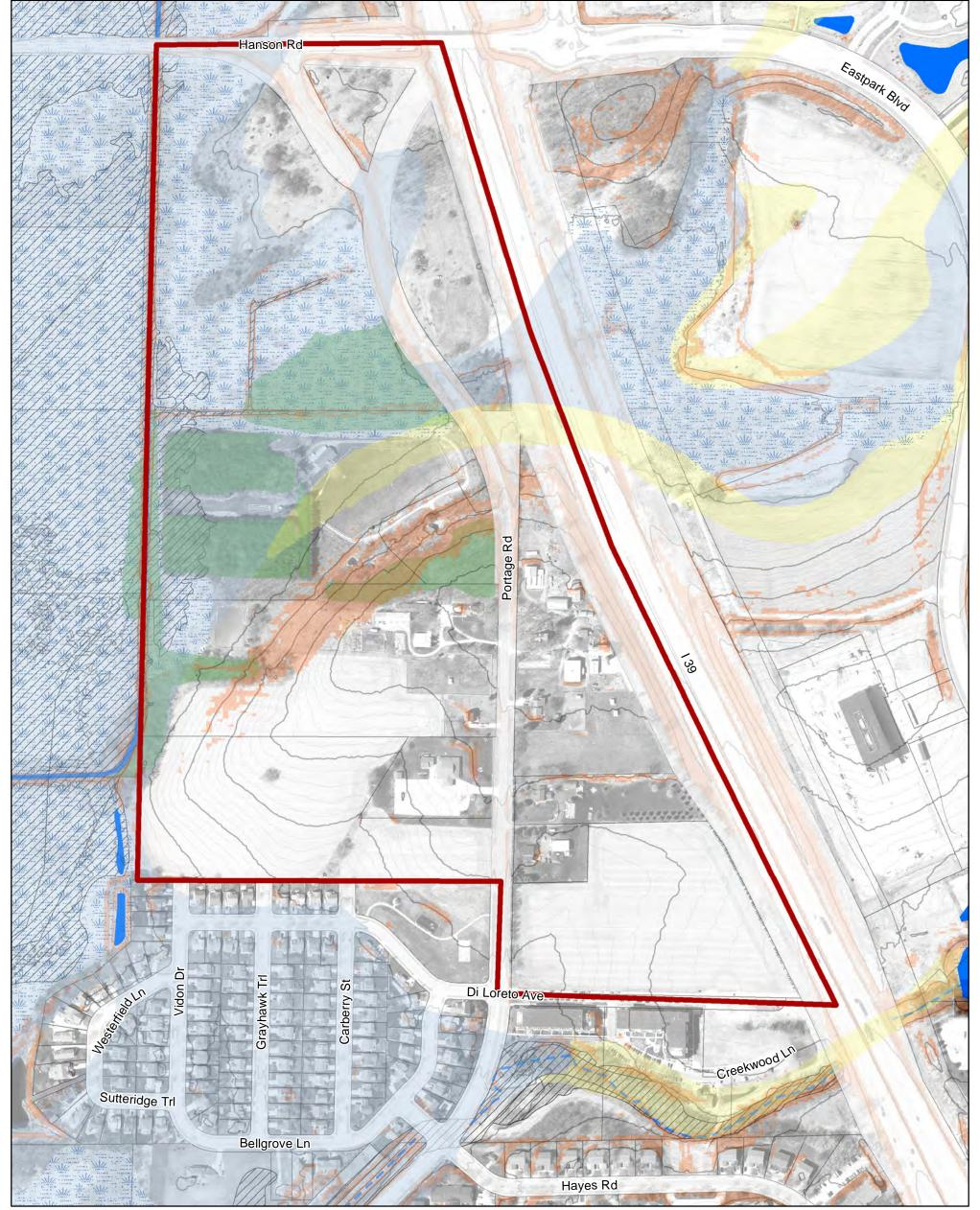


Map 1: Planning Area and Ownership
Hanson Neighborhood Development Plan - Amendment

DRAFT

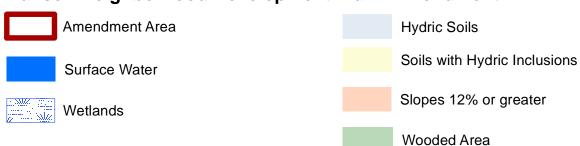
Amendment Area

City of Madison Boundary

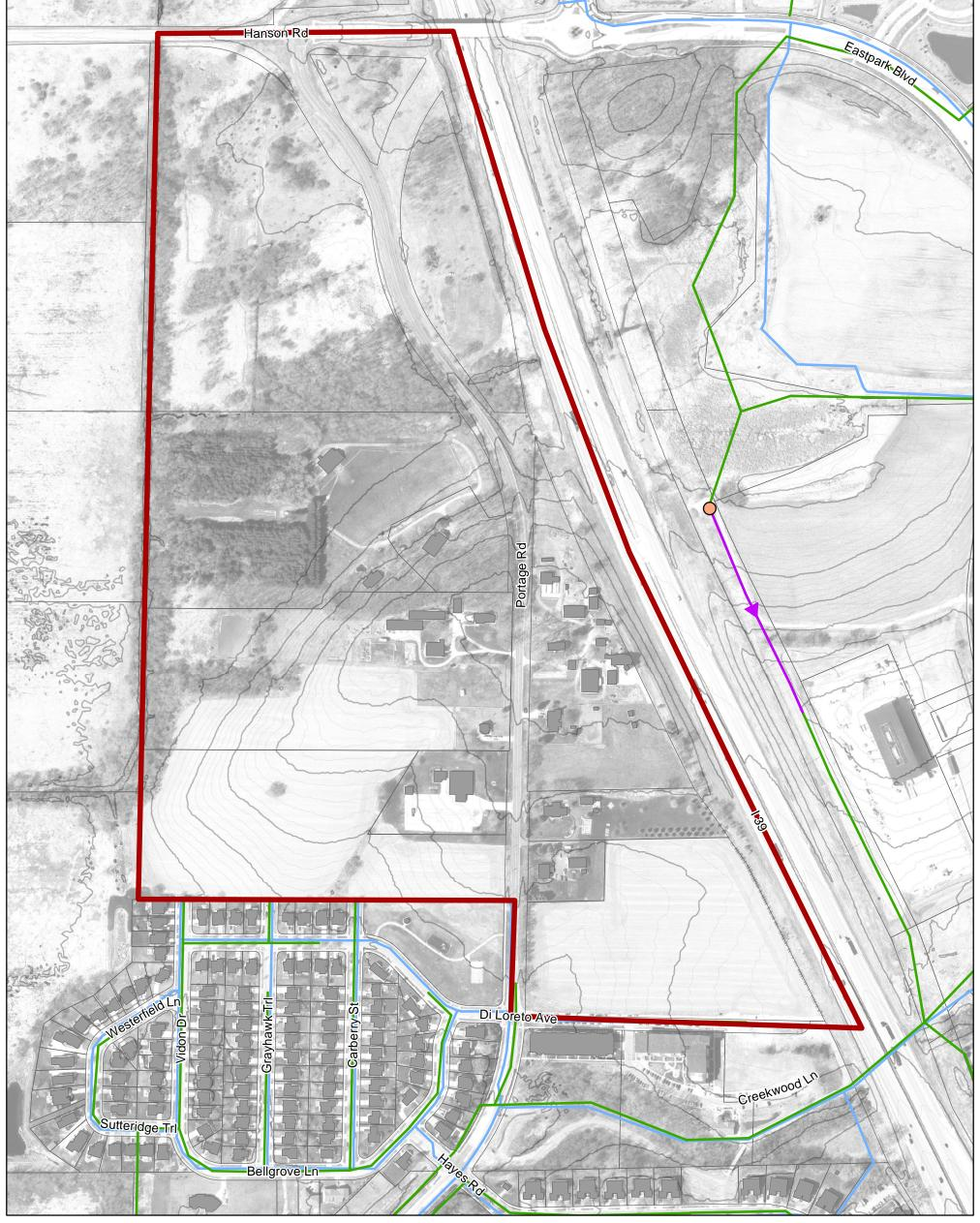


Map 2: Natural Features









Map 3: Utilities

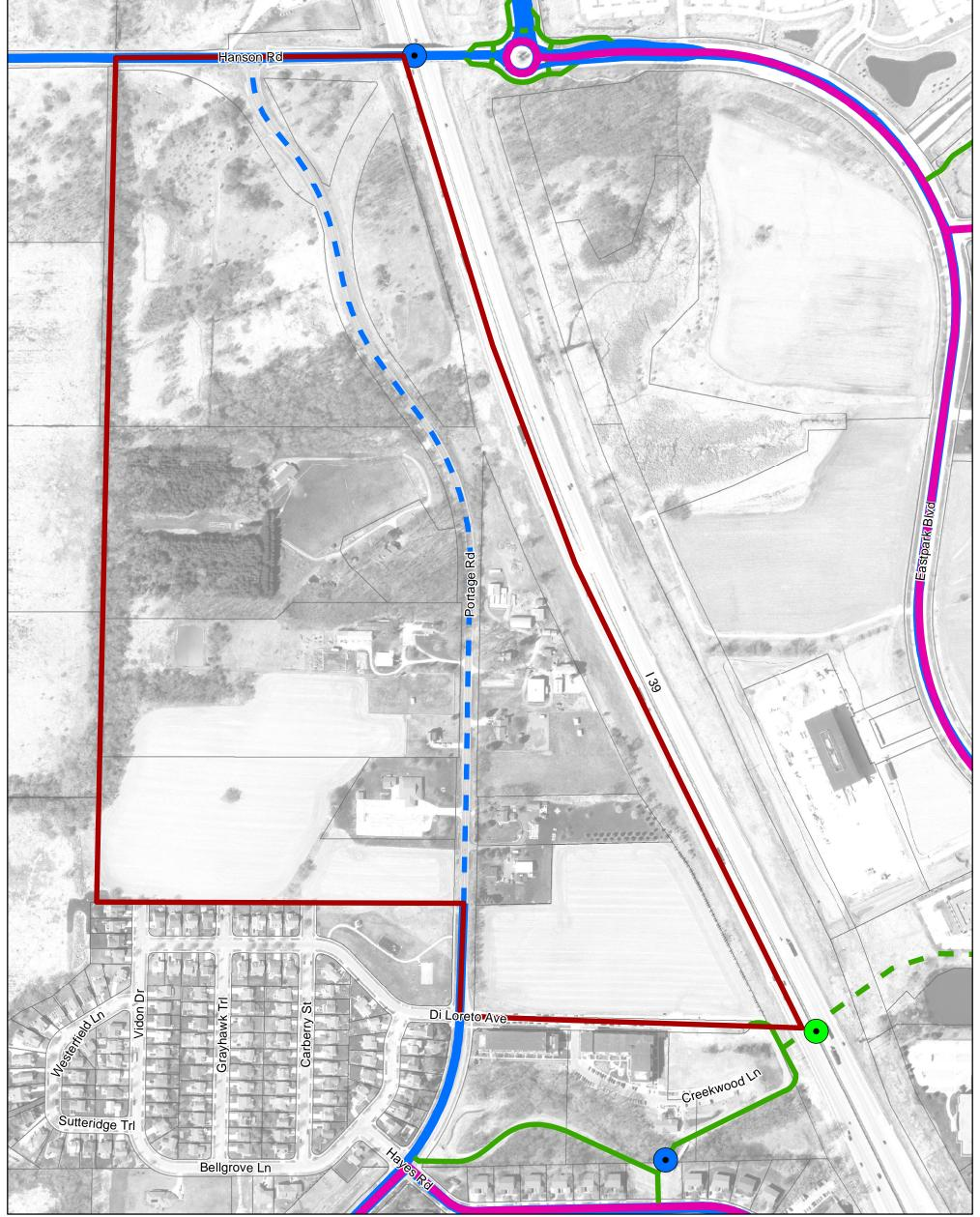
Hanson Neighborhood Development Plan - Amendment

Amendment Area

— Water Main
— Sanitary Forcemain
— Sanitary Main
— Sanitary Lift Station

DRAFT





Map 4: Transportation

Hanson Neighborhood Development Plan - Amendment

Amendment Area

Existing Shared-Use Path

Proposed Shared-Use Path

Existing On-Street Bicycle Facility

Proposed On-Street Bicycle Facility

DRAFT

• Bridge Planned - Feasible

Bridge - Existing

Metro Transit Routes



