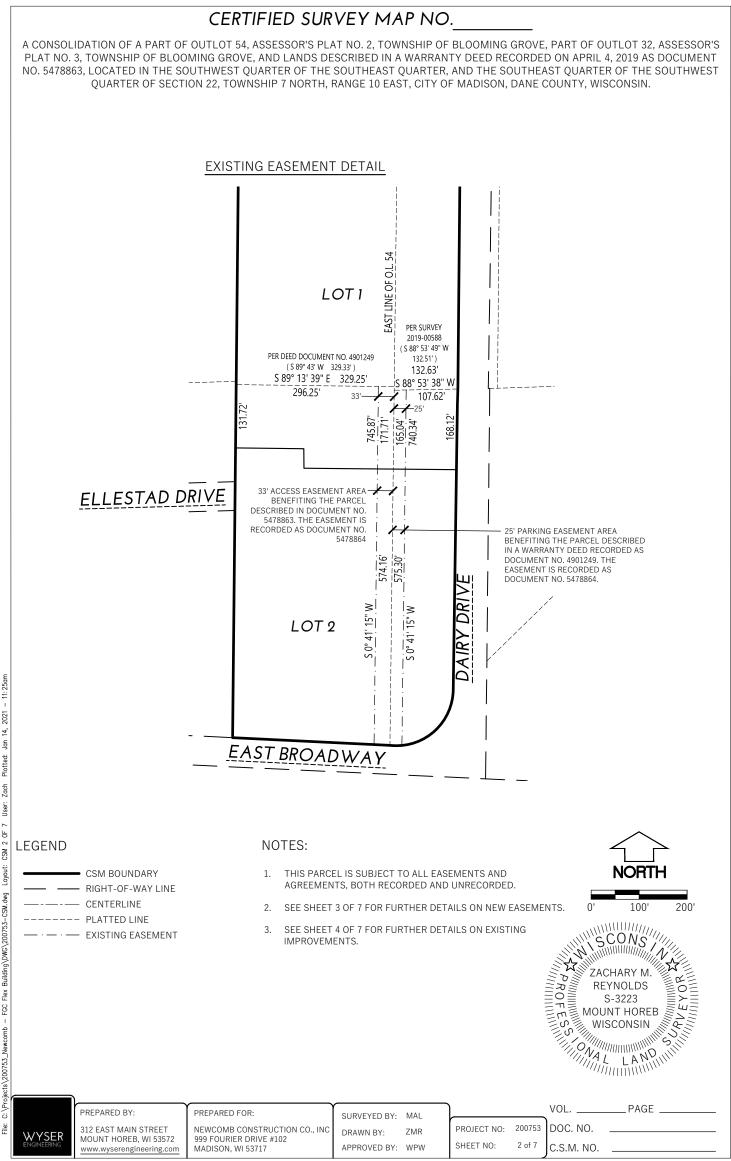
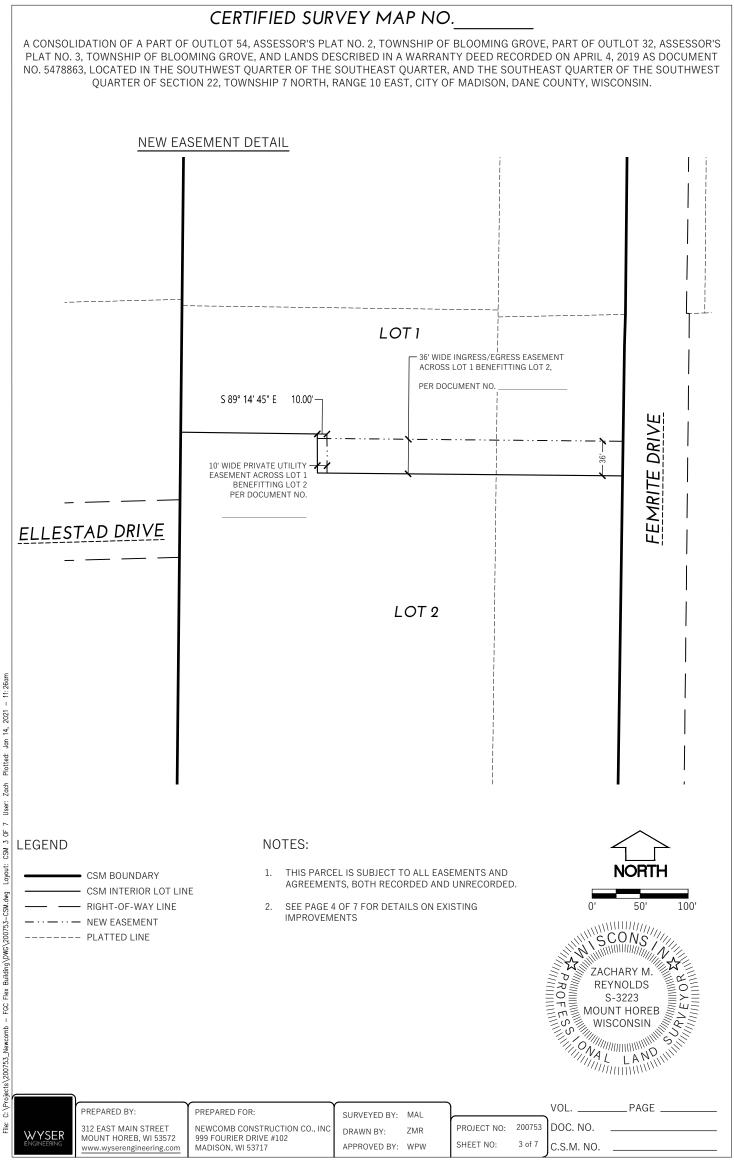
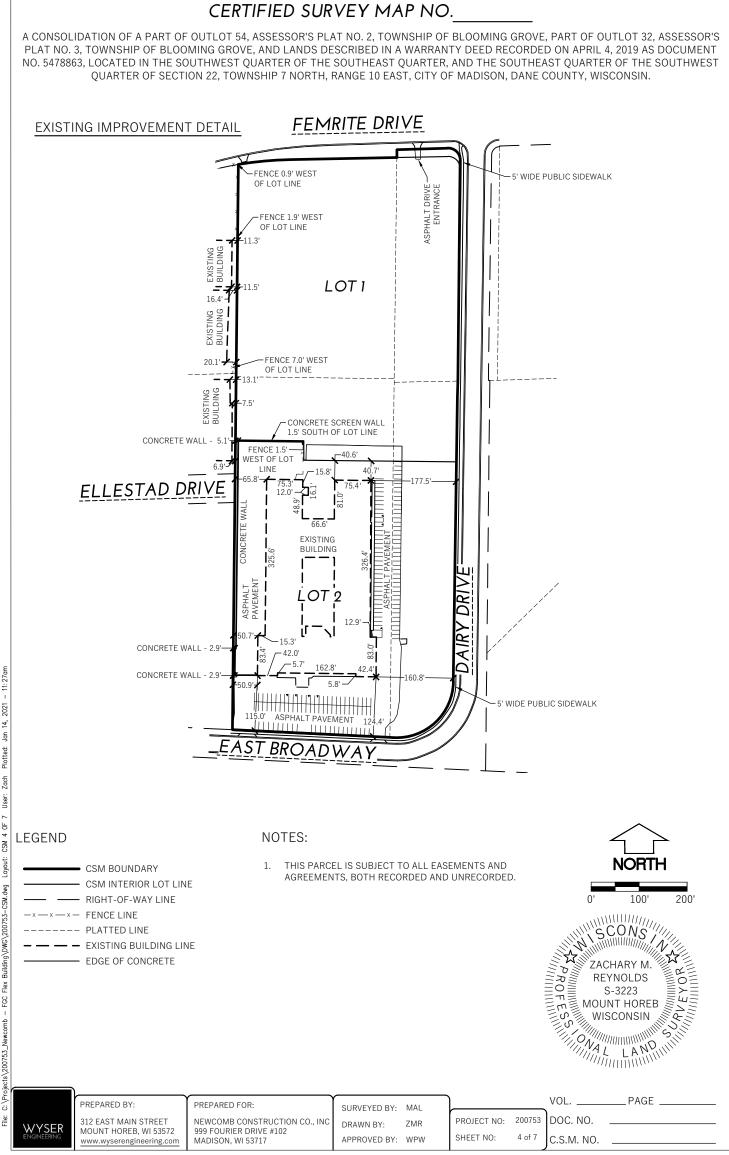


11: 45am





Plotted: Zach User: CSM 3 0F 7 Layout: C: \Projects\200753_Newcomb - FGC Flex Building\DWG\200753-CSM.dwg



CERTIFIED SURVEY MAP NO.

A CONSOLIDATION OF A PART OF OUTLOT 54, ASSESSOR'S PLAT NO. 2, TOWNSHIP OF BLOOMING GROVE, PART OF OUTLOT 32, ASSESSOR'S PLAT NO. 3, TOWNSHIP OF BLOOMING GROVE, AND LANDS DESCRIBED IN A WARRANTY DEED RECORDED ON APRIL 4, 2019 AS DOCUMENT NO. 5478863, LOCATED IN THE SOUTHWEST QUARTER OF THE SOUTHEAST QUARTER, AND THE SOUTHEAST QUARTER OF THE SOUTHWEST QUARTER OF SECTION 22, TOWNSHIP 7 NORTH, RANGE 10 EAST, CITY OF MADISON, DANE COUNTY, WISCONSIN.

LEGAL DESCRIPTION

A PARCEL OF LAND BEING A PART OF OUTLOT 54, ASSESSOR'S PLAT NO. 2 TOWNSHIP OF BLOOMING GROVE RECORDED IN VOLUME 9 OF PLATS ON PAGES 49-50 AS DOCUMENT NO. 624628, PART OF OUTLOT 32, ASSESSOR'S PLAT NO. 3 TOWNSHIP OF BLOOMING GROVE RECORDED IN VOLUME 13 OF PLATS PAGES 13-14 AS DOCUMENT NO. 777052, AND LANDS DESCRIBED IN A WARRANTY DEED RECORDED ON APRIL 4, 2019 AS DOCUMENT NO. 5478863, LOCATED IN THE SOUTHWEST QUARTER OF THE SOUTHEAST QUARTER, AND THE SOUTHEAST QUARTER OF THE SOUTHWEST QUARTER OF SECTION 22, TOWNSHIP 7 NORTH, RANGE 10 EAST, CITY OF MADISON, DANE COUNTY, WISCONSIN, DESCRIBED MORE PARTICULARLY AS FOLLOWS:

COMMENCING AT THE SOUTH QUARTER CORNER OF AFORESAID SECTION 22, THENCE NORTH 00 DEGREES 41 MINUTES 15 SECONDS EAST, 57.89 FEET TO A POINT ON THE NORTHERLY RIGHT-OF-WAY OF EAST BROADWAY, ALSO BEING THE SOUTHEAST CORNER OF PART OF AFORESAID OUTLOT 54 DESCRIBED IN A WARRANTY DEED RECORDED AS DOCUMENT NO. 4901249; THENCE ALONG SAID NORTHERLY RIGHT-OF-WAY OF EAST BROADWAY NORTH 87 DEGREES 09 MINUTES 48 SECONDS WEST, 328.27 FEET TO THE SOUTHWEST CORNER OF SAID PART OF OUTLOT 54 DESCRIBED IN A WARRANTY DEED RECORDED AS DOCUMENT NO. 4901249, ALSO BEING A POINT ON THE EAST LINE OF OUTLOT 18 OF AFORESAID ASSESSOR'S PLAT NO. 3 TOWNSHIP OF BLOOMING GROVE; THENCE ALONG THE WEST LINE OF SAID OUTLOT 54 AND THE EAST LINE OF SAID OUTLOT 18, NORTH 00 DEGREES 35 MINUTES 35 SECONDS EAST, 1177.31 FEET TO A POINT ON A CURVE OF THE SOUTHERLY RIGHT-OF-WAY OF FEMRITE DRIVE, BEING THE NORTHWEST CORNER OF SAID OUTLOT 54, ALSO BEING THE NORTHEAST CORNER OF OUTLOT 31 OF AFORESAID ASSESSOR'S PLAT NO. 3 TOWNSHIP OF BLOOMING GROVE; THENCE ALONG SAID SOUTHERLY RIGHT-OF-WAY OF FEMRITE DRIVE AND THE NORTHERLY LINE OF SAID OUTLOT 54, 109.98 FEET ON THE ARC OF A CURVE TO THE RIGHT HAVING A RADIUS OF 759.02 FEET, THE CHORD BEARS NORTH 84 DEGREES 44 MINUTES 37 SECONDS EAST, 109.88 FEET TO THE POINT OF TANGENCY; THENCE CONTINUING ALONG SAID RIGHT-OF-WAY OF FEMRITE DRIVE AND THE NORTH LINE OF SAID OUTLOT 54, NORTH 88 DEGREES 53 MINUTES 40 SECONDS EAST, 220.80 FEET TO A POINT ON THE WEST LINE OF AFORESAID OUTLOT 32 AND SAID RIGHT-OF-WAY OF FEMRITE DRIVE, ALSO BEING THE NORTHEAST CORNER OF SAID OUTLOT 54: THENCE CONTINUING ALONG THE WEST LINE OF SAID OUTLOT 32 AND SAID RIGHT-OF-WAY OF FEMRITE DRIVE, NORTH 00 DEGREES 41 MINUTES 15 SECONDS EAST, 16.48 FEET; THENCE CONTINUING ALONG SAID RIGHT-OF-WAY OF FEMRITE DRIVE, NORTH 88 DEGREES 20 MINUTES 03 SECONDS EAST, 105.75 FEET TO A POINT OF CURVE; THENCE CONTINUING ALONG SAID RIGHT-OF-WAY OF FEMRITE DRIVE, 40.25 FEET ON THE ARC OF A CURVE TO THE RIGHT HAVING A RADIUS OF 25.00 FEET, THE CHORD BEARS SOUTH 45 DEGREES 32 MINUTES 43 SECONDS EAST, 36.04 FEET TO THE WEST RIGHT-OF-WAY OF DAIRY DRIVE AND THE POINT OF TANGENCY; THENCE CONTINUING ALONG SAID RIGHT-OF-WAY OF DAIRY DRIVE. SOUTH 00 DEGREES 34 MINUTES 31 SECONDS WEST, 459.79 FEET; THENCE CONTINUING ALONG SAID RIGHT-OF-WAY OF DAIRY DRIVE, SOUTH 01 DEGREES 42 MINUTES 52 SECONDS WEST, 31.89 FEET; THENCE CONTINUING ALONG SAID RIGHT-OF-WAY OF DAIRY DRIVE, SOUTH 00 DEGREES 50 MINUTES 09 SECONDS WEST, 594.86 FEET TO A POINT OF CURVE; THENCE CONTINUING ALONG SAID RIGHT-OF-WAY OF DAIRY DRIVE, 190.01 FEET ON THE ARC OF A CURVE TO THE RIGHT HAVING RADIUS OF 118.00 FEET, THE CHORD BEARS SOUTH 46 DEGREES 58 MINUTES 02 SECONDS WEST, 170.14 FEET TO THE NORTHERLY RIGHT-OF-WAY OF EAST BROADWAY AND THE POINT OF TANGENCY; THENCE CONTINUING ALONG SAID RIGHT-OF-WAY OF EAST BROADWAY, NORTH 86 DEGREES 54 MINUTES 04 SECONDS WEST, 7.51 FEET TO THE POINT OF BEGINNING.

SAID PARCEL CONTAINS 551,736 SQUARE FEET OR 12.67 ACRES.

SURVEYOR'S CERTIFICATE

I, ZACHARY M. REYNOLDS, WISCONSIN PROFESSIONAL LAND SURVEYOR S-3223, DO HEREBY CERTIFY THAT BY DIRECTION OF NEWCOMB CONSTRUCTION COMPANY, INC., I HAVE SURVEYED, DIVIDED, AND MAPPED THE LANDS DESCRIBED HEREON AND THAT THE MAP IS A CORRECT REPRESENTATION IN ACCORDANCE WITH THE INFORMATION PROVIDED. I FURTHER CERTIFY THAT THIS CERTIFIED SURVEY MAP IS IN FULL COMPLIANCE WITH CHAPTER 236.34 OF THE WISCONSIN STATUTES AND THE SUBDIVISION REGULATIONS OF THE CITY OF MADISON AND DANE COUNTY, WISCONSIN.

ZACHARY M. REYNOLDS, S-3223 WISCONSIN PROFESSIONAL LAND SURVEYOR DATE



WYSEF	

Eile.

PREPARED BY:	PREPARED FOR:	SURVEYED BY:	MAL		 VOL	PAGE
312 EAST MAIN STREET MOUNT HOREB, WI 53572 www.wyserengineering.com	NEWCOMB CONSTRUCTION CO., INC 999 FOURIER DRIVE #102 MADISON, WI 53717	DRAWN BY: APPROVED BY:	ZMR WPW	PROJECT NO: SHEET NO:	 DOC. NO. C.S.M. NO.	

	CERTIFIED SURVEY MAP NO.
	A CONSOLIDATION OF A PART OF OUTLOT 54, ASSESSOR'S PLAT NO. 2, TOWNSHIP OF BLOOMING GROVE, PART OF OUTLOT 32, ASSESSOR'S PLAT NO. 3, TOWNSHIP OF BLOOMING GROVE, AND LANDS DESCRIBED IN A WARRANTY DEED RECORDED ON APRIL 4, 2019 AS DOCUMENT NO. 5478863, LOCATED IN THE SOUTHWEST QUARTER OF THE SOUTHEAST QUARTER, AND THE SOUTHEAST QUARTER OF THE SOUTHWEST QUARTER OF SECTION 22, TOWNSHIP 7 NORTH, RANGE 10 EAST, CITY OF MADISON, DANE COUNTY, WISCONSIN.
	OWNER'S CERTIFICATE
	DANE COUNTY DATA EXCHANGE, LLC, AS OWNER, WE HEREBY CERTIFY THAT WE CAUSED THE LANDS DESCRIBED HEREON TO BE SURVEYED, DIVIDED, MAPPED AND DEDICATED AS SHOWN. I ALSO CERTIFY THAT THIS CERTIFIED SURVEY MAP IS REQUIRED BY S. 236.34 OF THE WISCONSIN STATE STATUES TO BE SUBMITTED TO THE CITY OF MADISON FOR APPROVAL.
	BY: MANAGING MEMBER DANE COUNTY DATA EXCHANGE, LLC
	STATE OF WISCONSIN) SS DANE COUNTY) SS
	PERSONALLY CAME BEFORE ME THIS DAY OF, 2021, THE ABOVE NAMED
	MANAGING MEMBER FOR DANE COUNTY DATA EXCHANGE, LLC,TO ME KNOWN TO
	BE THE PERSON WHO EXECUTED THE FOREGOING INSTRUMENT, AND ACKNOWLEDGED THE SAME.
	NOTARY PUBLIC, STATE OF WISCONSIN MY COMMISSION EXPIRES
	OWNER'S CERTIFICATE WI DEVELOPMENT PARTNERS, LLC, AS OWNER, WE HEREBY CERTIFY THAT WE CAUSED THE LANDS DESCRIBED HEREON TO BE SURVEYED, DIVIDED, MAPPED AND DEDICATED AS SHOWN. I ALSO CERTIFY THAT THIS CERTIFIED SURVEY MAP IS REQUIRED BY S. 236.34 OF THE WISCONSIN STATE STATUES TO BE SUBMITTED TO THE CITY OF MADISON FOR APPROVAL.
2020 – 4:36pm	BY: MANAGING MEMBER WI DEVELOPMENT PARTNERS, LLC
tted: Dec 11,	STATE OF WISCONSIN) SS DANE COUNTY) SS
User: Zach Plotted: Dec 11, 2020	PERSONALLY CAME BEFORE ME THIS DAY OF, 2021, THE ABOVE NAMED
	MANAGING MEMBER FOR WI DEVELOPMENT PARTNERS, LLC,TO ME KNOWN TO BE THE PERSON WHO EXECUTED THE FOREGOING INSTRUMENT, AND ACKNOWLEDGED THE SAME.
3-CSM.dwg Li	NOTARY PUBLIC, STATE OF WISCONSIN MY COMMISSION EXPIRES
C: \Projects\200753_Newcomb - FGC Flex Building\DWG\200753-CSM.dwg Layout: CSM 6 OF 7	SCONS SCONS ZACHARY M. REYNOLDS S-3223 WISCONSIN WISCONSIN A L LANO
File: C: \Projec	WYSER PREPARED BY: PREPARED FOR: SURVEYED BY: MAL 12 EAST MAIN STREET NEWCOMB CONSTRUCTION CO., INC SURVEYED BY: MAL MOUNT HOREB, WI 53572 NEWCOMB CONSTRUCTION CO., INC DRAWN BY: ZMR MOUNT HOREB, WI 53572 NEWCOMB CONSTRUCTION CO., INC DRAWN BY: ZMR MADISON, WI 53717 APPROVED BY: WPW SHEET NO: 6 of 7

		CER	TIFIED SURVI	EYN	MAP NO		
	PLAT NO. 3, TOWNS NO. 5478863, LOCAT	HIP OF BLOOMING GROVED IN THE SOUTHWEST	/E, AND LANDS DESC QUARTER OF THE SO	RIBED UTHEA	IN A WARRANTY D ST QUARTER, AND	DOMING GROVE, PART OF OUTLOT 32, ASSESSOR'S DEED RECORDED ON APRIL 4, 2019 AS DOCUMENT D THE SOUTHEAST QUARTER OF THE SOUTHWEST ADISON, DANE COUNTY, WISCONSIN.	
	CONSENT OF MC	DRTGAGEE					
	STATE OF WISCONSI	N, MORTAGAGEE OF TH	E ABOVE DESCRIBED	LAND,	DOES HEREBY CO	ING UNDER AND BY VIRTUE OF THE LAWS OF THE DNSENT TO THE SURVEY, DIVIDING, MAPPING AND BY CONSENT TO THE OWNER'S CERTIFICATE.	
	BY: AUTHORIZED	OFFICER					
	STATE OF WISCONS DANE COUNTY)S						
	PERSONALLY CAME	BEFORE ME THIS	DAY OF		, 202	21, THE ABOVE	
	NAMED BANKING AS	SSOCIATION , THE GREEN	IWOOD'S STATE BANK	K AUTH	IORIZED OFFICER		
	TO ME KNOWN TO BE THE PERSON WHO EXECUTED THE FOREGOING INSTRUMENT, AND ACKNOWLEDGED THE SAME.						
	NOTARY PUBLIC, ST				COMMISSION EXI		
	NOTART PUBLIC, ST	ATE OF WISCONSIN		IVI I	COMINISSION EXI	FIRES	
User: Zach Plotted: Dec 11, 2020 - 4:37pm	RESOLVED THAT TH NUMBER AND THAT SAID ENA BY SAID CERTIFIED S	, FILE ID NUMBER CTMENT FURTHER PROV SURVEY MAP TO THE CIT _ DAY OF	AP LOCATED IN THE C 2 VIDED FOR THE ACCE Y OF MADISON FOR F	, ADO PTANC	PTED ON THIS E OF THOSE LANE	HEREBY APPROVED BY ENACTMENT DAY OF, 2021, DS DEDICATED AND RIGHTS CONVEYED SCONS KINNING CONS KINNING CONS KI	
User: Zo	CITY OF MADISON PLAN COMMISSION CERTIFICATE						
- FGC Flex Building\DWG\200753-CSM.dwg Layout: CSM 7 0F 7	CITY OF MADISON PLAN COMMISSION CERTIFICATE APPROVED FOR RECORDING PER THE SECRETARY OF THE CITY OF MADISON PLAN COMMISSION.						
3-CSM.dv	MATTHEW WACHTER	R,	DATE:			OFFICE OF THE REGISTER OF DEEDS	
NG\20075	SECRETARY OF THE	PLAN COMMISSION				COUNTY, WISCONSIN	
√D/pliu						RECEIVED FOR RECORD	
C Flex Bu						20ATO'CLOCKM AS	
mb – FG						DOCUMENT #	
3_Newcol						IN VOL OF CERTIFIED SURVEY	
C: \Projects\200753_Newcomb						MAPS ON PAGE(S)	
	PREPARED BY:	PREPARED FOR:	SURVEYED BY: M	AL	}	_	
File:	312 EAST MAIN STREET MOUNT HOREB, WI 53572 www.wyserengineering.com	NEWCOMB CONSTRUCTION CC 999 FOURIER DRIVE #102 MADISON, WI 53717	D., INC DRAWN BY: ZN APPROVED BY: W		PROJECT NO: 20075 SHEET NO: 7 of 7	KRISTI UNLEDUWSKI, REGISTER UF DEEDS	