Body File No. 63436

DRAFTER'S ANALYSIS: This ordinance amends maps of the Wellhead Protection Zone which restricts certain uses that may introduce contaminants into the City's drinking water system.

The Common Council of the City of Madison do hereby ordain as follows:

- 1. Subdivision (b) of Subsection (2) entitled "Protection Zones" of Section 28.102 entitled "Wellhead Protection Districts" of the Madison General Ordinances is amended to read as follows:
 - "(b) Zone B is the smaller of the following:
 - 1. The area around the well in which it has been determined that groundwater and potential contaminants will take one hundred (100) years or less to reach the pumping well, or
 - 2.The area within a twelve hundred (1,200) foot radius around the well, except for the area in Zone A."
- 2. Subdivision (a) entitled "Map of Wellhead Protection District No. 6" of Subsection (5) entitled "Wellhead Protection District No. 6" of Section 28.102 entitled "Wellhead Protection Districts" of the Madison General Ordinances is amended to read as follows:
- "(5) Wellhead Protection District No. 6.

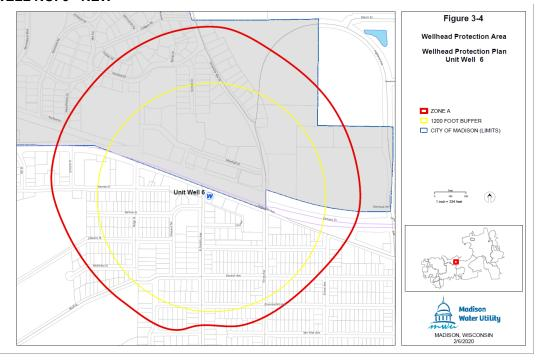
The location of Well No. 6 and the surrounding Zone A and Zone B are shown in Sec. 28.102(5)(a).

(a) Map of Wellhead Protection District No. 6."

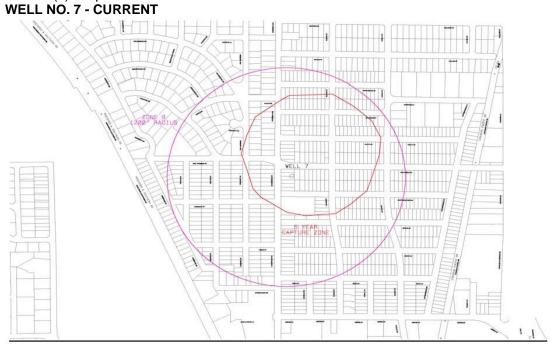
WELL NO. 6 - CURRENT



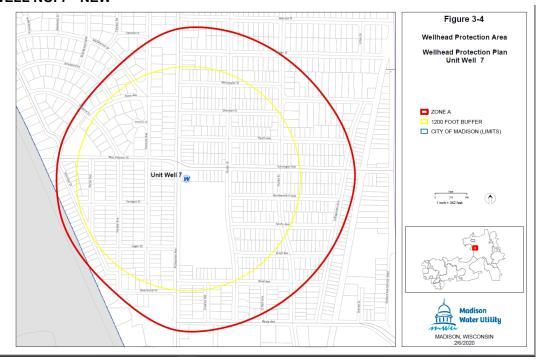
WELL NO. 6 - NEW



- 3. Subdivision (a) entitled "Map of Wellhead Protection District No. 7" of Subsection (6) entitled "Wellhead Protection District No. 7" of Section 28.102 entitled "Wellhead Protection Districts" of the Madison General Ordinances is amended to read as follows:
- "(6) Wellhead Protection District No. 7.
 The location of Well No. 7 and the surrounding Zone A and Zone B are shown in Sec. 28.102(6)(a).
 (a) Map of Wellhead Protection District No. 7."



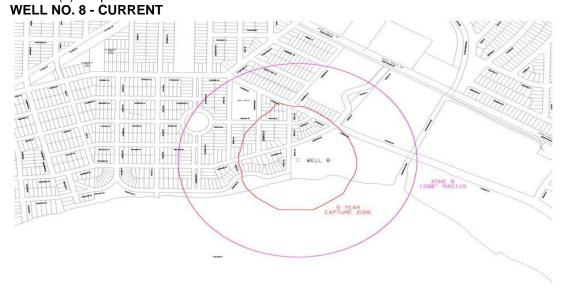
WELL NO. 7 - NEW



- 4. Subdivision (a) entitled "Map of Wellhead Protection District No. 8" of Subsection (7) entitled "Wellhead Protection District No. 8" of Section 28.102 entitled "Wellhead Protection Districts" of the Madison General Ordinances is amended to read as follows:
- "(7) Wellhead Protection District No. 8.

 The location of Well No. 8 and the surrounding Zone A and Zone B are shown in Sec. 28.102(7)(a).

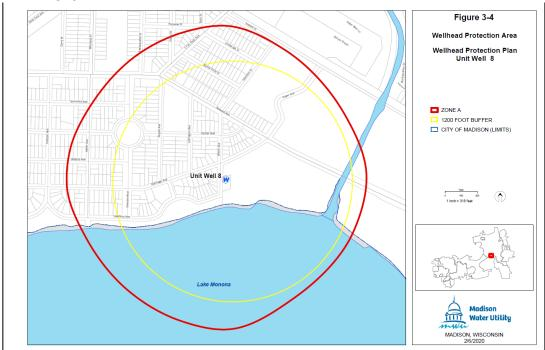
 (a) Map of Wellhead Protection District No. 8."



-

Page 4

WELL NO. 8 - NEW



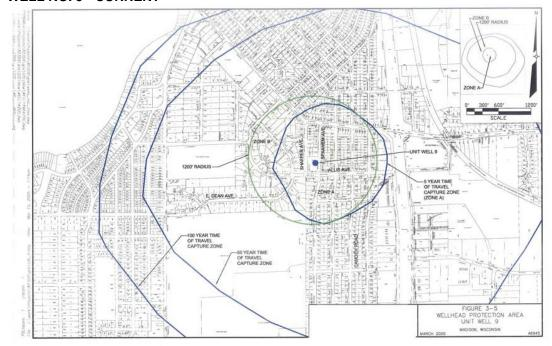
- 5. Subdivision (a) entitled "Map of Wellhead Protection District No. 9" of Subsection (8) entitled "Wellhead Protection District No. 9" of Section 28.102 entitled "Wellhead Protection Districts" of the Madison General Ordinances is amended to read as follows:
- "(8) Wellhead Protection District No. 9.

The location of Well No. 9 and the surrounding Zone A and Zone B are shown in Sec. 28.102(8)(a).

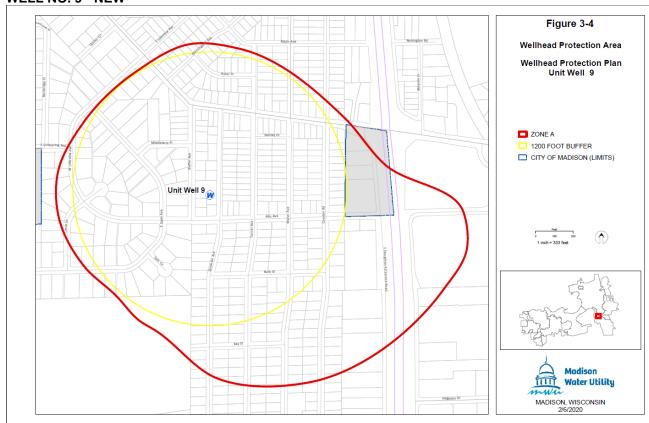
(a) Map of Wellhead Protection District No. 9."

Page 5

WELL NO. 9 - CURRENT



WELL NO. 9 - NEW



Page 6

6. Subdivision (a) entitled "Map of Wellhead Protection District No. 11" of Subsection (10) entitled "Wellhead Protection District No. 11" of Section 28.102 entitled "Wellhead Protection Districts" of the Madison General Ordinances is amended to read as follows:

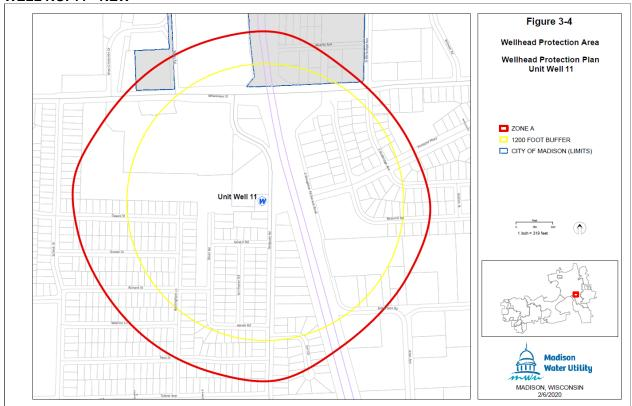
"(10) Wellhead Protection District No. 11.

The location of Well No. 11 and the surrounding Zone A and Zone B are shown in Sec. 28.102(10)(a). (a) Map of Wellhead Protection District No. 11."

WELL NO. 11 - CURRENT



WELL NO. 11 - NEW

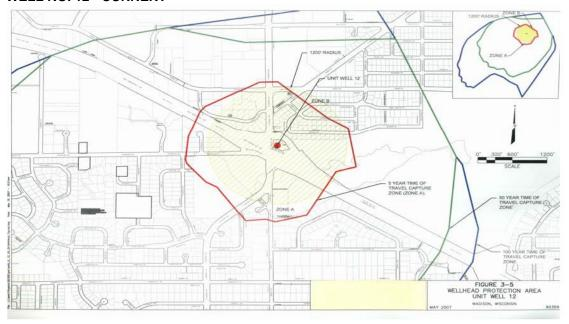


- 7. Subdivision (a) entitled "Map of Wellhead Protection District No. 12" of Subsection (11) entitled "Wellhead Protection District No. 12" of Section 28.102 entitled "Wellhead Protection Districts" of the Madison General Ordinances is amended to read as follows:
- "(11) Wellhead Protection District No. 12.

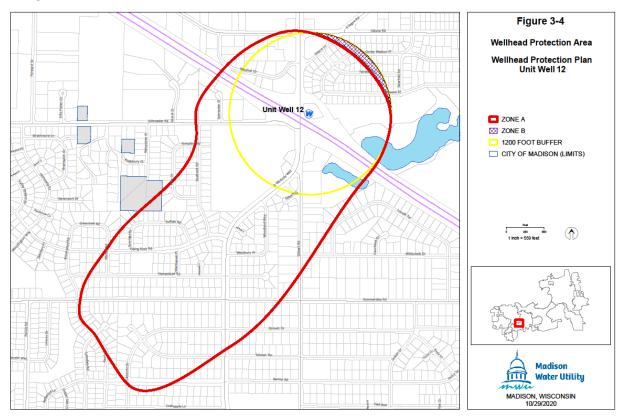
The location of Well No. 12 and the surrounding Zone A and Zone B are shown in Sec. 28.102(11)(a). (a) Map of Wellhead Protection District No. 12."

Page 8

WELL NO. 12 - CURRENT



WELL NO. 12 - NEW

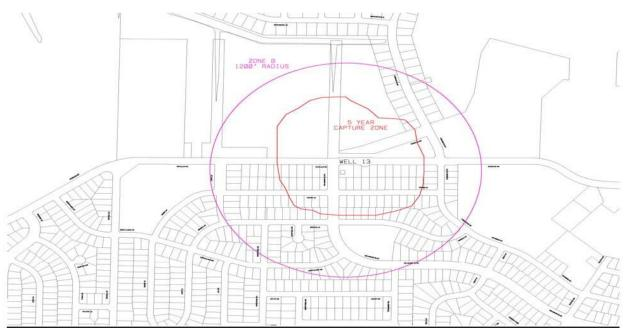


8. Subdivision (a) entitled "Map of Wellhead Protection District No. 13" of Subsection (12) entitled "Wellhead Protection District No. 13" of Section 28.102 entitled "Wellhead Protection Districts" of the Madison General Ordinances is amended to read as follows:

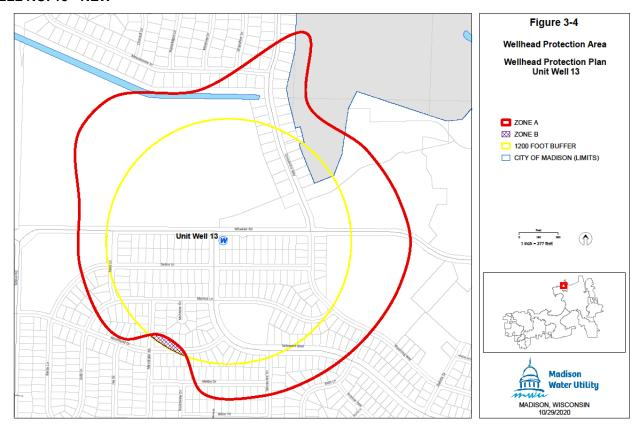
"(12)

Wellhead Protection District No. 13.
The location of Well No. 13 and the surrounding Zone A and Zone B are shown in Sec. 28.102(12)(a).
(a) Map of Wellhead Protection District No. 13."

WEL NO. 13 - CURRENT



WELL NO. 13 - NEW



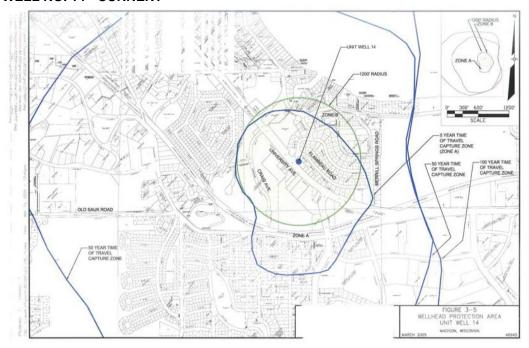
- 9. Subdivision (a) entitled "Map of Wellhead Protection District No. 14" of Subsection (13) entitled "Wellhead Protection District No. 14" of Section 28.102 entitled "Wellhead Protection Districts" of the Madison General Ordinances is amended to read as follows:
- "(13) Wellhead Protection District No. 14.

The location of Well No. 14 and the surrounding Zone A and Zone B are shown in Sec. 28.102(13)(a).

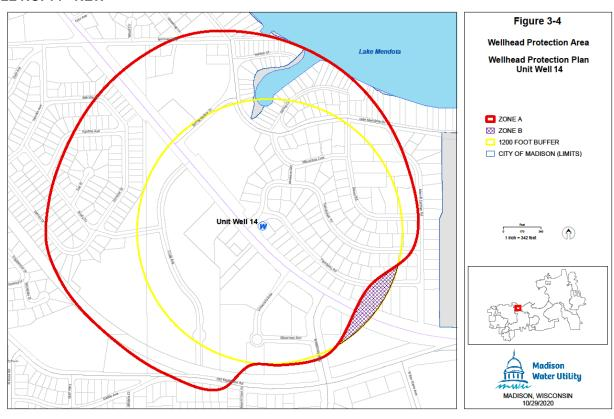
(a) Map of Wellhead Protection District No. 14."

Page 11

WELL NO. 14 - CURRENT



WELL NO. 14 - NEW

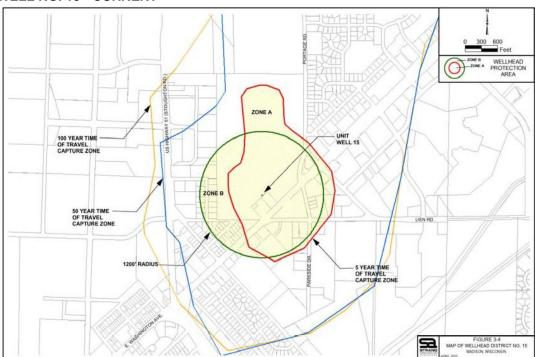


10. Subdivision (a) entitled "Map of Wellhead Protection District No. 15" of Subsection (14) entitled "Wellhead Protection District No. 15" of Section 28.102 entitled "Wellhead Protection Districts" of the Madison General Ordinances is amended to read as follows:

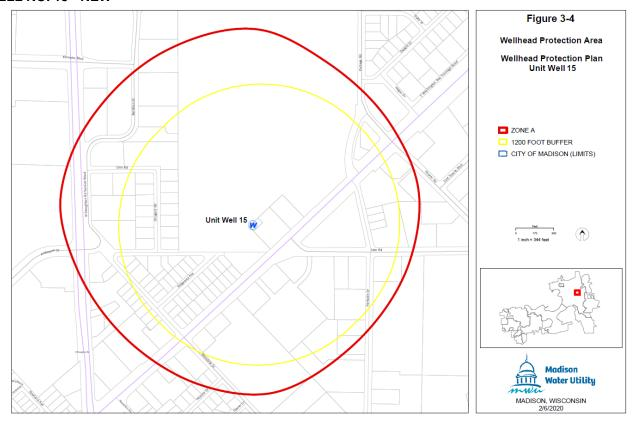
"(14) Wellhead Protection District No. 15.

The location of Well No. 15 and the surrounding Zone A and Zone B are shown in Sec. 28.102(14)(a). (a) Map of Wellhead Protection District No. 15."

WELL NO. 15 - CURRENT



WELL NO. 15 - NEW



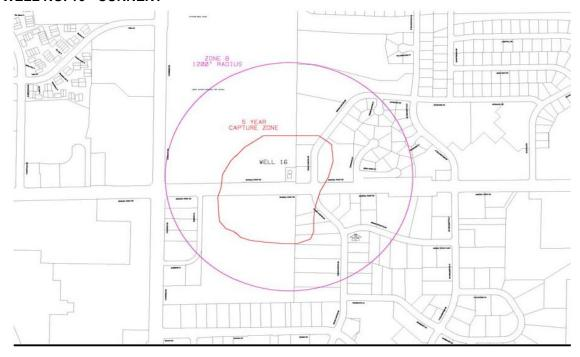
11. Subdivision (a) entitled "Map of Wellhead Protection District No. 16" of Subsection (15) entitled "Wellhead Protection District No. 16" of Section 28.102 entitled "Wellhead Protection Districts" of the Madison General Ordinances is amended to read as follows:

"(15) Wellhead Protection District No. 16.

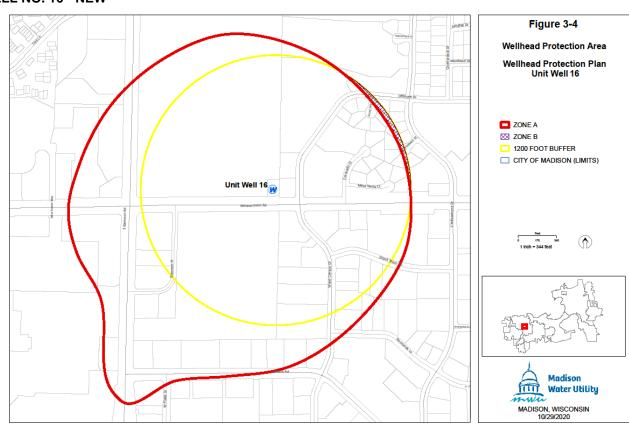
The location of Well No. 16 and the surrounding Zone A and Zone B are shown in Sec. 28.102(15)(a). (a) Map of Wellhead Protection District No. 16."

Page 14

WELL NO. 16 - CURRENT



WELL NO. 16 - NEW

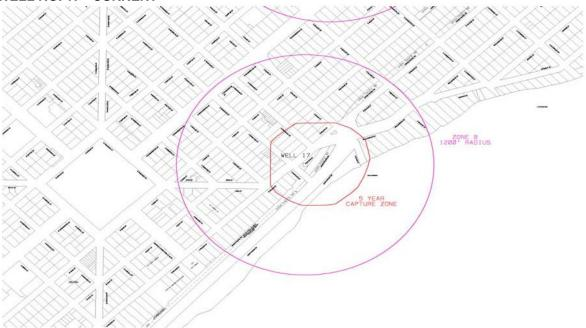


Subdivision (a) entitled "Map of Wellhead Protection District No. 17" of Subsection (16) 12. entitled "Wellhead Protection District No. 17" of Section 28.102 entitled "Wellhead Protection Districts" of the Madison General Ordinances is amended to read as follows:

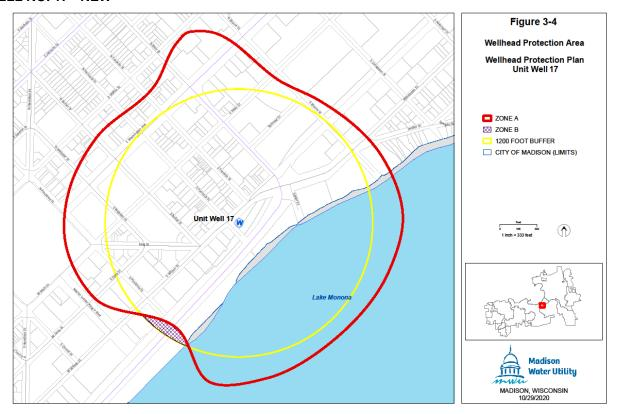
"(16)

Wellhead Protection District No. 17. The location of Well No. 17 and the surrounding Zone A and Zone B are shown in Sec. 28.102(16)(a). (a) Map of Wellhead Protection District No. 17."

WELL NO. 17 - CURRENT



WELL NO. 17 - NEW



13. Subdivision (a) entitled "Map of Wellhead Protection District No. 18" of Subsection (17) entitled "Wellhead Protection District No. 18" of Section 28.102 entitled "Wellhead Protection Districts" of the Madison General Ordinances is amended to read as follows:

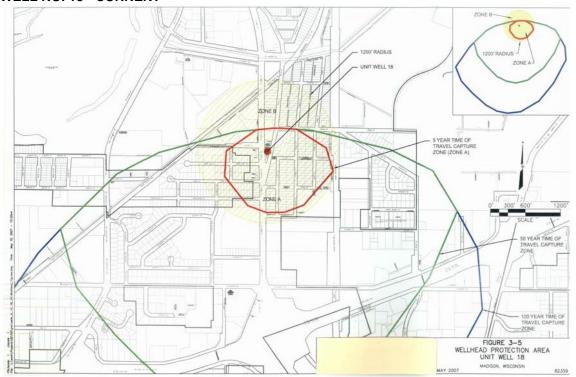
"(17) Wellhead Protection District No. 18.

The location of Well No. 18 and the surrounding Zone A and Zone B are shown in Sec. 28.102(17)(a).

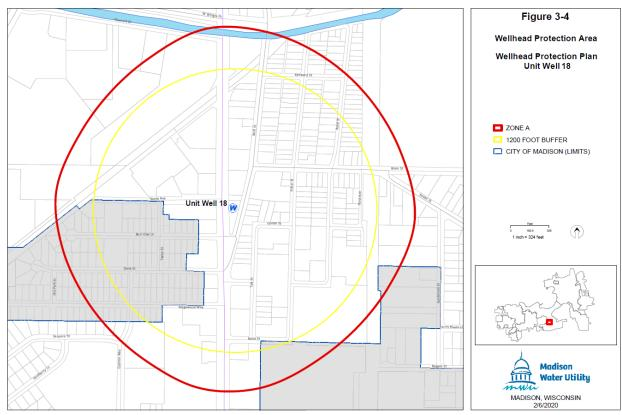
(a) Map of Wellhead Protection District No. 18."

Page 17

WELL NO. 18 - CURRENT



WELL NO. 18 - NEW



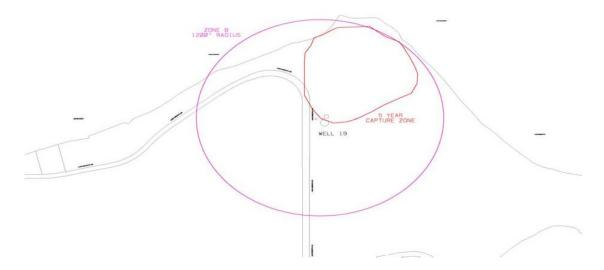
Page 18

14. Subdivision (a) entitled "Map of Wellhead Protection District No. 19" of Subsection (18) entitled "Wellhead Protection District No. 19" of Section 28.102 entitled "Wellhead Protection Districts" of the Madison General Ordinances is amended to read as follows:

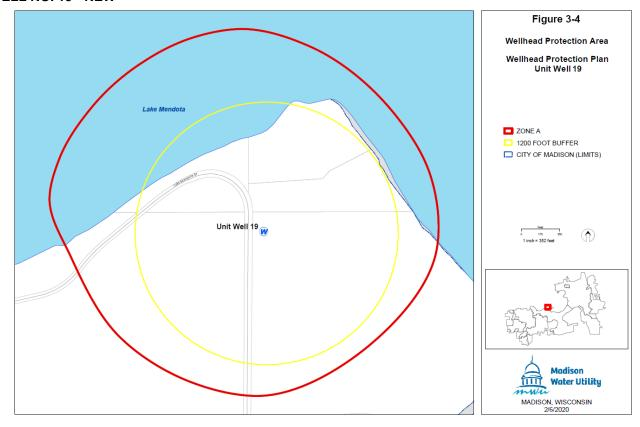
"(18) Wellhead Protection District No. 19.

The location of Well No. 19 and the surrounding Zone A and Zone B are shown in Sec. 28.102(18)(a). (a) Map of Wellhead Protection District No. 19."

WELL NO. 19 - CURRENT



WELL NO. 19 - NEW



Subdivision (a) entitled "Map of Wellhead Protection District No. 20" of Subsection (19) entitled "Wellhead Protection District No. 20" of Section 28.102 entitled "Wellhead Protection Districts" of the Madison General Ordinances is amended to read as follows:

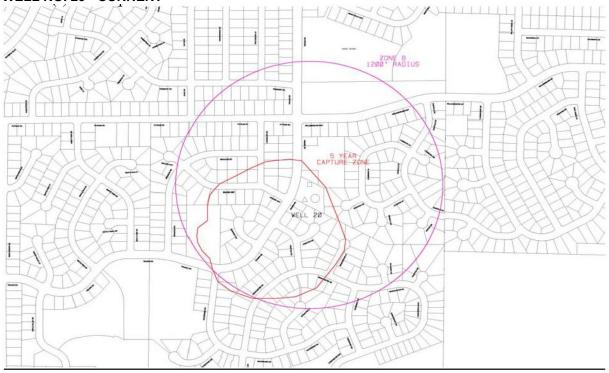
"(19) Wellhead Protection District No. 20.

The location of Well No. 20 and the surrounding Zone A and Zone B are shown in Sec. 28.102(19)(a).

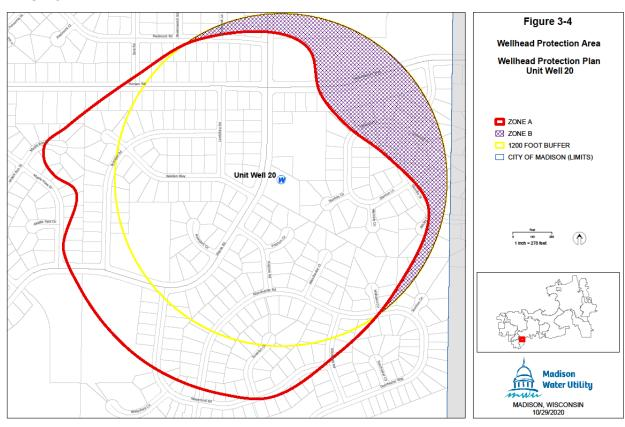
(a) Map of Wellhead Protection District No. 20."

Page 20

WELL NO. 20 - CURRENT



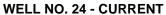
WELL NO. 20 - NEW

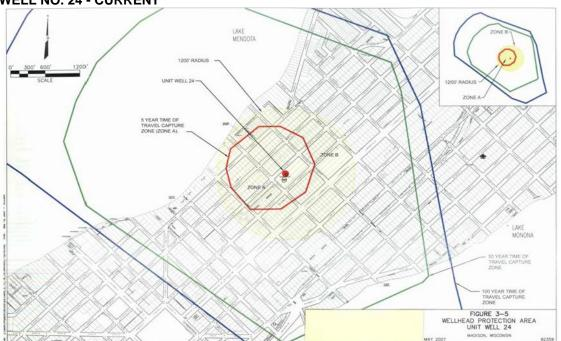


16. Subdivision (a) entitled "Map of Wellhead Protection District No. 24" of Subsection (21) entitled "Wellhead Protection District No. 24" of Section 28.102 entitled "Wellhead Protection Districts" of the Madison General Ordinances is amended to read as follows:

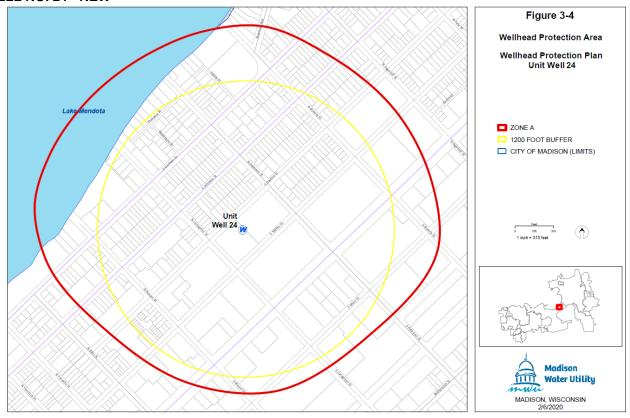
"(21) Wellhead Protection District No. 24.

The location of Well No. 24 and the surrounding Zone A and Zone B are shown in Sec. 28.102(21)(a). (a) Map of Wellhead Protection District No. 24."





WELL NO. 24 - NEW



17. Subdivision (a) entitled "Map of Wellhead Protection District No. 25" of Subsection (22) entitled "Wellhead Protection District No. 25" of Section 28.102 entitled "Wellhead Protection Districts" of the Madison General Ordinances is amended to read as follows:

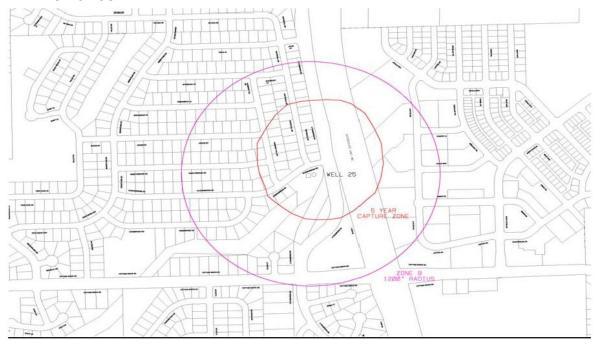
"(22) Wellhead Protection District No. 25.

The location of Well No. 25 and the surrounding Zone A and Zone B are shown in Sec. 28.102(22)(a).

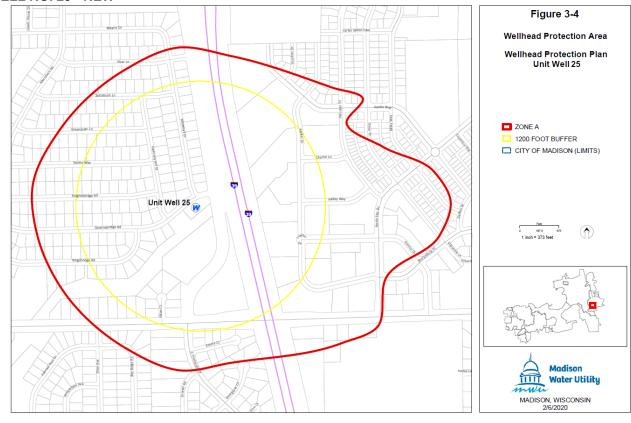
(a) Map of Wellhead Protection District No. 25."

Page 23

WELL NO. 25 - CURRENT



WELL NO. 25 - NEW

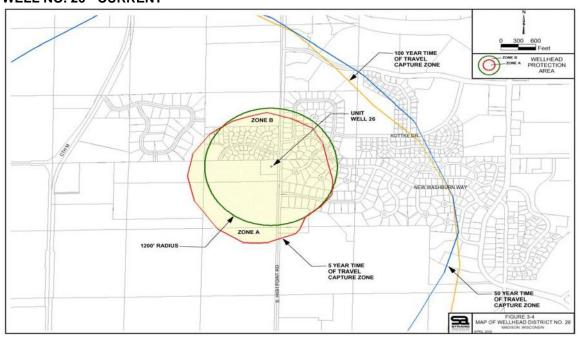


18. Subdivision (a) entitled "Map of Wellhead Protection District No. 26" of Subsection (23) entitled "Wellhead Protection District No. 26" of Section 28.102 entitled "Wellhead Protection Districts" of the Madison General Ordinances is amended to read as follows:

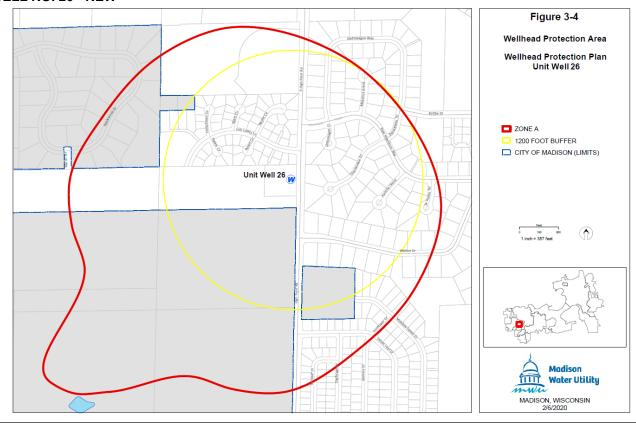
"(23) Wellhead Protection District No. 26.

The location of Well No. 26 and the surrounding Zone A and Zone B are shown in Sec. 28.102(23)(a). (a) Map of Wellhead Protection District No. 26."

WELL NO. 26 - CURRENT



WELL NO. 26 - NEW



19. Subdivision (a) entitled "Map of Wellhead Protection District No. 27" of Subsection (24) entitled "Wellhead Protection District No. 27" of Section 28.102 entitled "Wellhead Protection Districts" of the Madison General Ordinances is amended to read as follows:

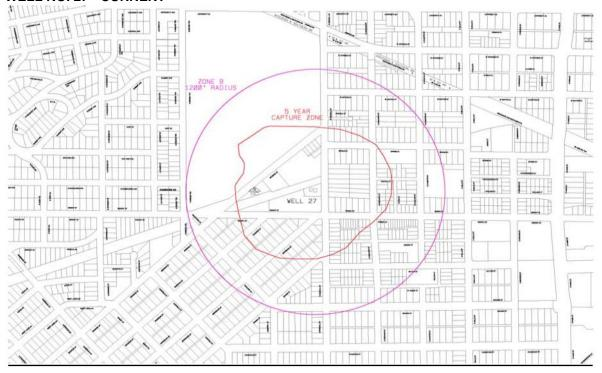
"(24) Wellhead Protection District No. 27.

The location of Well No. 27 and the surrounding Zone A and Zone B are shown in Sec. 28.102(24)(a).

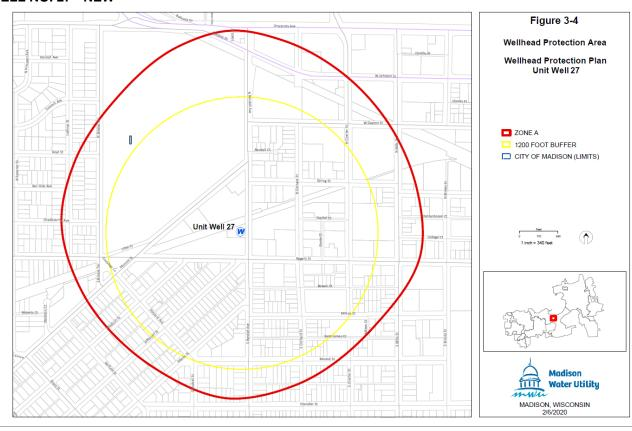
(a) Map of Wellhead Protection District No. 27."

Page 26

WELL NO. 27 - CURRENT



WELL NO. 27 - NEW



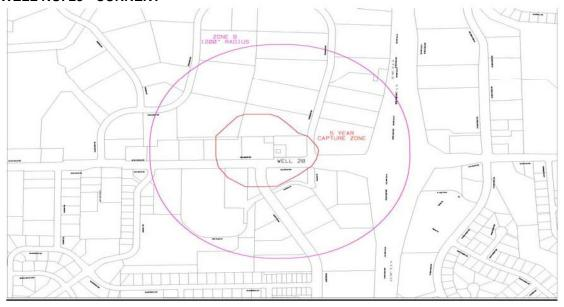
- 20. Subdivision (a) entitled "Map of Wellhead Protection District No. 28" of Subsection (25) entitled "Wellhead Protection District No. 28" of Section 28.102 entitled "Wellhead Protection Districts" of the Madison General Ordinances is amended to read as follows:
- "(25) Wellhead Protection District No. 28.

The location of Well No. 28 and the surrounding Zone A and Zone B are shown in Sec. 28.102(25)(a).

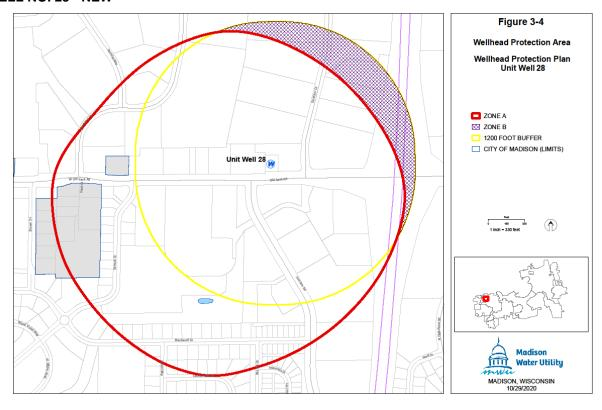
(a) Map of Wellhead Protection District No. 28."

Page 28

WELL NO. 28 - CURRENT



WELL NO. 28 - NEW



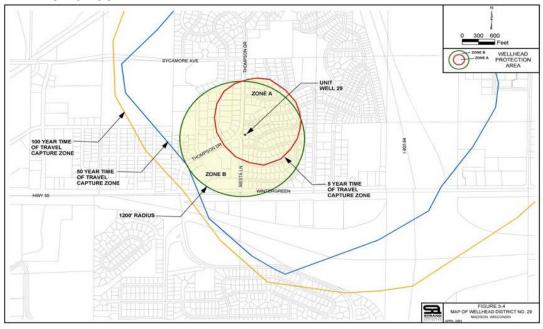
21. Subdivision (a) entitled "Map of Wellhead Protection District No. 29" of Subsection (26) entitled "Wellhead Protection District No. 29" of Section 28.102 entitled "Wellhead Protection Districts" of the Madison General Ordinances is amended to read as follows:

"(26) Wellhead Protection District No. 29.

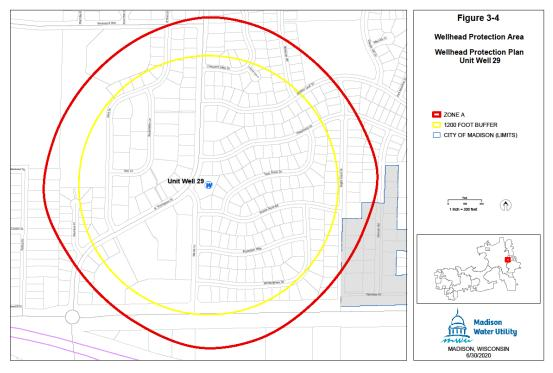
The location of Well No. 29 and the surrounding Zone A and Zone B are shown in Sec. 28.102(26)(a).

(a) Map of Wellhead Protection District No. 29."

WELL NO. 29 - CURRENT



WELL NO. 29 - NEW

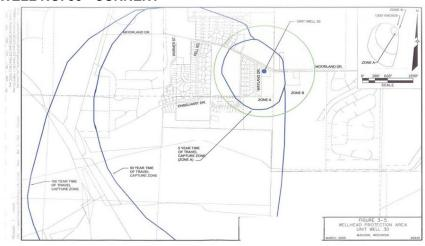


22. Subdivision (a) entitled "Map of Wellhead Protection District No. 30" of Subsection (27) entitled "Wellhead Protection District No. 30" of Section 28.102 entitled "Wellhead Protection Districts" of the Madison General Ordinances is amended to read as follows:

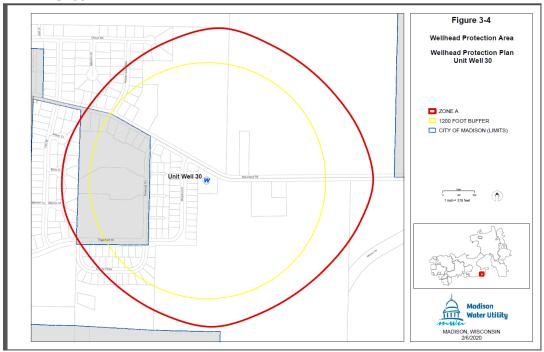
"(27) Wellhead Protection District No. 30.

The location of Well No. 30 and the surrounding Zone A and Zone B are shown in Sec. 28.102(27)(a). (a) Map of Wellhead Protection District No. 30.

WELL NO. 30 - CURRENT



WELL NO. 30 - NEW



23. Subsection (9) entitled "Wellhead Protection District No. 10" of Section 28.102 entitled "Wellhead Protection Districts" of the Madison General Ordinances is repealed:

"(9) Wellhead Protection District No. 10.

The location of Well No. 10 and the surrounding Zone A and Zone B are shown in Sec. 28.102(9)(a).

(a) Map of Wellhead Protection District No. 10." (Well has been abandoned. Save section number for future use.)

REPEALED MAP - WELL NO. 10 (ABANDONED)



24. Subsection (20) entitled "Wellhead Protection District No. 23" of Section 28.102 entitled "Wellhead Protection Districts" of the Madison General Ordinances is repealed:

"(20) Wellhead Protection District No. 23.

The location of Well No. 23 and the surrounding Zone A and Zone B are shown in Sec. 28.102(20)(a).

(a) Map of Wellhead Protection District No. 23."

(Well has been abandoned. Save section number for future use.)

REPEALED MAP - WELL NO. 23 (ABANDONED)

