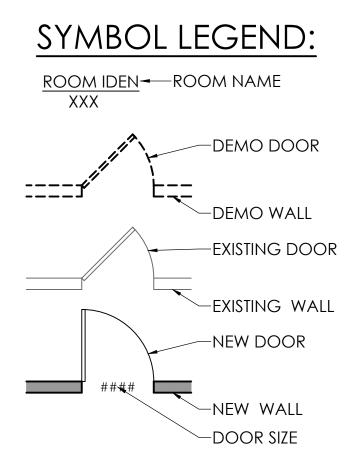
ARCHITECT: DESTREE DESIGN ARCHITECTS, INC.

222 WEST WASHINGTON AVE. SUITE 310 MADISON, WI 53703 PH: 608.268.1499 WWW.DESTREEARCHITECTS.COM

OWNER: **SUZANNE & MICHAEL SWIFT** 2240 KEYES AVE MADISON WI 53711



TITLE	
T000	TITLE SHEET
	ARCHITECTURAL
C100	DEMO ARCHITECTURAL SITE PLAN
C101	NEW CONSTRUCTION ARCH. SITE F
A100	BASEMENT PLAN
A101	FIRST FLOOR PLAN
A102	SECOND FLOOR PLAN
A103	ROOF PLAN
A300	EXTERIOR ELEVATIONS
A301	EXTERIOR ELEVATIONS

SHEFT INDEX.

SQUARE FOOTAGES

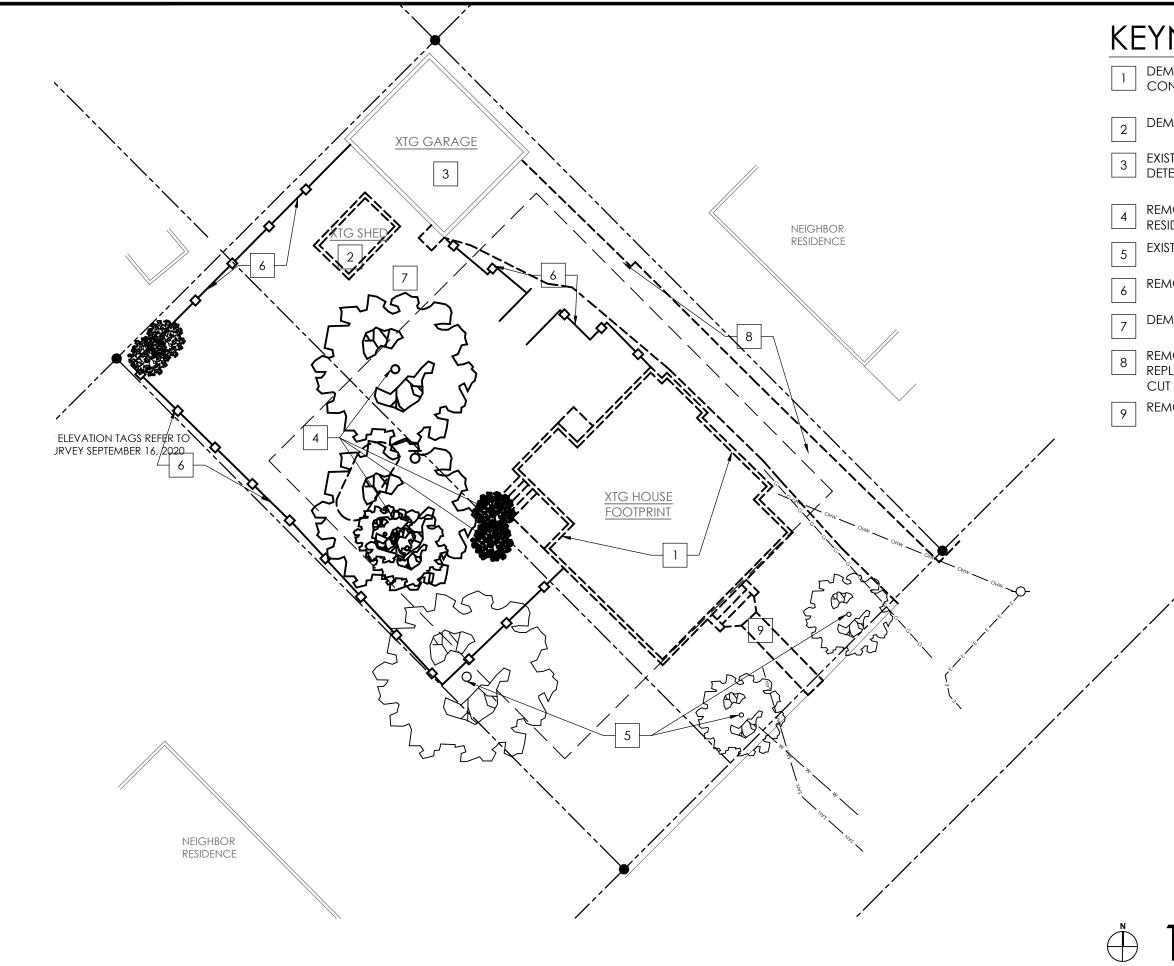
= 1,770 SF FIRST FLOOR SECOND FLOOR = 824 SF

SWIFT RESIDENCE 2240 KEYES AVE MADISON WI 53711









KEYNOTES

DEMO EXISTING HOUSE DUE TO POOR CONDITION - SEE CONDITION ASSESSMENT

DEMO EXISTING SHED

EXISTING GARAGE TO REMAIN - REPLACE DETERIORATING ROOF WITH NEW ROOF

REMOVE EXISTING TREES @ LOCATION OF NEW RESIDENCE

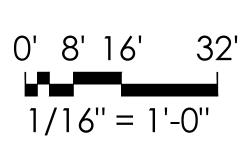
EXISTING MATURE TREES TO BE RETAINED

REMOVE FAILING EXISTING FENCE

DEMO EXISTING WOOD DECK

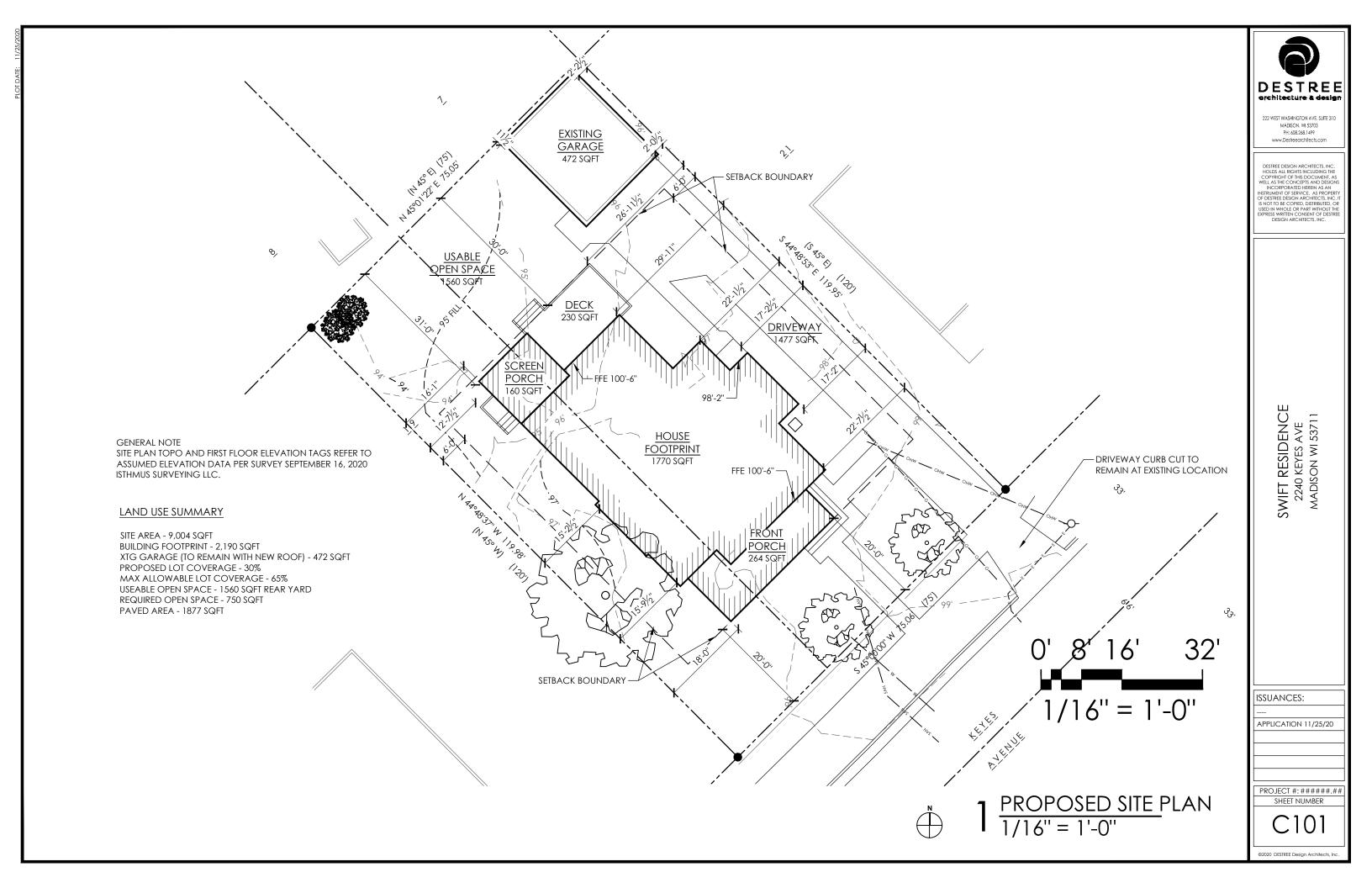
REMOVE EXISTING CONCRETE DRIVEWAY; REPLACE WITH NEW DRIVEWAY @ SAME CURB CUT

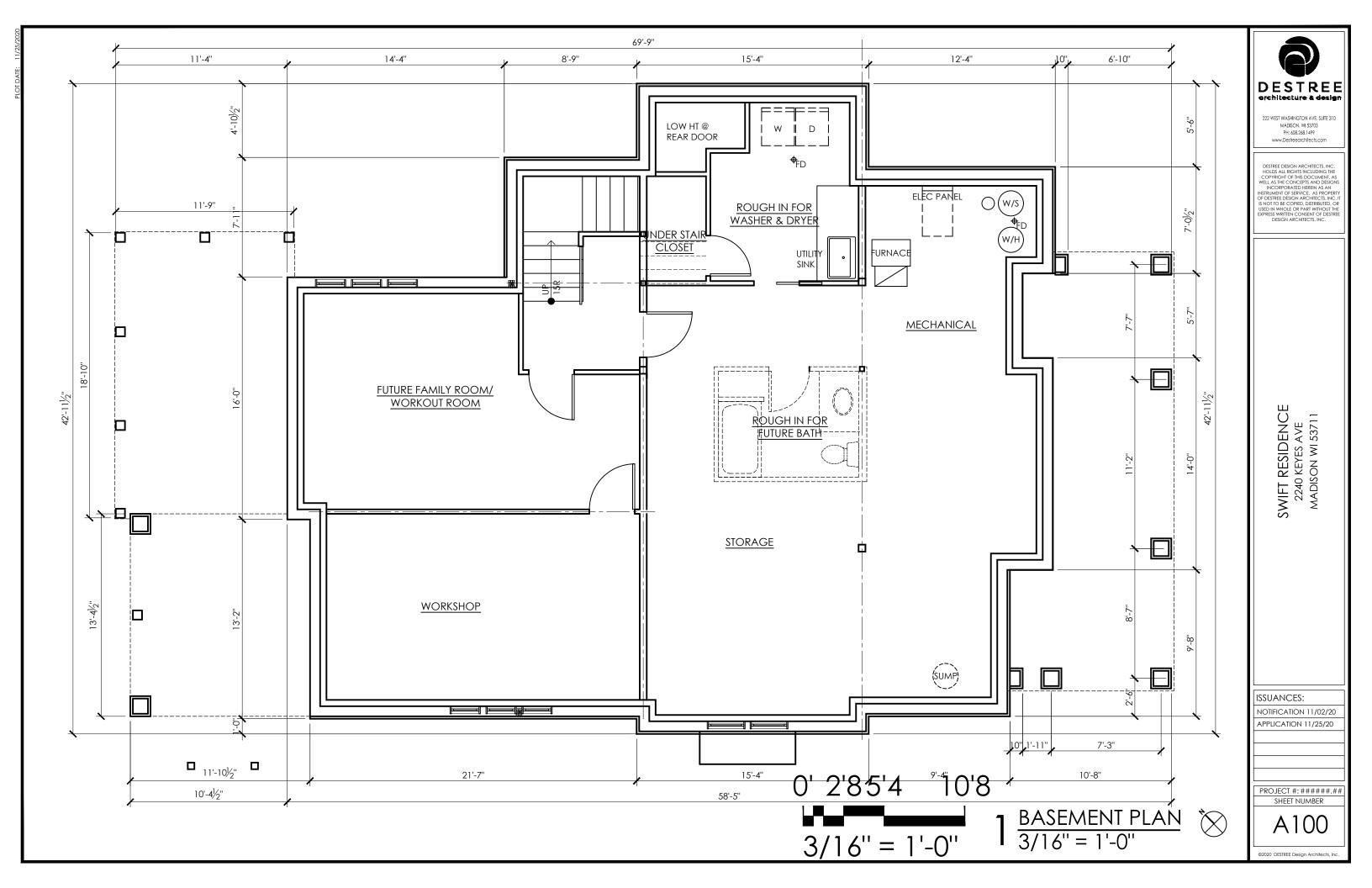
REMOVE EXISTING CONCRETE FRONT WALK

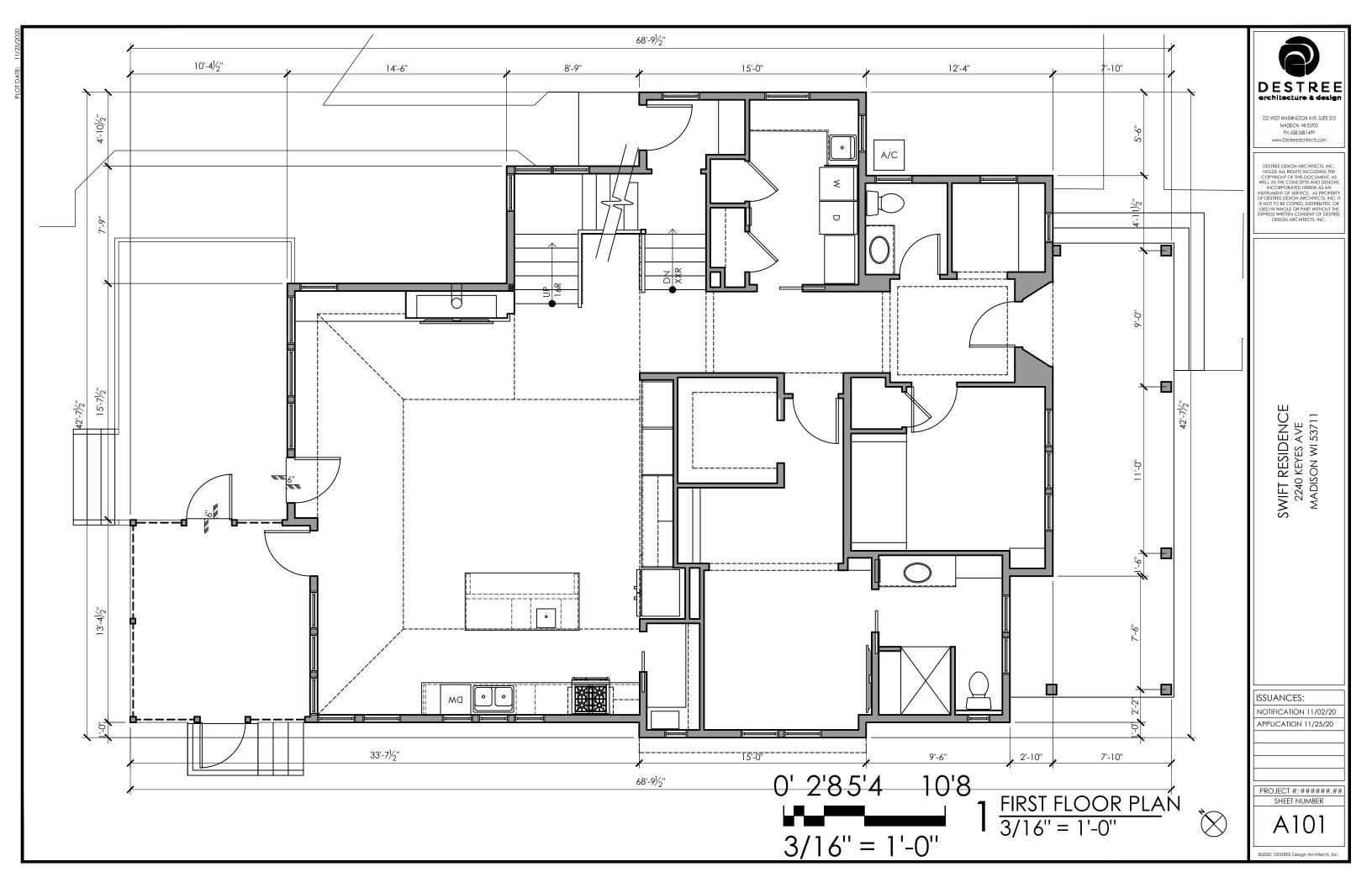


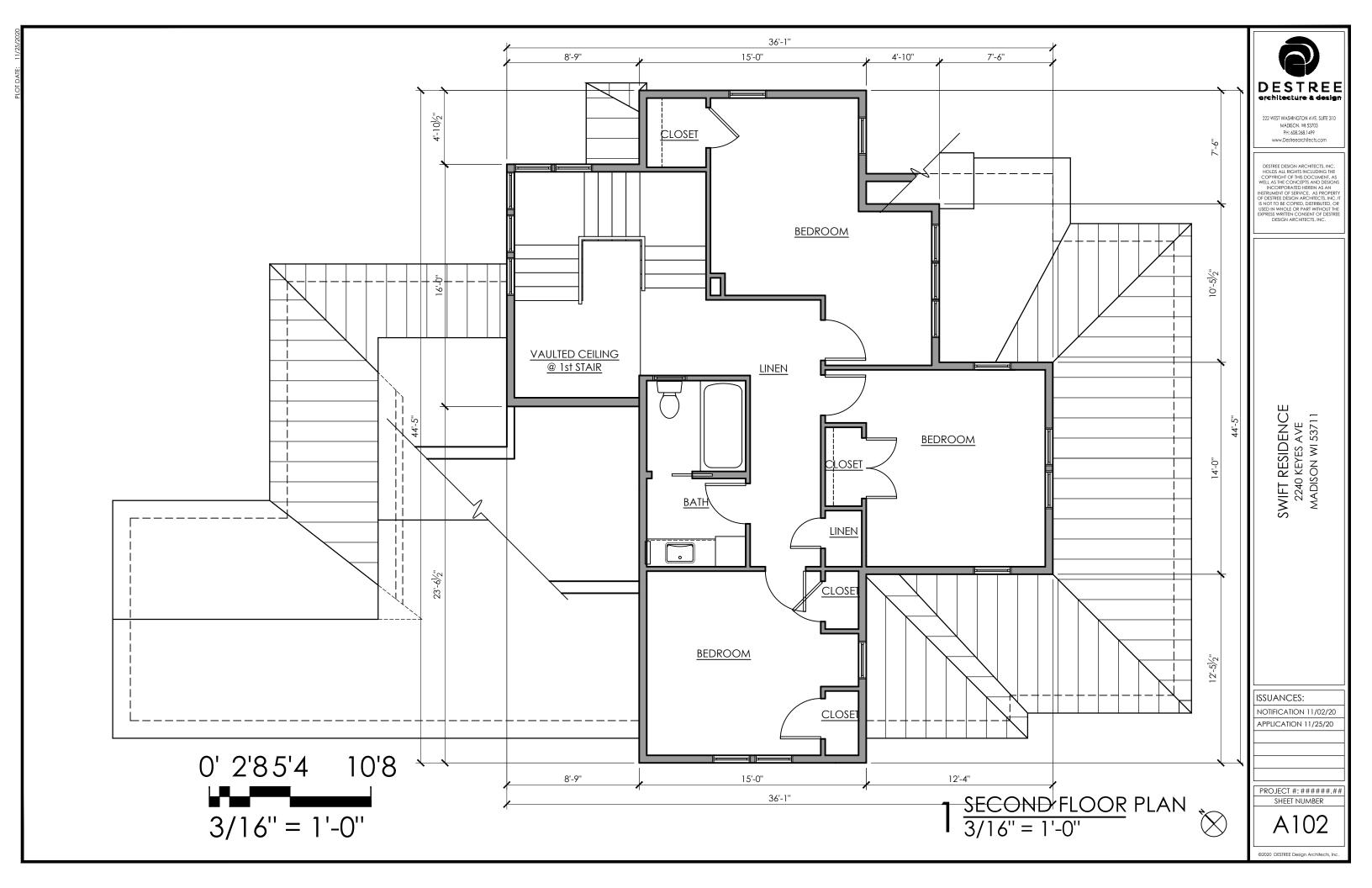
 $\frac{1}{1/16''} = 1'-0''$

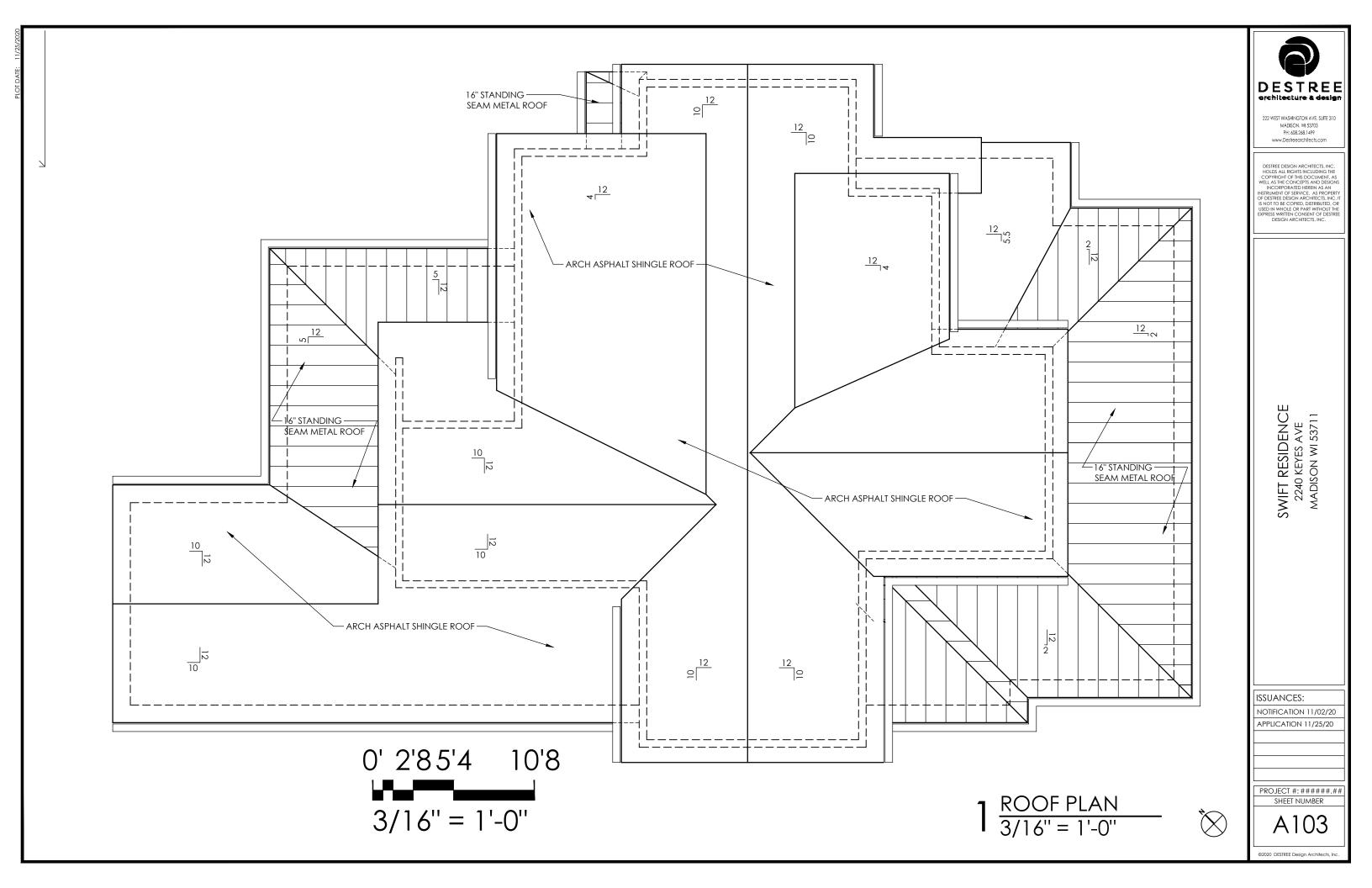


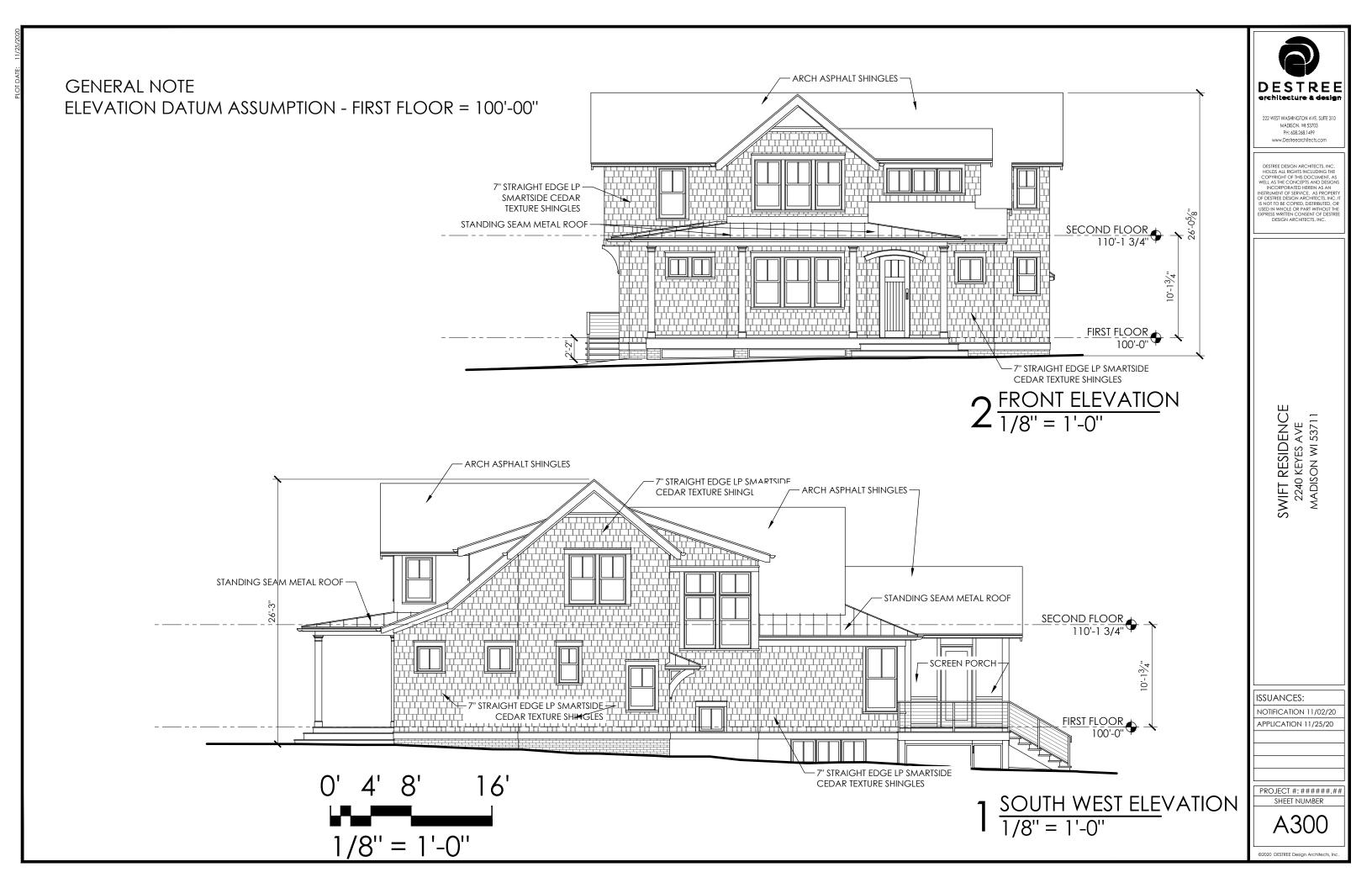


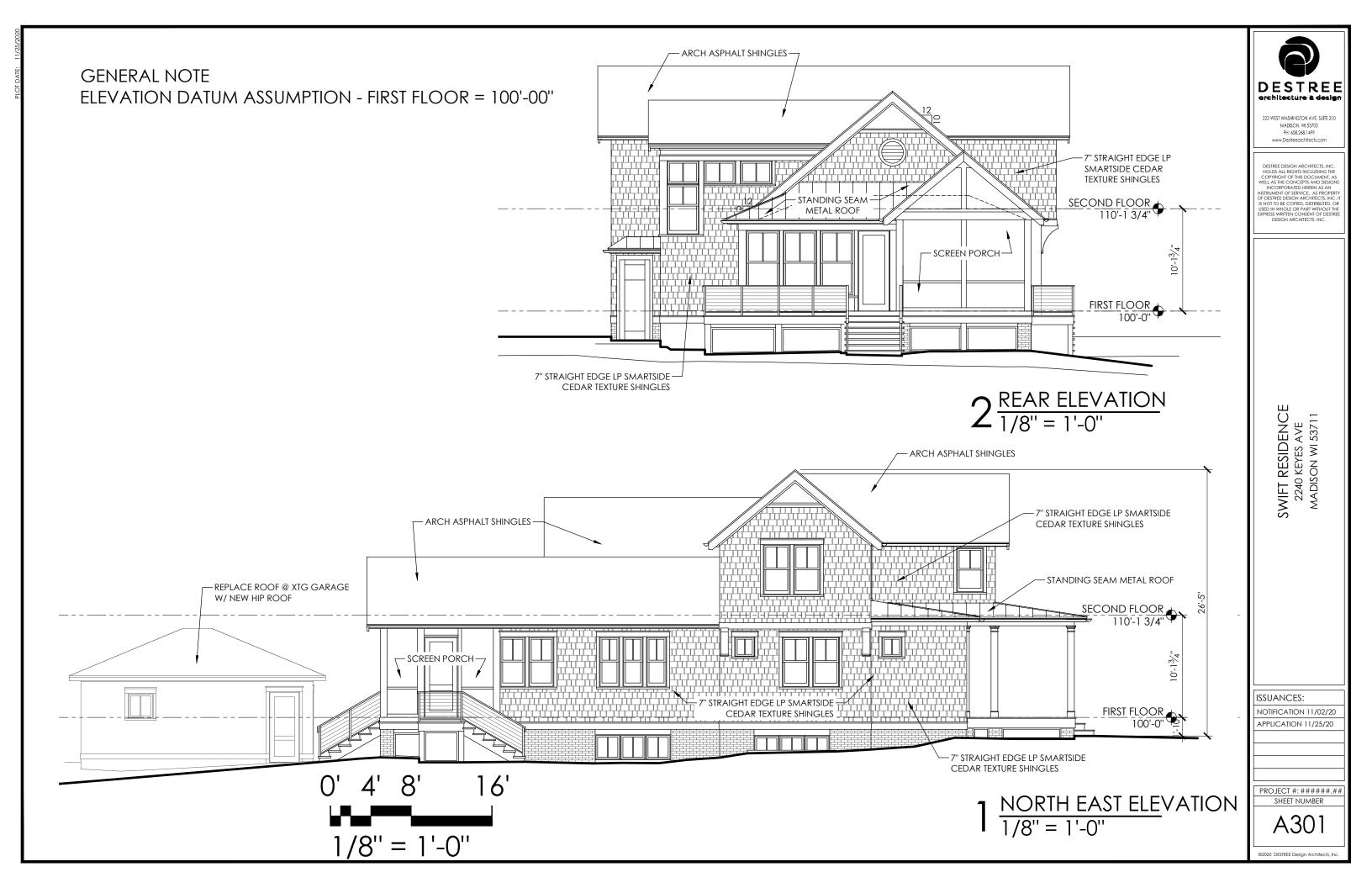


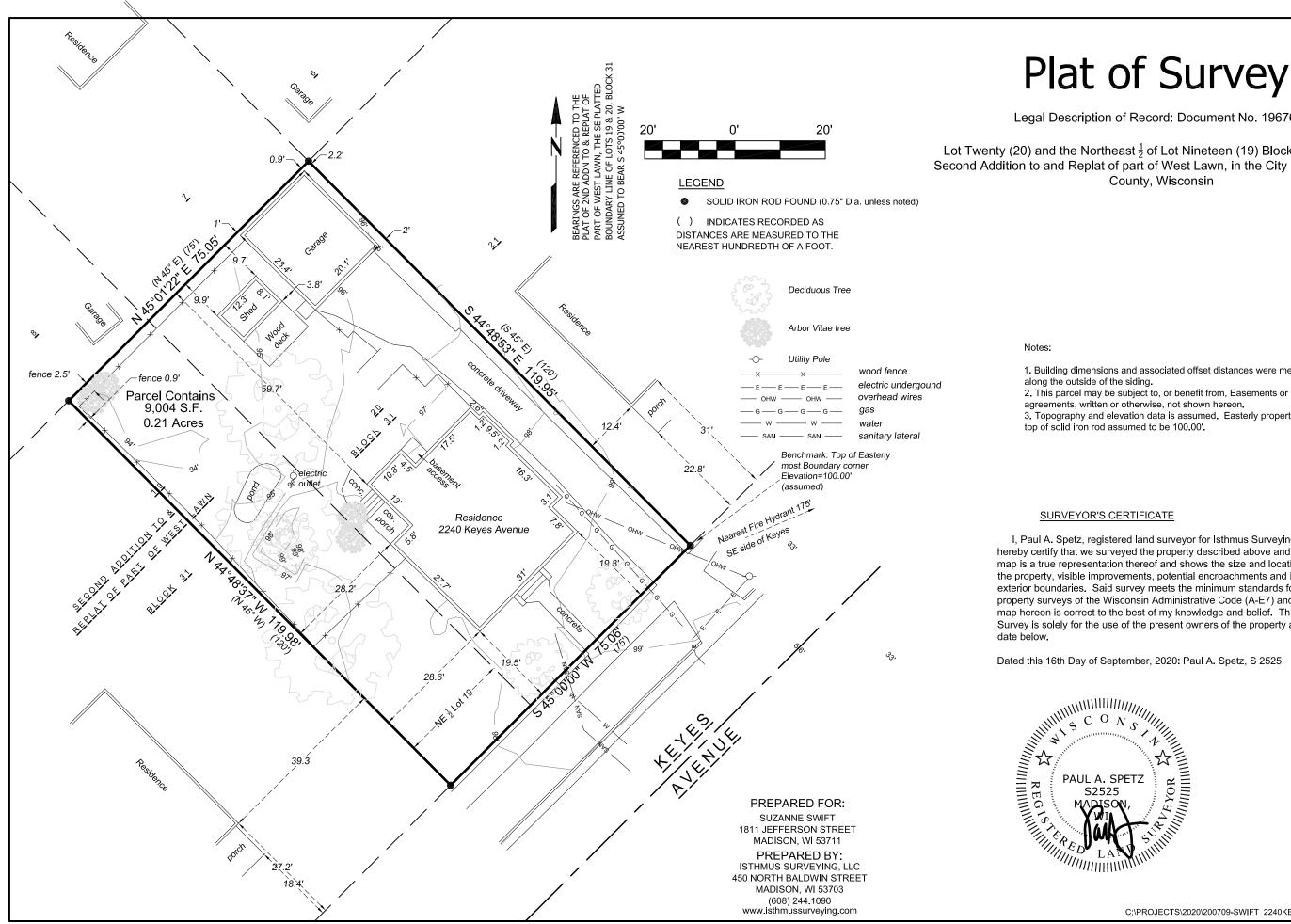












Plat of Survey

Legal Description of Record: Document No. 1967671

Lot Twenty (20) and the Northeast $\frac{1}{2}$ of Lot Nineteen (19) Block Thirty-one (31) Second Addition to and Replat of part of West Lawn, in the City of Madison, Dane County, Wisconsin

1. Building dimensions and associated offset distances were measured

3. Topography and elevation data is assumed. Easterly property corner

I, Paul A. Spetz, registered land surveyor for Isthmus Surveying LLC, hereby certify that we surveyed the property described above and that the map is a true representation thereof and shows the size and location of the property, visible improvements, potential encroachments and it's exterior boundaries. Said survey meets the minimum standards for property surveys of the Wisconsin Administrative Code (A-E7) and the map hereon is correct to the best of my knowledge and belief. This Survey is solely for the use of the present owners of the property at the

C:\PROJECTS\2020\200709-SWIFT_2240KEYES\200709-SWIFT_2240KEYESpos.dwg