

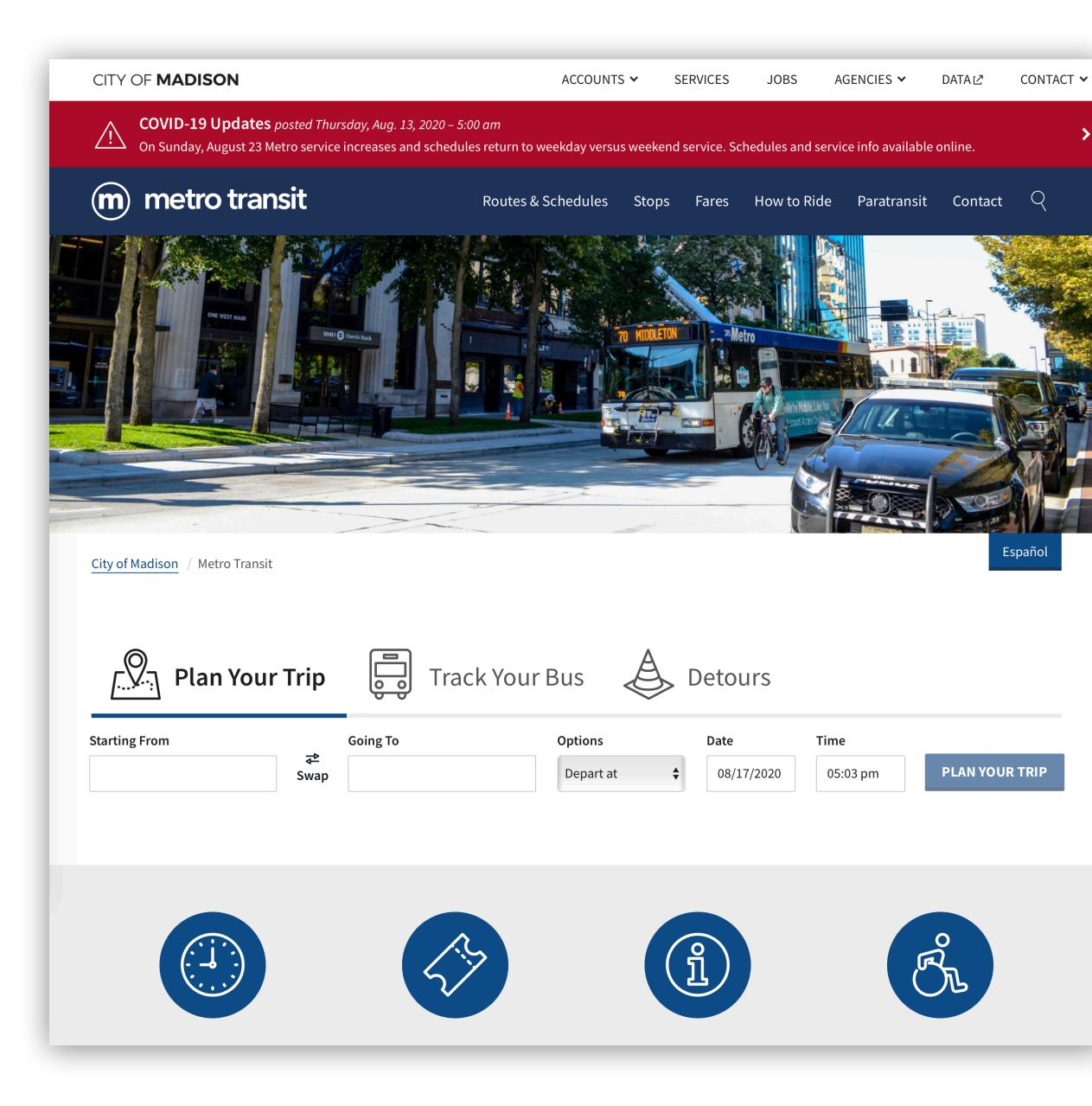


BRT Name, Identity, and Logo Direction

11.2.2020


Identity Goals





Current Metro Branding


Refreshed Logo:






11.2.2020 **ZEBRADOG**







Current Metro Branding - Bus Graphic

11.2.2020 **ZEBRADOG**



MADISON EAST-WEST BRT PLANNING STUDY Locally Preferred Alternative Report



May 2020

Prepared for: City of Madison



Prepared by:

AECOM

and Objectives

owing four goals and related objectives were established for the East-West BRT Corridor. These ilized for the development of evaluation criteria used in comparing the alternative transit ent options for the corridor. The goals and objectives are outlined in Table 2.

. East-West BRT Corridor Goals and Objectives

	•
	Objective
se the efficiency, iveness, and utilization isit for all users	 Provide reliable, frequent service that existing customers and attracts "choice
	• Provide capacity for future growth in
	Provide enhanced passenger amenitie
	Reduce travel times
ntly manage the sted increase in or travel demand	 Provide frequent, high-capacity, one- between key East-West BRT Corridor
	 Manage increasing corridor travel der use of the existing transportation net
	 Contribute to acceptable levels of transupply in the corridor
	Improve pedestrian and bicycle connection Corridor transit
	Coordinate with existing and planned
bute to a socially-, mically-, and nmentally-sustainable ortation network	 Promote a more efficient and sustaina that reduces energy usage, emissions
	 Increase mobility and accessibility for populations
	 Support regional planning efforts for modal transportation network in the r
	 Support local and regional goals for or development along the corridor
	Support institutional and key stakeho
p and select an nentable and unity-supported t	 Define and select transit improvemen stakeholder and agency support
	 Define and select transit improvemen financially feasible, both in the short-
	 Define and select transit improvemen FTA funding

tion Criteria

t-West BRT Planning Study followed a two-phase method to identify and develop the LPA.

MADISON EAST-WEST BRT PLANNING STUDY

Loc



<complex-block>

METRO BRT VISION

The Madison Area Transportation Planning Board, in cooperation with the Capital Area Regional Planning Commission, SRF Consulting Group, Inc., and Metro Transit, completed a feasibility study to investigate how BRT may be used in the Madison Area. This study investigated four corridors radiating from Central Madison – west, south, east, and north – connected through a *central spine through the Isthmus.*

ZEBRADOG



11.2.2020

Locally Preferred Alternative Report

at improves the experience of ice" riders n transit ridership ties and infrastructure

e-seat transit connections r activity generators emand through more efficient etwork affic operations and parking

nections to East-West BRT

d transit services nable transportation system s, and cost of living r transit-dependent

r a more balanced, multiregion compact, mixed-use

older planning efforts ents with strong public,

nts that are cost-effective and - and long-term nts that are competitive for

Page | 9





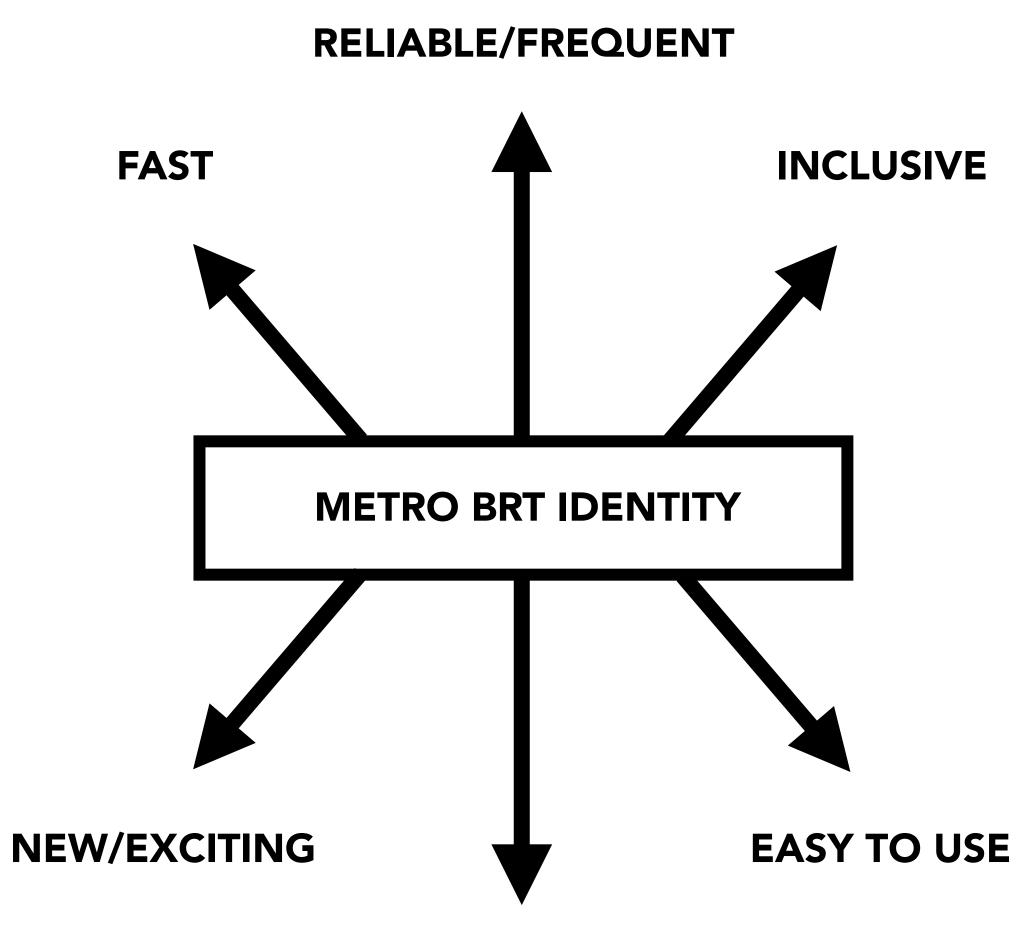


Discovery

EQUITABLE FAST RELIABLE FREQUENT MEMOTIABLE NAME / Easy to premonne / Remember Transit Language / Exiting / Not Intimidating Deliver the promise of Reliable Service/Fast NEW Experience / possive experience Approachable / Easy to understand. Nome reinforces speed / Brand Permise.









Themes

GREATER MADISON AREA



BRT Name Study

1901 (m) metro transit



1. Reflects Brand Ideals

2. Catchy/Easy To Say

3. Originality/Unique

Ideal BRT Name Criteria

4. Locally Distinctive







Falcon

Quick

Fly

Zip

Name Ideation

Zoom

Light

Speed

Fast

Express

Jet

Speed

Accelerate



Transit

Commute

Shuttle

Passage

Name Ideation

Forward

Metro

Transit

Line

Route

Transportation

Loop

Connected

11.2.2020 **ZEBRADOG**

MAP



Four Lakes

Bike Friendly

Isthmus

Flamingo



College Town

Red

Tradition

Name Ideation

Forward

Beautiful

Commuter

Badger

Madison Region

Parking struggle

Recreation

Terrace





Metro Flyer

ICON

The Current

Bolt

STREAMLINE

Name Ideation

Metro Rapid Lake Line Forward Metro

DASH

Nexus

<section-header>

WeGo

11.2.2020 **ZEBRADOG**



Metro Flyer



The Current

Bolt

STREAMLINE

Name Ideation

Metro Rapid

Lake Line

Forward Metro

DASH

Nexus

Max

Vibe

LINX

DART

WeGo

11.2.2020 **ZEBRADOG**



BRT Names | Name Considerations



te: Metropolitan Planning Organization (MPO), dison Planning Division /2018

Lake Mendot

Metro Transit High-Speed Service

Mineral Point Rd. or Odana

BRT Name | Scheme One

Monona



te: Metropolitan Planning Organization (MPO), dison Planning Division /2018

Lake Mendot

Metro Transit Metro Rapid High Speed Service

Campus Dr.

Mineral Point Rd. or Odana

BRT Name | Scheme One

Lake Monona

Monona



BRT Name | Scheme One

Metro Rapid





METRO TRANSIT HIGH-SPEED SERVICE

Metro Rapid

"Get there faster with Metro Rapid"

"Moving Madison Forward"

"Accelerate Today"

BRT Name | Scheme One

TAGLINE IDEAS

ZEBRADOG 11.2.2020



Rapid Red | Rapid Green | Rapid Blue

BRT Name | Scheme One





te: Metropolitan Planning Organization (MPO), dison Planning Division /2018

Lake Mendot

ISTHMUS CONNECTION

ills

Campus Dr

Mineral Point Rd. or Odana

BRT Name | Scheme Two

Monona



te: Metropolitan Planning Organization (MPO), dison Planning Division /2018

Lake Mendot

ISTHMUS CONNECTION

horewood Hills

Campus Dr.

O University Ave

Mineral Point Rd. or Odana

BRT Name | Scheme Two

Lake Monona

Monona



BRT Name | Scheme Two





ISTHMUS CONNECTION

ICON Rapid Transit

BRT Name | Scheme Two

TAGLINE IDEAS

- "Connecting Madison with the greater Madison area."
 - "You can with ICON"
 - "Commute quicker with ICON"
 - "Get on with ICON"
 - "Get there with ICON"
 - "Jump on the ICON"

11.2.2020 ZEBRADOG



ICON Red ICON Green ICON Blue

BRT Name | Scheme Two

LINES



te: Metropolitan Planning Organization (MPO), dison Planning Division /2018

Lake Mendot

Community Transit

horewood

Campus Dr

Mineral Point Rd. or Odana

BRT Name | Scheme Three

Monona



e: Metropolitan Planning Organization (MPO), dison Planning Division /2018

Lake Mendot

WE Community Transit GO

horewood

Campus Dr.

University Ave

Mineral Point Rd. or Odana

BRT Name | Scheme Three

Lake Monona

Monona



BRT Name | Scheme Three





COMMUNITY TRANSIT



"Get on with WEGO"

BRT Name | Scheme Three

TAGLINE IDEAS

"Where you go, WEGO"

ZEBRADOG 11.2.2020



BRT Name | Scheme Three

LINES

GO Red GO Green GO Blue



te: Metropolitan Planning Organization (MPO), dison Planning Division /2018

Lake Mendot

Dane Area Rapid Transit

Mineral Point Rd. or Odana

BRT Name | Scheme Four

Monona



te: Metropolitan Planning Organization (MPO), dison Planning Division /2018

Lake Mendot

Dane Area Rapid Transit

horewood

Campus Dr

Mineral Point Rd. or Odana

BRT Name | Scheme Four

Lake Monona

Monona



se: Metropolitan Planning Organization (MPO), dison Planning Division /2018

> D Shorewood Hills Campus Dr O University Ave

Mineral Point Rd. or Odana

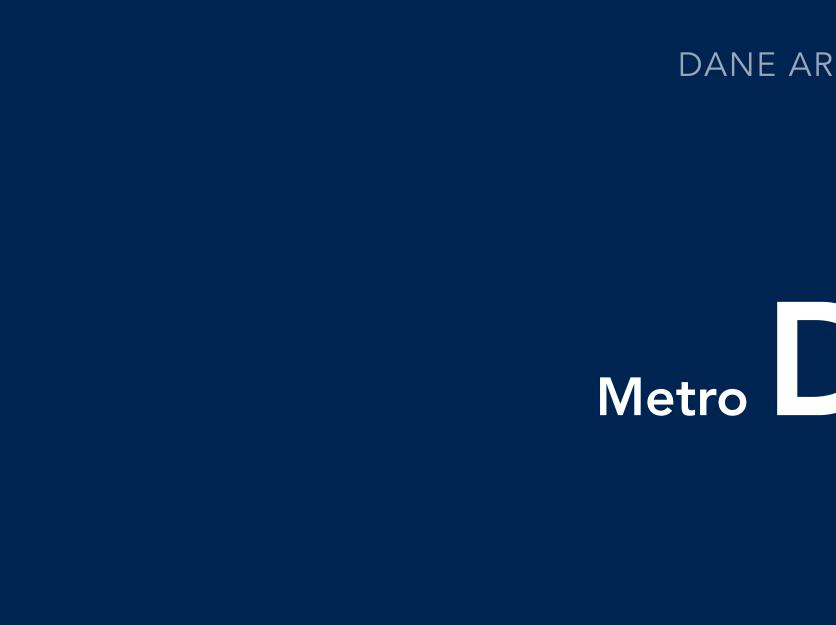
BRT Name | Scheme Four

DART

Lake Monona

Monona





"Quick. Convenient. Reliable."

"A Four Lakes transit solution."

BRT Name | Scheme Four

DANE AREA RAPID TRANSIT

Metro DART

TAGLINE IDEAS

ZEBRADOG 11.2.2020



DARTRed | DARTGreen | DARTBlue

BRT Name | Scheme Four

LINES



SCHEME ONE

SCHEME TWO

Metro Rapid

(Metro Transit High-Speed Service)

"Moving Madison Forward"

"Accelerate Today"

ICON Rapid Transit

(Isthmus Connection)

"You can with ICON"

"Commute quicker with ICON"

BRT Name Review

SCHEME THREE

SCHEME FOUR

WeGo Metro

(Community Transit)

"Where you go, WEGO"

"Get on with WEGO"

Metro **DART**

(Dane Area Rapid Transit)

"Quick. Convenient. Reliable."

"A Four Lakes transit solution."

11.2.2020 **ZEBRADOG**



