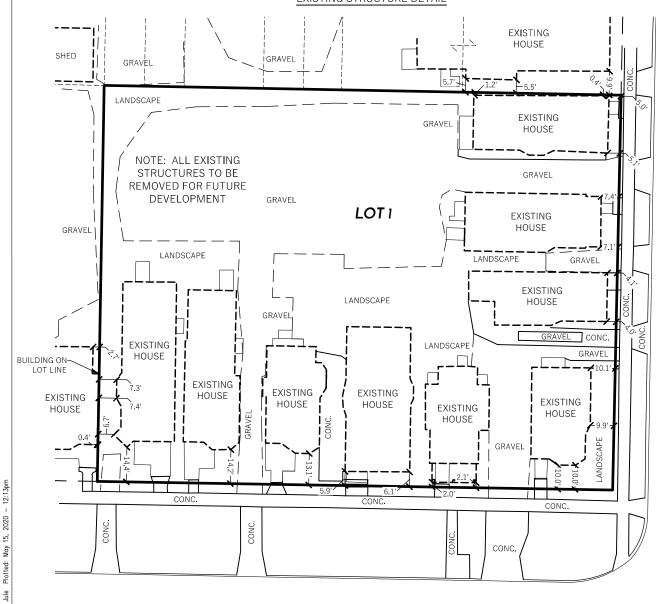
12:12pm 2020 May 15, Plotted: Jule User: 1 OF 6 . WSO Wash-CSM.dwg Washington/dwg\200688_PLI 500 W 500 W. V C:\Users\Jule\Desktop\200688_PLI -

ALL OF LOTS 10-12, AND PART OF LOT 13, OF BLOCK 33, PRICHETTE PLAT OF MADISON - ALSO KNOWN AS - PLAT OF MADISON THE CAPITOL OF WISCONSIN, BEING A PART OF THE SOUTHWEST QUARTER OF THE NORTHEAST QUARTER OF SECTION 23, TOWNSHIP 7 NORTH, RANGE 9 EAST, CITY OF MADISON, DANE COUNTY, WISCONSIN.

EXISTING STRUCTURE DETAIL



WEST WASHINGTON AVENUE

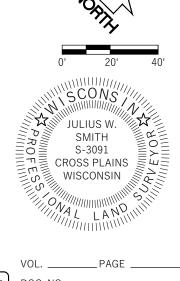
LEGEND

 CSM BOUNDARY RIGHT-OF-WAY LINE CENTERLINE EDGE OF CONCRETE - EDGE OF GRAVEL

---- PLATTED LINE ---- BUILDING FOOTPRINT

NOTES:

- THIS PARCEL IS SUBJECT TO ALL EASEMENTS AND AGREEMENTS, BOTH RECORDED AND UNRECORDED.
- SEE SHEET 3 OF 6 FOR EXISTING FASEMENT DETAILS
- ALL EXISTING BUILDINGS TO BE REMOVED



STREE.

BASSETT

NORTH



PREPARED BY:

312 EAST MAIN STREET MOUNT HOREB, WI 53572 w.wyserengineering.co

PREPARED FOR: KELLER REAL ESTATE GROUP

448 WEST WASHINGTON AVENUE MADISON, WI 53703

SURVEYED BY: ZMR/JWS DRAWN BY: APPROVED BY: JWS

PROJECT NO: 200688 SHEET NO: 2 of 6

DOC. NO. C.S.M. NO.

Wash-CSM.dwg Washington\dwg\200688_PLI 500 500 W. C:\Users\Jule\Desktop\200688_PLI -

Plotted:

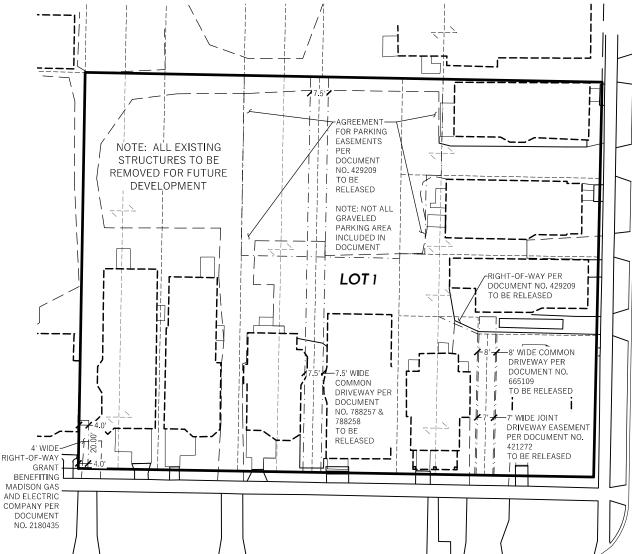
User:

CSM 2 OF 6

Layout:

ALL LOTS 10-12, AND PART OF LOT 13, OF BLOCK 33, PRICHETTE PLAT OF MADISON - ALSO KNOWN AS - PLAT OF MADISON THE CAPITOL OF WISCONSIN, BEING A PART OF THE SOUTHWEST QUARTER OF THE NORTHEAST QUARTER OF SECTION 23, TOWNSHIP 7 NORTH, RANGE 9 EAST, CITY OF MADISON, DANE COUNTY, WISCONSIN.

EXISTING EASEMENT DETAIL



WEST WASHINGTON AVENUE

LEGEND

. 12:13pm

2020 -

May 15,

Plotted: JE e

User:

CSM 3 OF 6

Layout:

Washington/dwg\200688_PLI 500 W Wash-CSM.dwg

500 W. 1

C:\Users\Jule\Desktop\200688_PLI -

CSM BOUNDARY - RIGHT-OF-WAY LINE

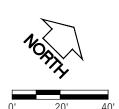
-- PLATTED LINE · — · — EXISTING EASEMENT

EDGE OF CONCRETE – EDGE OF GRAVEL

---- BUILDING FOOTPRINT

NOTES:

THIS PARCEL IS SUBJECT TO ALL EASEMENTS AND AGREEMENTS, BOTH RECORDED AND UNRECORDED.



STREE

BASSET

NORTH

40 20 S-5.

WISCONSIN

WISCONSIN

PAGE -

WYSER

312 EAST MAIN STREET MOUNT HOREB, WI 53572 w.wyserengineering.co

PREPARED FOR:

448 WEST WASHINGTON AVENUE MADISON, WI 53703

SURVEYED BY: DRAWN BY:

PROJECT NO:

DOC. NO.

PREPARED BY:

KELLER REAL ESTATE GROUP

ZMR/JWS APPROVED BY: JWS

SHEET NO:

200688 3 of 6 C.S.M. NO.

CERTIFIED	SURVEY	/ MAP	NO.
-----------	--------	-------	-----

ALL OF LOTS 10-12, AND PART OF LOT 13, OF BLOCK 33, PRICHETTE PLAT OF MADISON - ALSO KNOWN AS - PLAT OF MADISON THE CAPITOL OF WISCONSIN, BEING A PART OF THE SOUTHWEST QUARTER OF THE NORTHEAST QUARTER OF SECTION 23, TOWNSHIP 7 NORTH, RANGE 9 EAST, CITY OF MADISON, DANE COUNTY, WISCONSIN.

LEGAL DESCRIPTION

AS FURNISHED:

PART OF LOTS TEN (10) AND ELEVEN (11), BLOCK THIRTY-THREE (33), ORIGINAL PLAT OF MADISON, IN THE CITY OF MADISON, DANE COUNTY, WISCONSIN, DESCRIBED AS FOLLOWS: COMMENCING AT A POINT ON THE SOUTHWEST LINE OF NORTH BASSETT STREET, 59 FEET NORTHWEST OF THE EAST CORNER OF LOT 10; THENCE NORTHWEST ALONG BASSETT STREET, 33 FEET; THENCE SOUTHWEST PARALLEL WITH WEST WASHINGTON AVENUE, 82.5 FEET; THENCE SOUTHEAST PARALLEL WITH BASSETT STREET, 26 FEET; THENCE NORTHEAST PARALLEL WITH WEST WASHINGTON AVENUE, 33 FEET; THENCE SOUTHEAST PARALLEL WITH BASSETT STREET, 7 FEET; THENCE NORTHEAST PARALLEL WITH WEST WASHINGTON AVENUE, 49.71 FEET MORE OR LESS TO THE POINT OF BEGINNING.

PART OF LOTS TEN (10) AND ELEVEN (11), BLOCK THIRTY-THREE (33), ORIGINAL PLAT OF MADISON, IN THE CITY OF MADISON, DANE COUNTY, WISCONSIN, DESCRIBED AS FOLLOWS: COMMENCING AT A POINT ON BASSETT STREET, 92 FEET NORTHWEST FROM THE EAST CORNER OF SAID LOT 10; THENCE NORTHWEST 33 FEET; THENCE AT RIGHT ANGLES TO BASSETT STREET SOUTHWEST 82.5 FEET; THENCE SOUTHEAST 33 FEET; THENCE NORTHEAST 82.5 FEET TO THE POINT OF BEGINNING.

THE NORTHWEST 40 FEET OF LOT TEN (10) AND THE NORTHWEST 40 FEET OF THE NORTHEAST 16.5 FEET OF LOT ELEVEN (11), BLOCK THIRTY-THREE (33), ORIGINAL PLAT OF MADISON, IN THE CITY OF MADISON, DANE COUNTY, WISCONSIN.

THE NORTHEAST 45.5 FEET OF THE SOUTHEAST 59 FEET OF LOT TEN (10), BLOCK THIRTY-THREE (33), ORIGINAL PLAT OF MADISON, IN THE CITY OF MADISON, DANE COUNTY, WISCONSIN

THE NORTHEAST 34.8 FEET OF THE SOUTHWEST 49.5 FEET OF LOT ELEVEN (11), BLOCK THIRTY-THREE (33), ORIGINAL PLAT OF MADISON, IN THE CITY OF MADISON, DANF COUNTY, WISCONSIN.

PART OF LOTS TEN (10) AND ELEVEN (11), BLOCK THIRTY-THREE (33), ORIGINAL PLAT OF MADISON, IN THE CITY OF MADISON, DANE COUNTY, WISCONSIN, DESCRIBED AS FOLLOWS: COMMENCING AT THE EAST CORNER OF SAID LOT 11; THENCE SOUTHWESTERLY ALONG THE NORTHWESTERLY LINE OF WEST WASHINGTON AVENUE, 16.5 FEET; THENCE NORTHWESTERLY PARALLEL WITH NORTH BASSETT STREET, 66 FEET; THENCE NORTHEASTERLY PARALLEL WITH WEST WASHINGTON AVENUE, 33 FEET; THENCE SOUTHEASTERLY PARALLEL WITH NORTH BASSETT STREET, 7 FEET; THENCE NORTHEASTERLY PARALLEL WITH WEST WASHINGTON AVENUE, 4 FEET; THENCE SOUTHEASTERLY PARALLEL WITH NORTH BASSETT STREET, 59 FEET TO WEST WASHINGTON AVENUE; THENCE SOUTHWESTERLY ALONG SAID AVENUE 20.5 FEET TO THE POINT OF BEGINNING.

THE SOUTHWESTERLY 14.7 FEET OF LOT ELEVEN (11), AND THE NORTHEASTERLY 16.5 FEET OF LOT TWELVE (12), BLOCK THIRTY-THREE (33), ORIGINAL PLAT OF MADISON, IN THE CITY OF MADISON, DANE COUNTY, WISCONSIN.

THE NORTHEAST 2/3 OF THE SOUTHWEST 3/4 OF LOT TWELVE (12), BLOCK THIRTY-THREE (33), ORIGINAL PLAT OF MADISON, IN THE CITY OF MADISON. DANE COUNTY, WISCONSIN.

THE SOUTHWEST 1/4 OF LOT TWELVE (12), AND THE NORTHEAST 1/4 OF LOT THIRTEEN (13), BLOCK THIRTY-THREE (33), ORIGINAL PLAT OF MADISON, IN THE CITY OF MADISON, DANE COUNTY, WISCONSIN.

AS SURVEYED:

ALL OF LOTS 10-12, AND PART OF LOT 13, OF BLOCK 33, PRICHETTE PLAT OF MADISON - ALSO KNOWN AS - PLAT OF MADISON THE CAPITOL OF WISCONSIN, BEING A PART OF THE SOUTHWEST QUARTER OF THE NORTHEAST QUARTER OF SECTION 23, TOWNSHIP 7 NORTH, RANGE 9 EAST, CITY OF MADISON, DANE COUNTY, WISCONSIN, MORE PARTICULARLY DESCRIBED AS FOLLOW:

COMMENCING AT THE NORTH QUARTER CORNER OF AFORESAID SECTION 23; THENCE ALONG THE WEST LINE OF THE NORTHEAST QUARTER OF SAID SECTION 23, SOUTH 00 DEGREES 00 MINUTES 56 SECONDS WEST, 1858.68 FEET; THENCE SOUTH 89 DEGREES 59 MINUTES 04 SECONDS EAST, 704.64 FEET TO A POINT ON THE NORTHWESTERLY RIGHT-OF-WAY OF WEST WASHINGTON AVENUE, AND THE SOUTH CORNER OF LANDS DESCRIBED IN A DOCUMENT RECORDED IN VOLUME 27176 OF DEEDS ON PAGE 16 AS DOCUMENT NO. 2593314, ALSO BEING THE POINT OF BEGINNING; THENCE ALONG THE SOUTHWESTERLY LINE OF SAID LANDS IN DOCUMENT NO. 2593314, NORTH 44 DEGREES 00 MINUTES 42 SECONDS WEST, 164.99 FEET TO THE WEST CORNER OF SAID LANDS IN DOCUMENT 2593314; THENCE ALONG THE NORTHWESTERLY LINES OF AFORESAID LOTS 10-13, BLOCK 33, PRICHETTE PLAT OF MADISON, NORTH 46 DEGREES 04 MINUTES 24 SECONDS EAST, 215.40 FEET TO A POINT ON THE SOUTHWESTERLY RIGHT-OF-WAY OF NORTH BASSETT STREET, AND THE NORTH CORNER OF AFORESAID LOT 10; THENCE ALONG SAID SOUTHWESTERLY RIGHT-OF-WAY OF NORTH BASSETT STREET, SOUTH 43 DEGREES 46 MINUTES 55 SECONDS EAST, 164.56 FEET TO THE NORTHWESTERLY RIGHT-OF-WAY OF WEST WASHINGTON AVENUE, AND THE EAST CORNER OF AFORESAID LOT 10; THENCE ALONG SAID NORTHWESTERLY RIGHT-OF-WAY OF WEST WASHINGTON AVENUE, SOUTH 45 DEGREES 57 MINUTES 37 SECONDS WEST, 214.74 FEET TO THE POINT OF REGINNING.

SAID PARCEL CONTAINS 35,438 SQUARE FEET OR 0.81 ACRES.

SURVEYOR'S CERTIFICATE

I, JULIUS W. SMITH, WISCONSIN PROFESSIONAL LAND SURVEYOR S-3091, DO HEREBY CERTIFY THAT BY DIRECTION OF CJK, INC., HAVE SURVEYED, DIVIDED, AND MAPPED THE LANDS DESCRIBED HEREON AND THAT THE MAP IS A CORRECT REPRESENTATION IN ACCORDANCE WITH THE INFORMATION PROVIDED. I FURTHER CERTIFY THAT THIS CERTIFIED SURVEY MAP IS IN FULL COMPLIANCE WITH CHAPTER 236.34 OF THE WISCONSIN STATUTES AND THE SUBDIVISION REGULATIONS OF THE CITY OF MADISON AND DANE COUNTY, WISCONSIN.

S ,,,,,,,	SCONS	1////
ングラ	JULIUS W. SMITH S-3091 CROSS PLAINS WISCONSIN	VEYOR
	NAL LAND	

JULIUS W. SMITH, S-3091 WISCONSIN PROFESSIONAL LAND SURVEYOR DATE



PREPARED BY:

312 EAST MAIN STREET MOUNT HOREB, WI 53572 www.wyserengineering.com PREPARED FOR:
KELLER REAL ESTATE GROUP

KELLER REAL ESTATE GROUP 448 WEST WASHINGTON AVENUE MADISON, WI 53703 DRAWN BY: ZMR/JWS
APPROVED BY: JWS

PROJECT NO: 200688
SHEET NO: 4 of 6

VOL. ______PAGE _____ DOC. NO. _____ C.S.M. NO. ____

SURVEYED BY: ZMR/MAL

APPROVED BY: JWS

DRAWN BY:

ZMR/JWS

PROJECT NO:

SHEET NO:

200688

5 of 6

VOL. _

DOC. NO.

C.S.M. NO.

_PAGE _

CERTIFIED SURVEY MAP NO.

ALL OF LOTS 10-12, AND PART OF LOT 13, OF BLOCK 33, PRICHETTE PLAT OF MADISON - ALSO KNOWN AS - PLAT OF MADISON THE CAPITOL OF WISCONSIN, BEING A PART OF THE SOUTHWEST QUARTER OF THE NORTHEAST QUARTER OF SECTION 23, TOWNSHIP 7 NORTH, RANGE 9 EAST, CITY OF MADISON, DANE COUNTY, WISCONSIN.

PREPARED BY:

WYSER

312 EAST MAIN STREET MOUNT HOREB, WI 53572

www.wyserengineering.com

PREPARED FOR:


KELLER REAL ESTATE GROUP

448 WEST WASHINGTON AVENUE MADISON, WI 53703

12:1

2020 -

5



___, 2020.

)) () (CEB	
WYSER ENGINEERING	

PREPARED BY: 312 EAST MAIN STREET MOUNT HOREB, WI 53572 www.wyserengineering.com

MATTHEW WACHTER,

SECRETARY OF THE PLAN COMMISSION

PREPARED FOR:

KELLER REAL ESTATE GROUP 448 WEST WASHINGTON AVENUE MADISON, WI 53703 SURVEYED BY: ZMR/MAL DRAWN BY:

APPROVED BY:

DATE:

PROJECT NO: 200688 ZMR/JWS SHEET NO: 6 of 6 IWS

COUNTY, WISCONSIN RECEIVED FOR RECORD 20____ AT_____O'CLOCK____ M AS DOCUMENT# OF CERTIFIED SURVEY IN VOL. ___ MAPS ON PAGE(S) KRISTI CHLEBOWSKI, REGISTER OF DEEDS

2020