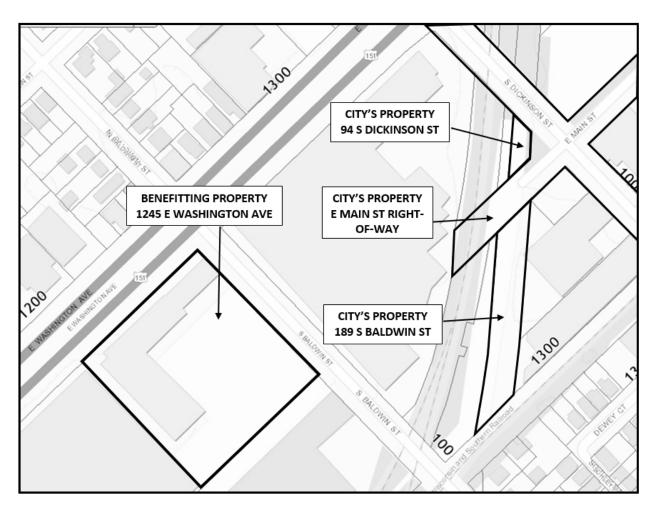
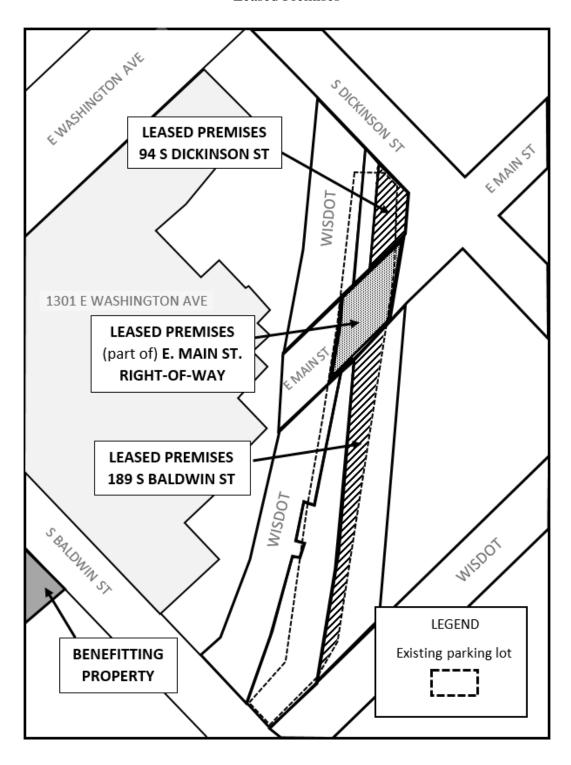
Exhibit ABenefitting Property and City's Property



(Exhibit A - page 1 of 2)

Exhibit ALeased Premises



(Exhibit A - page 2 of 2)

Exhibit B

Legal Description of Benefitting Property

Lots 6, 7, 8, 9, 10, 11, 12, 13 and parts of Lots 5 and 14, Block 197 of the Original Plat of Madison and part of vacated Main Street all located in the NE 1/4 of the NE 1/4 of Section 13, T7N, R9E, City of Madison, Dane County, Wisconsin, to-wit:

Beginning at a found spike at the most northerly corner of said Block 197; thence S45°02'10"E, along the southwesterly edge of South Baldwin Street, 351.04 feet; thence S45°20'54"W, 330.16 feet; thence N45°01'50"W, 348.26 feet to a found iron stake; thence N44°51'57"E, along the southeasterly edge of East Washington Avenue, 330.12 feet to the point of beginning. Containing 115,432 square feet (2.650 acres).

Exhibit C - Depiction of Leased Premises

PLAT OF SURVEY

PART OF EAST MAIN STREET AND LOTS 10 & 11 OF BLOCK 215 AND LOTS 4, 5, 6, 7, 14, 15, 16 & 17 OF BLOCK 214 OF FARWELL'S REPLAT CITY OF MADISON, DANE COUNTY, WISCONSIN

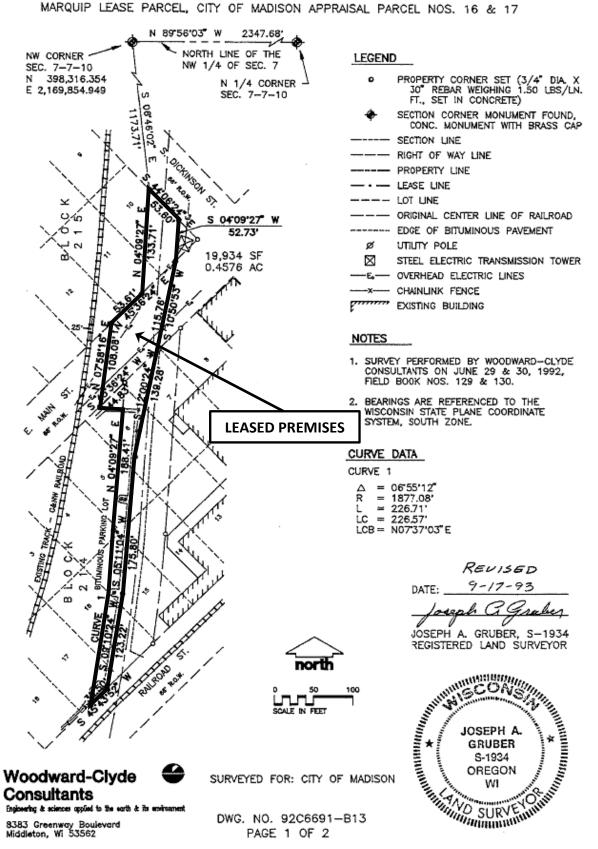


Exhibit C - Legal Description of Leased Premises

LEGAL DESCRIPTION MARQUIP LEASE PARCEL CITY OF MADISON APPRAISAL PARCEL NO. 16 & 17 92C6691 AUGUST 24, 1993

A parcel of land described as a part of East Main Street and Lots 10 and 11 of Block 215 and Lots 4, 5, 6, 7, 14, 15, 16 & 17 of Block 214 of Farwell's Replat, City of Madison, Dane County, Wisconsin, more particularly described as follows:

Commencing at a concrete monument with a brass cap at the north 1/4 corner of Section 7, Town 7 North, Range 10 East, Dane County, Wisconsin;

Thence along the north line of the northwest 1/4 of said Section 7, N 89'56'03" W, 2,347.68 feet to a concrete monument with a brass cap at the northwest corner of said Section 7:

Thence S 06'46'02" E, 1,173.71 feet to a 3/4 inch diameter iron rebar in the southwesterly right-of-way line of South Dickinson Street, the point of beginning;

Thence along said southwesterly right-of-way line, S 44"06"24" E, 53.60 feet to a 3/4 inch diameter iron rebar;

Thence S 04°09'27" W, 52.73 feet to a 3/4 inch diameter iron rebar in the northwesterly right-of-way line of East Main Street;

Thence S 10.50.53" W, 115.76 feet to a 3/4 inch diameter from rebar in the northwesterly right-of-way line of East Main Street;

Thence S 12'00'24" W, 139.28 feet to a 3/4 inch diameter iron rebar;

Thence S 05'11'04" W, 175.80 feet to a 3/4 inch diameter iron rebar;

Thence S 09°10'24" W, 123.22 feet to a 3/4 inch diameter iron rebar in the northwesterly right-of-way line of Railroad Street;

Thence along said northwesterly right-of-way line S 45'43'52" W, 30.50 feet to a 3/4 inch diameter iron rebar;

Thence 226.71 feet along the arc of a 1,877.08—foot radius curve to the left, with a central angle of 06.55.12", the long chord which bears N 07.37.03" E and is 226.57 feet in length to a 3/4 inch diameter iron rebar;

Thence N 04°09°27" E, 188.41 feet to a 3/4 inch diameter iron rebar in the southeasterly right-of-way line of East Main Street;

Thence along said southeasterly right-of-way line S 45'36'24" W, 44.83 feet to a 3/4 inch diameter iron rebar;

Thence N 07'58'16" E, 108.08 feet to a 3/4 inch diameter iron rebar in the northwesterly right-of-way line of East Main Street;

Thence along said northwesterly right-of way line N 45"36"24" E, 53.61 feet to a 3/4 inch diameter iron rebar;

Thence N 04'09'27" E, 133.71 feet to the point of beginning.

DATE:

Said parcel containing 19,934 square feet or 0.4576 acres.

SURVEYED FOR: CITY OF MADISON

Woodward-Clyde Consultants

JOSEPH A. GRUBER, S-1934

REVISED 9-17-93

REGISTERED LAND SURVEYOR

NO. 9:2C5691

JOSEPH A. * GRUBER S-1934 OREGON WI SURVE INTERNAL SURVE INTERNAL

Engineering & aciences confied to the 8383 Greenway Boulevard Middleton, Wi 53562