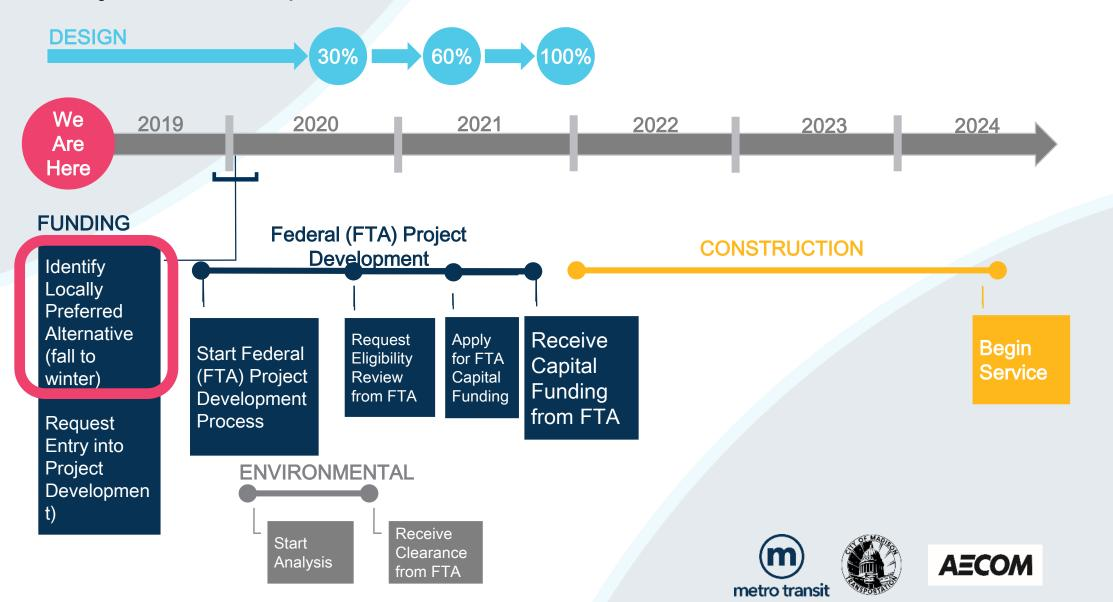
Madison East-West Bus Rapid Transit (BRT) Planning Study

Downtown Route Options | TPPB, September 20, 2019

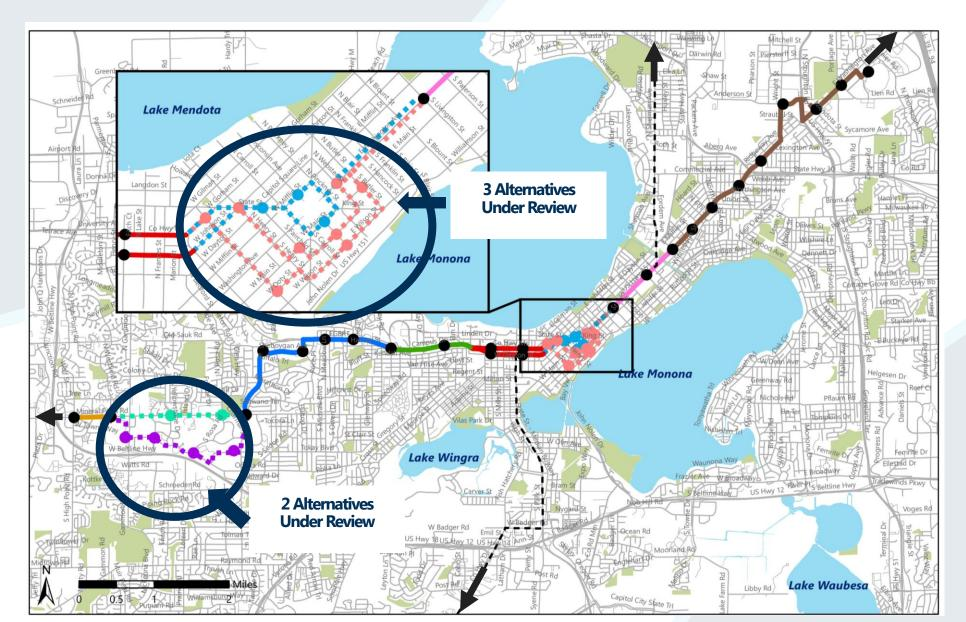


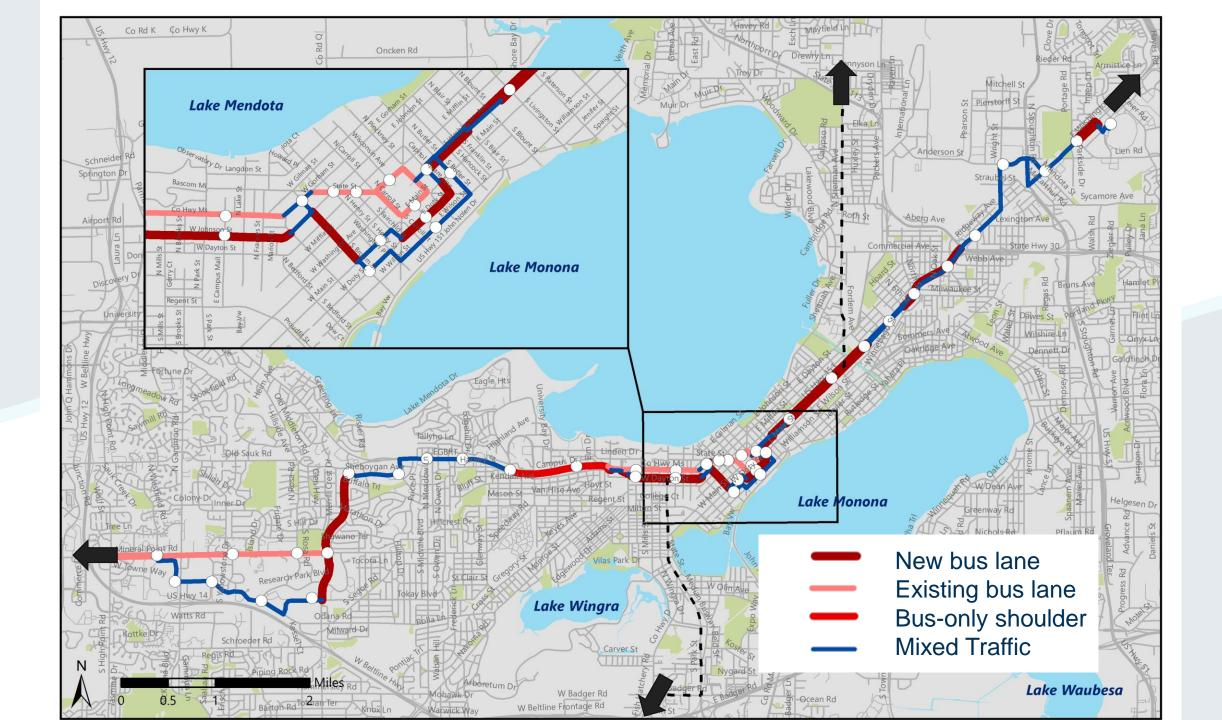
MADISON EAST-WEST BRT PLANNING STUDY

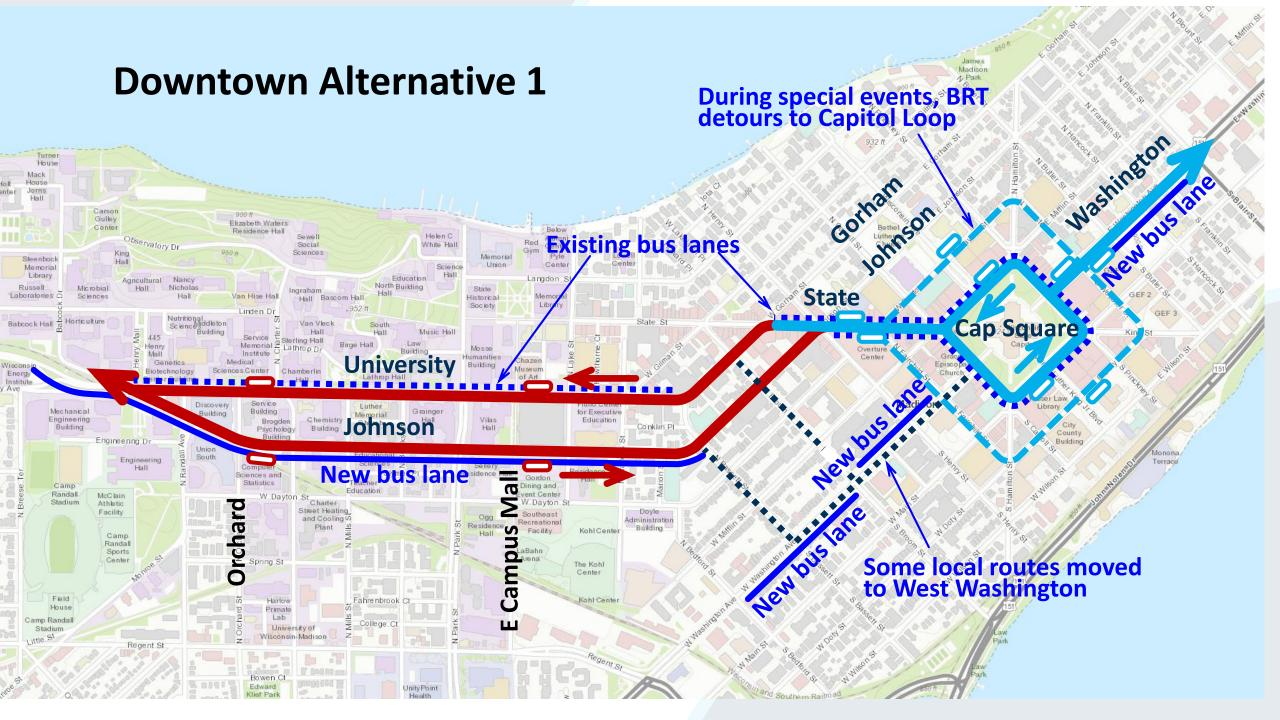
Project Development Process



MADISON EAST-WEST BRT PLANNING STUDY Working Locally Preferred Alternative Route







Westbound Capitol Square (Mifflin Street)

- as Metro metricita and

in the second

Dane County Farmer's Market

STATISTICS.

FRESH CHEESE CURDS

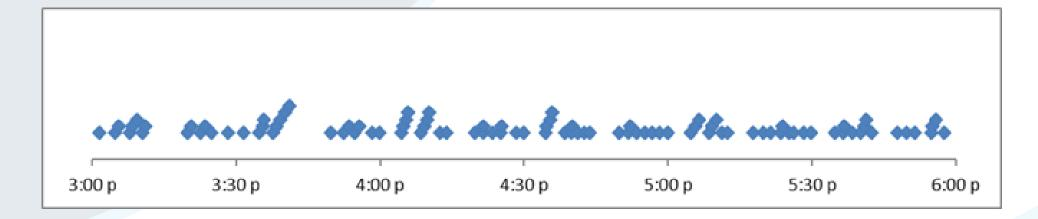
E

FRESH CHEESE CUROS

Longa

(Change)

State Street



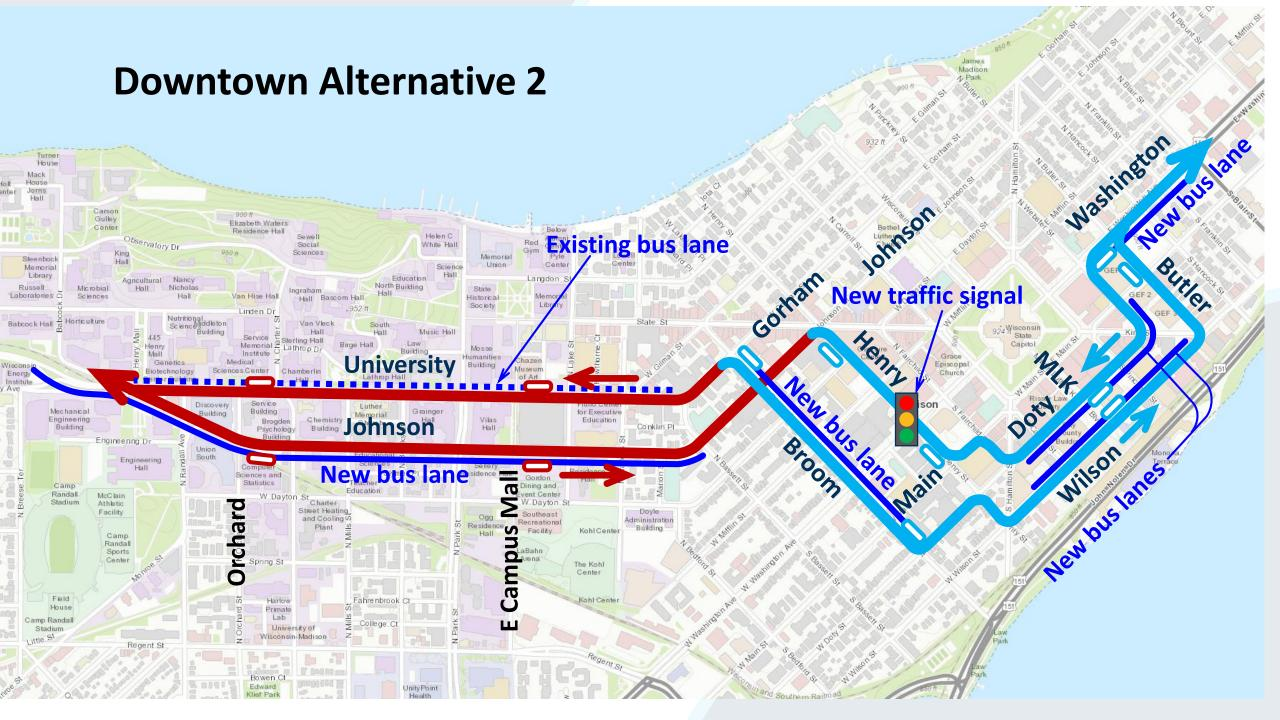
- + Current bus service **westbound PM peak**
- + 98 buses in a 3-hour period
- + Significant bunching and idling at Johnson and Gorham traffic signals

State Street



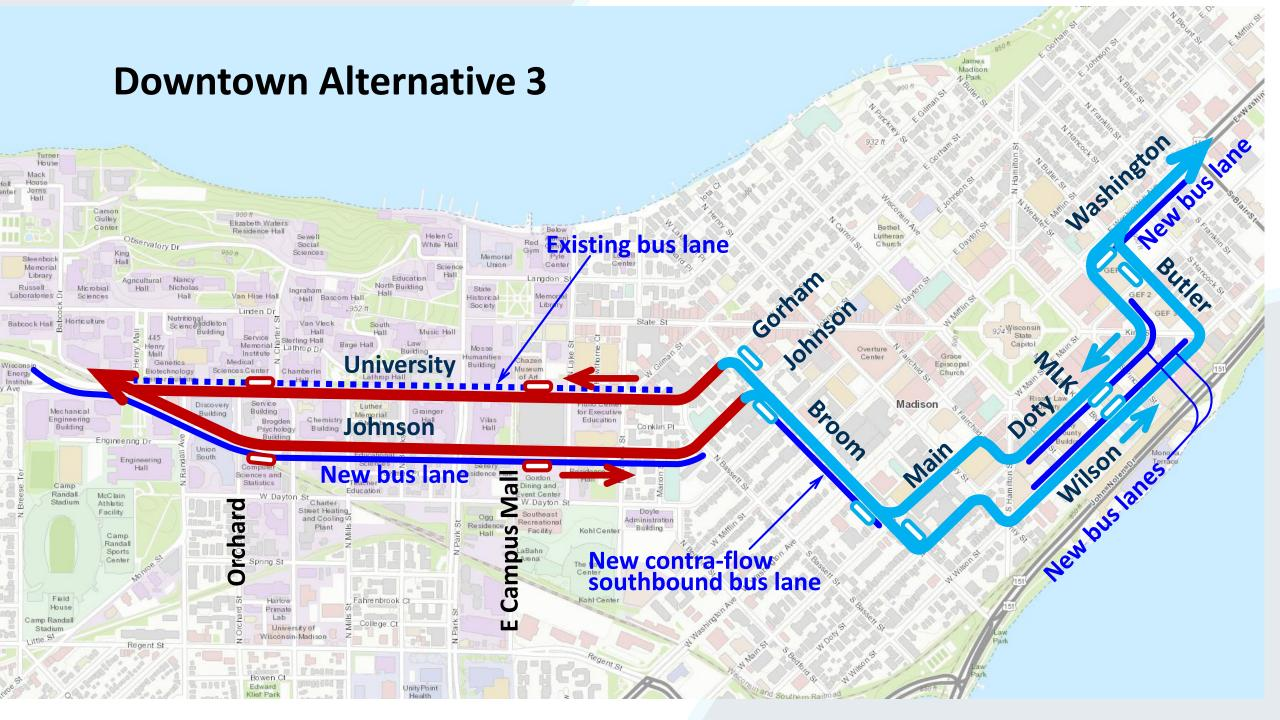
- + Local routes remain
- + Regional/commuter routes moved to State Street
- + BRT service added

+ 50-60 buses in same 3-hour period, some are electric

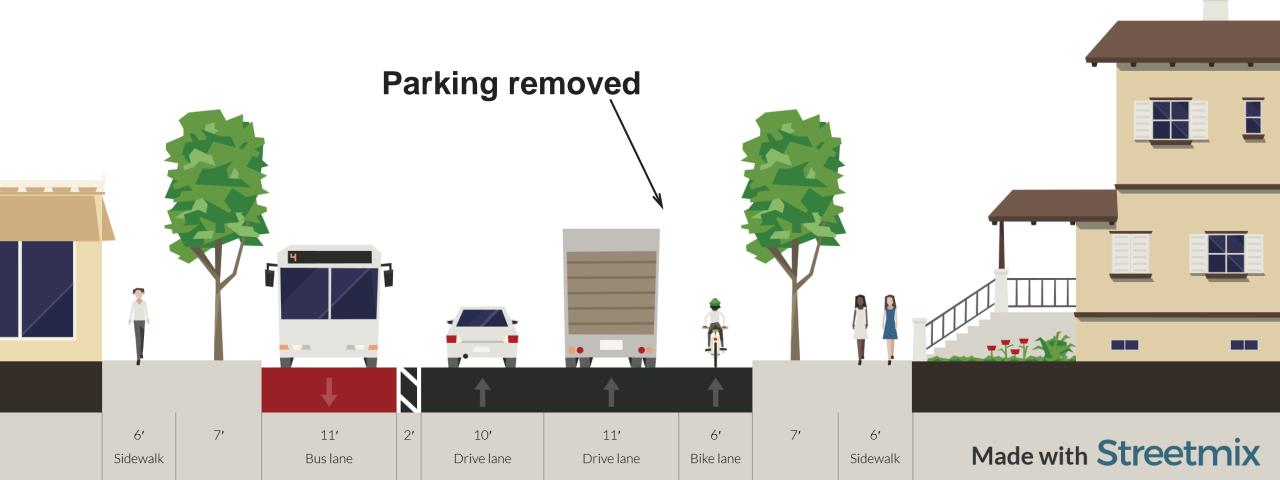


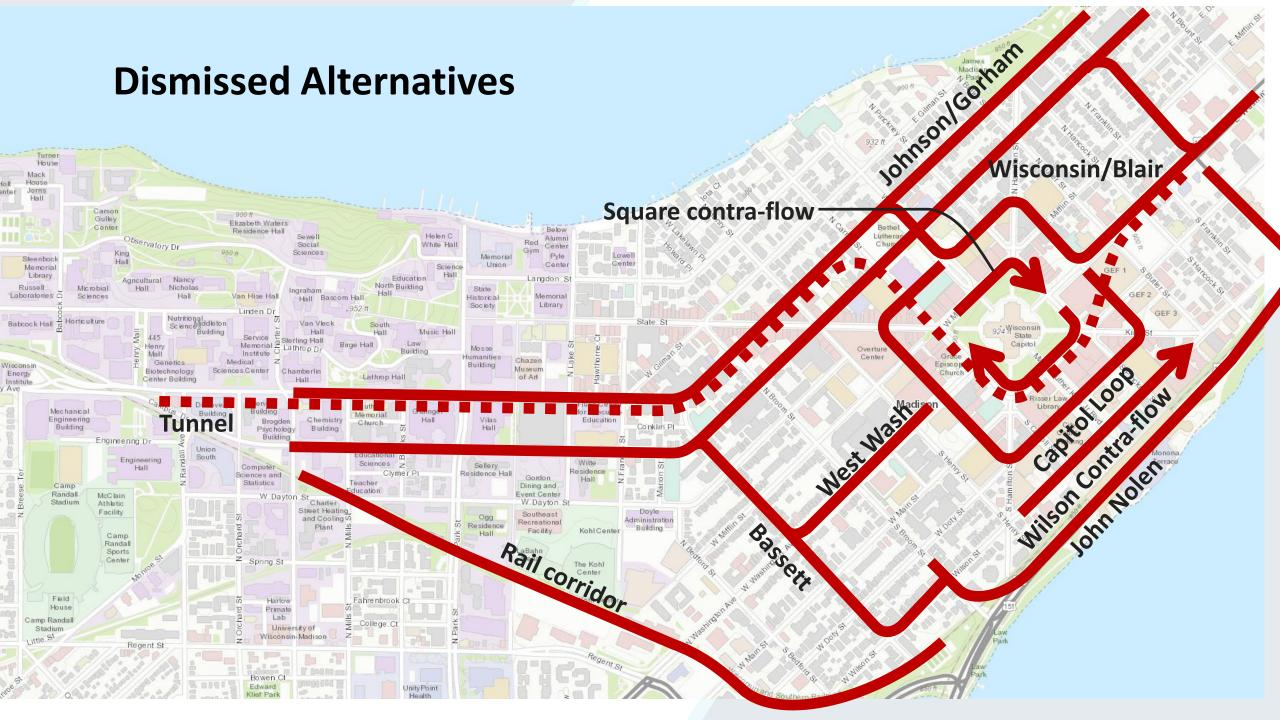
Broom Street





Broom Street





Alternative 1 – State Street, Capitol Square

- + 1-2 minutes faster
- + Stations are more central and visible
- + 70 detours per year

Eastbound State Street

"19 Metro

-

Metro

জান

Southbound Henry Street

SHINE UNIT

Dayton =

STOP

SHINE

10

Par

Alternative 2 – Broom/Henry, Wilson/Doty

- + Detours are very rare (a few per year)
- + Stations 1-2 blocks from State Street, Capitol Square
- + One additional station in Bassett Neighborhood

Alternative 3 – Broom, Wilson/Doty

- + Detours are very rare (a few per year)
- + Stations 1-2 blocks from State Street, Capitol Square
- + Faster, more reliable service on Broom Street Contra-flow lane compared to Henry Street
- + Eastbound and westbound stations closer together and easier to find

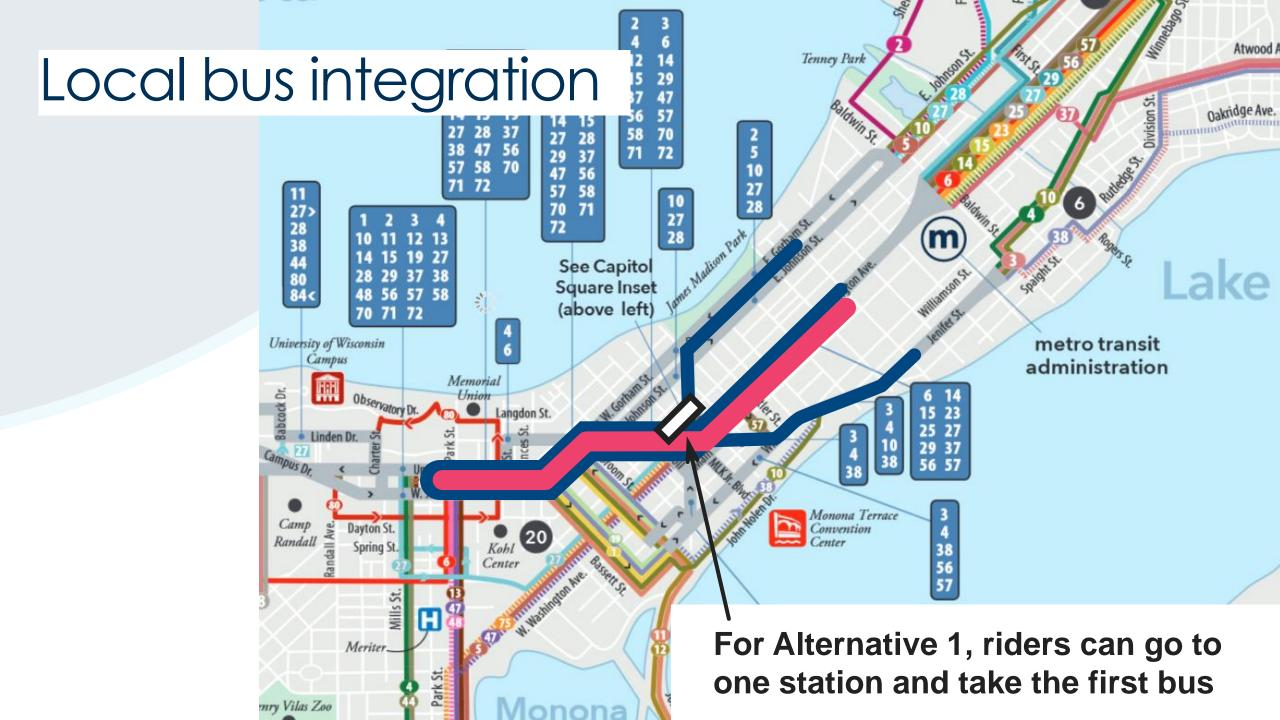
Bike Impacts Downtown

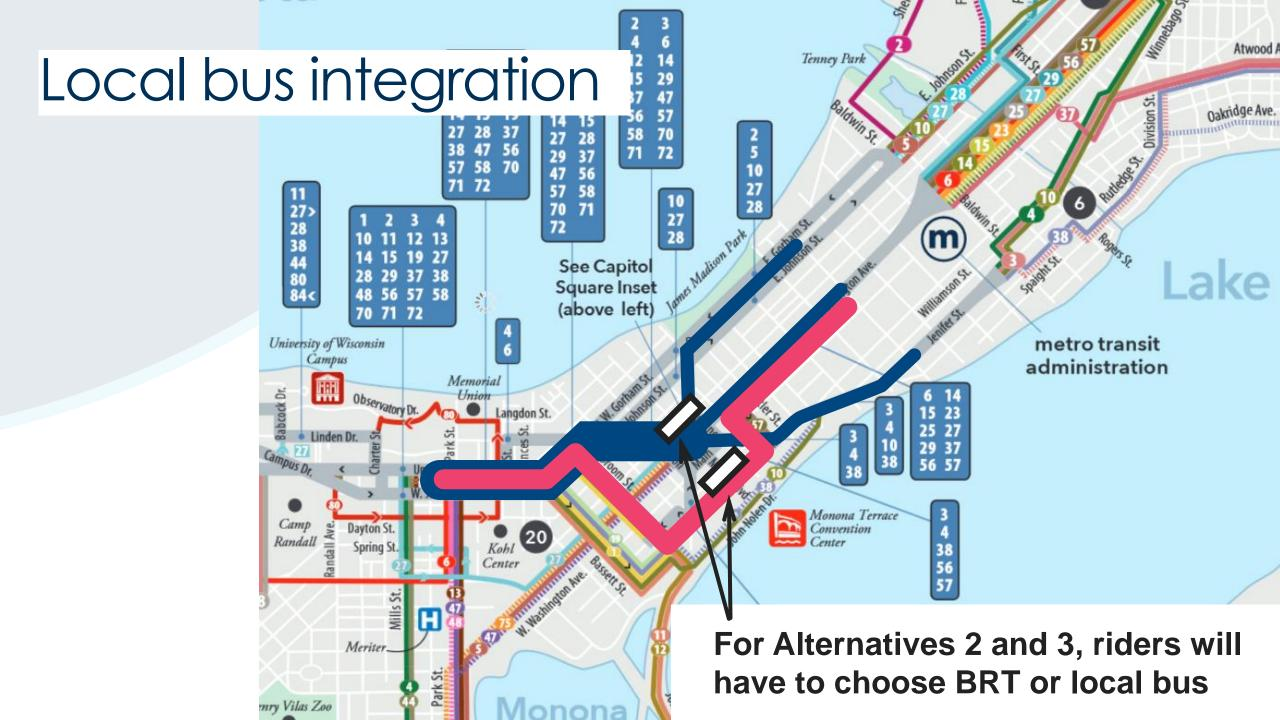
- + Alternative 1 State Street / Capitol Square
 - Little to no changes
 - May affect future West Washington Cross Section
- + Alternative 2 Broom/Henry, Wilson/Doty
 Shared bus/bike/right turn lane on Broom
- + Alternative 3 Broom, Wilson/Doty
 - Little to no changes
- + All alternatives East Washington Avenue
 - New bus, bike, and right turn lane eastbound Square to Blair
 - Parking and bike lane converted to bus, bike right turn Blount to First



Parking Impacts

- + Alternative 1 State Street / Capitol Square (4)
 - Little to no changes
 - 4 parking spots removed on 100 East Washington
- + Alternative 2 Broom/Henry, Wilson/Doty (110)
 - 32 lost spaces on Broom and 3 on South Henry Street
 - 39 lost spaces on Doty Street
 - 36 lost spaces on Wilson Street
- + Alternative 3 Broom, Wilson/Doty (107)
 - 32 lost spaces on Broom
 - 39 lost spaces on Doty Street
 - 36 lost spaces on Wilson Street





MADISON EAST-WEST BRT PLANNING STUDY

Project Development Process

