

What is the Crossing Guard program?

Adult School Crossing Guards have been used for several decades at crosswalks where large number of *elementary* students cross.

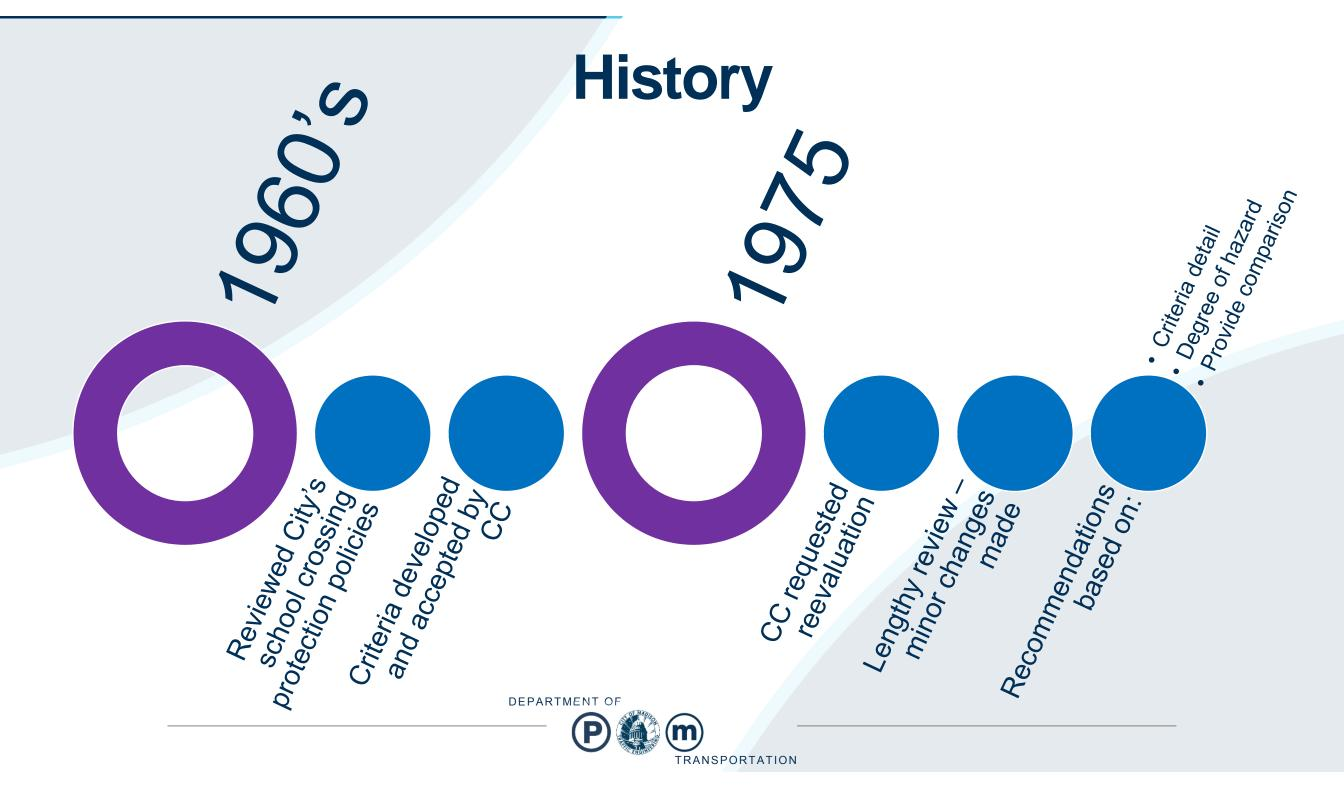
Police Department

- ✓ Hire
- ✓ Train
- ✓ Schedule
- ✓ Evaluate CGs
- ✓ Provide counts (fall/spring)

Traffic Engineering

- ✓ Collect data
- ✓ RESJI Fast Track Tool
- Communicate with School and Community
- ✓ Provide recommendations





History





Study – New Locations

Request for new assignment

- By: Elementary School Principal
- To: School Traffic Safety Committee (STSC)

TE Study – Collect data

- Elementary school students
- Available gaps
- Vehicle speed
- Crash history
- Physical conditions of location







Study – Existing Locations

Revise semi-annual counts

 By: Crossing Guard Supervisors and Traffic Engineering

TE Study – Collect data

- Elementary school students
- Available gaps
- Vehicle speed
- Crash history
- Physical conditions of location



Study Date:

April 24, 2018 AM

April 26, 2018 PM

SCHOOL CROSSING ANALYSIS City of Madison Department of Transportation Traffic Engineering Division

School Lapham Elementary						
Crossing Location Ingersoll & Dayton						NTO.
Elementary School Children Crossing Ingersoll, S Leg						NTS
1) Number of elementary students crossing	number	points	number	points	a.m. 10	p.m. 15
a.m. peak hour (7:00 to 8:00) <u>32</u>	1 - 5 6 - 9	1 2	25 - 29 30 - 34	6 10		
p.m. peak hour (2:30 to 3:30) <u>36</u>	10 - 14 15 - 19	3 4	35 - 39 40 - 49	15 20		
School Schedule 7:45am-2:42pm	20 - 24	5	50 - 74 75 – 99	30 35		
2) Gap Availability	% safe		% safe		28	28
crossing distance = <u>34</u> feet	gap time 80 +	<u>points</u> 0	<u>gap time</u> 45 - 49	<u>points</u> 20		
minimum safe crossing time = 12 seconds	70 - 79 60 - 69 55 - 59	4 8 12	40 - 44 30 - 39 20 - 29	24 28 32		
% safe crossing time = <u>33</u> % a.m.	50 - 54	16	0 - 20	36		
<u>32</u> % p.m.						



SCHOOL CROSSING ANALYSIS City of Madison Department of Transportation Traffic Engineering Division

		11 011110	Linginiceting E	<u> </u>				
3)	Motor Vehicle Speed		<u>mph</u>	points	<u>mph</u>	<u>points</u>	2	2
			< = 20	0	36 - 40	7		
	85th percentile speed = _	30 mph a.m.	21 - 25	1	41 - 45	11		
	· · · -	<u> </u>	26 - 30		46 +	15		
		30 mph p.m.	31 - 35	4				
4)	Sight Distance			desig	ın stopping (distance	0	0
′	J			_	%ile speed	<u>feet</u>		
	available sight distance:	feet	bound		= 25 mph	155		
	_			20	6 - 30 mph	200		
		feet	bound	3′	1 - 35 mph	250		
				30	6 - 40 mph	305		
				4	1 - 45 mph	360		
				40	6+ mph	425		
	ratio: available sight dist	ance / design stopping d	listance					
					<u>ratio</u> 2.1 +	<u>points</u>		
		feet	bound			0		
					1.5 - 2.0	1		
		feet	bound		1.0 - 1.5	5		
\perp					< 1.0	15		
5)	Safety History - Previous I	Five Years					0	0
1	a) Number of reported cra	shes at study location in	nvolving		<u>crashes</u>	<u>points</u>		
		dren going to or coming			0	0		
	•	2 3			1	8		
1		0 reported c	rashes		each add'l	20		



SCHOOL CROSSING ANALYSIS City of Madison Department of Transportation Traffic Engineering Division

b) Reported crashed not involving children going to or coming from school, but of types and/or at times that could conflict with school crossing at this location. reported crashes. Type: reported crashes. Type: reported crashes. Type:	<u>points</u> 0 - 5 0 - 5	0	0
Foreign traffic route. For each approach in excess of four. For complex signal or crossing design. For simple signal or crossing design. Safer crossing one block out of the way. Large percentage of grades K and 1 students (over 40%). An intersection of two arterial streets where total weekday traffic approach volume exceeds 25,000 vehicles. Children crossing multiple crosswalks at an intersection. Stopped buses and/or other obstructions. Volume of turning traffic not reflected in gap availability.	_ <u>points</u> 0 to +5 +5 +5 to +10 -5 to -10 -10 0 to +5 +4 0 to +10 0 to +5 0 to +5	1	1
Observations of the percent and types of trucks during the times when students are using t		42	46





>20 points ≥25 elementary students

Mark as School Crossing

>30 points ≥25 elementary students







Assign Adult Crossing Guard

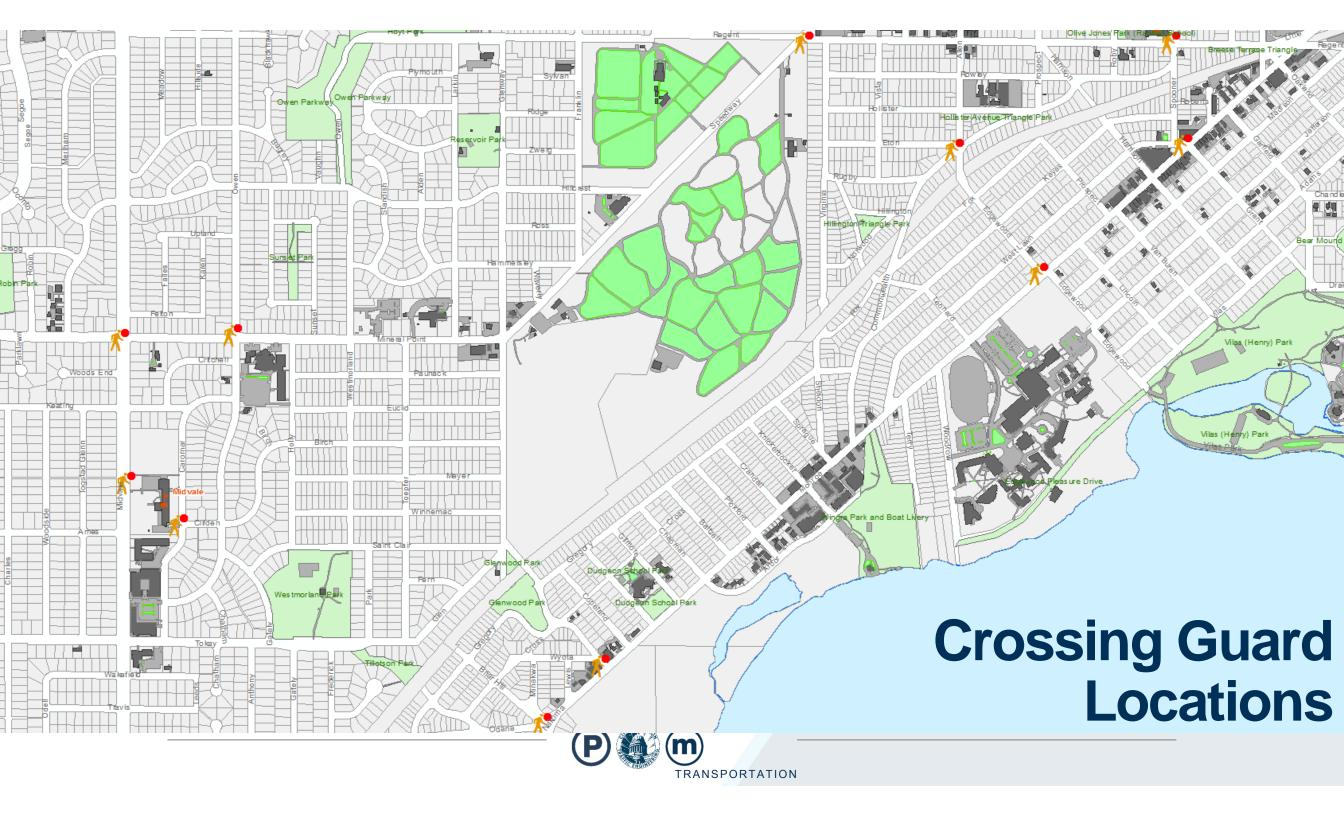
<30 points <15 elementary students

Discontinue existing Crossing Guard location









MADISON PUBLIC SCHOOLS 2018-19 School Year STUDENT COUNT BY SCHOOL CROSSING

SCHOOL CROSSING

ALLIS 4201 BUCKEYE ROAD CHAVEZ MAPLE GROVE/KESWICK

5900 OLD SAUK CRESTWOOD

CRESTWOOD ROSA / OLD MIDDLETON BUCKEYE/DROSTER **ELVEHJEM EMERSON** SEVENTH / E. JOHNSON **EMERSON** NORTH / E. JOHNSON FALK HAMMERSLEY/THERESA FALK 6300 BLK WOODINGTON WAY

LAKESIDE / ROWELL FRANKLIN GLENDALE PFLAUM / MAHER GOMPERS/BLACKHAWK WYOMING / ESCH GOMPERS/BLACKHAWK DELAWARE/ ESCH GOMPERS/ COMANCHE / WHEELER N. FAIR OAKS / LEXINGTON **HAWTHORNE**

HUEGEL 2600 PRAIRIE

KENNEDY MEADOWLARK / AGATE KENNEDY MILWAUKEE / MEADOWLARK LAKEVIEW N. SHERMAN / TENNYSON INGERSOLL / DAYTON LAPHAM 2600 POST ROAD LEOPOLD LINCOLN BADGER ROAD/CYPRESS LINDBERG KENNEDY/CLAREMONT ATWOOD/FAIR OAKS LOWELL

MARQUETTE/OKEEFE JENIFER / THORNTON (Jenifer) MARQUETTE/OKEEFE JENIFER / THORNTON (Thornton)

MARQUETTE/OKEEFE ATWOOD / DIVISION MARQUETTE/OKEEFE WILLIAMSON / THORNTON MENDOTA 4000 SCHOOL ROAD CAROMAR / CLIFDEN MIDVALE MIDVALE 400 SO. MIDVALE MIDVALE/QUEEN OF PEACE MINERAL PT / OWEN MIDVALE/VHE/HAMILTON MINERAL PT / MIDVALE MUIR/JEFFERSON GAMMON ROAD/TREE LANE

ORCHARD RIDGE/TOKI GILBERT / RAYMOND ORCHARD RIDGE/TOKI/SMG GILBERT / FLAD ORCHARD RIDGE/TOKI RUSSETT / WHITNEY RANDALL/B.S./EDGE COMMONWEALTH / ALLEN RANDALL/B.S./EDGE EDGEWOOD / MONROE RANDALL/B S GRANT/MONROF

HIGHLAND/REGENT ST. RANDALL/B.S. SPOONER/REGENT RANDALL/B.S. SANDBURG PORTAGE / DONALD SCHENK/WHITEHORSE DENNETT / HARGROVE SCHENK/WHITEHORSE SCHENK/PAUS


STEPHENS ROSA ROAD/STADIUM THOREAU 3800 NAKOMA ROAD

THOREAU/WINGRA SEMINOLE / NAKOMA THOREAU/WINGRA MONROE / GLENWAY

THOREAU/WINGRA NAKOMA / MONROE / ODANA

Current Locations

crossings



DEPARTMENT OF







Study Locations 2019-2020

New - Orchard Ridge Elementary at Raymond Rd & Leland Dr

Additional - Randall Elementary at Regent/Speedway

Low numbers:

- Buckeye & Droster
- Atwood & Division

Will begin collecting data in October









School Traffic Safety Committee

Representatives

- MMSD Principal
- MMSD Staff Safety/Facilities
- Madison Police Dept TEST Team
- Madison Parking Enforcement
- Madison Crossing Guard Supervisors
- Traffic Engineering Staff

Leopold Elementary Traffic Safety Plan

We have created a safety plan so all students arrive at school and are picked up from school in a SAFE way.

The plan will reduce congestion in front of the school on Post Road. at both arrival and dismissal times and will keep our crosswalks and sidewalks visible for the safety of our children.

If you drive, walk or bike your child to or from school, please read the guide and determine a plan for getting your child to school safely and ensuring the safety of all Leopold students on their way to and from school.

If You Bike To School . . .

Helmets are strongly encouraged when riding a bicycle to school. MMSD requires bicyclists to have a helmet on school grounds.

Board of Education Policy states that a student age 10 or older may ride a bicycle to school. (The principal may make exceptions upon written request by a parent.) The school guidelines ask that an adult accompany young bicyclists (under age 10) to school.

It is important that you walk your bike when you get to the front of the school. Please remain on the sidewalk. Riding bicycles on the playground is not permitted.



It is important to lock your bike in the bike rack during the school day.

If You Walk To School . . .

Always use the crosswalks and crossing guards to cross streets — don't cross mid-block. An adult crossing guard is located on Post Road in front of the central school entrance. Student safety patrols are located at the school driveways to help students walking along the sidewalks.

If You Drive To School . . .

We recommend that you park and/or drop off your children in the following areas (also see map on other side):

Post Road: Drop your child off in the No Parking areas, which allows for stopping, but you cannot leave your car unattended. If you choose to drop off across street (heading east towards Fish Hatchery) please have your child cross with the crossing guard in front of the school.

Leopold Way or Traceway: Park and walk with your child to school, except in designated No Parking areas.

The teacher's parking lot (west side of school) is for staff only. This is not a drop off, pick up or turn around area unless you have requested and received special permission from the office.

Bus loop (at east end of school) is for buses and staff only unless you have a state issued hang tag for people with disabilities.

U-turns are illegal anywhere on Post Rd.

Observe All Street Signs and Traffic, Parking and Pedestrian Laws

The Madison Police Dept. will ticket any parent/caregiver who breaks these laws while dropping off/picking up their child.

- "No Parking" areas do allow for drop off or pick up, BUT you cannot leave your car unattended!
- "No Stopping, Standing or Parking" means just that – student drop off/pick up is NOT allowed.
- It is illegal to park within
- 4 feet of a driveway
- 20 feet of a crosswalk30 feet of a stop sign
- Motorists must yield the right of way to pedestrians crossing a street at any marked or unmarked crosswalk where there is no traffic signal.
- Pedestrians do not have the right of way when crossing mid-block. Please use designated crosswalks.
- It is illegal to double park to drop off/pick up your child, even if you remain in the car.
 This disrupts traffic and is not safe.
- U-turns are illegal anywhere on Post Rd.
- It is illegal to stop in an intersection.
 Do not block Leopold Way or Traceway if traffic backs up. Allow drivers on the side streets to get out.

DEPARTMENT OF



Safe Routes to School

- Walking School Buses
- Bike Trains
- Parent Education
- Walk and Bike Audits









Engineering – Infrastructure Improvements

Safe Routes – Ped Bike Improvements Budget

2019 Projects

- RRFB at Old Sauk & Crestwood Elementary
- Auto detection for RRFB at W Washington & Brittingham Park (Triangle Neighborhood)
- Continental Crosswalk at Crystal & Diamond (McGinnis Park)
- Bike box at Olin & Gilson (Off Set Intersection near Franklin Elementary; Goodman Pool)

2018 Projects

RRFB Additions

- Midvale Blvd at Midvale Elementary
- Post Rd at Leopold Elementary
- Regent St at Vista Rd/West High
- Old Middleton Rd at Rosa Rd at Crossing Guard location



Pedestrian Safety

- **Pedestrian Flag Program in** collaboration with Safe **Communities**
- **Collaboration on Pedestrian Safety Campaign**
- **Madison Police Department TEST Team**









DEPARTMENT OF





TRANSPORTATION

Questions?