

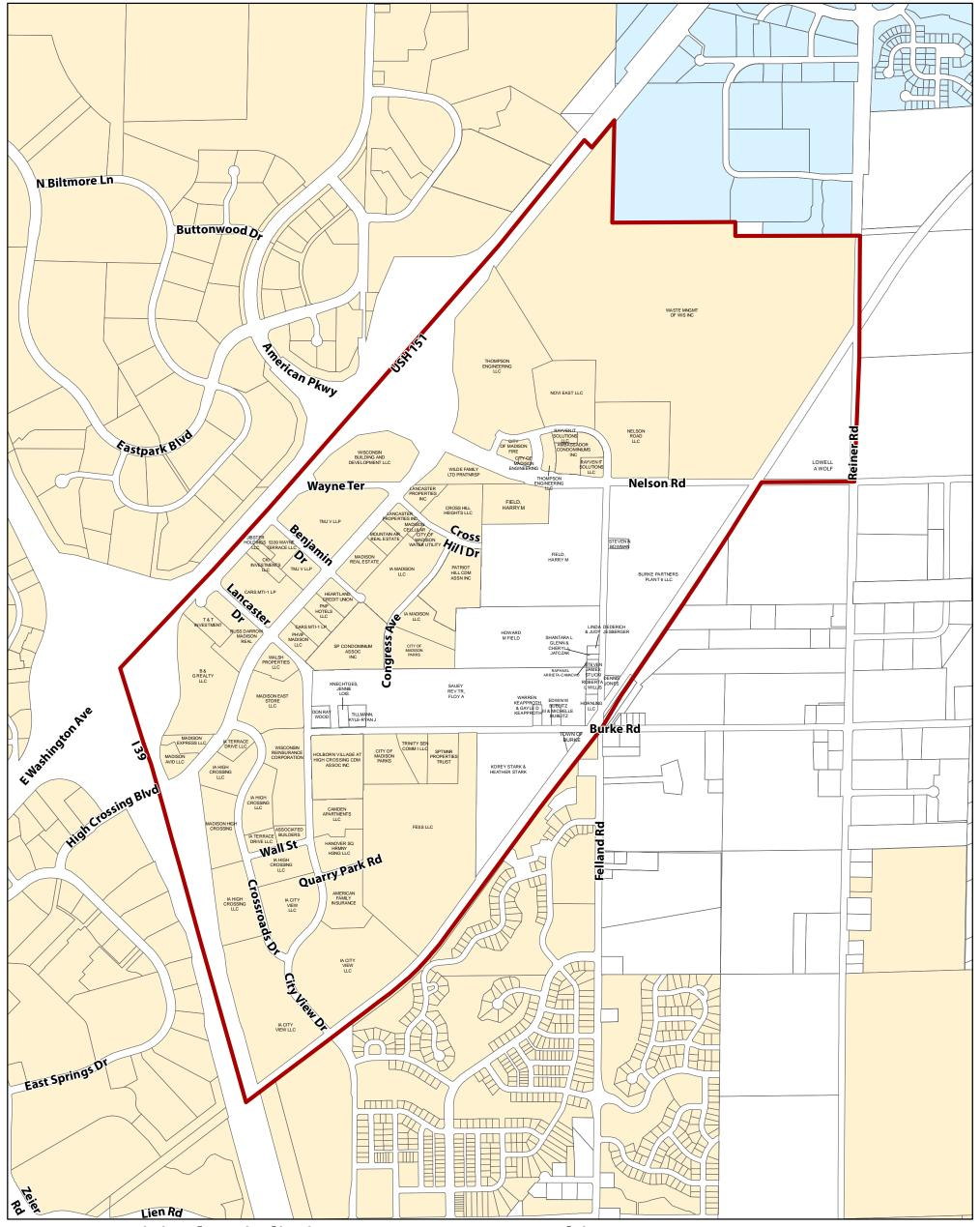
**Map 1: Planning Area** 

**Nelson Neighborhood Development Plan** 

Nelso

Nelson NDP Boundary

City of Madison



Map 2: Municipal Jurisdiction & Property Ownership
Nelson Neighborhood Development Plan

Nelson NDP Boundary

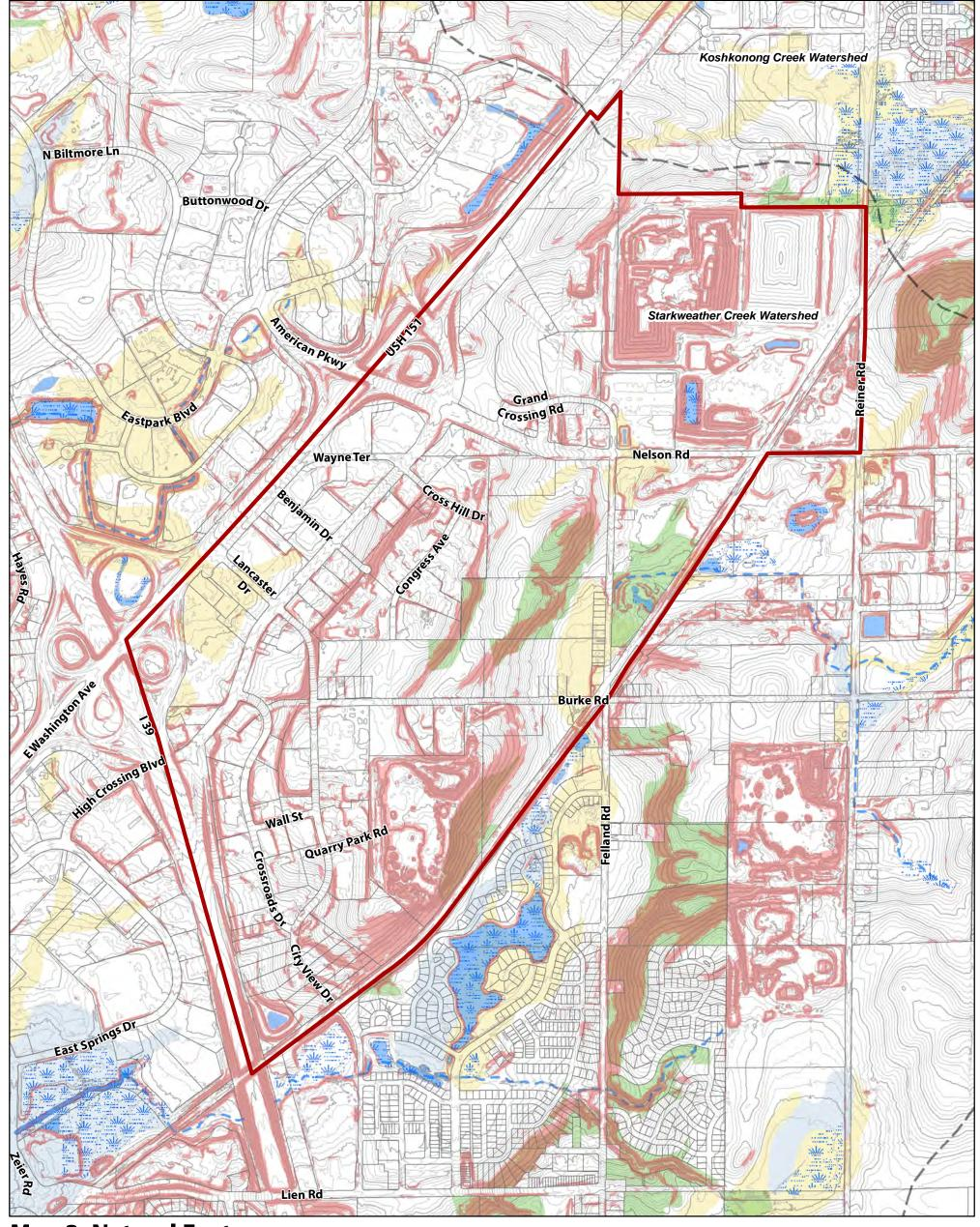
City of Madison

City of Sun Prairie

Town of Burke



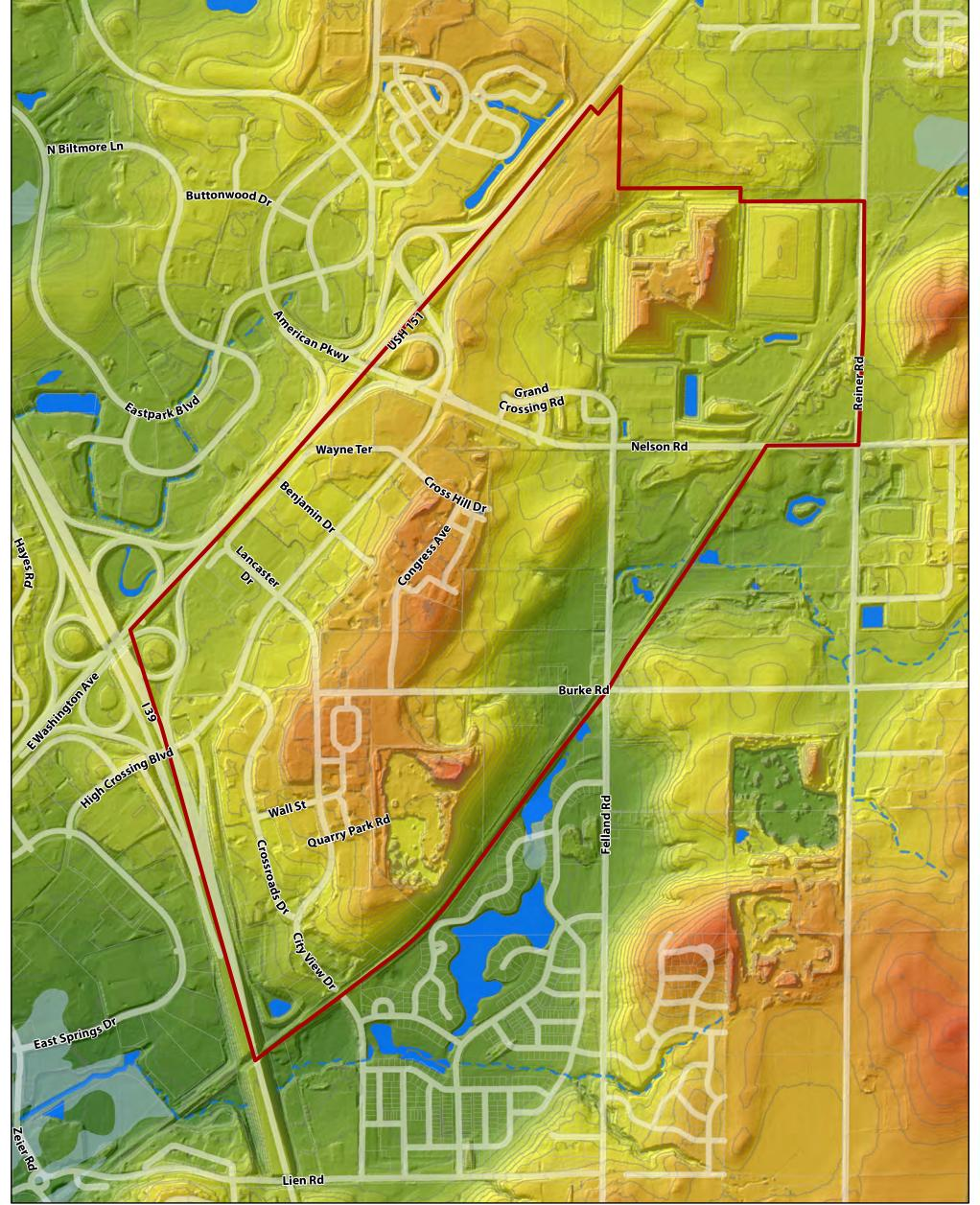




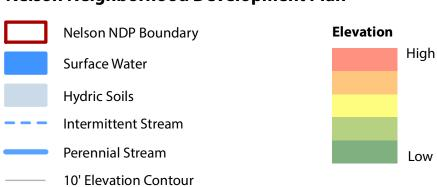
**Map 3: Natural Features** 

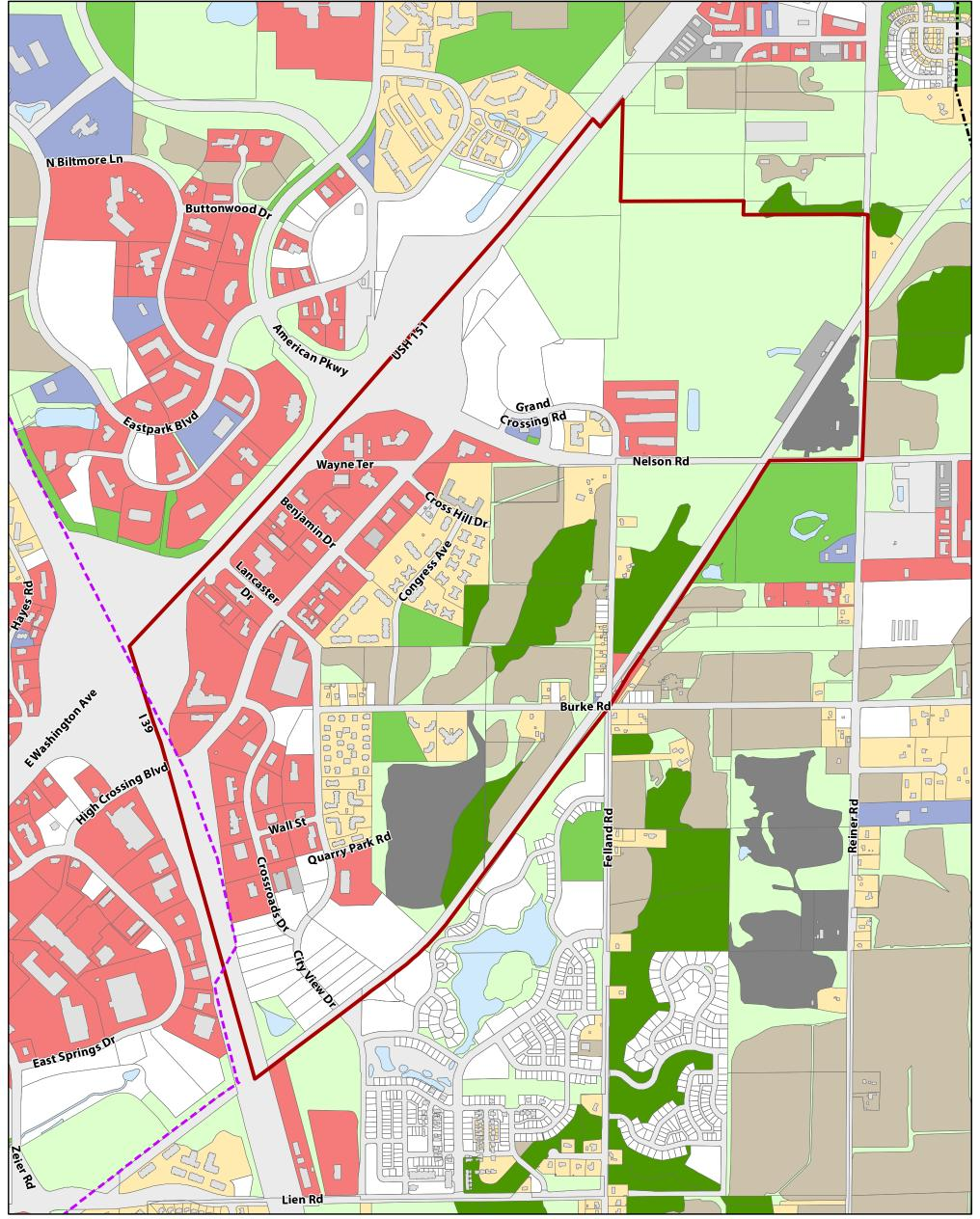







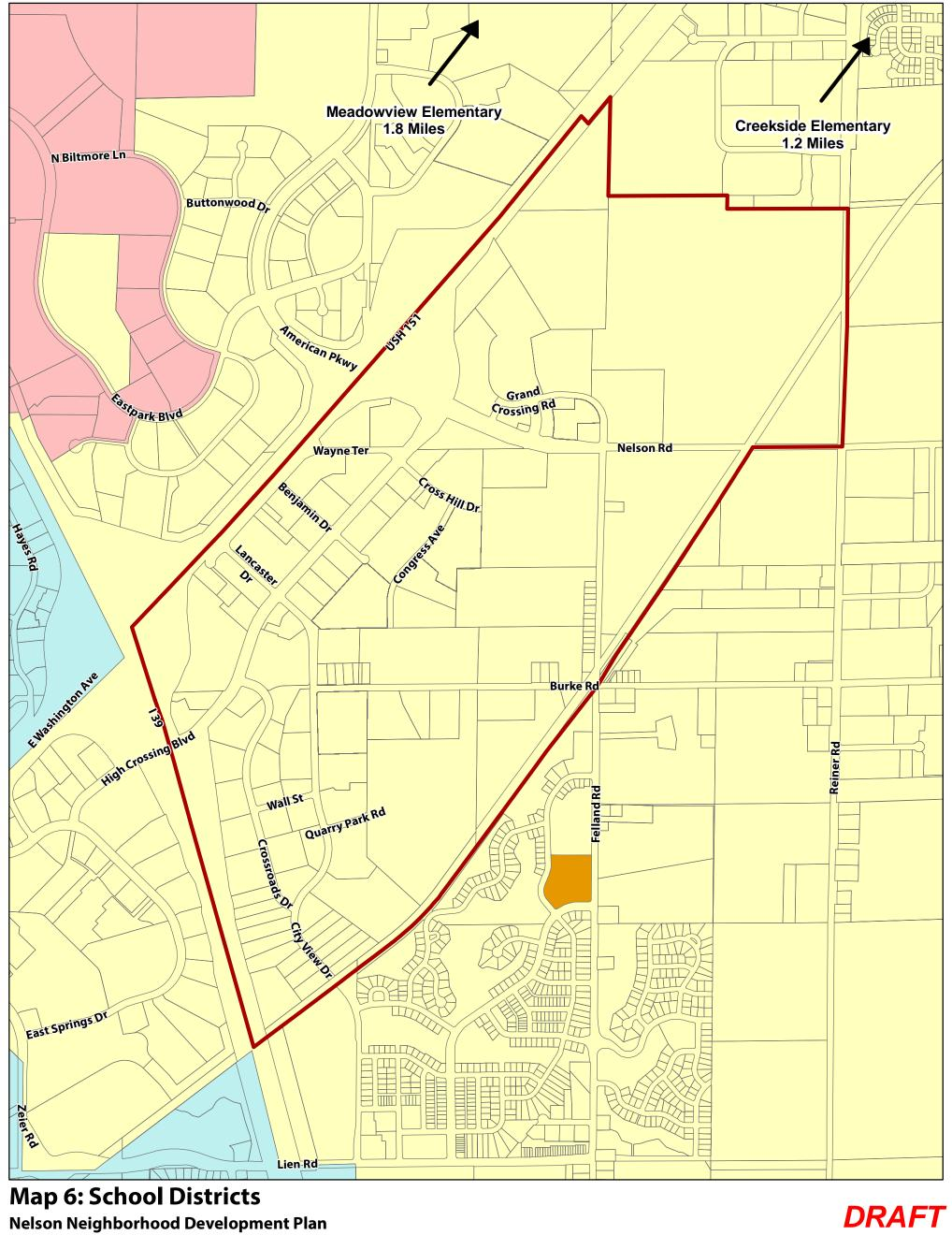
Map 4: Elevation Model
Nelson Neighborhood Development Plan





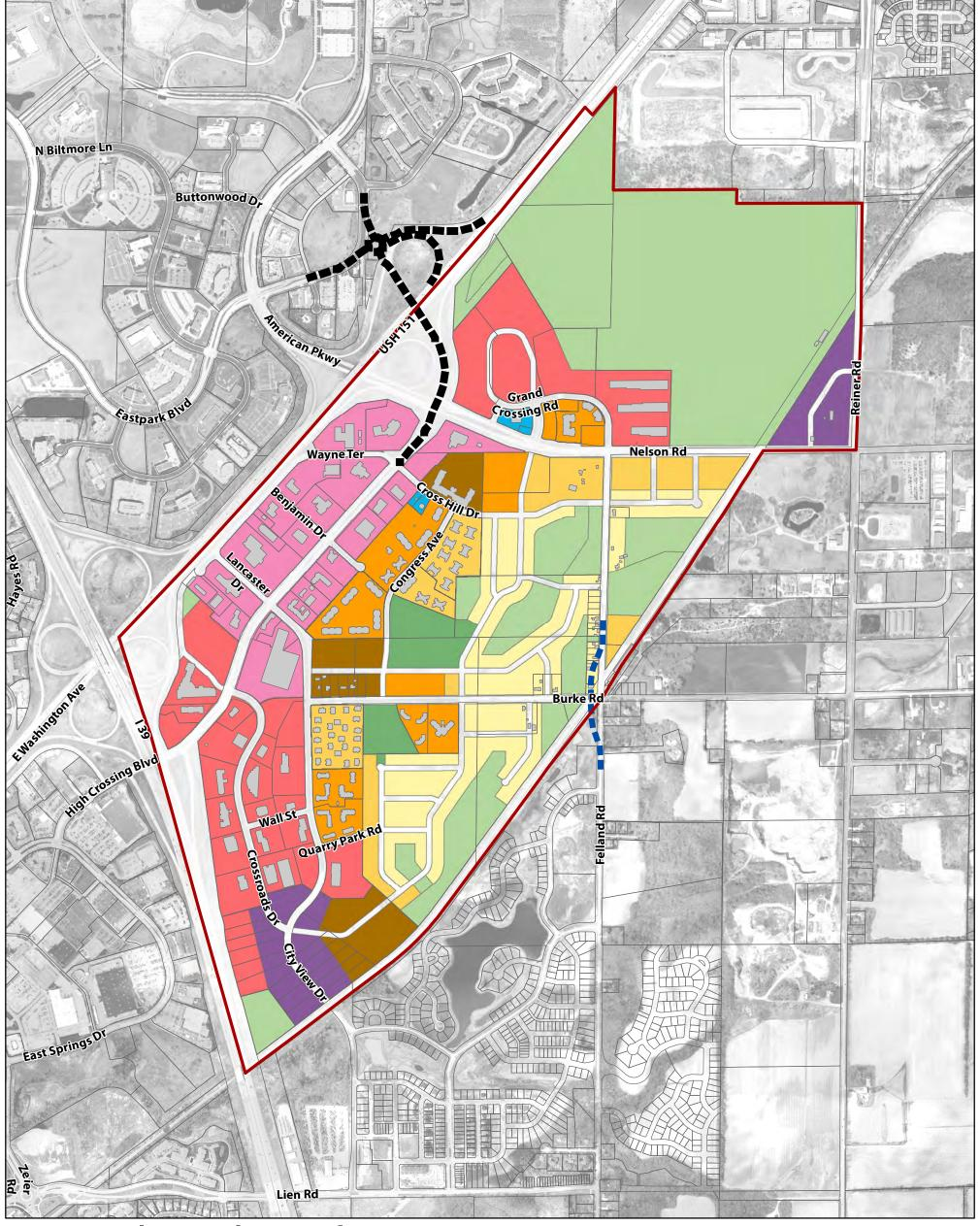
#### **Map 5: Existing Land Use Nelson Neighborhood Development Plan**



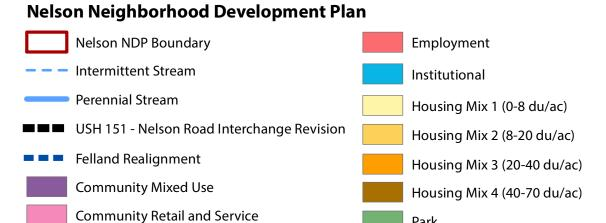






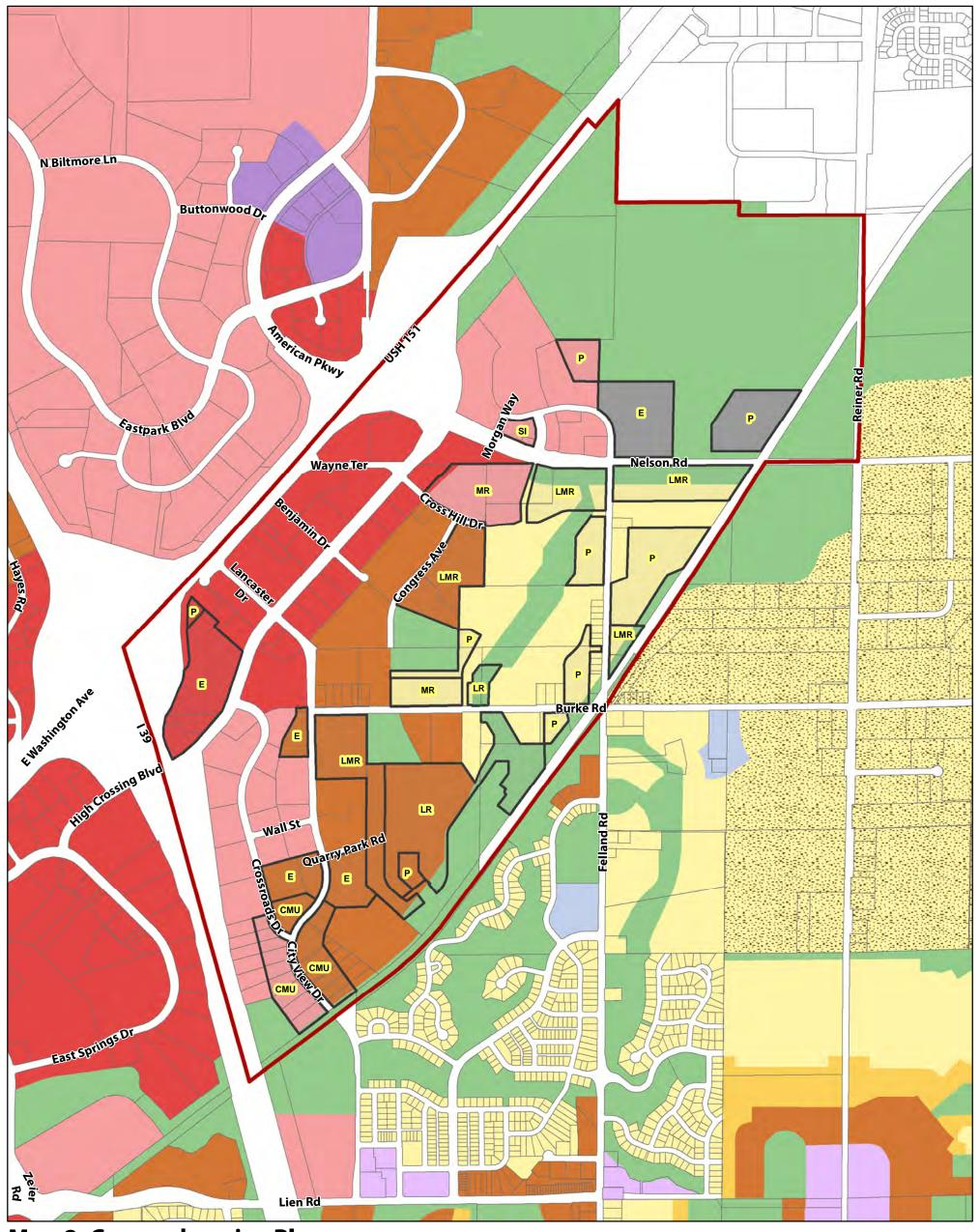


### **Map 7: Land Use and Street Plan**



Park

**DRAFT** Stormwater and Other Open Space



### **Map 8: Comprehensive Plan Nelson Neighborhood Development Plan**

## **Nelson NDP Boundary**

Community Mixed-Use (CMU)

Neighborhood Mixed-Use (NMU)

General Commercial (GC)

Employment (E)

Institutional (I)

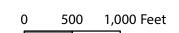
# Low Residential (LR)

Low-Medium Residential (LMR)

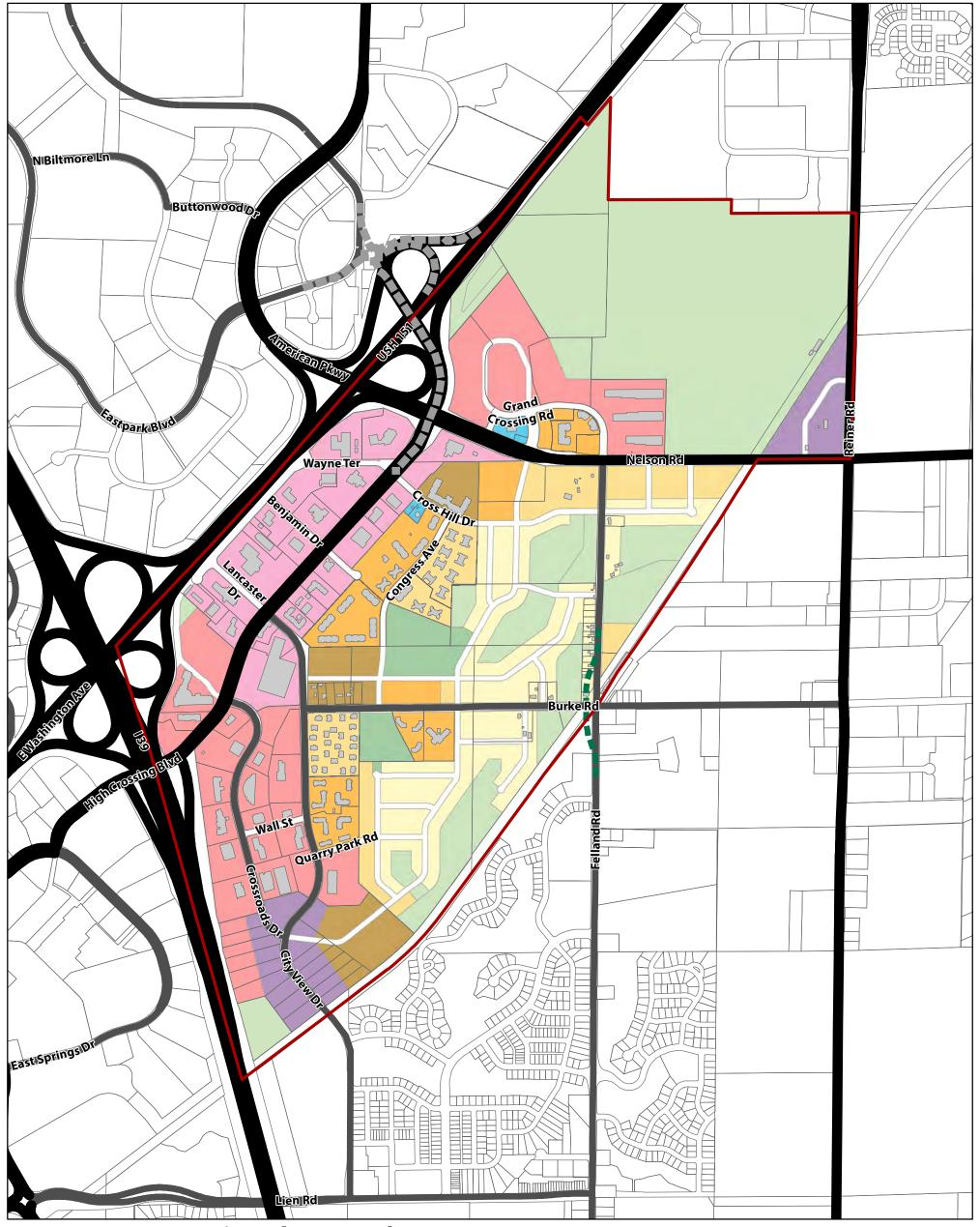
Medium Residential (MR)

Parks and Open Space (P) Neighborhood Planning Area (NPA) **DRAFT** 

Changes to Comprehensive Plan Generalized Future Land Use Map







**Map 9: Transportation Plan - Roadways** 

Nelson NDP Boundary

Arterial Street

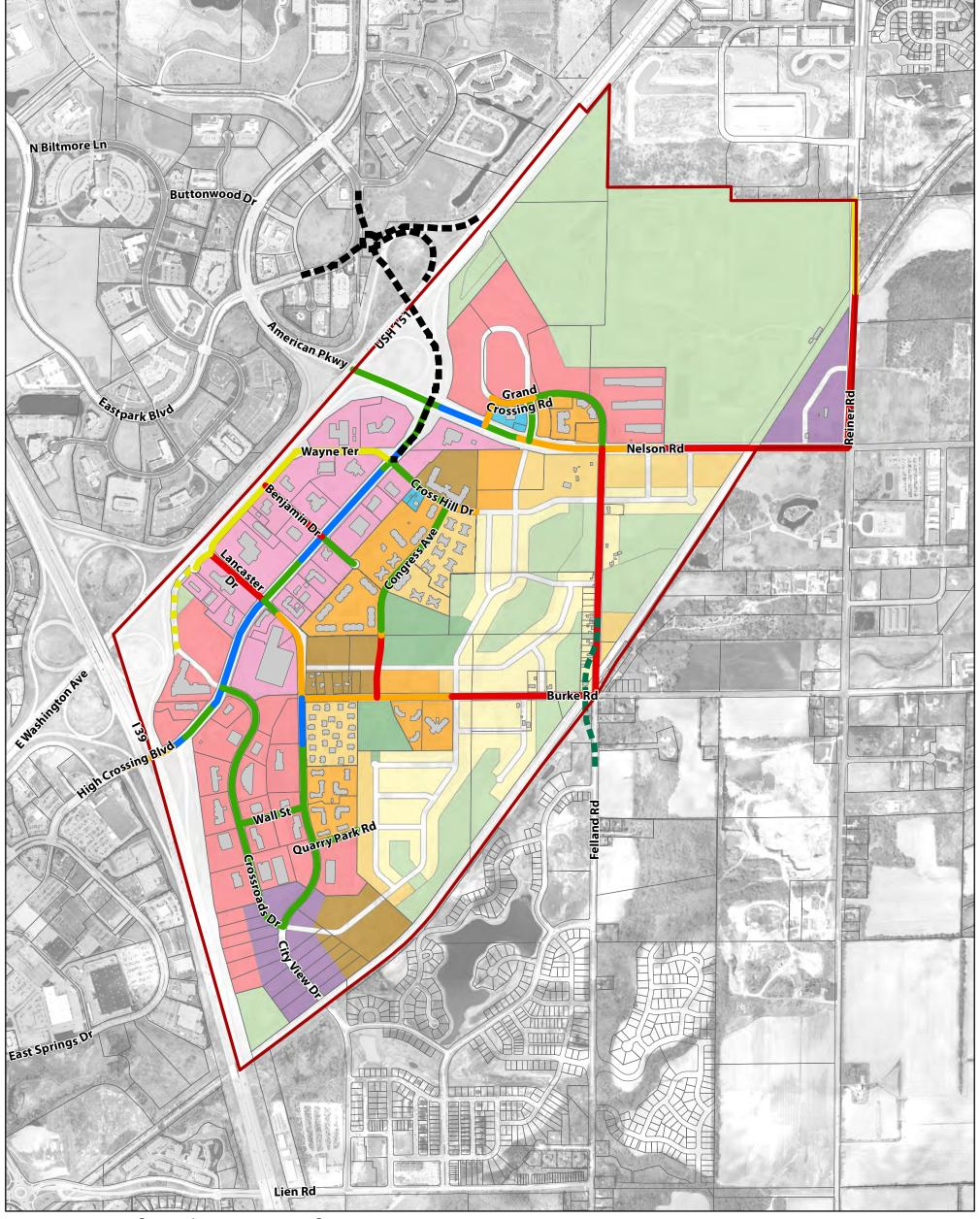
Collector Street

Collector Street

USH 151 - Nelson Road Interchange Revision

**Nelson Neighborhood Development Plan** 

■ ■ Felland Road Realignment



# Map 10: Pedestrian Network Nelson Neighborhood Development Plan

USH 151 - Nelson Road Interchange Revision

Nelson NDP Boundary

Future Street - Sidewalk on One Side

- - Ealland Road Realignmen

Existing Street - Sidewalks on Both Sides

■■■ Felland Road Realignment

Existing Street - Install Sidewalks on Both Sides as Street is Reconstructed

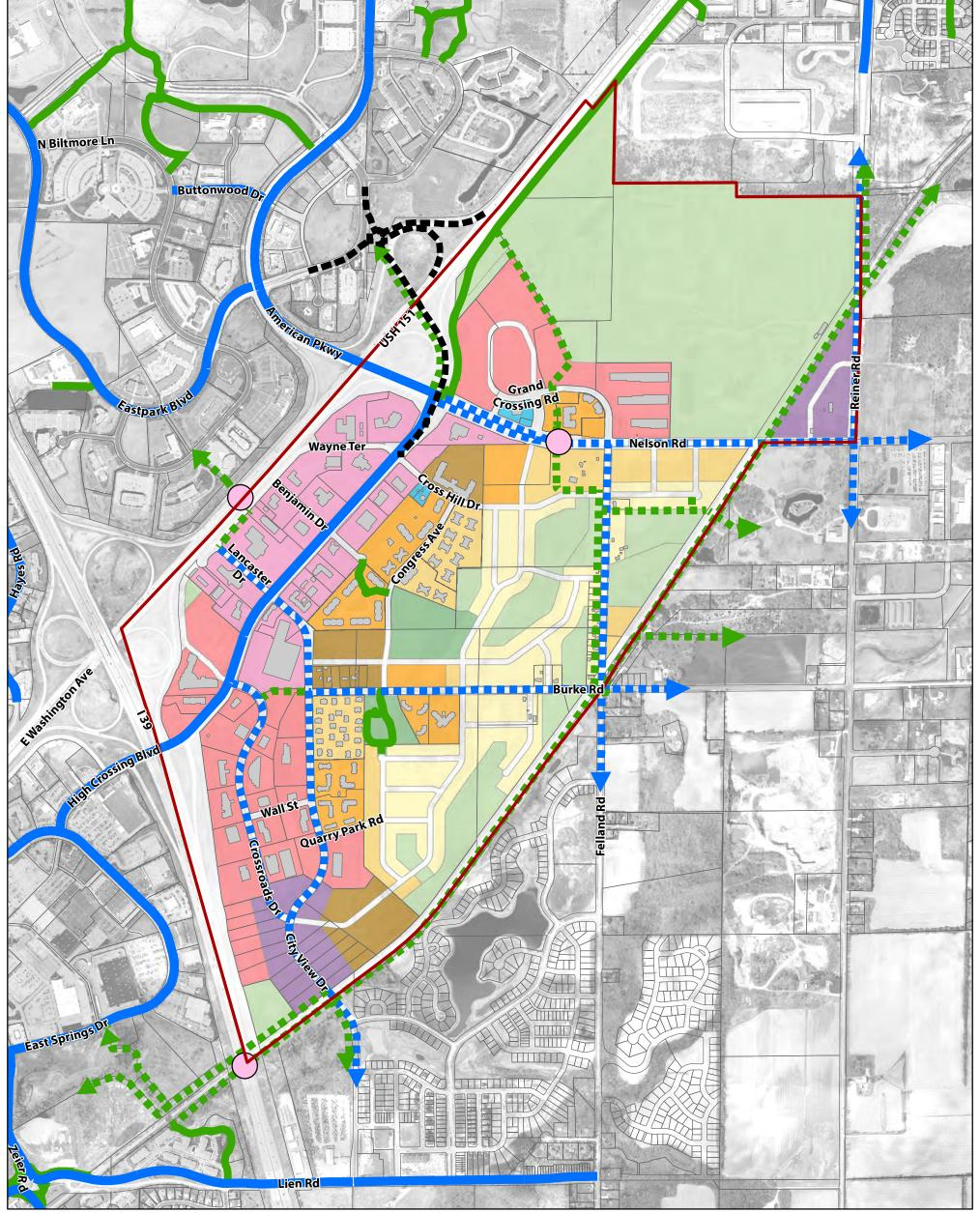
Existing Street - Install Sidewalks on One Side as Street is Reconstructed

Existing Street - Sidewalk on One Side, Install Sidewalk on Opposite Side as Development Occurs

Existing Street - Sidewalk on One Side, Install Sidewalk on Opposite Side in Next 3 Years

### **DRAFT**

Note: All future streets not shown in legend should have sidewalks on both sides, per City policy. In some limited cases, a shared-use path may take the place of a sidewalk - please see Map 11 for planned shared-use paths.



Map 11: Bicycle and Shared Use Path Network
Nelson Neighborhood Development Plan

Nelson NDP Boundary

Neison NDF Boundary

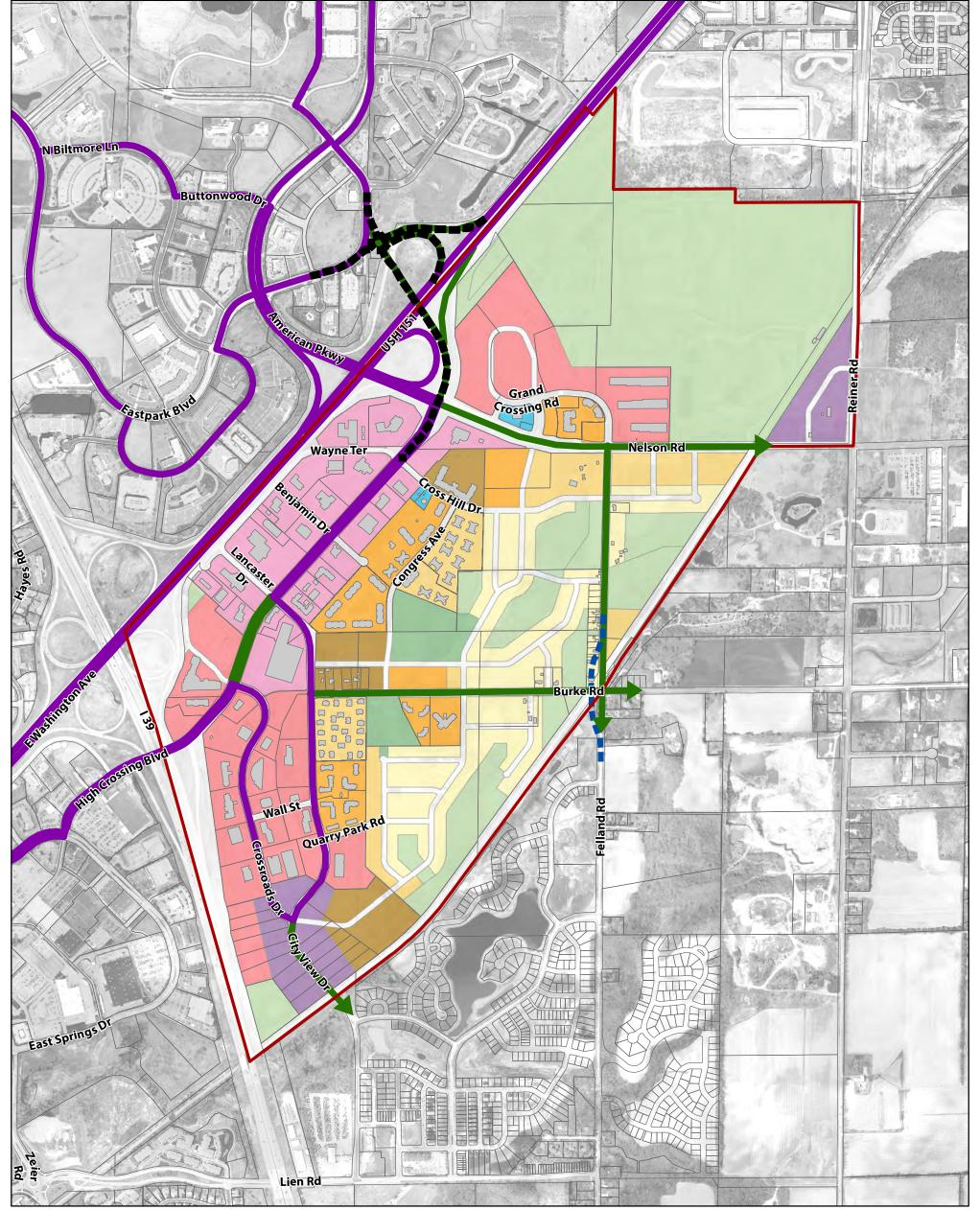
■■■ USH 151 - Nelson Road Interchange Revision

■■ Planned On-Street Bicycle Facility

■■■ Planned Shared Use Path

Existing Shared Use Path

Existing On Street Bicycle Facility
Planned Overpass/Underpass



### Map 12: Transit

#### **Nelson Neighborhood Development Plan**

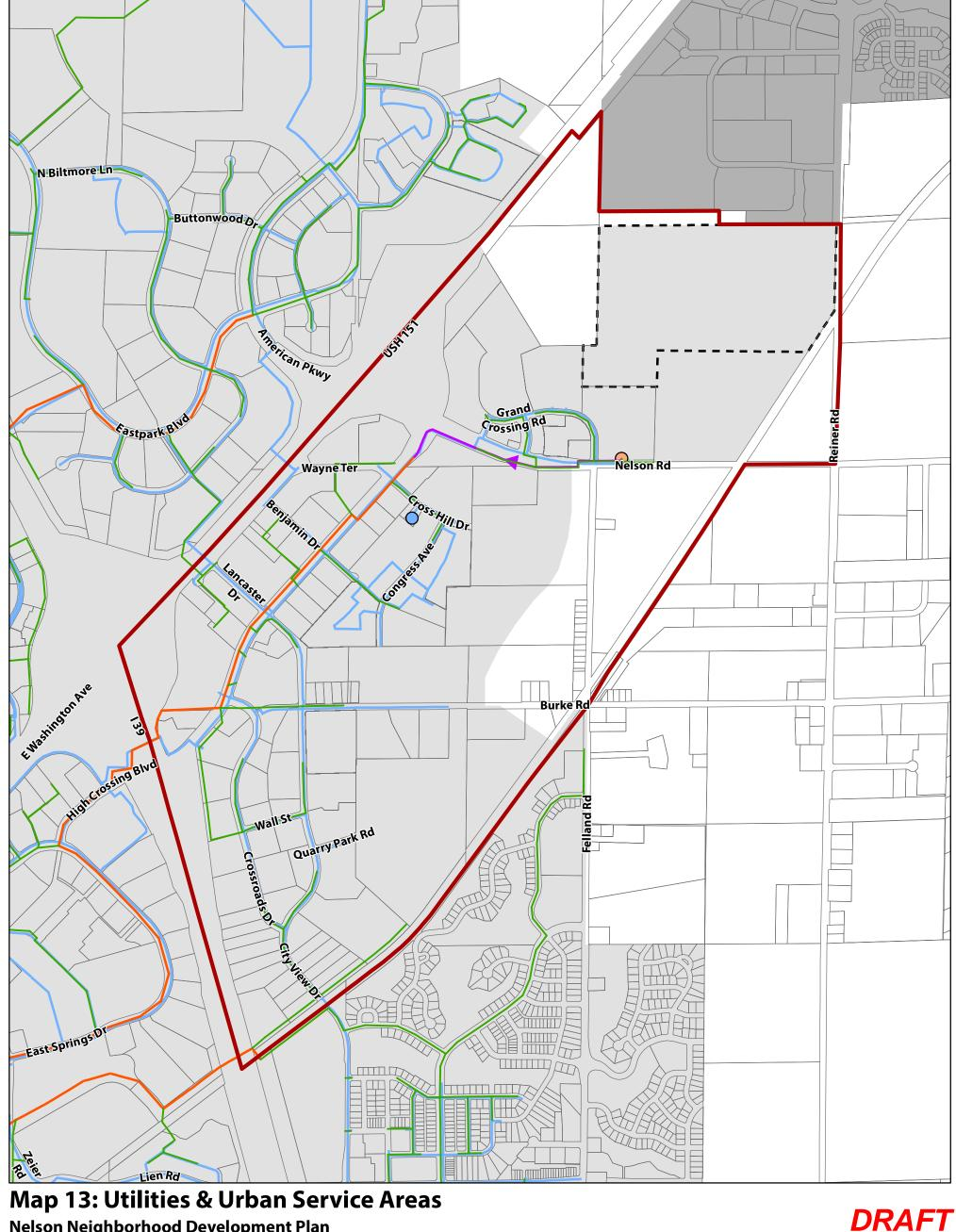
Nelson NDP Boundary

■■■ USH 151 - Nelson Road Interchange Revision

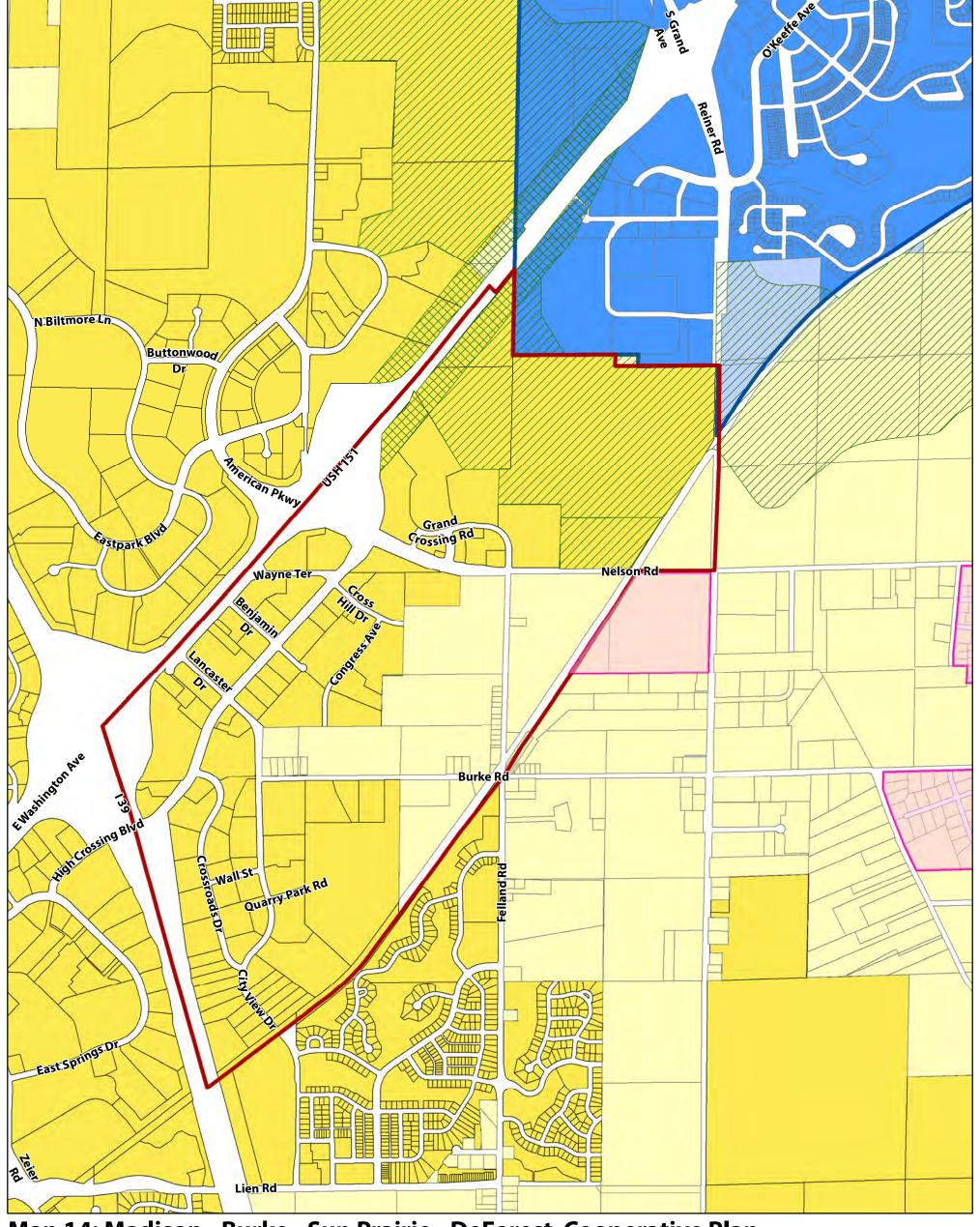
■■■ Felland Realignment

Suitable for Future Transit

Current Transit Route







Map 14: Madison - Burke - Sun Prairie - DeForest Cooperative Plan

Nelson Neighborhood Development Plan

Nelson NDP Boundary

City of Madison

City of Madison

Future City of Madison Boundary

Town of Burke Parcels Attaching to the City of Sun Prairie

Sun Prairie - Madison Community Separation

Agreement Area

Sun Prairie - Madison USH 151 Landscape

Buffer Zone Agreement Area

City of Sun Prairie

Protected Area

0 750 1,500 Feet

