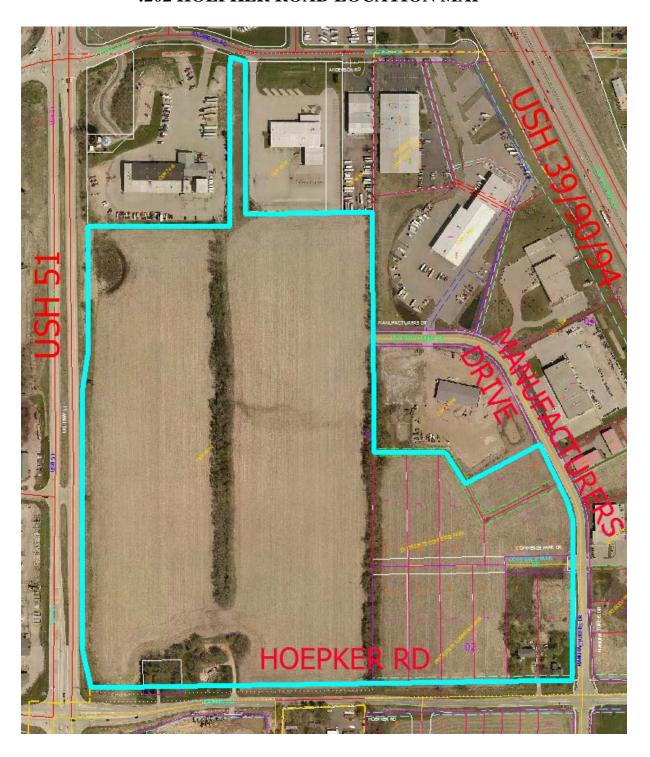
## 4202 HOEPKER ROAD LOCATION MAP



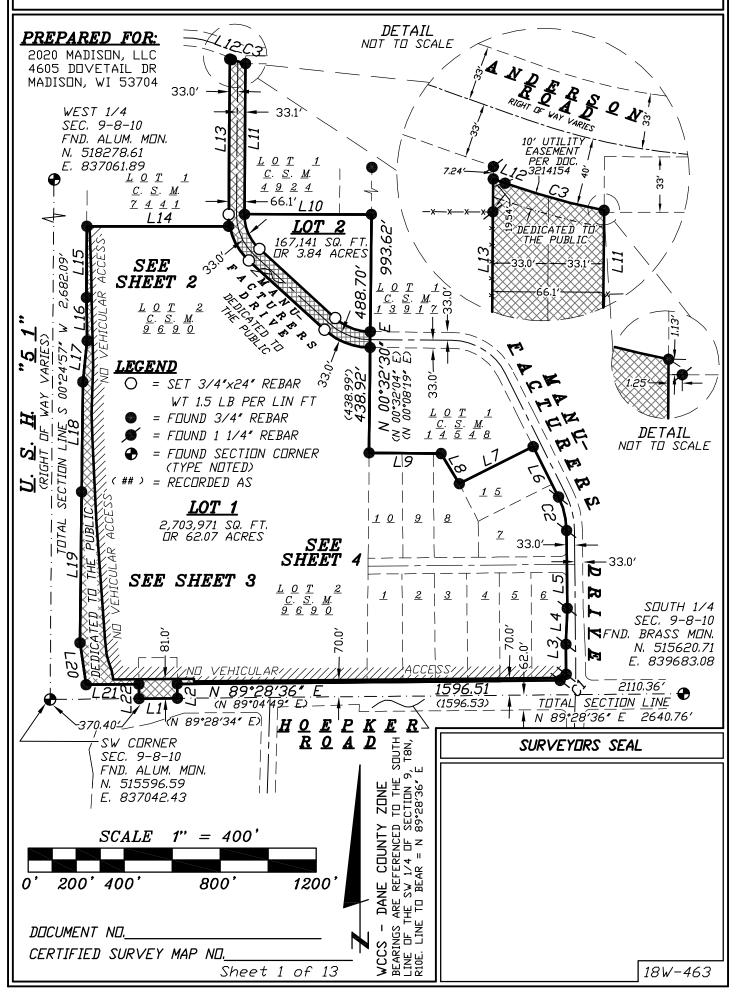


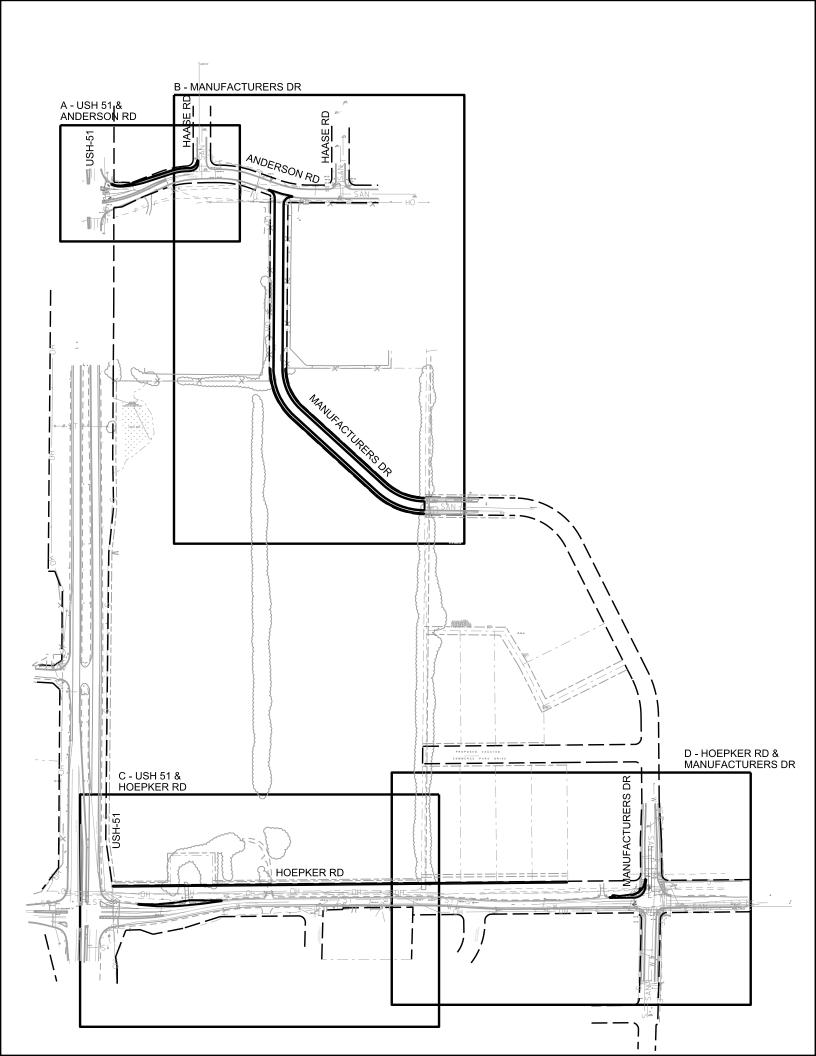
## CERTIFIED SURVEY MAP

WILLIAMSON SURVEYING AND ASSOCIATES, LLC

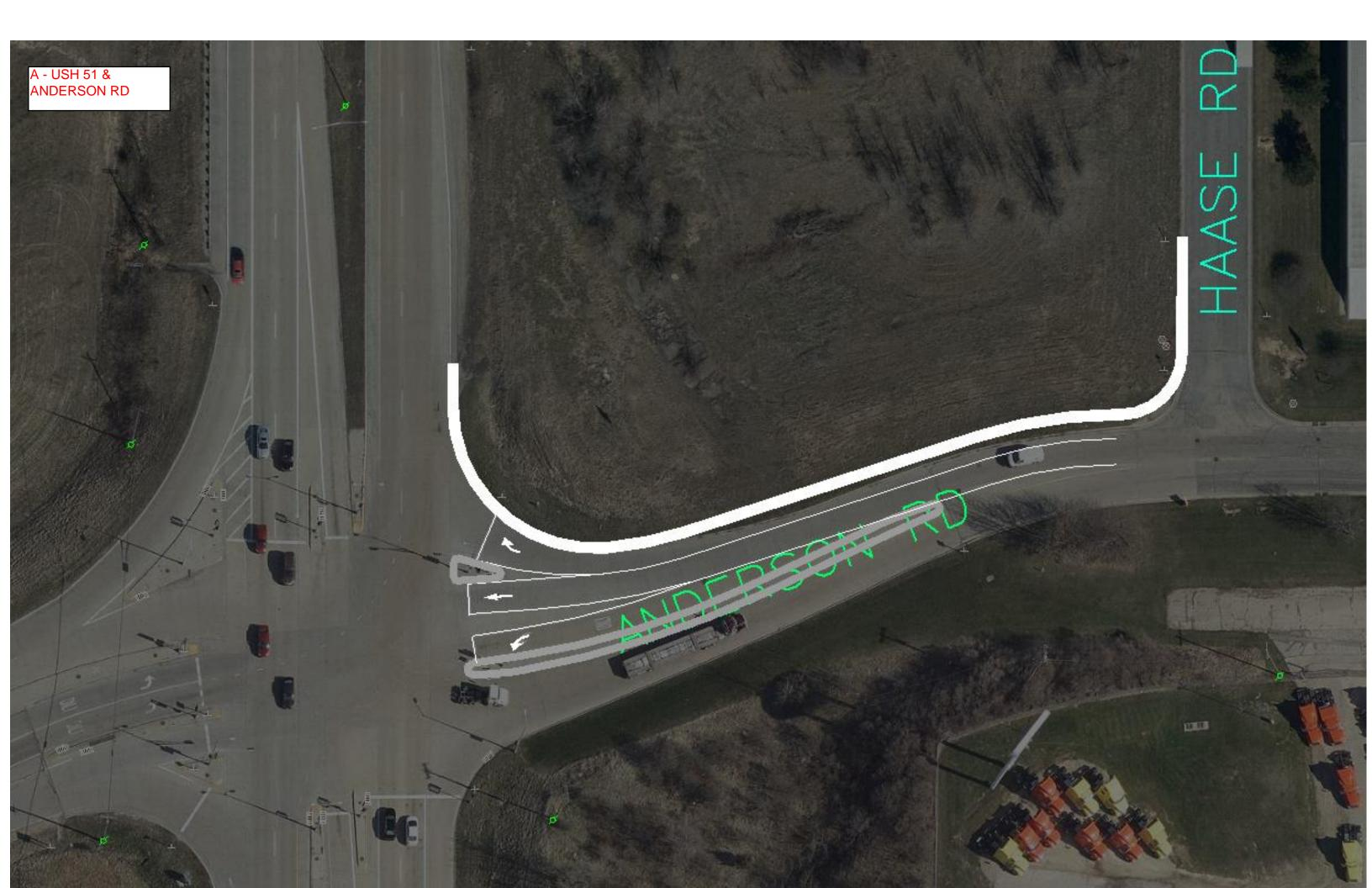
NOA T. PRIEVE & CHRIS W. ADAMS, PROFESSIONAL LAND SURVEYORS
104 A WEST MAIN STREET, WAUNAKEE, WISCONSIN, 53597 PHONE: 608-255-5705

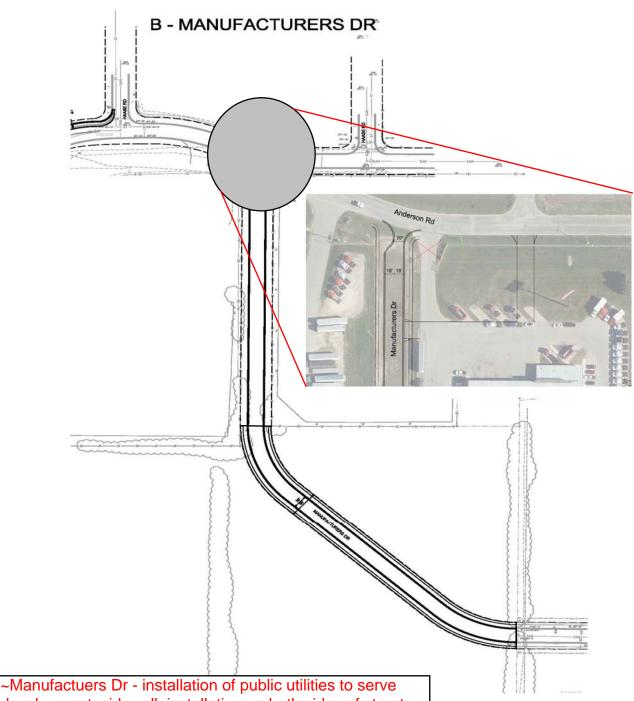
A parcel of land located in part of the SW 1/4 of the SW 1/4, SE 1/4 of the SW 1/4, NE 1/4 of the SW 1/4 and the NW 1/4 of the SW 1/4 of Section 9, T8N, R10E, City of Madison, Dane County, Wisconsin. Including all of Lot 2, Certified Survey Map No. 9690, and Lots 1-10 and 15, Interstate Commerce Park and vacated and Discontinued Commerce Park Dr. per City of Madison Resolution RES-19-00186. File ID No. 54383, as Doc. No. 5482732 and Resolution Res-\_\_\_\_\_. File ID No. \_\_\_\_\_, as Doc. No. \_\_\_\_\_\_.





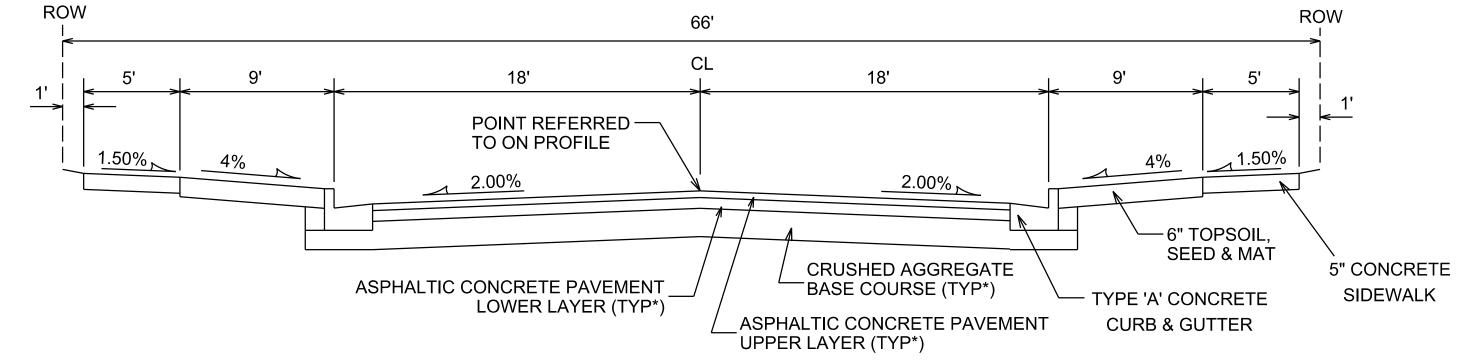
## SAN SAN MH-6 A - USH 51 & **ANDERSON RD** ~Extend the westbound right turn lane on Anderson Rd at USH 51 ~Traffic signal modifications at Anderson Rd and USH 51 INT-22 INT-23 -ST STM MH-9 INT-24 INT-25 INT-34





~Manufactuers Dr - installation of public utilities to serve development, sidewalk installation on both sides of street from existing street to north boundary of CSM Lot 2 ~North of CSM Lot 2, Manufactuers Dr will be one way northbound with a narrowed roadway at the intersection with Anderson Rd.

- ~Sidewalk will not be required on Manufacturers Dr north of CSM Lot 2.
- ~Relocate driveway at 4195 Anderson Rd to provide safe distance from new Manufacturers Dr & Anderson Rd intersection.



## **TYPICAL SECTION**

MANUFACTURERS DR

NOT TO SCALE

