

Certificate of Appropriateness for 134-140 S Blair & 506-518 E Wilson June 24, 2019

Proposed Work

- Consolidate lots for proposed new development
- Construct new principal structure, partially in the First Settlement Historic District





Applicable Standards – Lot Combination

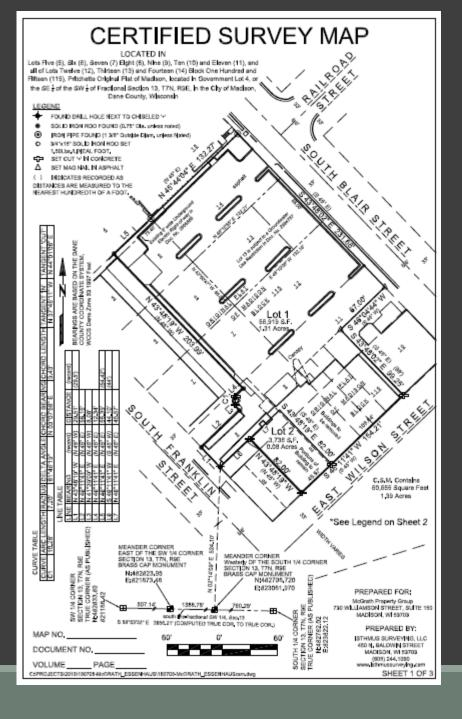
41.12 CONSTRUCTING, ALTERING, OR DEMOLISHING STRUCTURES IN HISTORIC DISTRICTS.

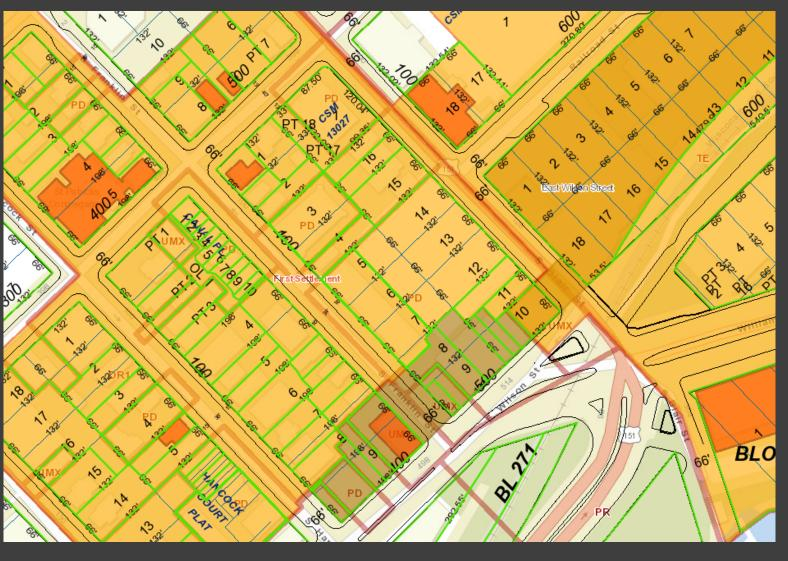
(5) Divide any lot, consolidate any lot, or voluntarily grant any easement on any lot if doing so may distract from the historic character of the district.

41.18 STANDARDS FOR GRANTING A CERTIFICATE OF APPROPRIATENESS.

(4) Land Divisions and Combinations. The commission shall approve a certificate of appropriateness for land divisions, combinations, and subdivision plats of landmark sites and properties in historic districts, unless it finds that the proposed lot sizes adversely impact the historic character or significance of a landmark, are incompatible with adjacent lot sizes, or fail to maintain the general lot size pattern of the historic district.









Applicable Standards – New Construction

41.26 FIRST SETTLEMENT HISTORIC DISTRICT.

- (4) Standards for the Review of New Principal Structures.
 - (a) Structure Height, Scale, Proportion and Rhythm.
 - (b) Siding Materials.
 - (c) Roof Materials.
 - (d) Roof Shape.
 - (e) Façade Design.
 - (f) Windows and Doors.





Building Rendered Images - E. Wilson Frontage down Wilson St.

May 29, 2019



Building Height Relations along South Biair Street



Building Height Relations along East Wilson Street

E. Wilson and S. Blair Street Height Relations to Existing Buildings
The East End - McGrath Property Group



90030

May 29, 2019



Building Rendered Images - E. Wilson Frontage from Willy St.

May 29, 2019



Building Rendered Images - Blair from MG&E to North
The East End - McGrath Property Group

May 29, 2019

Cas





Building Rendered Images - Blair towards Lake Monona

May 29, 2019

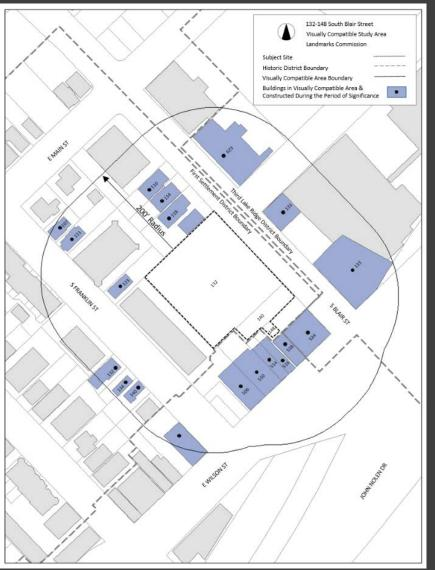


Building Rendered Images - Back Aerial
The East End - McGrath Property Group

May 29, 2019









107-111 S Franklin



123 S Franklin



132-140 S Franklin





Pre-1930 Properties within 200 feet of the Subject Property





623 Railroad



115 S Blair



418 E Wilson



506-524 E Wilson





Staff Recommendation

Land Combination

Staff does not believe that the proposal meets the standards for a land combination in a historic district and recommends that the Landmarks Commission refer consideration of a Certificate of Appropriateness until la decision is made on granting a Certificate of Appropriateness for a new principal structure(s) on the site.

Construction of a New Principal Structure

In its current iteration, staff does not believe that the proposal meets the standards for construction of a new principal structure in the First Settlement Historic District. Staff recommends that the Landmarks Commission provide detailed feedback to the applicant on potential changes to the project that could enable it to meet the standards and refer the matter to a future meeting.

