





TRAFFIC ENGINEERING SIGN SHOP NOTES:

1. INSTALL W20-5R SIGN WITH ORANGE FLAGS ON SE CORNER OF WEST INTERSECTION OF MILWAUKEE STREET & STH 51.

2. CONTACT JERRY SCHIPPA, TRAFFIC ENGINEERING, 267-1969, JSCHIPPA@CITYOFMADISON.COM AT LEAST 24 HOURS PRIOR TO PLACING SIGN.

MILWAUKEE ST. BIKE LANE

PM-1

JLS 4/22/19

TRIAL PAVEMENT MARKING PLAN

MILWAUKEE STREET

CITY OF MADISON

STOUGHTON RD MILWAUKEE ST 7 DEMPSEY RD W4-2R [1] INSTALL W4-2R WITH ORANGE FLAGS ON THIS CORNER, FIELD LOCATED BY JERRY SCHIPPA, (267-1969). INSTALL W20-5R WITH ORANGE FLAGS ON THIS CORNER. FIELD LOCATED BY JERRY SCHIPPA, (267-1969). (11)

FILE NAME: \$\$....designfile....\$

DATE: \$\$...plottlngdate...\$\$

GENERAL NOTES:

1. REMOVE EXISTING 6" WHITE LINE AS SHOWN ON PLANS BETWEEN NB STOUGHTON ROAD RAMP AND STOUGHTON ROAD FRONTAGE ROAD.

2. INSTALL 6" WHITE PAINT PAVEMENT MARKINGS BETWEEN NB STOUGHTON ROAD RAMP AND STOUGHTON ROAD FRONTAGE ROAD AS SHOWN ON PLAN.

3. INSTALL "ONLY" AND RIGHT TURN ARROW (PAINT) AS SHOWN ON PLAN. "ONLY" MARKING SHALL BE 40' ADVANCE OF RIGHT ARROW.

4. TE SIGN SHOP TO INSTALL TEMPORARY BOLLARDS WHERE SHOWN ON PLAN. PAVEMENT MARKING CONTRACTOR TO COORDINATE WITH WITH SIGN SHOP.

5. TEMPORARY BOLLARDS SHALL NOT BLOCK CROSSWALKS.

6. INSTALL BIKE LANE SYMBOL AS SHOWN ON PLAN.

7. CONTACT: JERRY SCHIPPA, TRAFFIC ENGINEERING, 267-1969, JSCHIPPA@CITYOFMADISON.COM

MILWAUKEE ST. BIKE LANE

PM-2

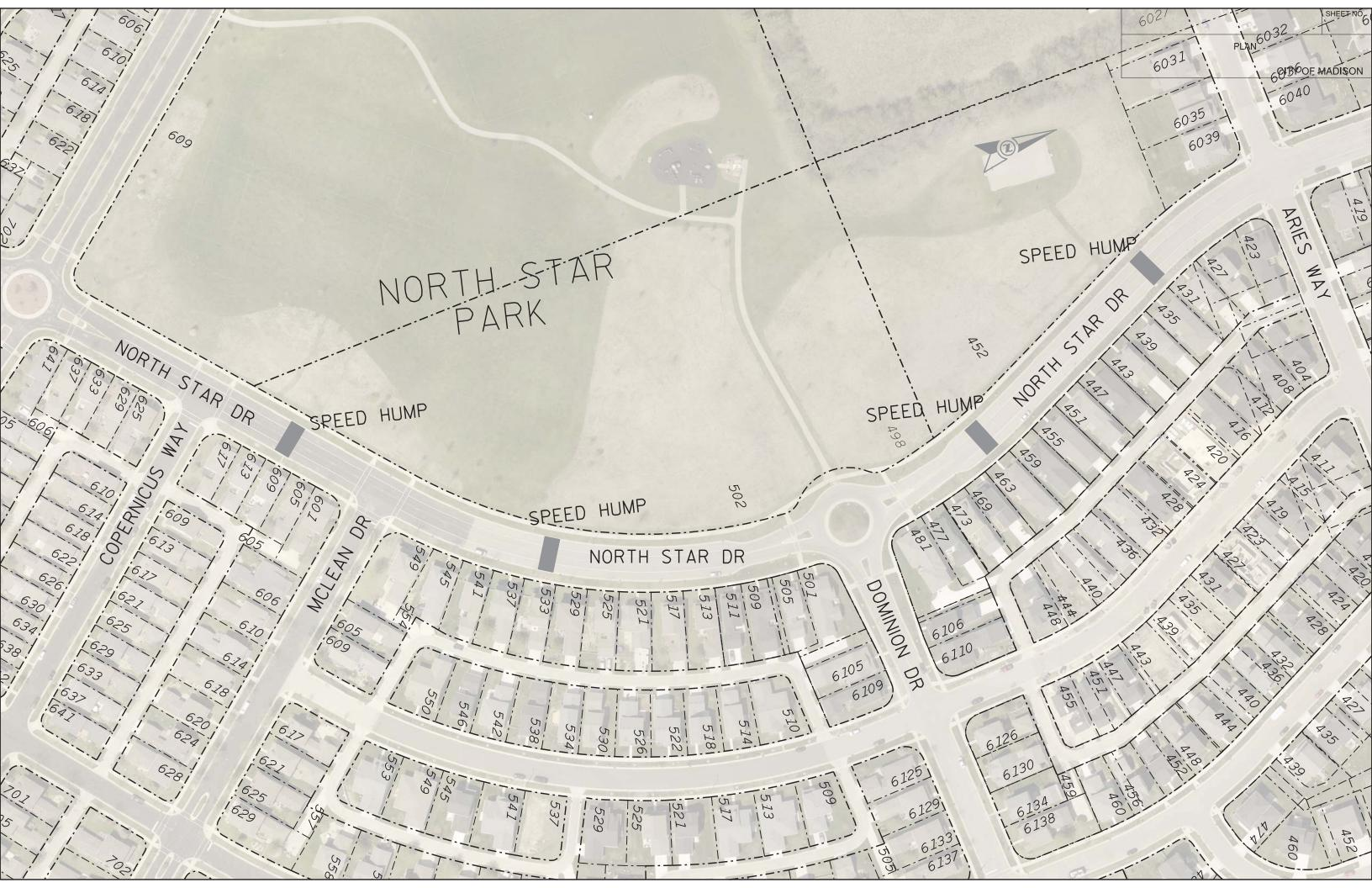
JLS 4/12/19

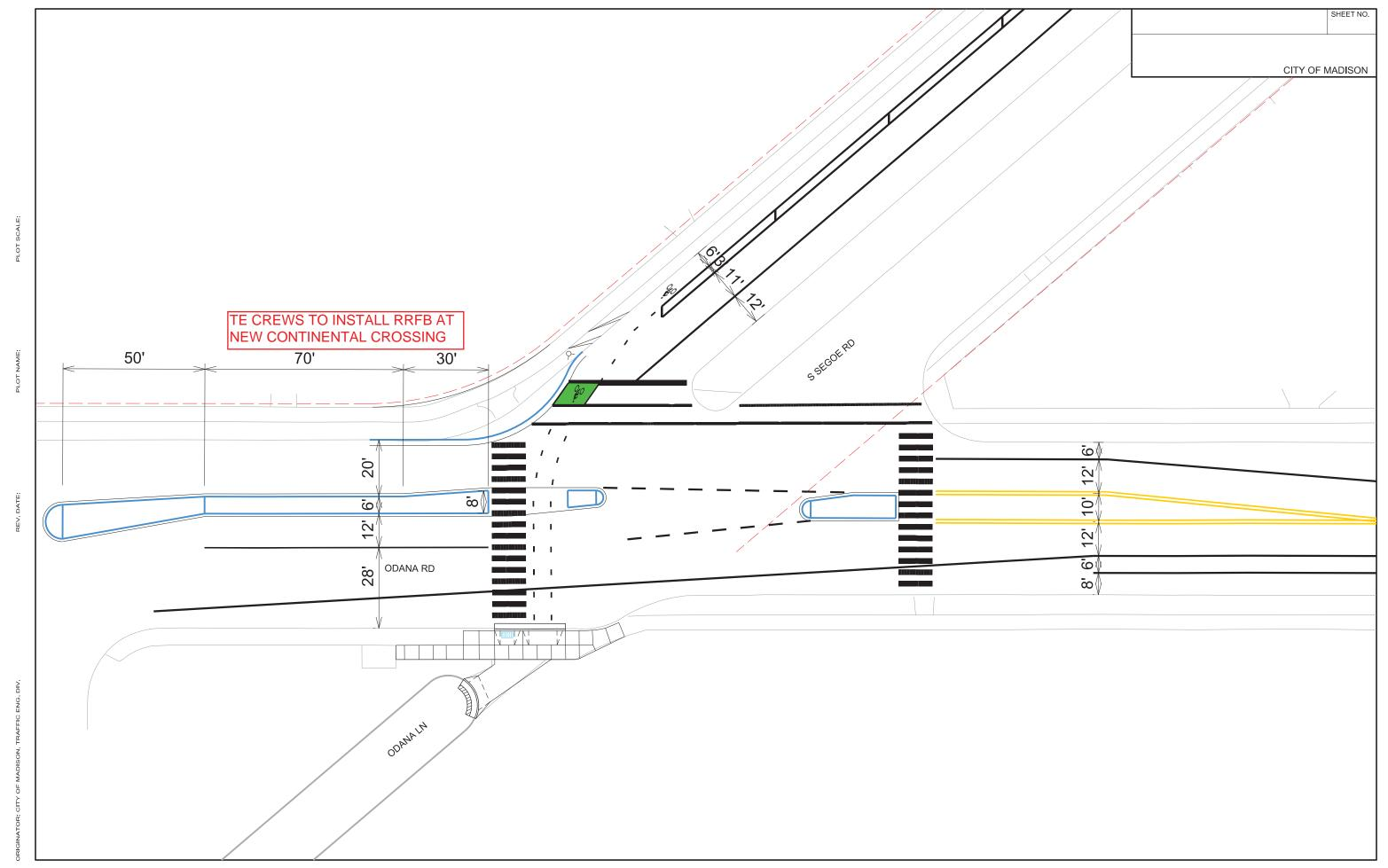
TRIAL PAVEMENT MARKING PLAN

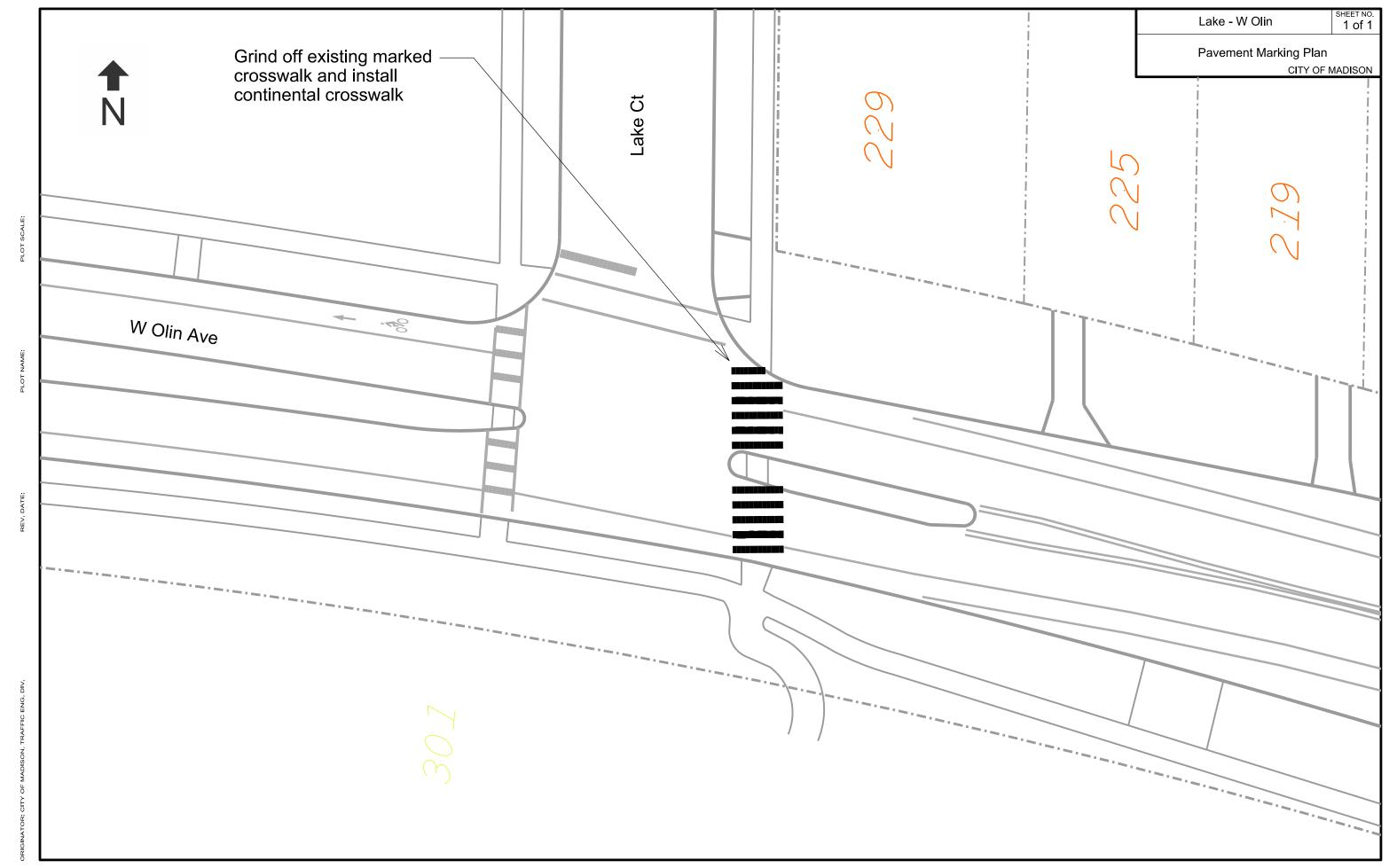
MILWAUKEE STREET

CITY OF MADISON

MILWAUKEE ST MILWAUKEE ST ---WALBRIDGE **TEMPORARY BOLLARDS** TEMPORARY BOLLARDS -INSTALL NEW 8" WHITE LINE (PAINT) PAINT REMOVE EXISTING BIKE LANE MARKING - INSTALL NEW 6" CONTINUOUS WHITE LINE (PAINT) -INSTALL 6" 2' BY 6' SKIP MARKING TO RAMP CROSSWALK SSTOUGHTON RD SERVICE RD REMOVE EXISTING R-M1 REPLACE WITH R3-5R.







ENAME: \$\$...destgnffle....\$\$
DATE: \$\$...plottingdate...\$\$

1818 PACKERSAVE. 1814 1802 SCHLIMGEN AVE. REMOVE EXISTING PAVEMENT MARKING. INSTALL EPOXY CONTINENTAL PAVEMENT MARKING 2779 1714 1710

11877 E-1

PAVEMENT MARKING PLAN

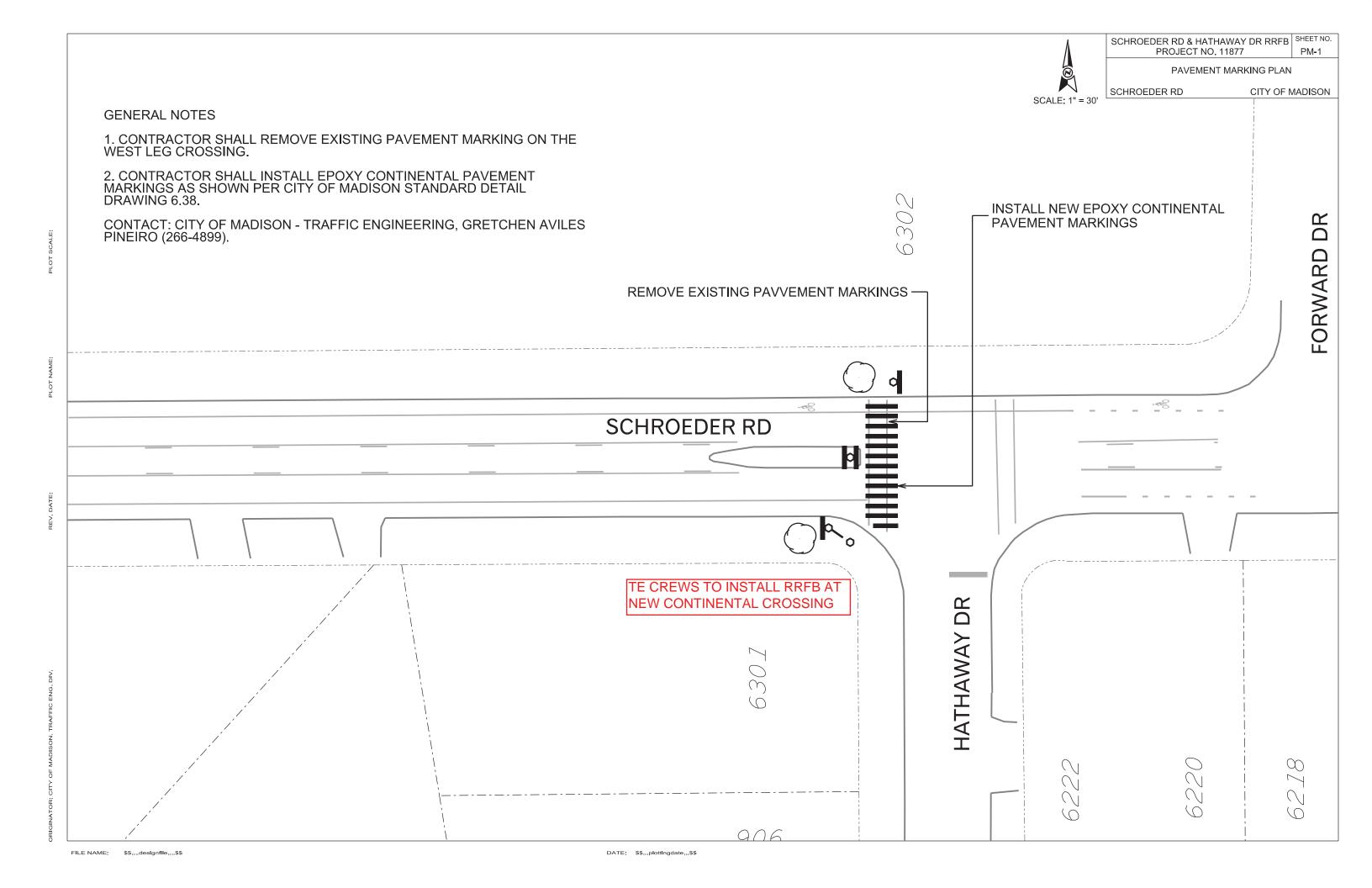
PACKERS AVE. SCHLIMGEN AVE. CITY OF MADISON

JLS 4/30/19

GENERAL NOTES

- 1. CONTRACTOR SHALL REMOVE EXISTING PAVEMENT MARKING FOR PEDESTRIAN CROSSING PACKERS AVENUE AT SCHLIMGEN AVENUE.
- 2. CONTRACTOR SHALL INSTALL EPOXY CONTINENTAL CROSSWALK PAVEMENT MARKING PER CITY OF MADISON STANDARD DETAIL DRAWING 6.38.
- 3. CONTACT: CITY OF MADISON TRAFFIC ENGINEERING, JERRY SCHIPPA, (608) 267-1969, JSCHIPPA@CITYOFMADISON.COM

CONTRACTOR SHALL CONFORM TO THE 2013 "WORK ZONE SAFETY: GUIDELINES FOR CONSTRUCTION, MAINTENANCE, & UTILITY OPERATIONS" BOOKLET: PAGE 17 FOR WORK ON SHOULDER OR PARKING LANE; PAGE 20 FOR MAINTAINING TWO-WAYTRAFFIC WITH WORK IN TRAVEL LANE; PAGE 21 FOR FULL LANE CLOSURE ON LOW VOLUME ROADS; AND PAGE 54 WHEN CLOSING SIDEWALKS OR MULTI-USE PATHS.



JLS 4/17/19

GENERAL NOTES

- 1. REMOVE EXISTING CROSSWALK MARKINGS AS SHOWN ON PLANS.
- 2. INSTALL NEW CONCRETE CURB RAMP ON WEST SIDE OF SB PARK STREET.
- 3. INSTALL CONTINENTAL CROSSWALK BETWEEN NEW WEST CROSSWALK RAMP AND MEDIAN CROSSWALK RAMP PER CITY OF MADISON 2019 SPECIFICATIONS.
- 4. INSTALL YIELD LINES 30' NORTH OF NORTHERN EDGE OF CONTINENTAL CROSSWALK PAVEMENT MARKINGS. YIELD LINE TRIANGELS SHALL BE 24" WIDE BY 36" DEEP WITH 12" SPACING BETWEEN EACH TRIANGLE.
- 5. INSTALL NEW CONCRETE BUS STOP PAD IN SB PARK STREET DIRECTION LOCATED 20' NORTH OF NORTHERN EDGE OF CROSSWALK RAMP.
- 6. ALL NB PAVEMENT MARKING REMOVAL, CURBWORK, SIGNS, AND BUS PADS SHALL BE INCLUDED IN A SEPARATE PROJECT.
- 7. CONTACT CITY OF MADISON TRAFFIC ENGINEERING; JERRY SCHIPPA, (608) 267-1969, JSCHIPPA@CITYOFMADISON.COM

SIGN CONFIGURATION DETAILS



DATE: \$\$...plottingdate...\$\$









(E)

TE CREWS TO INSTALL STALL NEW BUS PAD-RRFB WITH CROSSWALK \$L681 INSTALL NEW CROSSWALK RAMP SL467 U

FILE NAME: \$\$...deslgnflle...\$\$

E-1

JLS 4/17/19

ELECTRICAL AND SIGNING PLAN

PARK ST. - BELD ST.

CITY OF MADISON

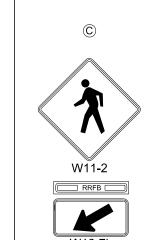
GENERAL NOTES

- 1. REMOVE EXISTING PAVEMENT MARKING FOR CROSSWALK AT DANE STREET IN SB PARK STREET LANES AND TO CENTER OF MEDIAN.
- 2. INSTALL CONTINENTAL CROSSWALK PAVEMENT MARKINGS PER CITY OF MADISON 2019 SPECIFICATIONS FROM WEST TERRACE CROSSWALK RAMP TO CENTER OF MEDIAN.
- 3. REMOVAL AND REPLACEMENT OF CROSSWALK MARKINGS IN NB PARK ST. SHALL BE PERFORMED BY SEPARATE PROJECT.
- 4. CONTACT CITY OF MADISON TRAFFIC ENGINEERING; JERRY SCHIPPA, (608) 267-1967, JSCHIPPA@CITYOFMADISON.COM

SIGN CONFIGURATION DETAILS











(E)

PARK ST

REMOVE EXISTING COSSWALK PAINT IN SB PARK ST. LANES - AND REPLACE WITH CONTINENTAL CROSSWALK PAVEMENT

DANE ST

PARK ST

PLOT NAME:

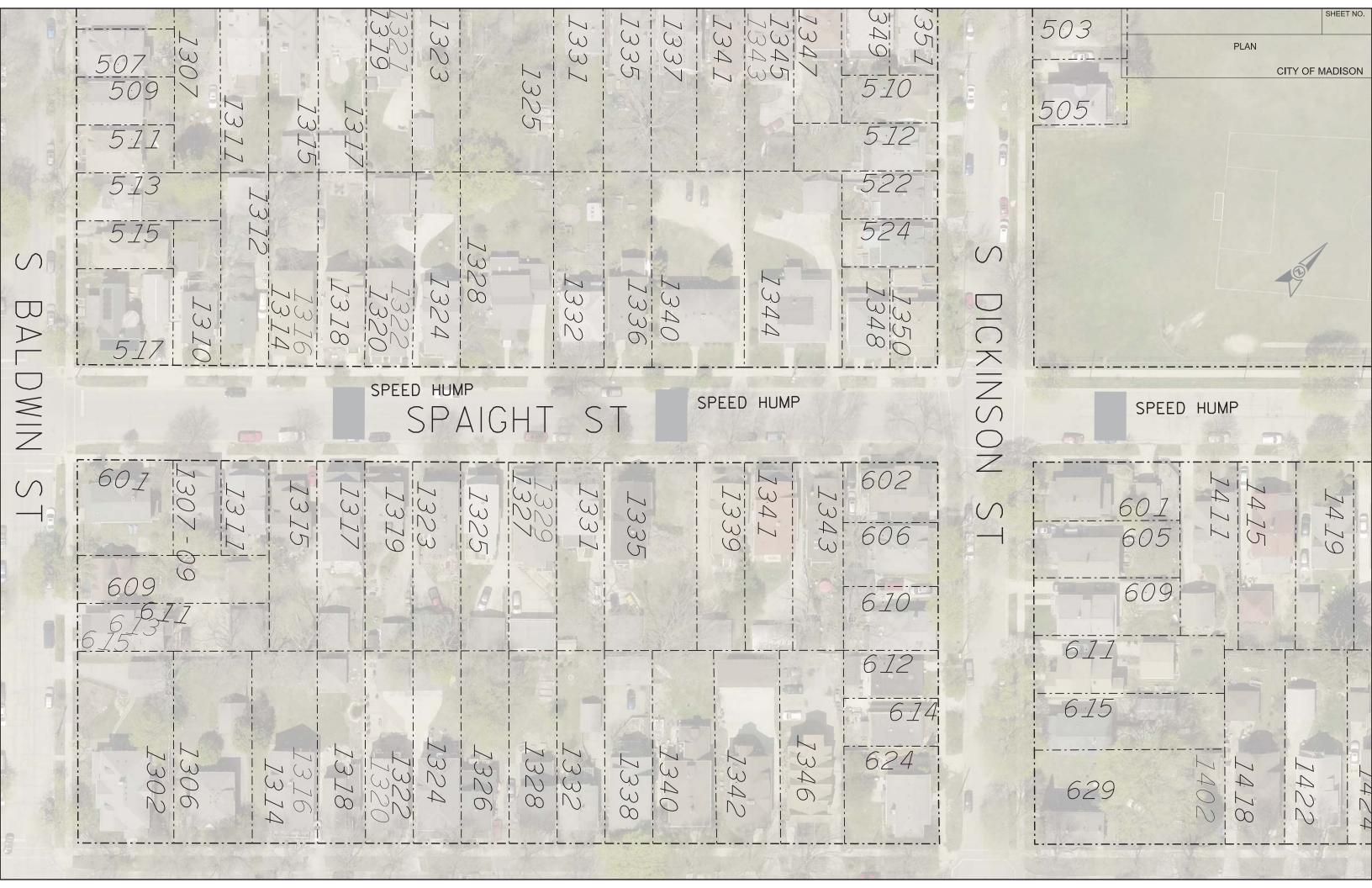
REV. DATE:

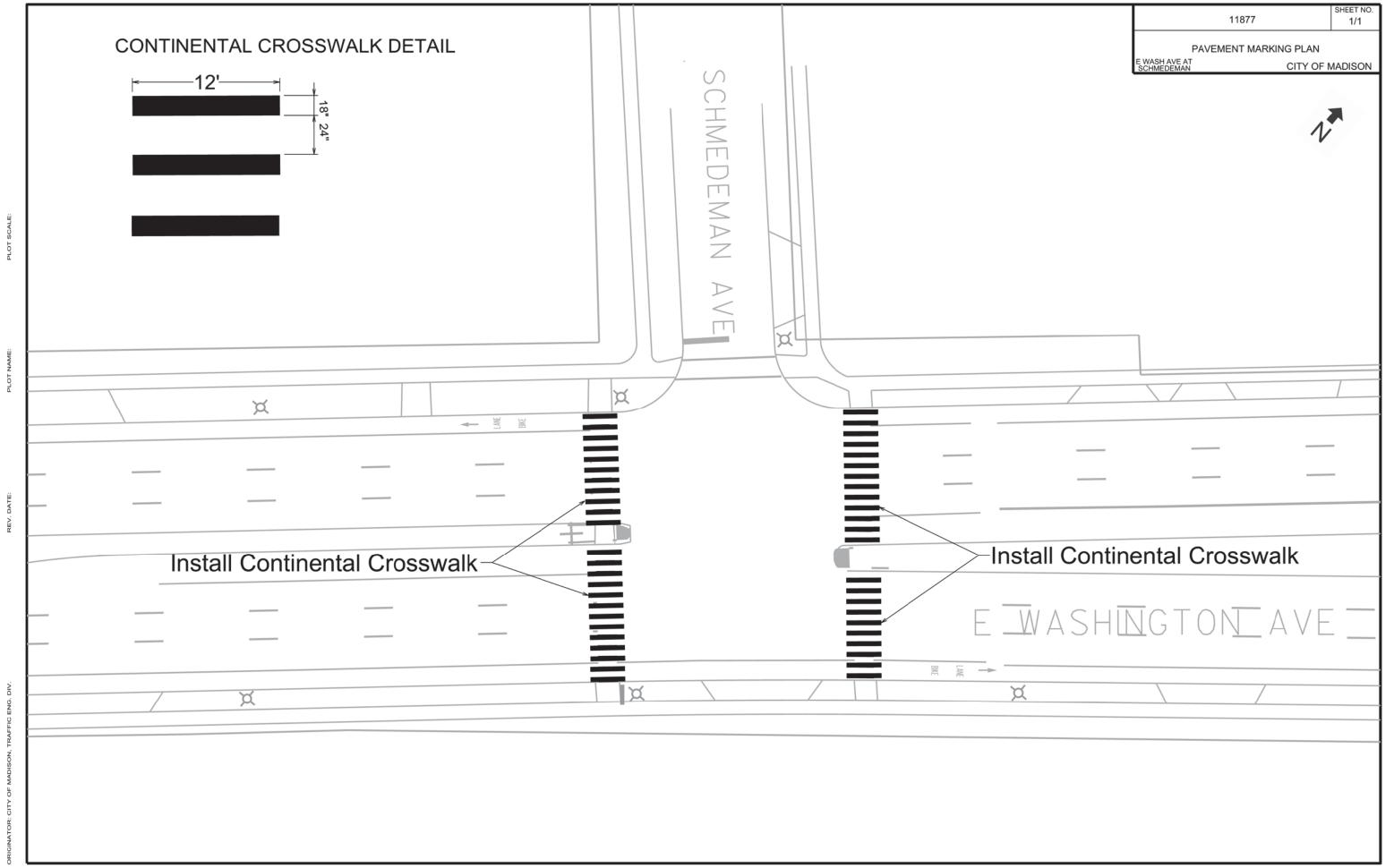
OF MADISON, TRAFFIC ENG. DIV.

FILE NAME: \$\$....deslanfile....\$

H(II)

DATE: \$\$...plottlngdate...\$\$





Ped & Bike Projects SHEET NO. 1/1

Pavement Marking Plan

WILLIAMSON-DICKENSON CITY OF MADISON

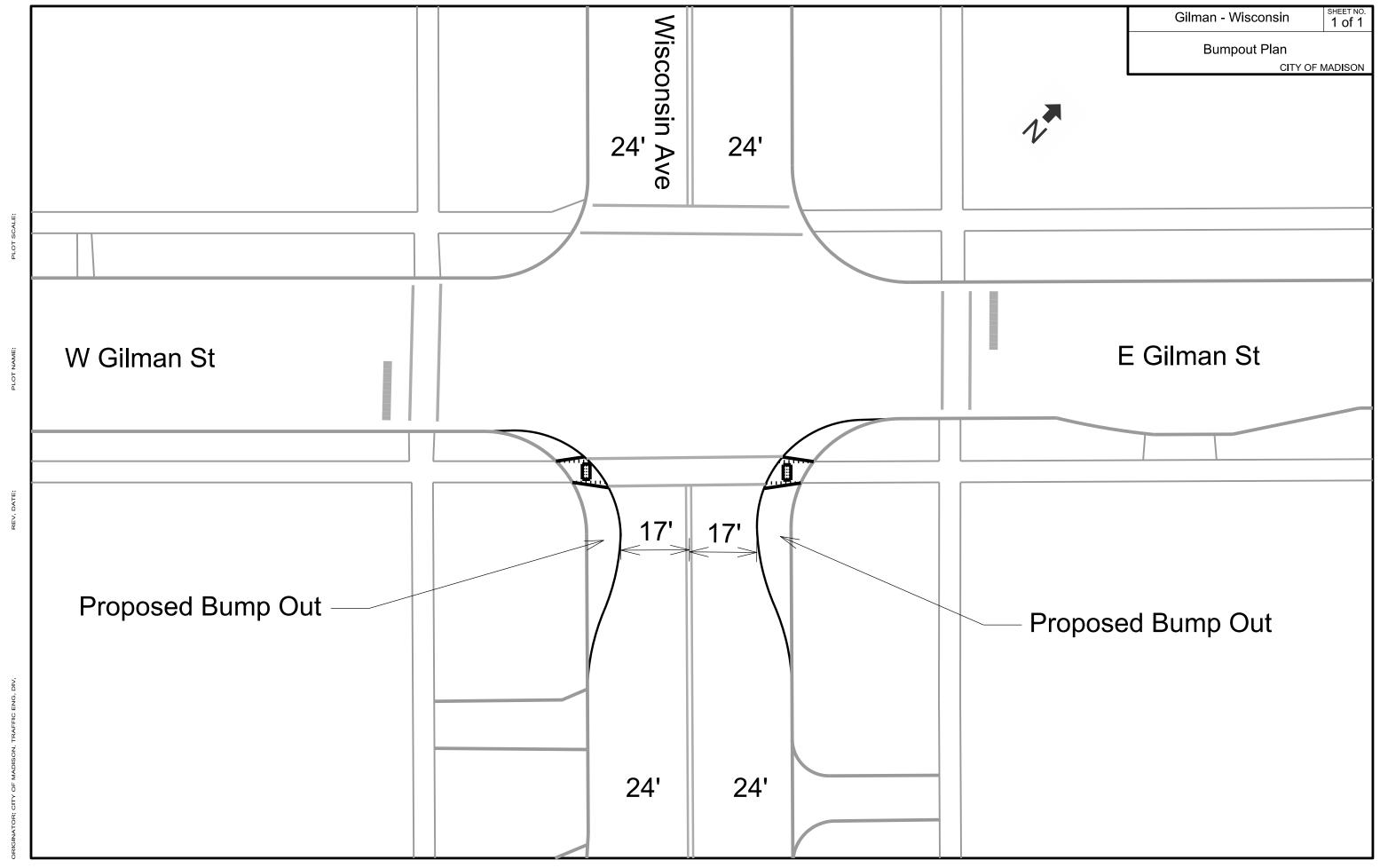
GENERAL NOTES

INSTALL CONTINENTAL CROSSWALKS PER DETAIL BELOW

CONTINENTAL CROSSWALK DETAIL





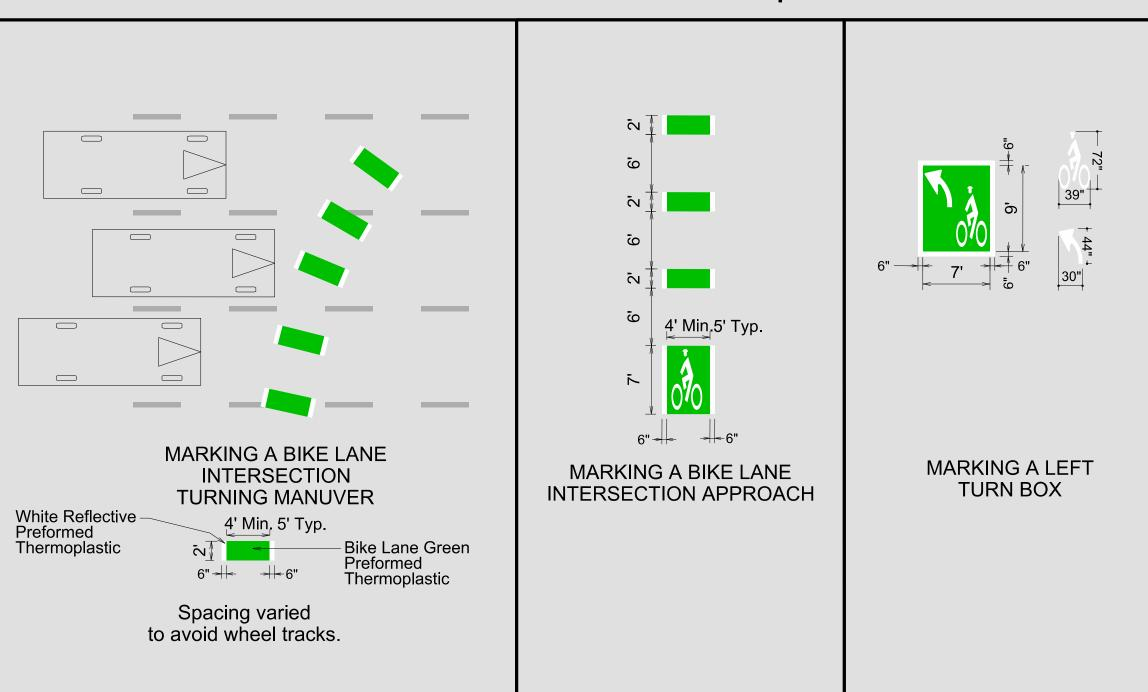


SHEET NO. GB-1

GREEN BIKE MARKINGS

DETAILS CITY OF MADISON





_

PLOT NA

REV. DATE

R. CITY OF MADISON, TRAFFIC ENG. DIV.

TRAFFIC CALMING 2019 PROJECT NO. 11877 SHEET NO. GB-2 GREEN BIKE MARKINGS W MAIN ST & PROUDFIT ST W DOTY ST & S HAMILTON ST CITY OF MADISON S S' RAIRCHILDS'A **↑** N **↑** N ST **S HAMILTON**

FILE NAME: \$\$...deslgnflle...\$\$

DATE: \$\$...plottingdate...\$\$

TRAFFIC CALMING 2019 PROJECT NO. 11877 SHEET NO. GB-3 GREEN BIKE MARKINGS WISCONSIN AVE & GORHAM ST WISCONSIN AVE & E JOHNSON ST CITY OF MADISON **↑** N **↑** N WEORHAMST WJOHNSONST WISCONSIN ALE MISCONSINALIE

FILE NAME: \$\$...designflie...\$\$
DATE: \$\$...plottingdate...\$\$

TRAFFIC CALMING 2019 PROJECT NO. 11877 SHEET NO. GB-4 GREEN BIKE MARKINGS GORHAM ST & N HAMILTON ST E JOHNSON ST & N BUTLER ST CITY OF MADISON E CORHAMST, **↑** N **↑** N STN HAMILTON

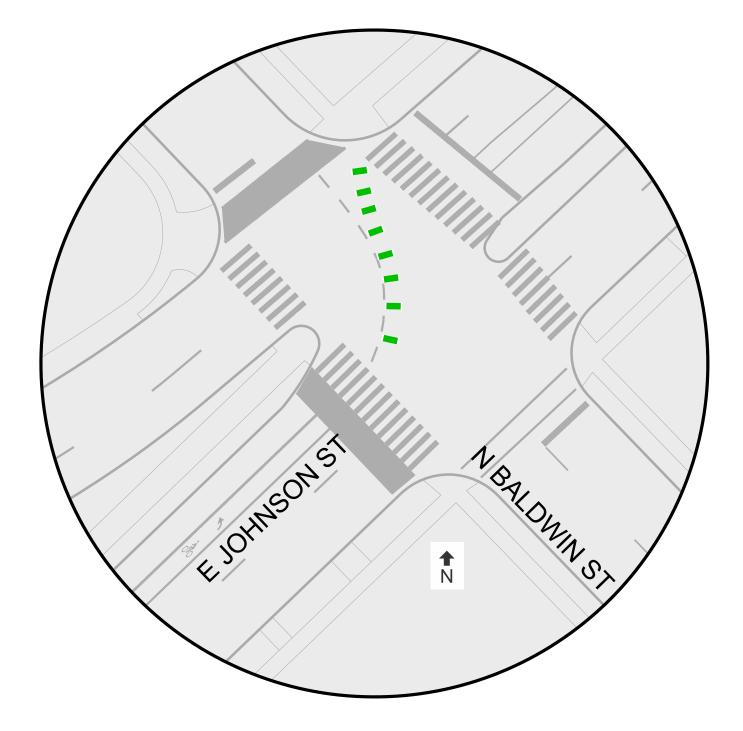
DATE: \$\$...plottlngdate...\$\$

FILE NAME: \$\$....designfile....\$\$

TRAFFIC CALMING 2019 PROJECT NO. 11877 SHEET NO. GB-5

GREEN BIKE MARKINGS

E JOHNSON ST & N BALDWIN ST CITY OF MADISON



FILE NAME: \$\$...designflie...\$\$
DATE: \$\$...plottingdate...\$\$