

55025000901

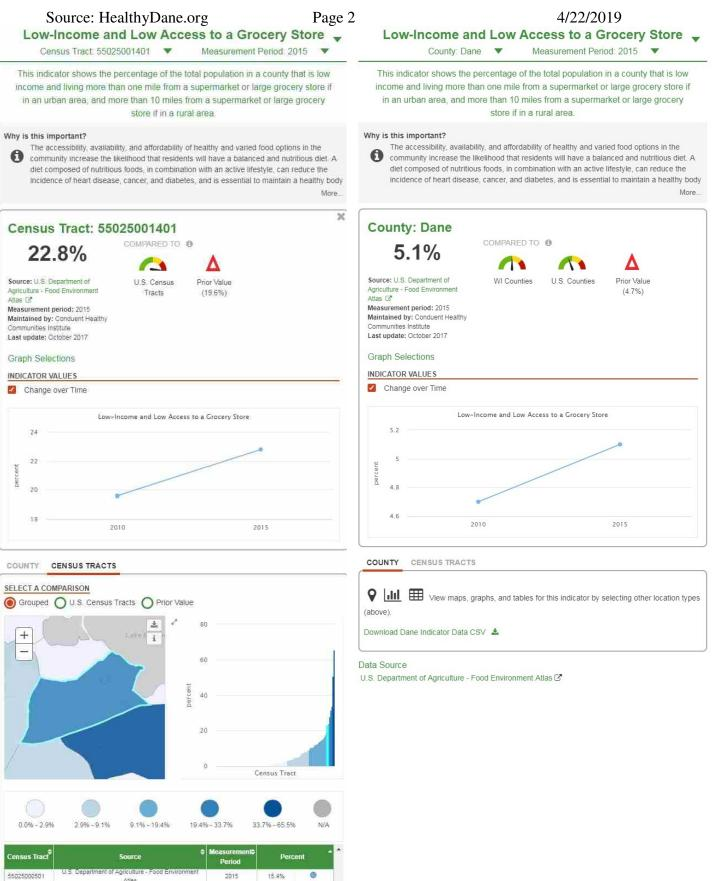
American Community Survey

2013-2017

58 3%

0

Census Place (City) 🗘	\$ Source	Measurement \$ Period	Percent	
			10.2.70	-
Mount Horeb	American Community Survey	2013-2017	45.4%	•
Belleville	American Community Survey	2013-2017	45.9%	٠
Madison	American Community Survey	2013-2017	46.8%	0

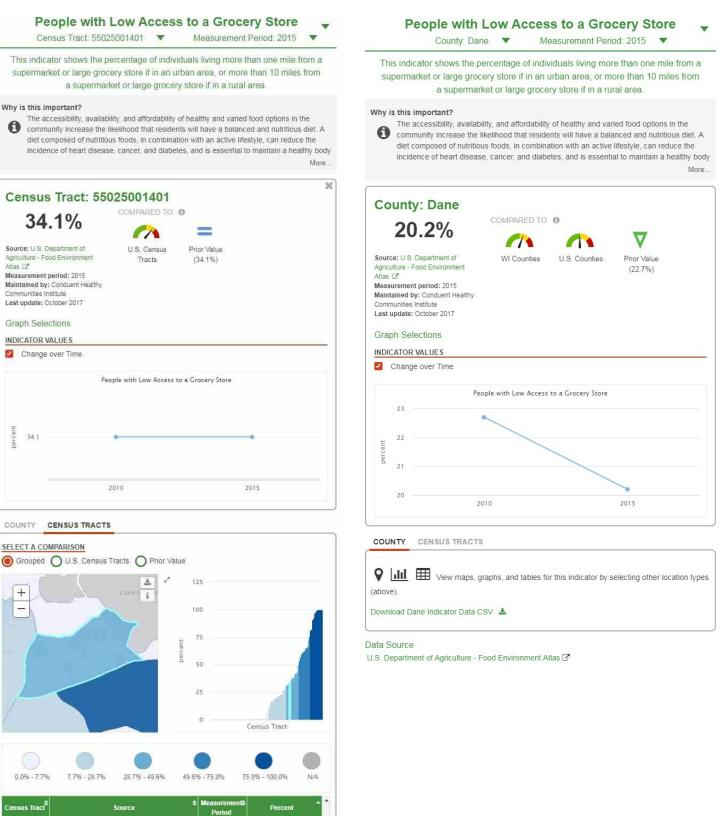


Atlas U.S. Department of Agriculture - Food Environment 55005011505 2015 15.4% 0 Atlas U.S. Department of Agriculture - Food Environment 0 55025010300 2015 17:7% Atlas U.S. Department of Agriculture - Food Environment 55025012202 2015 19.4% 0 Atias

Source: HealthyDane.org

Page 3

4/22/2019



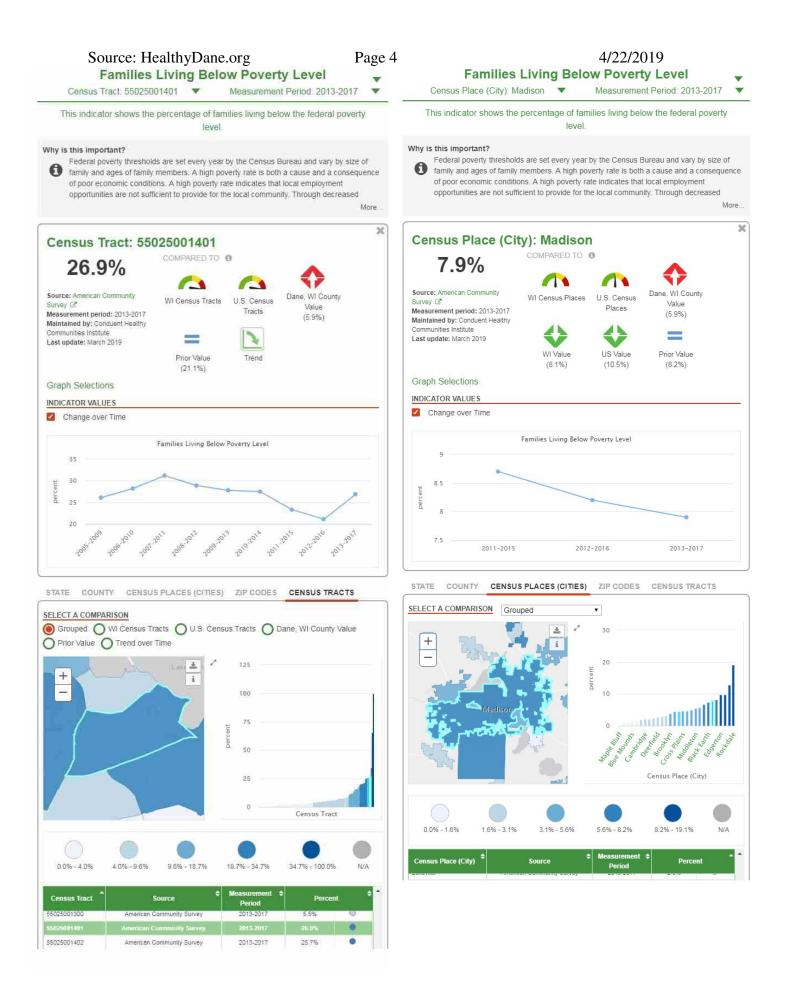
 D.0% -7.7%
 7.7% - 28.7%
 28.7% - 49.6%
 49.6% -75.8%
 75.8% - 100.0%
 N/A

 Censuls Tract
 Source
 Measurement> Period
 Percent

 55025010200
 U.S. Department of Agriculture - Food Environment Atlas
 2015
 33.4%
 0

 55025010200
 U.S. Department of Agriculture - Food Environment Atlas
 2015
 34.4%
 0

 55025010200
 U.S. Department of Agriculture - Food Environment Atlas
 2015
 34.4%
 0



Source: HealthyDane.org Households without a Vehicle

Census Tract 55025001401 🔹



4/22/2019

U.S. Census

Places

US Value

(8.8%)

Households without a Vehicle

Vehicle ownership is directly related to the ability to travel. In general, people living in a

with a car. This limits their access to essential local services such as supermarkets, post

offices doctors' offices and hospitals. Most households with above-average incomes have

household without a car make fewer than half the number of journeys compared to those

COMPARED TO

WI Census Places

WI Value

(6.9%)

Households without a Vehicle

Census Place (City): Madison

Census Place (City): Madison

Measurement Period: 2013-2017

Dane, WI County

Value

(7.8%)

-

Prior Value (11.9%)

More.

×

This indicator shows the percentage of households that do not have a vehicle. This indicator shows the percentage of households that do not have a vehicle.

Why is this important?

11.7%

Source: American Community

Measurement period: 2013-2017

Maintained by: Conduent Healthy

Communities Institute

Last update: March 2019

Graph Selections

INDICATOR VALUES

12.2

11.8

11.6

ent Der

Change over Time

Survey C

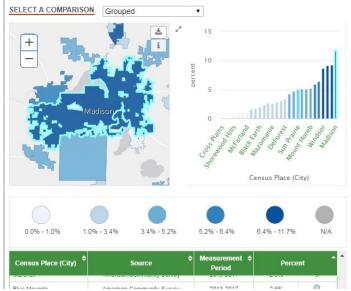
Why is this important?

Vehicle ownership is directly related to the ability to travel. In general, people living in a 0 household without a car make fewer than half the number of journeys compared to those with a car. This limits their access to essential local services such as supermarkets, post offices, doctors' offices, and hospitals. Most households with above-average incomes have More

Measurement Period: 2013-2017



2011-2015 2012-2016 2013-2017 STATE COUNTY CENSUS PLACES (CITIES) ZIP CODES CENSUS TRACTS



SELECT A COMPARISON



