MANSION HILL BOUNDARY REVIEW

MADISON, WISCONSIN



2018 Survey Report

City Project #8665-0-2017-JA 30 November 2018



MANSION HILL BOUNDARY REVIEW

PREPARED FOR: City of Madison Planning Division 125 S. Hamilton St. Madison, WI 53701 Project # 8665-0-2017-JA

PREPARED BY: Preserve, LLC 5027 N. Berkeley Blvd. Whitefish Bay, WI 53217 (+1) 262 617 1408


DONNA WEISS, Founder KATE BISSEN, Preservation Associate



IN PARTNERSHIP WITH: Danielle Euer, Principal Euer Preservation Consulting LLC 5415 N. Sheridan Rd., #504 Chicago, IL 60640

METHODOLOGY Introduction Approach Survey Boundaries Research Methods Evaluation Criteria	p. 1 p. 1 p. 1 p. 1 p. 2
DISTRICT MAPS Diagram of Overlapping Districts Mansion Hill Boundary Review Current Designations Recommendations	p. 3 p. 5 p. 7
MANSION HILL NEIGHBORHOOD HISTORICAL CONTEXT Boundaries and Borders Neighborhood History	p. 9 p. 9
MANSION HILL NEIGHBORHOOD PRESERVATI ISSUES Historic District/Landmark Designations Issue of Overlapping Districts Preservation Activity to Date Development Pressures	ON p. 15 p. 16 p. 17 p. 17
MANSION HILL SURVEY FINDINGS SUMMARY Summary of Findings Physical Characteristics Examples of Historic Fabric in the Survey Area Designation Type Identification Streamlining Communication Next Steps	p. 19 p. 19 p. 20 p. 21 p. 21 p. 22
APPENDIX A. List of Inventoried Properties B. List of Properties by Proposed Designation C. Resources D. Bibliography	p. 23 p. 25 p. 27 p. 29

Cover Image: North Pinckney Street looking west toward East Gilman Street. The house in the foreground is the Alexander McDonnell House built in 1858. The house in the background is the Van Slyke/Richardson House built in 1857. These homes, situated at the top of Mansion Hill, represent two of the most historically significant in the district.



Introduction

The City of Madison Downtown Plan (adopted in 2012) discusses the advantages of having the regulatory aspects of local historic districts coupled with the incentive aspect of National Register of Historic Places districts. Recommendation 194 in that plan states: "Work with the State Historical Society on creating National Register Historic Districts that are generally coterminous with local historic district boundaries to take advantage of State tax credits and reduce confusion." This report provides the necessary background information to begin that discussion for Mansion Hill, which has both local and National Register districts which do not align. Modifying either of these districts will require a public process before any actions are taken.

Terminology

Mansion Hill National Register of Historic Places District will be referred to herein as Mansion Hill NRHD. Mansion Hill City of Madison Local Historic District will be referred to herein as Mansion Hill LHD.

Approach

In November 2017, the City of Madison contracted Preserve, LLC to complete a reconnaissance survey of thirty-three properties which fall in either the Mansion Hill Local Historic District or the Mansion Hill National Register Historic District, but not both, and present the findings in a boundary review study. Preserve, LLC partnered with Euer Preservation Consulting LLC to execute this work. On-site research and reconnaissance work was executed from December 2017 – February 2018. The objective of the survey was to evaluate these conflicting boundaries and make recommendations about inclusion of properties in the district in which they were not currently included. The secondary objective was to evaluate whether the local and national Mansion Hill district boundaries could be made coterminous. Preserve, LLC also noted changes to the survey areas since the districts were listed, such as demolition, new construction, and significant additions.

Survey Boundaries

The survey was executed in four separate areas of the Mansion Hill neighborhood where the local and national district boundaries do not align. A fifth area crosses over into the Langdon National Register of Historic Places District and is described in 5. below.

- 1. Seventeen properties located west, east, and south of the intersection of North Henry Street and West Gilman Street
- 2. Five properties located west of the intersection of North Carroll Street and West Johnson Street
- 3. Ten properties around the intersection of East Johnson Street and North Pinckney Street
- 4. One property located at 316 North Butler Street between East Gorham Street and East Johnson Street
- 5. Twenty-one properties included in the Mansion Hill LHD are part of the Langdon Street National Register of Historic Places District

A map of the survey area is included in the District Maps section that follows.

Research Methods

Preserve, LLC used the National Register district nomination as the basis for research to ascertain the essential district character resulting in National Register of Historic Places eligibility. The team then utilized city records, including building permit files, historic preservation planning records, and the City of Madison's online assessor databases to provide additional context and direction for survey work and to confirm observations such as additions, construction type, etc. Finally, Preserve, LLC reviewed Sanborn Fire Insurance Maps and other historical atlases and maps to confirm construction dates and neighborhood development.

Treatment of Non-Contributing Buildings Forty-to-Sixty Years Old

Preserve, LLC surveyed all currently non-contributing buildings forty-to-sixty years old, recording the same data and observations as the team recorded for contributing buildings. In the thirty-two years since the original nomination was completed, cities and preservationists are reevaluating the significance and character of mid-twentieth century buildings and structures. Including buildings as recent as forty-years old ensures that the surveyed data remains useful for at least the next decade as these buildings cross the fifty-year threshold required for a building to be evaluated as historic by the National Register of Historic Places. Consideration of the character and style of these buildings is essential to providing a thorough picture of the neighborhood's development over time.

Evaluation Criteria

Many criteria were used to evaluate the ongoing significance and character of buildings, including style or form, building type, integrity, current historic designation (local and national), and key character defining features. Evaluation of integrity was determined based on three categories as described on the following page:

High Integrity

- Retains exterior features, stylistic elements, and form/massing
- Retains original windows (or replacements closely matching original material/configuration)
- No significant additions/alterations (other than ADA accessibility/code required alterations) or only additions/ alterations executed within the period of significance
- Siting/site context consistent with historic use (i.e. no large front additions or parking lots)

Moderate Integrity

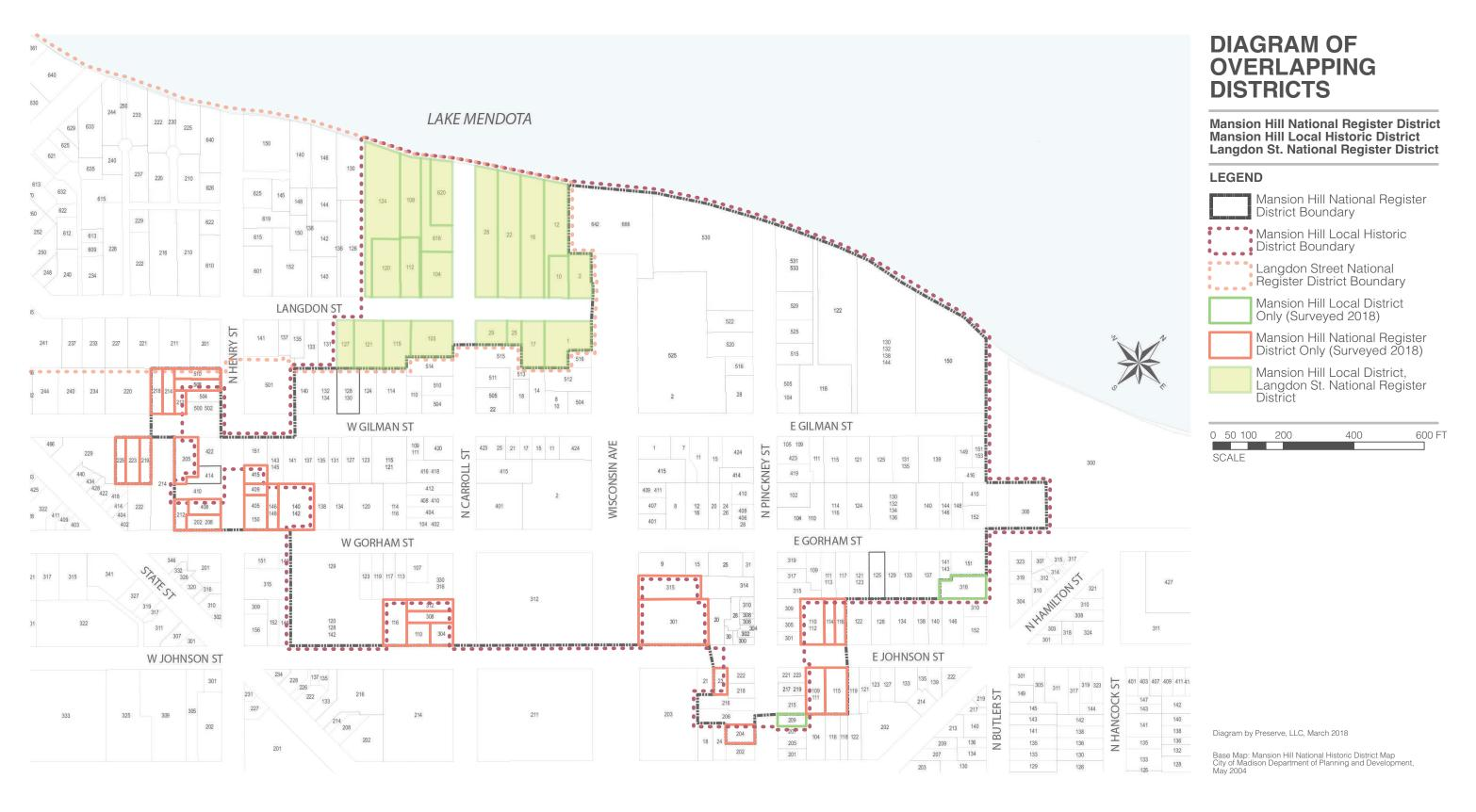
- Retains exterior features, stylistic elements, and form/massing with only moderate alterations (replacements permitted in keeping with historic style)
- Retains original windows (or replacements predominantly matching original material/configuration on at least the primary elevation(s))
- Additions/alterations executed in a sensitive way so as to not significantly alter the primary elevation(s) or executed within the period of significance
- Siting/site context consistent with historic use and predominantly intact
- Removable additions such as exterior exit stairs necessary for multi-family code compliance

No Integrity

- Significant alterations of exterior features, stylistic elements, and/or form/massing
- Enclosing or covering of historic elements in modern materials
- Replacement windows not in keeping with the style
- · Additions/alterations/reconfiguration to primary elevations
- Significant siting/site context alterations
- Demolition/modern-era construction

Buildings determined to retain high or moderate integrity are considered contributing to the historic district for the purposes of this study. Buildings which were not previously listed as contributing but were built between forty-to-sixty years ago and have high integrity are also considered contributing for the purposes of this study. Buildings which retain no integrity or that have been demolished are considered non-contributing for the purposes of this study, even if they were originally listed as contributing to the historic district(s).

FIGURE A:




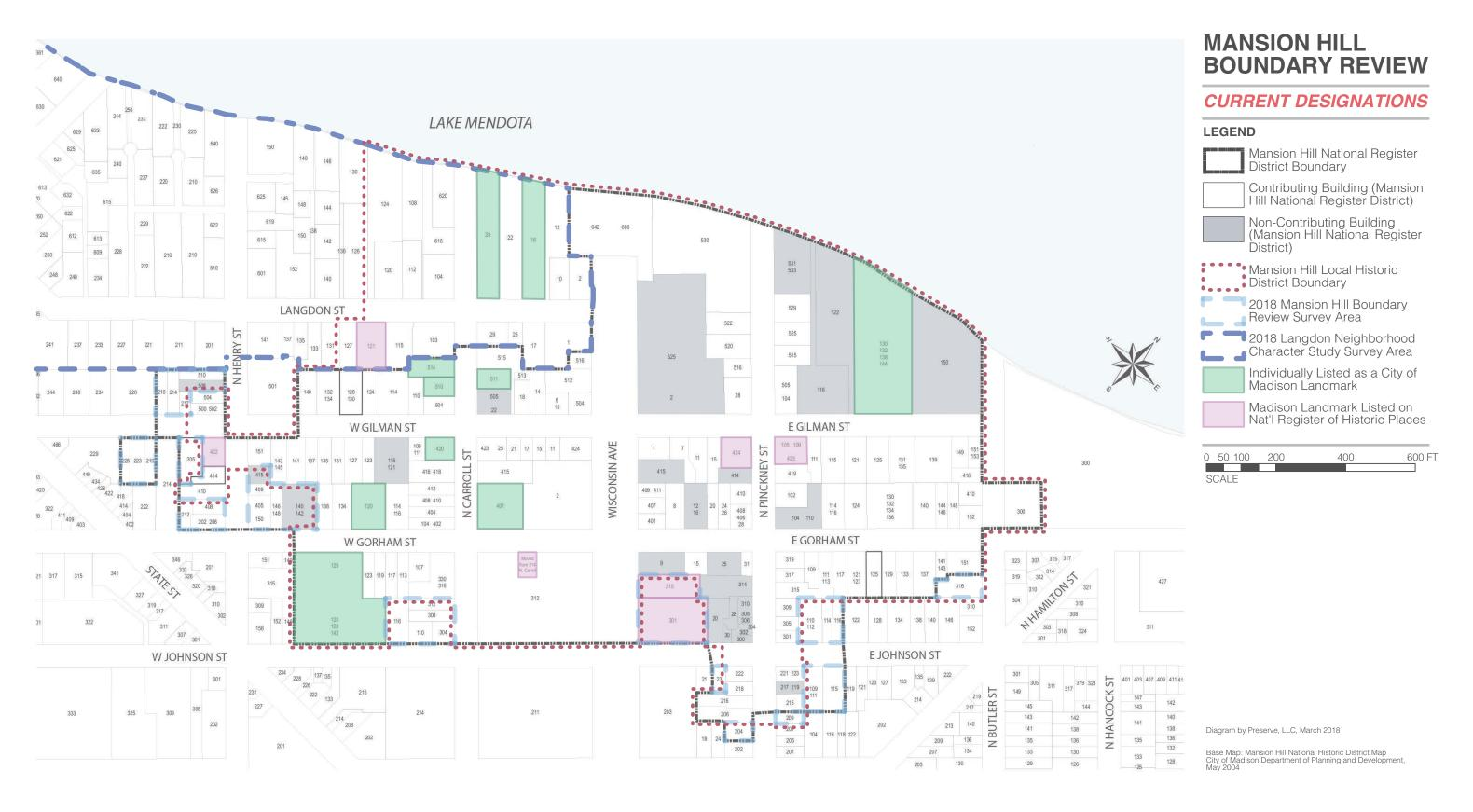


FIGURE B:




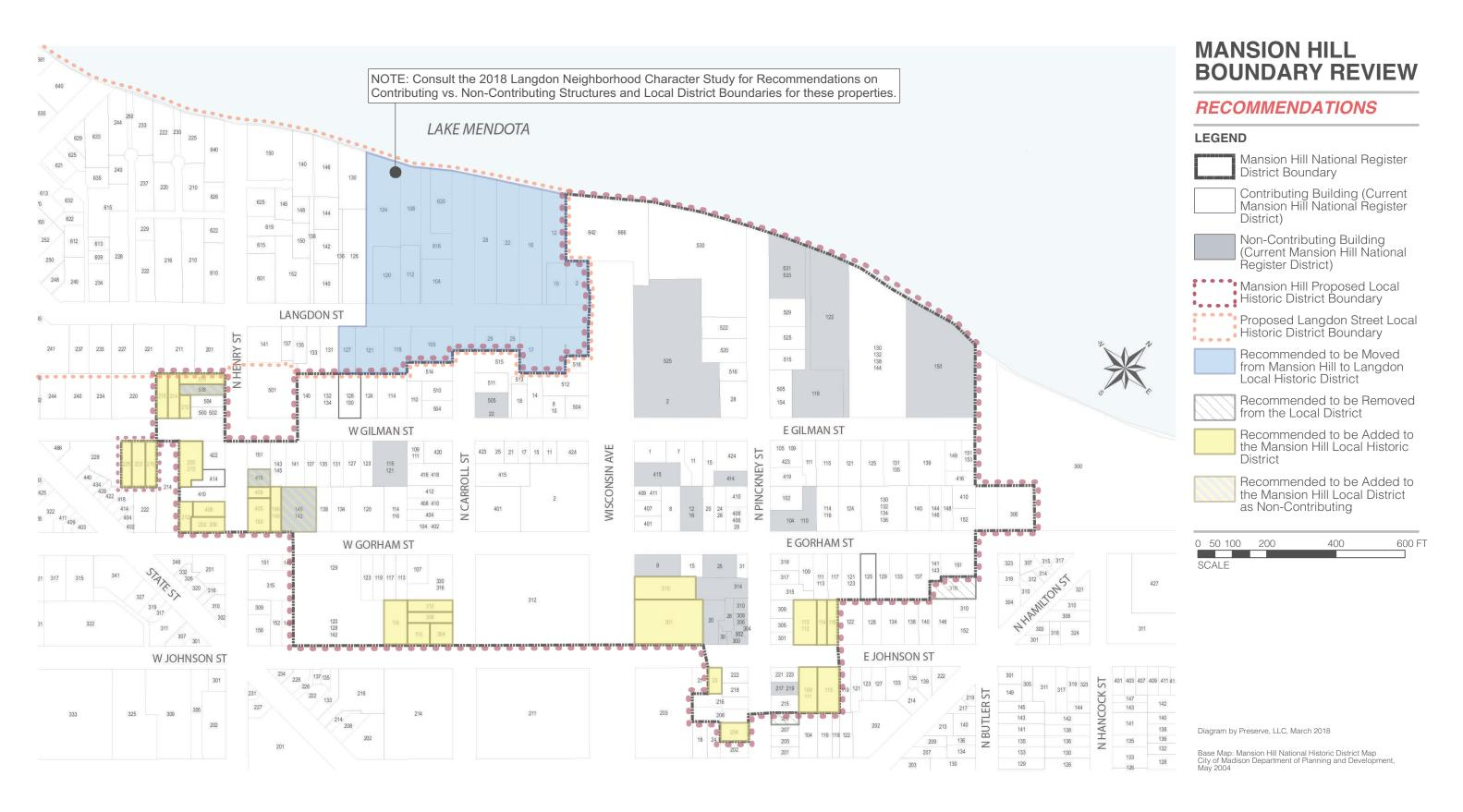


FIGURE C:








IMAGE 1: View north down N. Carroll St. from the intersection with W. Gorham Street, c. 1940. Courtesy of the Wisconsin Historical Society.

MANSION HILL NEIGHBORHOOD HISTORICAL CONTEXT

Boundaries and Borders

Refer to the District Maps on pages p. 3 through 8 for a visual description of neighborhood boundaries and borders.

Mansion Hill is located on the southeast shore of Lake Mendota. Comprising roughly fifteen city blocks, Mansion Hill is located just three blocks northeast of Capitol Square. The neighborhood is bordered by the James Madison Park neighborhood to the north, the First Settlement neighborhood to the east, and the University of Wisconsin-Madison and the State Street district to the south. Street borders meander around this district but roughly consist of West Johnson Street (southeast), West Gorham Street (south, southeast), North Butler Street (northeast), and half a block southwest of North Henry Street. Lake Mendota is the boundary at the north end of the district. The Langdon Street National Register District is the boundary at the southeast, with some exceptions to be discussed herein.

Neighborhood History

The Mansion Hill neighborhood contains the most intact concentration of high-style, architect-designed nineteenthand early twentieth-century homes in the city. These homes were designed for Madison's most prestigious business leaders, government leaders, legal minds, and University of Wisconsin faculty. Many of these families first moved to the isthmus from New York state, maintaining personal, social, familial, and business connections and creating new connections afforded by their proximity in Mansion Hill.

The Mansion Hill Historic District is located on part of James Duane Doty's original 1836 plat for Madison. The area did not begin to develop in earnest until the 1850s. The first building in Mansion Hill was constructed in 1846 for J.T. Clark (demolished). It was a frame house on a large plot surrounded by densely wooded terrain. Building took off in Mansion Hill when Levi B. Vilas, a judge, and Jeremiah T. Marston, a prominent businessman, built homes near the west side of the Mansion Hill district in 1851 (current Langdon National Historic District, both demolished). These homes set the standard for future development. Mansion Hill experienced its first construction boom between 1851 and 1880. Approximately forty homes survive from this period, including several Italianates built of locally-quarried sandstone. These early homes were built on large parcels located on the lake side of Gilman Street extending all the way to the lakeshore.

On the southeast side of Gilman Street, early homes were smaller with more modest Greek Revival and Italianate styling. Six rental houses were built during the 1870s, a precursor to the type of development that would become more common as the century progressed. Many of these modest homes were replaced by Queen Anne, Dutch Colonial Revival, and Tudor Revival homes during the late 1800s. During a second building boom lasting from 1880 to 1910, density increased with the development of new lots and the subdividing of larger parcels. Nearly eighty buildings date to this later period. Many of these homes were built for descendants of the first residents, retaining the elite flavor of the neighborhood. More rental houses were built too, mostly concentrated around West Gilman and West Gorham Streets and toward State Street.

Of the six surviving buildings of Madison's first architecture firm Donnel and Kutzbock, five lie within the Mansion Hill district. After their partnership dissolved, Kutzbock worked alone. Only one of his buildings survives, the Gates of Heaven Synagogue, moved to the Mansion Hill neighborhood in 1971 from West Washington Avenue. The firm of Claude and Starck designed eight houses in the district, the most of any architect, including several in the Prairie School and Craftsman Styles. Other notable Madison architects who worked in the district include John Nader, David R. Jones, Ferdinand Kronenberg, J.O. Gordon and Frederick Paunack, Law & Law (Law, Law and Potter), Frank Riley, and Balch and Lippert. Lawrence Monberg, based in Kenosha, designed three fine Art Moderne buildings for the Quisling family, including the Quisling Towers Apartments (1 East Gilman



IMAGE 2: Donnel and Kutzbock-designed house, 424 N Pinckney Street, 1939. Courtesy of the Wisconsin Historical Society.



IMAGE 3: First Unitarian Parsonage by Claude and Starck at 504 N. Carroll Street, 1976. Courtesy of the Wisconsin Historical Society.



IMAGE 4: White/Delaplaine Mansion/Governor's Residence at 130 East Gilman St. in 1950. Courtesy of the Wisconsin Historical Society.



IMAGE 5: Interior, Elisha Keyes House, 102 E. Gorham Street, 1897. Courtesy of the Wisconsin Historical Society.



IMAGE 6: Tenney/Stevens House, 401 N. Carroll Street, 1886. Courtesy of the Wisconsin Historical Society.



IMAGE 7: Cole/Burrows House, 406 N. Pinckney Street, 1878. Courtesy of the Wisconsin Historical Society.

Street, 1937, individually listed on the National Register), the Quisling Clinic (2 West Gorham Street, 1945), and the Edgewater Apartments and Hotel (642 Wisconsin Avenue, 1946).

The first residents were predominantly New Yorkers representing prominent families in the areas of law, politics, commerce, and the development of agricultural implements, Madison's first important manufacturing industry. The White/Delaplaine House at 130 East Gilman Street (individually listed on the National Register) served as the home of all of Wisconsin's governors from 1885, when it was occupied by Governor Jeremiah Rusk, until 1950. Rusk purchased the house in 1883 and sold it to the State in 1885. Rusk later served as U.S. Secretary of Agriculture. Elisha W. Keyes resided at 102 East Gorham Street (1853, remodeled 1871, 1889) and was a Dane County District Attorney, Madison Postmaster during a time when the post held great influence, Mayor of Madison, State Assemblyman, Regent of the University of Wisconsin, municipal judge, and leader of Wisconsin's powerful Republican party earning the nickname "Boss" Keyes. Several other prominent politicians maintained homes in the area, including Chief Deputy U.S. Marshal and State Senator Willett S. Main, (511 North Carroll Street, 1858), prohibition leaders J.B. and M.A.B. Smith (127 West Gilman Street), and State Treasurer Solomon Levitan who commissioned the Sheridan Apartments (8 East Gorham Street, 1916) and lived there until his death in 1940.

Of the legal influencers in Mansion Hill, one of the most significant was Daniel K. Tenney, a prominent lawyer and alderman. He earned a national reputation working in Chicago for a time, winning cases against insurance companies for damages from the devastating Chicago Fire of 1871. He gave a large sum for the creation of Tenney Park, the first city park with public lake access, and in doing so morphed a private, elite parks organization into the forerunner of the Madison Parks Department. His first Madison house at 401 North Carroll Street is intact. Another prominent attorney, Breese Stevens, also lived at 401 North Carroll Street (after Tenney). He served as Mayor of Madison in 1884-85, was a founding director of the First National Bank, director of the Madison Gas Light and Coke Company (Madison Gas and Electric Company), director of the agricultural implements manufacturer Fuller and Johnson, and a regent of the University of Wisconsin for many years. Orsamus Cole, a member and later Chief Justice of the Wisconsin Supreme Court for 37 years lived at 406 North

Pinckney Street (1874). Robert Bashford, co-owner of the Madison Democrat, was a Madison Mayor, and State Senator who lived at 423 North Pinckney Street. Arthur B. Braley built the house at 422 North Henry Street (1852, listed on the National Register). He was a Police Justice for Madison for more than ten years and an alderman, as well as a patron of literature. Wisconsin poet Ella Wheeler Wilcox stayed in Braley's Mansion Hill home in 1883. John Aylward built the house at 414 North Pinckney Street (1900) where the family remained until the late 1950s. He was a U.S. Attorney for the western district of Wisconsin and a director of the Madison Plow Company as well as the National Guardian Life Insurance Company of Madison. He also served as a curator for the Wisconsin State Historical Society.

Several Mansion Hill residents were founders and/or officers of prominent banks and served as insurance executives. Dane County Bank and Richardson Abstract Company owner Napoleon B. Van Slyke bought the house at 510 North Carroll Street in 1859. He was also a quartermaster at Camp Randall during the Civil War and involved in establishing Forest Hill Cemetery in 1857. Van Slyke's partners James Richardson (28 East Gilman Street) and Timothy Brown (116 East Gorham Street) also lived in the Mansion Hill neighborhood. Several individuals important to the development of First National Bank also lived in Mansion Hill, including Frederick Brown (121 East Gilman Street), Morris E. Fuller (423 North Pinckney Street), and Chauncey Williams (28 East Gilman Street).

By 1918, Madison was recognized as a regional life insurance hub, with every company in the state operating at least one Madison office. Many founders and executives of insurance companies lived in Mansion Hill, including Joseph W. Hobbins (114 West Gilman Street), his brother Harry B. Hobbins (135 West Gilman Street), Halle Steensland (315 North Carroll Street, moved to 15 West Gorham Street), Richard Nicodemus (133 East Gilman Street), Morris E. Fuller (423 North Pinckney Street), Lewis Stevens (128 West Gilman Street), and Julius T. White (130 East Gilman Street and 114 West Gilman Street). White was also a general in the Union Army during the Civil War and the brother-in-law of Madison founding father James Doty. Notable University of Wisconsin faculty also resided in Mansion Hill including Allan D. Conover (151 West Gilman Street), a partner in the architecture firm of Conover and Porter and professor of engineering, and Daniel Mead (120 West Gorham Street), a nationally recognized civil engineer and university professor.



IMAGE 8: Bashford/Fuller House, 423 N. Pinckney Street, 1870. Courtesy of the Wisconsin Historical Society.



IMAGE 9: Van Slyke/Richardson/Keenan House, 28 E Gilman St. Courtesy of the Wisconsin Historical Society.



IMAGE 10: The Quisling Towers Apartments at 1 East Gilman Street, 1940. Courtesy of the Wisconsin Historical Society.



IMAGE 11: First Church of Christ Scientist, 315 Wisconsin Avenue, 1930. Courtesy of the Wisconsin Historical Society.

Early land speculators, developers, and real estate moguls also called the area home, including George Burrows, a State Senator and realty executive who specialized in northern timber lands. He lived at 406 North Pinckney Street from 1875 until at least 1907. Between 1857 to 1867, first Dane County District Surveyor George Delaplaine lived at 130 East Gilman Street, which later served as the Governor's Mansion. William T. Fish, a contractor and founder of Fish Lumber Company (Fish Building Supply) built 510-12 North Henry Street. He also partnered with others to develop the suburban subdivisions of Wingra Park and University Heights, which became popular among wealthy residents who began to leave Mansion Hill in the early 1900s.

In 1883, agricultural implements manufacturer Morris E. Fuller (423 North Pinckney Street) and his partner John A. Johnson (312 Wisconsin Avenue, demolished), joined Samuel Higham (319 North Pinckney Street, 1887), Chauncey Williams (28 East Gilman Street), and Lansing W. Hoyt (102 East Gorham Street, 1853) to purchase the Madison Plow Company. Their enterprise soon grew into the largest and most prominent manufacturer in Madison, manufacturing plows, cultivators, corn planters, harrows, hay rakes, and transplanters and shipping them nationwide. It was one of the largest employers in the city by 1902. By 1910, the firm's M.L. Johnson gasoline engine was a major nationally-recognized product.

Between 1910 and 1950, Mansion Hill transformed from a neighborhood of prestigious addresses to the heavily student-populated neighborhood it remains today. This transformation was driven by an increase in building density and a sharp increase in student population with only female students provided with on-campus housing. Wealthy homeowners were increasingly dissatisfied with the close proximity of student fraternities, sororities, and rooming houses and moved to new more fashionable suburbs. As wealthy residents moved, their mansions were subdivided to make room for students, accelerating the trend. The ample space in the large homes was converted easily to multi-unit houses with little effect on the exteriors, helping Mansion Hill retain much of its historic character from its days as a neighborhood of Madison's most prominent citizens.

Only two owner-occupied single-family residences were built between 1910 and 1946, while twenty apartment buildings were constructed during the same period. Several of these apartment buildings were designed in the Art Moderne style. Institutional buildings were also

HISTORICAL CONTEXT

built during this later period, including the Madison Masonic Temple (301 Wisconsin Avenue, 1923-25), the First Church of Christ Scientist (315 Wisconsin Avenue, 1929), and the Quisling Clinic (2 West Gorham Street, 1945).

The Mansion Hill LHD was listed by the City of Madison in 1976 as the city's first historic district. A similar but not identical district within the Mansion Hill neighborhood was entered in the National Register of Historic Places on June 4, 1997. The local district includes two properties on the fringes of the National Register district boundaries, as well as twenty-one properties in the neighboring Langdon Street National Historic District. The following section Preservation Issues, provides further details on current Mansion Hill neighborhood historic designation types and the resulting complexities in interpretation.



IMAGE 12: The Madison Masonic Temple at 301 Wisconsin Avenue, 1926. Courtesy of the Wisconsin Historical Society.



IMAGE 13: Large-scale development marks the south edge of the district as the neighborhood transitions to the commercial neighborhood around the State Capitol.

MANSION HILL NEIGHBORHOOD PRESERVATION ISSUES

Historic District/Landmark Designations

A primary impetus of this study is conflicting district designations and subsequent enforcement of historic preservation standards as conveyed to the public.

Buildings in the Mansion Hill LHD carry multiple historic landmark designations such as:

- Fifteen buildings are individually listed as City of Madison landmarks
- Seven buildings are also individually listed on the National Register of Historic Places in addition to being individual City Landmarks
- Twenty-one Madison Mansion Hill District buildings are within the Langdon Street National Register Historic District
- Thirty-one neighborhood properties are located within the Mansion Hill NRHD but not included in the Mansion Hill LHD
- Two properties are included within the Mansion Hill LHD but not the Mansion Hill NRHD

See Figure A on page p. 3 for a diagram of multiple designations and overlaps.

These overlapping designations can cause confusion to the public resulting in a preservation public-relations issue. Individual or local district designations that apply to each property in the National District are identified in Appendix A.

City of Madison Designation (individual or contributing within a district)

The City of Madison's Historic Preservation Ordinance protects City landmarks from historically inappropriate exterior alterations. Approval is required for exterior alterations, new buildings/additions, and demolitions through the Certificate of Appropriateness (COA) process. This ordinance helps protect the character of the neighborhood as a whole and helps ensure that no harm comes to the City's historic icons.

National Register of Historic Places Designation (individual or contributing within a district)

National Register listing, individually or as part of a district, does not prevent the owner from making unsympathetic or historically inappropriate changes to the building except where the:

- Owner is a government entity wishing to demolish or otherwise alter the building
- Owner wishes to obtain tax credits for significant restoration or maintenance costs through the Historic Preservation Certification Application process (Historic Tax Credit Application)

A property where the integrity has been substantially affected by alterations or demolition may be at risk of losing its National Register listing in the event of an audit by the Wisconsin State Historic Preservation Officer, the National Park Service Technical Preservation Services, or when an owner pursues Historic Preservation Tax Credits. Properties on the National Register are also on the State of Wisconsin Register of Historic Places, oversight is in line with National Register listings. Properties on the State Register are also eligible for State historic tax credits.

Issue of Overlapping Districts

The various boundaries of local and national Historic Districts, which include different regulations and ordinances and differing standards, is confusing. The Mansion Hill Boundary Review Diagrams in the District Maps section and the list of properties in Appendix A are intended to clarify which district, and therefore regulations, apply to each property surveyed. Once the appropriate designation is determined, see Figure D below for associated guidelines.

Preservation Activity to Date

FIGURE D:

Guidelines for Complying With Historic Preservation Regulations

Historic Designation	Associated Regulation	Oversight Entity	Required Forms
Mansion Hill or Langdon National District ONLY	NPS Standards (optional)	WHS/NPS	None (unless HTC desired, then HTC Application)
Mansion Hill OR Langdon National District - AND - Mansion Hill Local District	NPS Standards (optional) AND Madison Historic Preservation Ordinance	WHS/NPS Madison Landmarks Commission	Madison COA HTC Application (if tax credits desired)
Individually Listed on the National Register	NPS Standards (optional)	WHS/NPS	None (unless HTC desired, then HTC Application)
Individually Listed as a City of Madison Landmark	Madison Historic Preservation Ordinance	Madison Landmarks Commission	Madison COA
Mansion Hill Local District ONLY	Madison Historic Preservation Ordinance	Madison Landmarks Commission	Madison COA

Resources on regulations, oversight entities, and forms are included in Appendix B.

Common Acronyms

COA: Certificate of Appropriateness form

HTC: Historic Tax Credit

NPS: National Park Service Technical Preservation Services

WHS: Wisconsin Historical Society State Historic Preservation Office

Mansion Hill Historic District Preservation Plan

This historic district preservation plan was prepared by the Madison Planning Department Historic Preservation Planner (1975).

Mansion Hill Local Historic District Ordinance

The Madison Historic Preservation Ordinance includes a section containing regulations specific to properties within the Mansion Hill LHD. This ordinance applies also to properties in this survey that are within the local historic district whether or not they are in the Mansion Hill NRHD. The current Mansion Hill Historic District ordinance affecting these twenty-one properties is located in Sec. 41.22 of the municipal code. A link to the full ordinance is included in Appendix C. Landmarks Commission

Alterations to the buildings within the Mansion Hill local historic district are subject to review by the Madison Landmarks Commission. The Commission must approve a "Certificate of Appropriateness" (COA) before alterations, new construction, or demolition can occur at these properties. Through the COA process, the commission helps retain the historic character of the neighborhood as a whole.

Downtown Historic Preservation Plan

This plan (adopted in 1998) made numerous recommendations regarding historic districts and landmarks throughout the downtown. At that time, the Task Force that created the plan did not identify any outstanding issues in Mansion Hill that required correction or study.

The Downtown Plan

The Downtown Plan (adopted in 2012) included a chapter on historic resources. Among its recommendations was to work towards having coterminous boundaries for local and National Register districts.

City of Madison Historic Preservation Plan

Madison is in the process of creating its first Historic Preservation Plan, which will identify, celebrate, and preserve places that represent Madison's collective history. As of the writing of this document, the plan has not yet been adopted by the City. The local historic district ordinance standards for the Mansion Hill local historic district, of which twenty-one properties are located in the Langdon Street National Register Historic District, will also be updated.

Historic Preservation Ordinance Revision

Madison is currently in the process of updating the standards for each of its five local historic districts, including Mansion Hill. (The general requirements were revised in 2015.)

Development Pressures

Since the first purpose-built multi-unit housing was built in the late 1800s, historic Mansion Hill properties have faced development pressure. While the size and long-term use of the buildings as multi-unit housing has protected much of their exterior features, growth will continue to encourage new development in the nearby neighborhoods such as Mansion Hill. Demand for newer units with amenities may increase pressure to demolish historic homes in favor of larger, contemporary multistory buildings. Property values along the lakefront and downtown have escalated, increasing pressure for owners to obtain the highest and best land use.

The Mansion Hill neighborhood's close proximity to University of Wisconsin's Madison campus, desirable State Street, and Capitol Square creates a positive synergy sought after by any city-center but also pressure for additional housing inventory. Balancing these pressure with maintaining the sense of place that makes Madison's neighborhoods so appealing while also addressing growth is a difficult task that requires holistic city planning that allows space for development while retaining key places of character.



IMAGE 14: View looking northwest in the Mansion Hill District from the intersection of N Carroll and West Gorham Streets.



IMAGE 15: View looking southeast on North Pinckney Street from the intersection with East Gilman Street.



IMAGE 16: Looking north in the Mansion Hill District from the intersection of N Carroll and West Gorham Streets.



IMAGE 17: Looking northwest in the Mansion Hill District from the intersection of Wisconsin Avenue and East Gilman Street.

MANSION HILL SURVEY FINDINGS SUMMARY

Summary of Findings

The contributing buildings within Mansion Hill were erected over a period of one hundred years between 1850 and 1946. The continuity of scale, materiality, form, and style within the Mansion Hill neighborhood is attributed to this period of construction and the neighborhood status as one of Madison's oldest intact residential districts. In some cases these buildings replaced earlier single-family frame or masonry homes.

The Mansion Hill NRHD and the Mansion Hill LHD have similar, but not identical, borders. Twenty-one properties within the local district are also located within the Langdon National Register Historic District and have retained a similar character to that in Mansion Hill. Only two properties within the Mansion Hill LHD are not located within a National Register district. One is a vacant lot and the other is a brick and concrete apartment building built in 1966. Thirty-one properties are located within the Mansion Hill NRHD, but not the Mansion Hill LHD. With few exceptions and recent changes, these properties also retain a similar character to that within the Mansion Hill LHD.

Physical Characteristics

Mansion Hill sits atop a ridge running northeast-southwest approximately parallel to the shore of Lake Mendota with the high point along Gilman Street. Similar to the Langdon Street Historic District to the northwest and west, Mansion Hill was the home of many of Madison's most elite residents. Langdon transformed dramatically after the turn of the twentieth century with the razing or significant remodeling of older homes and construction of rooming houses and Greek letter society houses. In contrast, Mansion Hill retained many of its nineteenth century homes, giving it a distinct character from the Langdon Street Historic District. Mansion Hill is also distinguished from the residential neighborhood to the east, which is characterized by more modest and smaller scale single family and multi-family homes.

The Mansion Hill NRHD retains the largest concentration of architect-designed nineteenth century houses in Madison. A wide variety of architectural styles characterizes the district, with a concentration of Italianate, Second Empire, and German Romanesque Revival residences. Other styles include Queen Anne, Prairie School, Period Revival, and Art Moderne. Despite the subdivision of most homes into multiple rental units, the exteriors of the homes and overall character of the district are retained with high integrity. The neighborhood also retains the largest concentration of designs by Donnel and Kutzbock, Madison's first architecture firm, as well as the work of several other noted architects and crafts people.

Most of the buildings in the district are frame or masonry, including the largest concentration of buildings constructed of locally-quarried sandstone in the city.

EXAMPLES OF HISTORIC CHARACTER IN THE SURVEY AREA



IMAGE 18: A good example of a simple Period Revival Style apartment building at 116-118 West Johnson Street.



IMAGE 20: The Hiram and Lydia Nye House at 115 East Johnson Street was converted to apartments with few exterior alterations.



IMAGE 19: A Georgian Revival apartment building at 408 North Henry Street is one of the tallest buildings in the survey area.



IMAGE 21: A colorful Queen Anne multi-family residence with a high degree of integrity at 110-112 E Johnson Street.



IMAGE 22: An example of a residential scale Queen Anne with good integrity at 225 West Gilman Street.

RECOMMENDATIONS

Designation Type Identification

Each of the thirty-three surveyed property designations was entered into a Microsoft Access database. Findings include numerous overlapping designations and borders that vary between local and national districts. A listing of each studied property with its current historic designations is located in Appendix A.

As part of this study, properties were evaluated to determine whether they are still contributing to the Mansion Hill NRHD. A listing of each studied property with proposed historic designations is located in Appendix A.

Streamlining

Non-coterminous boundaries and overlapping historic districts generate confusion and discord among property owners. During this study, the consultant team reviewed property data and found five types of historic designations within the Mansion Hill District (aforementioned). These five types of historic designations represent three differing review standards as follows:

- 1. Secretary of the Interior Standards, National Park Service (used for State and National Register individual and district listed properties)
- 2. City of Madison Historic Preservation Ordinance Subchapter 41G: Designated Historic Districts, Historic District Ordinances, 41.22 Mansion Hill Historic District
- 3. City of Madison Historic Preservation Ordinance (used for properties with individual landmark designation)

Moving forward, it will be important to coordinate all City, State, and National planning efforts such as:

- 1. Resolve overlapping historic designations by redefining the Mansion Hill LHD boundary to mirror the Mansion Hill NRHD (consult the attached Mansion Hill database for changes in contributing status)
 - a. Expand the local district boundary to mirror the National Register district
 - b. Remove local designation from the two properties that lie outside of the National Register boundary as they are non-contributing
 - i. 209 North Pinckney Street (parking lot)
 - ii. 316 North Butler Street (outside of the local period of significance 1850-1930, not architecturally significant)
- 2. Modify the Mansion Hill LHD to transfer twenty-one properties in the Langdon Street National Historic District into a new City of Madison Langdon Street Historic District
- 3. Expand the Mansion Hill LHD definition to include a new definition of contributing and non-contributing properties (such as sites within the boundary that are unbuilt parcels or outside the period of significance, refer to Images 22 and 23)
- 4. Coordinate the pending Preservation Plan with all historic designations, past studies, reports, and the Secretary of the Interior's Standards as warranted

Communication

Ensuring that all neighborhood property owners are active participants in the establishment of goals for Mansion Hill is paramount. Tools for communicating with owners and residents alike may include:



IMAGE 23: The apartment building at 316 North Butler Street is outside the period of significance for the local district.



IMAGE 24: The house at 209 North Pinckney Street was razed and is now a parking lot.

- 1. Listening sessions
- 2. Mail surveys
- 3. Neighborhood organization meetings
- 4. Stakeholder group meetings
- 5. Web-based surveys

The City of Madison website for the Planning Division Historic Preservation page should be enriched to communicate key information all in one place. Information to include should consist of:

- 1. Landmark designation nomination documents (blank forms and approved submissions)
- National Register designation nomination documents, provide a link to the National Park Service, National Register Nominations Online Records, "NPGallery Digital Asset Search" (https://npgallery.nps.gov/ NRHP)
- 3. Design guidelines (should be developed)
- 4. Historic resources (Preservation Briefs, etc.)
- Incentives such a façade grants, easements, etc.; provide a link to the Wisconsin Historical Society web page "Historic Tax Credit Resources for Income-Producing Properties and Residential Properties" (https://www.wisconsinhistory.org/Records/Article/ CS15309)
- 6. Future Planning Division study documents
- 7. Search engine of designated properties by address for ease of searching (should be developed)
- 8. COA form and instruction guide

NEXT STEPS

- Resolve overlapping historic designations by modifying the Mansion Hill LHD to mirror the Mansion Hill NRHD
- 2. Include "Contributing" and "Non-Contributing" differentiations to all district properties to allow for municipal and owner clarity on review standards for individual properties
- 3. Review recommended changes within this study to "Contributing" and "Non-Contributing" changes in status within the Mansion Hill Historic District

Note: Items 2 and 3 above require ordinance and process revisions.

Mansion Hill Boundary Review, List of Surveyed Properties City of Madison Project #8665-0-2017-JA

City of Madison Project #86						Construction			Current District	March 20, 201
Address	Parcel ID	Current Name	Building Type	Historic Name	Architect or Builder	Date	Style or Form	Individual Designation	Designation	Proposed Designation
16 N Butler Street	0709-144-0628-0	Bayshore Apartments	Apartment	Bayshore Apartments		1966	Utilitarian		Mansion Hill Local	
04 N Carroll Street	0709-144-2216-1		Multi-unit Residential	John Grinde Residence	Unknown	1895	Queen Anne		Mansion Hill NR (C)	Mansion Hill Local (C), Mansion Hill NR (C)
08 N Carroll Street	0709-144-2217-9		Multi-unit Residential	Dr. Cornelius & Elizabeth Harper Residence	Conover & Porter, Arch.; Fred Hansen, Bldr	1898	Queen Anne		Mansion Hill NR (C)	Mansion Hill Local (C), Mansion Hill NR (C)
12 N Carroll Street	0709-144-2218-7		Multi-unit Residential	Daniel S. Durrie Residence		1878, 1892- 1898 moved	Italianate		Mansion Hill NR (C)	Mansion Hill Local (C), Mansion Hill NR (C)
16 N Carroll Street	0709-144-1022-3		Apartment	Kent Hall	Miller & Waltz	1963	Contemporary		Langdon NR (NC), Mansion Hill Local	Langdon Local (NC), Langdon NR (NC)
20 N Carroll Street	0709-144-1023-1		Apartment	Carroll Hall	Reddemann	1956	Contemporary		Langdon NR (NC), Mansion Hill Local	(
05-211 W Gilman Street	0709-144-2101-4		Multi-unit Residential	Russell & Anne Chase Rental Housing	Claude & Starck	1896	Queen Anne		Mansion Hill NR (C)	Mansion Hill Local (C), Mansion Hill NR (C)
12 W Gilman Street	0709-144-2033-9		Multi-unit Residential	J.B. Parker Investment House		1892	Queen Anne		Mansion Hill NR (C)	Mansion Hill Local (C), Mansion Hill NR (C)
14 W Gilman Street	0709-144-2032-1		Multi-unit Residential	Amanda Noyes Rental House		1901	Queen Anne		Mansion Hill NR (C)	Mansion Hill Local (C), Mansion Hill NR (C)
18 W Gilman Street	0709-144-2031-3		Multi-unit Residential	H.C. Keeler Residence		1885	Italianate (Vernacular)		Mansion Hill NR (C)	Mansion Hill Local (C), Mansion Hill NR (C)
19 W Gilman Street		Addition to 223 W. Gilman				2018			Mansion Hill NR (C)	Mansion Hill Local (C), Mansion Hill NR (C)
23 W Gilman Street	0709-144-2104-8		Student Center	Joseph & Louise Pearson Residence	Edward Tough, Architect	1894	Craftsman		Mansion Hill NR (C)	Mansion Hill Local (C), Mansion Hill NR (C)
25 W Gilman Street	0709-144-2105-6		Multi-unit Residential	Hubert & Margaret Schmitz House		1898	Queen Anne		Mansion Hill NR (C)	Mansion Hill Local (C), Mansion Hill NR (C)
40-142 W Gorham Street	0709-144-1815-2		Apartment	Marks Investment Corp. Apartments		1962-1963	Contemporary		Mansion Hill NR (NC)	Mansion Hill Local (NC), Mansion Hill NR (NC)
46-148 W Gorham Street	0709-144-1814-4		Multi-unit Residential	Ferdinand Daubner House		1901	Queen Anne		Mansion Hill NR (C)	Mansion Hill Local (C), Mansion Hill NR (C)
50 W Gorham Street	0709-144-1813-6		Apartment	Vroman Apartments		1917	Georgian Revival (Vernacular)		Mansion Hill NR (C)	Mansion Hill Local (C), Mansion Hill NR (C)
02-208 W Gorham Street	0709-144-2121-2		Mixed Use: Apartment/Commercial	W.C. Edwards Apartments & Store	Balch & Lippert, Architect	1928	Georgian Revival (Vernacular)		Mansion Hill NR (C)	Mansion Hill Local (C), Mansion Hill NR (C)
12 W Gorham Street	0709-144-2120-4		Multi-Family Residential	Elizabeth and Professor Charles I. King House	Gordon & Paunack, Architect	1892	Queen Anne		Mansion Hill NR (C)	Mansion Hill Local (C), Mansion Hill NR (C)
08 N Henry Street	0709-144-2122-0		Apartment	Windsor Apartments		1911	Georgian Revival		Mansion Hill NR (C)	Mansion Hill Local (C), Mansion Hill NR (C)
09 N Henry Street	0709-144-1812-8		Single Family Residential	Vroman Estate Rental House	Gordon & Paunack	1903	American Foursquare		Mansion Hill NR (C)	Mansion Hill Local (C), Mansion Hill NR (C)
15 N Henry Street	0709-144-1811-0		Apartment	J.J. Heinrich's Apartment Building	Gausewitz	1961-1962	Contemporary Vernacular		Mansion Hill NR (NC)	Mansion Hill Local (NC), Mansion Hill NR (NC)
08 N Henry Street	0709-144-2036-3		Apartment	A.H. Petersen Apartment Building	Wisconsin Construction Co., GC	1958	Mid-Century, Vernacular		Mansion Hill NR (NC)	Mansion Hill Local (NC), Mansion Hill NR (NC)
10 N Henry Street	0709-144-2037-1		Multi-unit Residential	William T. Fish House		1888	Queen Anne		Mansion Hill NR (C)	Mansion Hill Local (C), Mansion Hill NR (C)
09-111 EJohnson Street	0709-144-1409-3		Multi-unit Residential	Victor & Mary Peck Residence		1862, 1900	Colonial Revival		Mansion Hill NR (C)	Mansion Hill Local (C), Mansion Hill NR (C)
10 W Johnson Street	0709-144-2215-3		Multi-unit Residential	Gottlieb & Elizabeth Grimm Residence/J.W. Hunt Store		1891/1927	Queen Anne/Commercial		Mansion Hill NR (C)	Mansion Hill Local (C), Mansion Hill NR (C)
10-112 E Johnson Street	0709-144-0617-3		Multi-unit Residential	Andrew C. Isaac Residence		1885	Queen Anne		Mansion Hill NR (C)	Mansion Hill Local (C), Mansion Hill NR (C)

Mansion Hill Boundary Review, List of Surveyed Properties City of Madison Project #8665-0-2017-JA

									March 20, 2018	
Address	Parcel ID	Current Name	Building Type	Historic Name	Architect or Builder	Construction Date	Style or Form	Individual Designation	Current District Designation	Proposed Designation
114 E Johnson Street	0709-144-0618-1		Multi-unit Residential	Dexter Curtis House		1888	Queen Anne		Mansion Hill NR (C)	Mansion Hill Local (C), Mansion Hill NR (C)
115 E Johnson Street	0709-144-1408-5		Multi-unit Residential	Hiram & Lydia Nye House		1857	Italianate		Mansion Hill NR ((*)	Mansion Hill Local (C), Mansion Hill NR (C)
116 EJohnson Street	0709-144-0619-9		Single Family Residential	Dexter Curtis House		1888	Queen Anne		Mansion Hill NR ((*)	Mansion Hill Local (C), Mansion Hill NR (C)
116-118 W Johnson Street	0709-144-2214-5		Apartment	Windemere Apartments	Myron Pugh	1924	Georgian Revival		Mansion Hill NR (C)	Mansion Hill Local (C), Mansion Hill NR (C)
23 E Johnson Street	0709-144-1601-5		Multi-unit Residential	John M. Bowman House		1885	Italianate (Vernacular)		Mansion Hill NR (C)	Mansion Hill Local (C), Mansion Hill NR (C)
1 Langdon Street	0709-144-1801-2	Kennedy Manor	Apartment	Kennedy Manor	Flad & Moulton	1929	Neo-Classical Revival			Langdon Local (C), Langdon NR (C)
10 Langdon Street	0709-144-0905-2		Multi-unit Residential	Charles Morgan House	Claude & Starck; Law Brothers (1925)	1900; 1925 remodel	Neo-Classical Revival		1 "	Langdon Local (C), Langdon NR (C)

24

Mansion Hill Boundary Review, Recommended Designations City of Madison Project #8665-0-2017-JA

March 20, 2018

	City of Madison Project #8665-0-2017-JA March 20, 2018							
Contributing - Man	Contributing - Mansion Hill Local Historic District							
Address	Parcel ID	Current Name	Historic Name	Current District Designation	Proposed Designation			
304 N Carroll Street	0709-144-2216-1		John Grinde Residence	Mansion Hill NR (C)	Mansion Hill Local (C), Mansion Hill NR (C)			
308 N Carroll Street	0709-144-2217-9		Dr. Cornelius & Elizabeth Harper Residence	Mansion Hill NR (C)	Mansion Hill Local (C), Mansion Hill NR (C)			
312 N Carroll Street	0709-144-2218-7		Daniel S. Durrie Residence	Mansion Hill NR (C)	Mansion Hill Local (C), Mansion Hill NR (C)			
205-211 W Gilman Street	0709-144-2101-4		Russell & Anne Chase Rental Housing	Mansion Hill NR (C)	Mansion Hill Local (C), Mansion Hill NR (C)			
212 W Gilman Street	0709-144-2033-9		J.B. Parker Investment House	Mansion Hill NR (C)	Mansion Hill Local (C), Mansion Hill NR (C)			
214 W Gilman Street	0709-144-2032-1		Amanda Noyes Rental House	Mansion Hill NR (C)	Mansion Hill Local (C), Mansion Hill NR (C)			
218 W Gilman Street	0709-144-2031-3		H.C. Keeler Residence	Mansion Hill NR (C)	Mansion Hill Local (C), Mansion Hill NR (C)			
219 W Gilman Street		Addition to 223 W. Gilman		Mansion Hill NR (C)	Mansion Hill Local (C), Mansion Hill NR (C)			
223 W Gilman Street	0709-144-2104-8		Joseph & Louise Pearson Residence	Mansion Hill NR (C)	Mansion Hill Local (C), Mansion Hill NR (C)			
225 W Gilman Street	0709-144-2105-6		Hubert & Margaret Schmitz House	Mansion Hill NR (C)	Mansion Hill Local (C), Mansion Hill NR (C)			
146-148 W Gorham Street	0709-144-1814-4		Ferdinand Daubner House	Mansion Hill NR (C)	Mansion Hill Local (C), Mansion Hill NR (C)			
150 W Gorham Street	0709-144-1813-6		Vroman Apartments	Mansion Hill NR (C)	Mansion Hill Local (C), Mansion Hill NR (C)			
202-208 W Gorham Street	0709-144-2121-2		W.C. Edwards Apartments & Store	Mansion Hill NR (C)	Mansion Hill Local (C), Mansion Hill NR (C)			
212 W Gorham Street	0709-144-2120-4		Elizabeth and Professor Charles I. King House	Mansion Hill NR (C)	Mansion Hill Local (C), Mansion Hill NR (C)			
408 N Henry Street	0709-144-2122-0		Windsor Apartments	Mansion Hill NR (C)	Mansion Hill Local (C), Mansion Hill NR (C)			
409 N Henry Street	0709-144-1812-8		Vroman Estate Rental House	Mansion Hill NR (C)	Mansion Hill Local (C), Mansion Hill NR (C)			
510 N Henry Street	0709-144-2037-1		William T. Fish House	Mansion Hill NR (C)	Mansion Hill Local (C), Mansion Hill NR (C)			
109-111 E Johnson Street	0709-144-1409-3		Victor & Mary Peck Residence	Mansion Hill NR (C)	Mansion Hill Local (C), Mansion Hill NR (C)			
110 W Johnson Street	0709-144-2215-3		Gottlieb & Elizabeth Grimm Residence/J.W. Hunt Store	Mansion Hill NR (C)	Mansion Hill Local (C), Mansion Hill NR (C)			
110-112 E Johnson Street	0709-144-0617-3		Andrew C. Isaac Residence	Mansion Hill NR (C)	Mansion Hill Local (C), Mansion Hill NR (C)			
114 E Johnson Street	0709-144-0618-1		Dexter Curtis House	Mansion Hill NR (C)	Mansion Hill Local (C), Mansion Hill NR (C)			
115 E Johnson Street	0709-144-1408-5		Hiram & Lydia Nye House	Mansion Hill NR (C)	Mansion Hill Local (C), Mansion Hill NR (C)			
116 E Johnson Street	0709-144-0619-9		Dexter Curtis House	Mansion Hill NR (C)	Mansion Hill Local (C), Mansion Hill NR (C)			
116-118 W Johnson Street	0709-144-2214-5		Windemere Apartments	Mansion Hill NR (C)	Mansion Hill Local (C), Mansion Hill NR (C)			
23 EJohnson Street	0709-144-1601-5		John M. Bowman House	Mansion Hill NR (C)	Mansion Hill Local (C), Mansion Hill NR (C)			
204 N Pinckney Street	0709-144-1610-6		The Pinckney Apartments	Mansion Hill NR (C)	Mansion Hill Local (C), Mansion Hill NR (C)			
301 Wisconsin Avenue	0709-144-1309-5		Madison Masonic Temple	Mansion Hill NR (C)	Mansion Hill Local (C), Mansion Hill NR (C)			
315 Wisconsin Avenue	0709-144-1308-7		First Church of Christ, Scientist	Mansion Hill NR (C)	Mansion Hill Local (C), Mansion Hill NR (C)			

Non-Contributing - Mansion Hill Local Historic District									
Address	Parcel ID	Current Name	Historic Name	Current District Designation	Proposed Designation				
140-142 W Gorham Street	0709-144-1815-2		Marks Investment Corp. Apartments	Mansion Hill NR (NC)	Mansion Hill Local (NC), Mansion Hill NR (NC)				
415 N Henry Street	0709-144-1811-0		J.J. Heinrich's Apartment Building	: Mansion Hill NR (NC)	Mansion Hill Local (NC), Mansion Hill NR (NC)				
508 N Henry Street	0709-144-2036-3		A.H. Petersen Apartment Building	Mansion Hill NR (NC)	Mansion Hill Local (NC), Mansion Hill NR (NC)				

Remove From District - Mansion Hill Local Historic District									
Address	Parcel ID	Current Name	Historic Name	Current District Designation	Proposed Designation				
· ·	i .	'	Bayshore Apartments	Mansion Hill Local					
209 N Pinckney Street	0709-144-1413-4			Mansion Hill Local					

Contributing - Proposed Langdon Street Local Historic District (Currently in Mansion Hill Local Historic District) **Current District** Address Parcel ID **Current Name Historic Name** Proposed Designation Designation Langdon NR (C), Mansion Langdon Local (C), 1 Langdon Street 0709-144-1801-2 Kennedy Manor Kennedy Manor Hill Local Langdon NR (C) Langdon NR (C), Mansion Langdon Local (C), 10 Langdon Street 0709-144-0905-2 Charles Morgan House Langdon NR (C) Hill Local Langdon NR (C), Mansion Langdon Local (C), 103 Langdon Street 0709-144-1101-5 Delta Gamma Sorority Delta Gamma Sorority Hill Local Langdon NR (C) Langdon Local (C), Langdon NR (C), Mansion 104 Langdon Street 0709-144-1021-5 Romanzo Bunn House Hill Local Langdon NR (C) Langdon NR (C), Mansion Langdon Local (C), 108 Langdon Street 0709-144-1020-7 Kappa Alpha Theta Sorority Acacia Fraternity House Hill Local Langdon NR (C) Langdon NR (C), Mansion Langdon Local (C), 115 Langdon Street 0709-144-1102-3 Chi Omega Sorority Chi Omega Sorority Hill Local Langdon NR (C) Langdon NR (C), Mansion Langdon Local (C), 12 Langdon Street 0709-144-0904-4 Delta Tau Delta Alpha Xi Delta Sorority House Hill Local Langdon NR (C) Langdon NR (C), Mansion Langdon Local (C), 120 Langdon Street 0709-144-1018-2 Delta Delta Delta Sorority J.E. Mosely House Hill Local Langdon NR (C) Langdon NR (C), Mansion Langdon Local (C), 121 Langdon Street 0709-144-1103-1 John J. Suhr House Hill Local Langdon NR (C) Langdon NR (C), Mansion Langdon Local (C), 124 Langdon Street 0709-144-1017-4 Kappa Sigma Fraternity Kappa Sigma Fraternitv Hill Local Langdon NR (C) Langdon NR (C), Mansion Langdon Local (C), 127 Langdon Street 0709-144-1104-9 Alexander & Emma Main House Hill Local Langdon NR (C) Langdon NR (C), Mansion Langdon Local (C), 0709-144-0903-6 Phi Gamma Delta Phi Gamma Delta 16 Langdon Street Hill Local Langdon NR (C) Langdon Local (C), Langdon NR (C), Mansion 2 Langdon Street 0709-144-0906-0 Cassin Hayes House Hill Local Langdon NR (C) Langdon NR (C), Mansion Langdon Local (C), 25 Langdon Street 0709-144-0803-8 Society Hill Condo Kate Sarles House Hill Local Langdon NR (C) Langdon NR (C), Mansion Langdon Local (C), 28 Langdon Street 0709-144-0901-0 Alpha Phi Chapter House Frank G. & Mary G. Brown House Hill Local Langdon NR (C) Langdon NR (C), Mansion Langdon Local (C), 29 Langdon Street 0709-144-0804-6 Lake Towne Apartments John E. & Olive Davies House

Non-Contributing - Proposed Langdon Street Historic District (Currently in Mansion Hill Local Historic District)								
Address	Parcel ID	Current Name	Historic Name	Current District Designation	Proposed Designation			
616 N Carroll Street	0709-144-1022-3		Kent Hall	Langdon NR (NC), Mansion Hill Local	Langdon Local (NC), Langdon NR (NC)			
620 N Carroll Street	0709-144-1023-1		Carroll Hall	Langdon NR (NC), Mansion Hill Local	Langdon Local (NC), Langdon NR (NC)			
112 Langdon Street	0709-144-1019-0			Langdon NR (NC), Mansion Hill Local	Langdon Local (NC), Langdon NR (NC)			
17 Langdon Street	0709-144-0802-0			Langdon NR (NC), Mansion Hill Local	Langdon Local (NC), Langdon NR (NC)			
22 Langdon Street	0709-144-0902-8	Lake Towne Apartments		Langdon NR (NC), Mansion Hill Local	Langdon Local (NC), Langdon NR (NC)			

Hill Local

Langdon NR (C)

RESOURCES

City of Madison Applications and Forms for Landmarks and Construction in Historic Districts

Information on processes for filing COA's, Demolitions, Variances, and the Landmark Nomination Process. https://www.cityofmadison.com/development-services-center/land-development/private-property/landmarks-construction-in-historic

City of Madison Historic Preservation Ordinance

The Historic Preservation Ordinance guides all work on properties listed in the Mansion Hill Historic District. Madison Code of Ordinances: https://library.municode.com/wi/madison/codes/code_of_ordinances Mansion Hill Ordinance: https://www.cityofmadison.com/dpced/planning/documents/Mansion_Hill_Ord.pdf

Madison Hill Historic District National Register Nomination

Original nominating document submitted, including history of most properties in the district, overall historical context for the district, and information on architects, architectural styles, and important residents. https://npgallery.nps.gov/NRHP/AssetDetail?assetID=5c8ca92e-c9b0-4ce1-95ef-23bbd2ff6f57

National Park Service Technical Preservation Services Preservation Briefs

The National Park Service, Technical Preservation Services has provided a series of Preservation Briefs outlining best practices for repair, rehabilitation, preservation, and restoration work. These briefs are valuable tools in executing work on historic structures and can also be used to educate and evaluate contractors for repair, rehabilitation, and restoration work.

https://www.nps.gov/tps/how-to-preserve/briefs.htm

Wisconsin Historical Society Historic Tax Credit Resources


The Wisconsin Historical Society provides numerous resources to begin evaluating a property for Historic Tax Credit eligibility for private residential and commercial income-producing properties, as well as forms and instructions for submitting Historic Tax Credit applications. Note, Historic Tax Credits are complicated, partnership with a Historic Preservation Consultant is recommended.

https://www.wisconsinhistory.org/Records/Article/CS15309

Wisconsin Historical Society Survey Manual

The Wisconsin Historical Society regularly updates a Survey Manual to guide all reconnaissance and intensive survey work. This manual was used to ensure implementation of proper criteria and processes throughout the study. The Manual also provides key information for cities and neighborhood groups on determining what types of surveys are needed, identifying goals of surveys, and establishing proper survey boundaries and criteria.

https://www.wisconsinhistory.org/pdfs/hp/consultants/survey-manual/HPR-survey-manual.pdf



BIBLIOGRAPHY

"The Historic Preservation Plan." City of Madison Department of Planning, Community & Economic Development. https://www.cityofmadison.com/dpced/planning/the-historic-preservation-plan/1761/>. Accessed February 27, 2018.

"Insurance Maps of Madison, 1902." New York: Sanborn Map Company, 1902.

"Insurance Maps of Madison Including Suburbs, 1908." New York: Sanborn Map Company, 1908.

Longstreet, Richard. *The Buildings of Main Street, A Guide to American Commercial Architecture.* Walnut Creek, CA: AltaMira Press, 2000.

"Madison, Wisconsin, 1885." New York: Sanborn Map and Publishing Co. Ltd., 1885.

"Madison, Wisconsin, 1892." New York: Sanborn-Perris Map Co., 1892.

National Register of Historic Places. "Mansion Hill Historic District." Madison, Dane County, Wisconsin. National Register # 97000552, June 4, 1997.

Poppeliers, John C., S. Allen Chambers, Jr., and Nancy B. Schwartz. What Style Is It? New York City: John Wiley & Sons, Inc., 1983.

Whiffen, Marcus. American Architecture Since 1780, A Guide to the Styles. Cambridge, MA: MIT Press, 1992.

Preservation and Research Contacts

Wisconsin Historical Society Archives, 816 State Street, Madison, WI 53706, t: 608-264-6460 www.wisconsinhistory.org

Madison Historic Preservation Planning, 125 S. Hamilton Street, Madison, WI 53701, t: 608-266-6552 https://www.cityofmadison.com/dpced/planning/historic-preservation-planning/1589



 $\ensuremath{\mathsf{IMAGE}}$ 25: Looking north from the intersection of North Carroll and West Gorham Streets.

