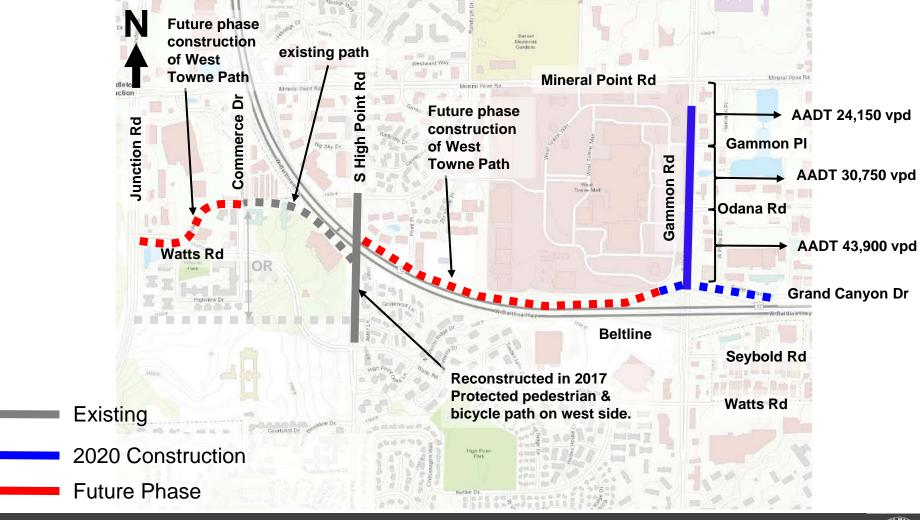
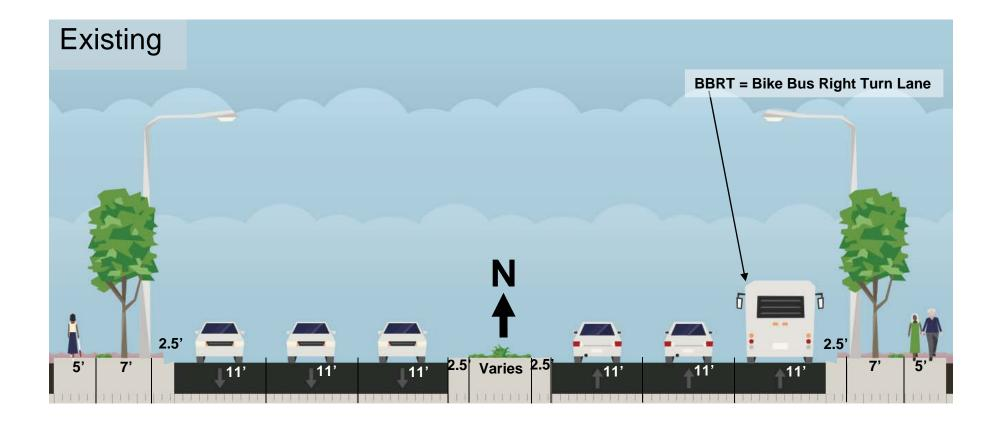


### **Project Location & Limits**





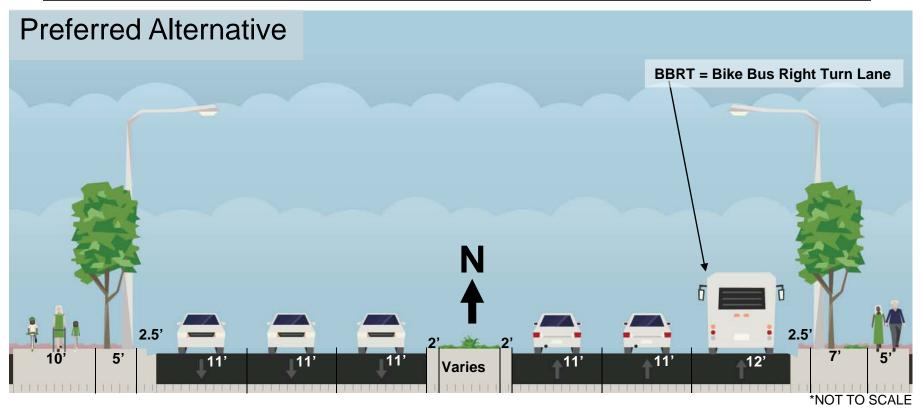
## **Gammon Rd – Typical Section**



\*NOT TO SCALE



## **Gammon Rd – Typical Section**

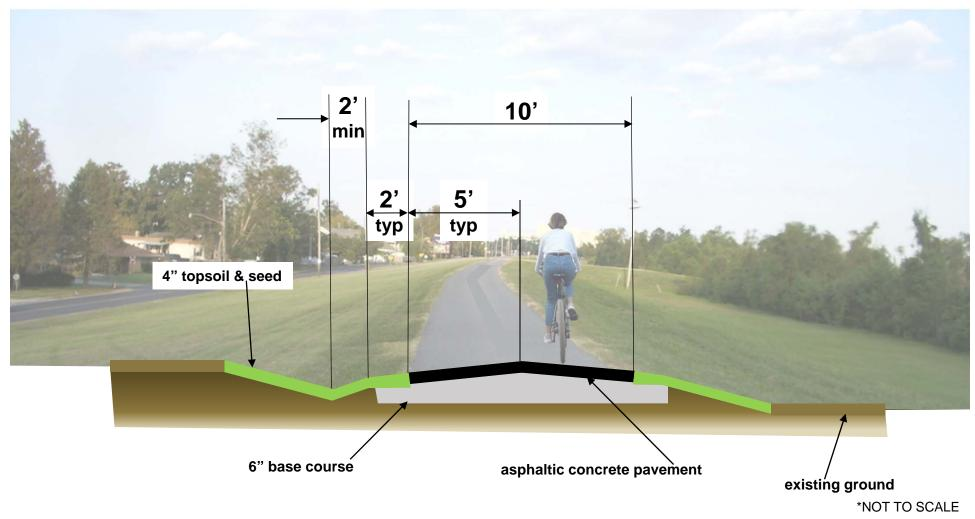


It provides a protected pedestrian and bicycle facility on a high volume urban roadway

It maintains terrace width to accommodate landscaping and street lighting while avoiding need for R/W acquisition

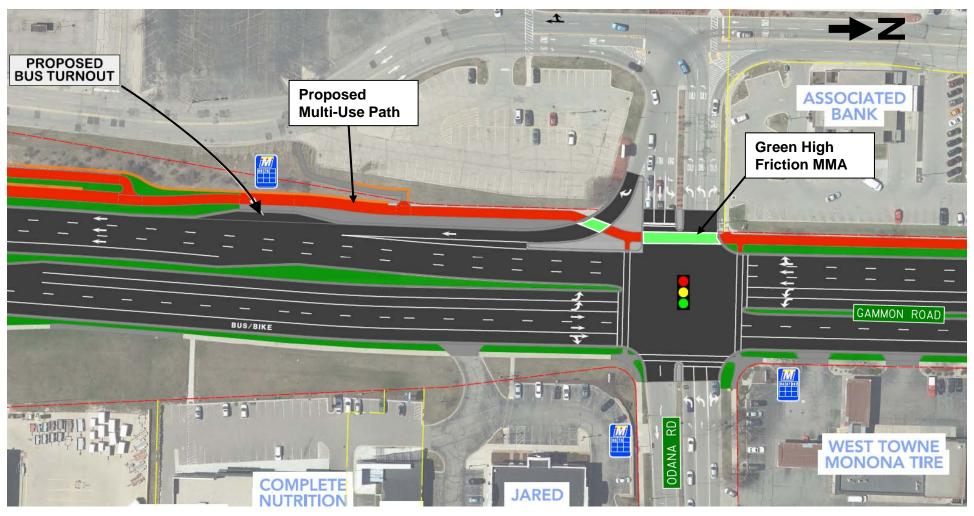


# West Towne Path – Typical Section



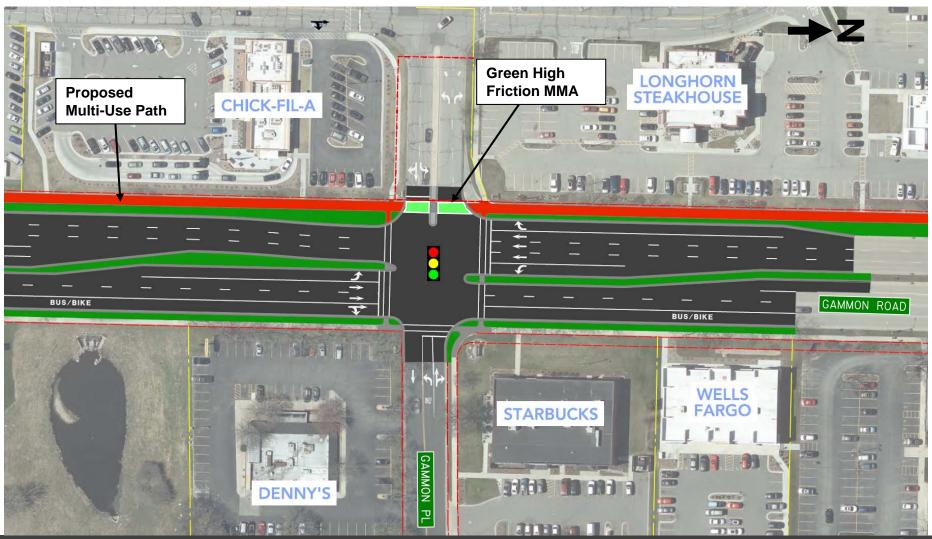
**Beltline Ramps** PROPOSED BUS TURNOUT GAMMON ROAD BUS/BIKE PROPOSED PEDESTRIAN UNDERPASS COMPLETE **U-HAUL MOVING** & STORAGE OF **MATTRESS** 

#### **Odana Road**

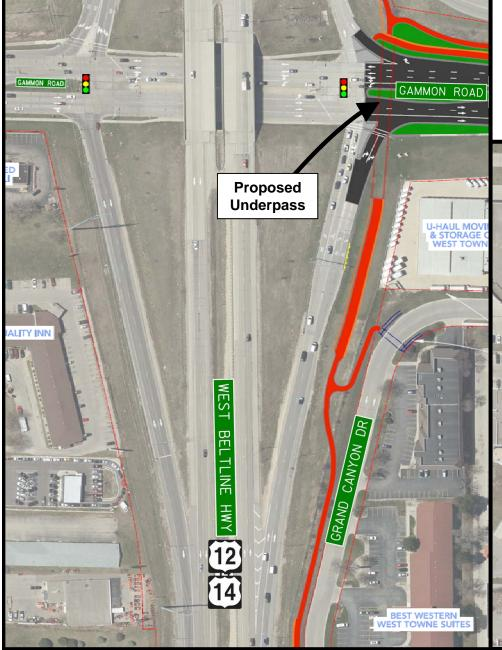




#### **Gammon Place**







#### **West Towne Path**





# Questions?

