
Neighborhood Traffic Management Program (NTMP)





Tom MohrCity Traffic Engineering Division







Neighborhood Traffic Management Program

- History
 - Established in 1997
 - Growing complaints of neighborhood speeding
 - Uses "active" devices instead of "passive" devices
 - "Permanent Police"







NTMP Devices

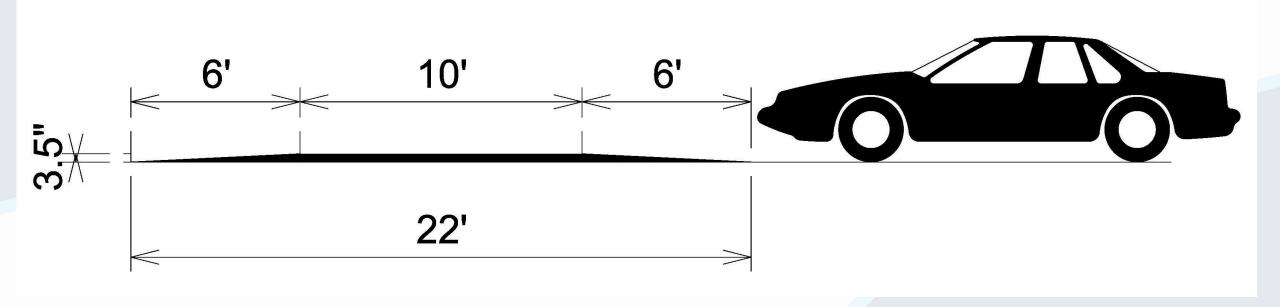
- Speed Humps
 - Slows traffic along a street
 - 300' spacing
 - Consider bus routes and emergency vehicle routes
- Traffic Circles
 - Slows traffic at an intersection
 - Allow bus turning movements







Speed Hump

















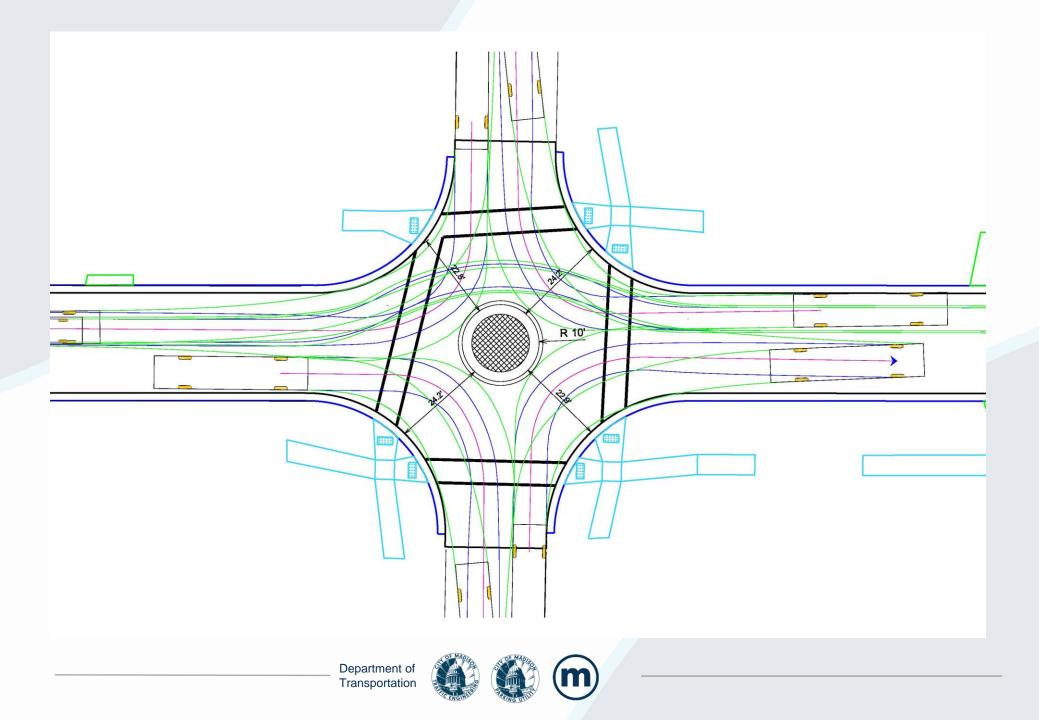
Traffic Circle











Neighborhood Traffic Management Program

- Steps
 - 1. Resident contacts Traffic Engineering
 - 2. Approval of Fire and Metro Transit
 - 3. Petition of Residents to Initiate Study
 - 4. Traffic Study—hose counts
 - 5. Ranking (30 points needed)
 - 6. Approval by Transportation Commission
 - 7. Final Survey of Residents (60% approval)
 - 8. Construction







Ranking System

- Volume
- Speed—percent over 30 mph
- Crashes—3 year history
- Schools—within ¼ mile
- School Walk Routes
- Parks—within ¼ mile
- Bike Routes
- Neighborhood Resource Team referral
- Time on List

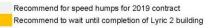






CITY OF MADISON NEIGHBORHOOD TRAFFIC MANAGEMENT PROGRAM (NTMP) 2019 NTMP Candidate Locations

			Points Criteria								Points Assignment								
						Ped	School		Prev. 3yr		% Over	Prev. 3 yr		Ped	School		Years		
Candidate				% Over	School	Gen.	Walk	Bike	Crashes	AWT	PSL	Crashes	School	Gen.	Walk	Bike	on	Total	
Street	Year of Study	Location	AWT	PSL+5	Area	Area	Route	Route	per block	/100	/3	per block	Area	Area	Route	Route	List	Points	
700 E Mifflin St	2018	Blount to Livingston	1,863	8.85	No	Yes	Yes	Yes	1.0	18.63	2.95	5.00	0	5	5	5	0	41.6	
Lake Point Drive	2018	Hoboken to Garden View Ct	2,469	3.77	No	Yes	No	No	1.5	24.69	1.26	7.50	0	5	0	0	0	38.4	
1000 E Mifflin 9-18	2018	Brearly to Ingersoll	1,607	4.66	Yes	Yes	Yes	Yes	0.0	16.07	1.55	0.00	5	5	5	5	0	37.6	
800 E Dayton St	2018	Livingston to Paterson	712	4.72	Yes	Yes	Yes	No	2.0	7.12	1.57	10.00	5	5	5	0	0	33.7	
Browning Rd	2017	Sherman to Dryden	446	25.30	Yes	Yes+	No	No	1.0	4.46	8.43	5.00	5	10	0	0	0	32.9	
1300 Spaight St	2018	Baldwin to Dickinson	1,236	7.38	Yes	Yes	Yes	No	0.5	12.36	2.46	2.50	5	5	5	0	0	32.3	
Dolphin Dr	2018	Manchester to Urich	781	11.92	Yes	Yes+	No	No	1.0	7.81	3.97	5.00	5	10	0	0	0	31.8	
North Star Dr	2018	Copernicus to Aries	1,000	27.16	No	Yes+	No	No	0.5	10.00	9.05	2.50	0	10	0	0	0	31.6	
Lone Oak Ln	2017	Weatherstone to Silkwood	1,204	7.89	Yes	Yes	Yes	No	0.0	12.04	2.63	0.00	5	5	5	0	0	29.7	
1400 Rutledge	2018	Dickinson to Rogers	884	1.41	Yes	Yes	Yes	No	1.0	8.84	0.47	5.00	5	5	5	0	0	29.3	
Lewon Dr	2016	Raymond to Black Oak Dr	689	7.20	Yes	Yes	Yes	No	0.5	6.89	2.40	2.50	5	5	5	0	2	28.8	
Bryan St	2016	Milwaukee St to Fair Oaks	564	6.99	No	Yes+	Yes	No	0.7	5.64	2.33	3.33	0	10	5	0	2	28.3	
Monterey Dr	2016	Trailsway to Wyldewood Dr	478	10.47	No	Yes+	No	No	1.3	4.78	3.49	6.25	0	10	0	0	2	26.5	
Gregory St	2015	Sheldon to Commonwealth	866	0.99	Yes	Yes	Yes	No	0.0	8.66	0.33	0.00	5	5	5	0	2	26.0	
Rieder Rd (35mph PSL)	2018	Old Gate to Portage	2,421	3.84	No	No	No	No	0.0	24.21	1.28	0.00	0	0	0	0	0	25.5	
1800 S Thompson	2018	Buckeye to Rustic Ridge	1,843	5.52	No	Yes	No	No	0.0	18.43	1.84	0.00	0	5	0	0	0	25.3	
Hillcrest Dr	2015	Sunset to Owen	1,216	3.00	No	No	Yes	No	1.0	12.16	1.00	5.00	0	0	5	0	2	25.2	
Windom Way	2017	Elka to Dryden	1,695	6.00	No	No	No	No	1.0	16.95	2.00	5.00	0	0	0	0	0	24.0	
Ziegler Rd	2016	Nakoosa Trl to Conlin St	782	4.73	No	Yes	No	No	1.5	7.82	1.58	7.50	0	5	0	0	2	23.9	
Sawmill Rd	2017	Darien Dr to N Woodmont Cir	736	32.74	No	Yes	No	No	0.0	7.36	10.91	0.00	0	5	0	0	0	23.3	
Toepfer Ave	2018	Meyer to Winnemac	550	7.66	Yes	Yes	Yes	No	0.0	5.50	2.55	0.00	5	5	5	0	0	23.1	
Dorsett Dr	2015	Whitney Way to Gilbert Street	217	26.50	Yes	Yes	No	No	0.0	2.17	8.83	0.00	5	5	0	0	2	23.0	
Chamberlain Ave	2016	Franklin Av Farley Av.	753	2.40	Yes	Yes	No	No	0.5	7.53	0.80	2.50	5	5	0	0	2	22.8	
2000 E Mifflin St	2017	Second St to Third St	518	6.60	Yes	Yes	Yes	No	0.0	5.18	2.20	0.00	5	5	5	0	0	22.4	
Longmeadow Rd	2017	7310 Longmeadow	830	22.05	No	Yes	No	No	0.0	8.30	7.35	0.00	0	5	0	0	0	20.7	
Lake Mendota Drive	2017	Minocqua Crest to Spring Harbor Dr	980	2.20	No	Yes	No	Yes	0.0	9.80	0.73	0.00	0	5	0	5	0	20.5	
Elka Ln weekend	2017	Ruskin St to Huxley St	269	2.50	No	No	No	No	2.3	2.69	0.83	11.50	5	0	0	0	0	20.0	
Allis Ave	2016	Shaffer to Spaanem	479	0.35	No	Yes	Yes	No	0.5	4.79	0.12	2.50	0	5	5	0	2	19.4	
Dryden Dr	2017	Browning Rd to Thackeray Rd	847	2.80	No	Yes	Yes	No	0.0	8.47	0.93	0.00	0	5	5	0	0	19.4	
N Blount	2018	Dayton to Mifflin	1,426	0.00	No	Yes	No	No	0.0	14.26	0.00	0.00	0	5	0	0	0	19.3	



Resident Survey

- 1 vote per residence + 1 vote for owner
- Apartments—1 vote per unit
- 60% approval required of returned surveys







Questions/Comments







2019 Proposed Projects






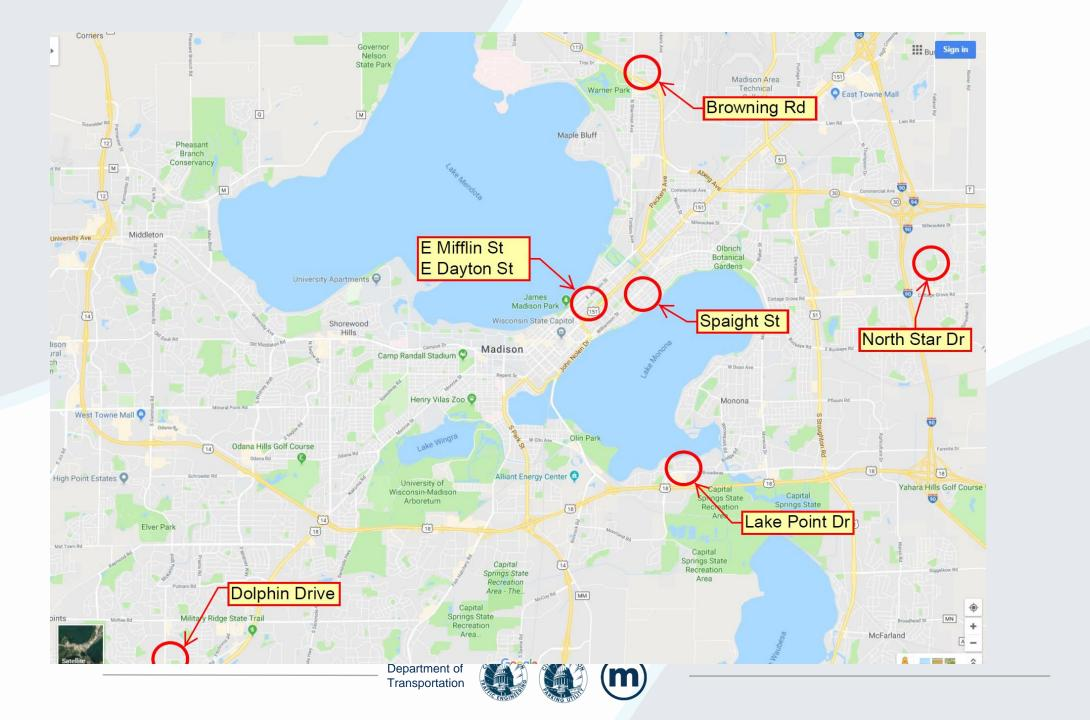




CITY OF MADISON NEIGHBORHOOD TRAFFIC MANAGEMENT PROGRAM (NTMP) 2019 NTMP Candidate Locations

			Points Criteria								Points Assignment								
						Ped	School		Prev. 3yr		% Over	Prev. 3 yr		Ped	School		Years		
Candidate				% Over	School	Gen.	Walk	Bike	Crashes	AWT	PSL	Crashes	School	Gen.	Walk	Bike	on	Total	
Street	Year of Study	Location	AWT	PSL+5	Area	Area	Route	Route	per block	/100	/3	per block	Area	Area	Route	Route	List	Points	
700 E Mifflin St	2018	Blount to Livingston	1,863	8.85	No	Yes	Yes	Yes	1.0	18.63	2.95	5.00	0	5	5	5	0	41.6	
Lake Point Drive	2018	Hoboken to Garden View Ct	2,469	3.77	No	Yes	No	No	1.5	24.69	1.26	7.50	0	5	0	0	0	38.4	
1000 E Mifflin 9-18	2018	Brearly to Ingersoll	1,607	4.66	Yes	Yes	Yes	Yes	0.0	16.07	1.55	0.00	5	5	5	5	0	37.6	
800 E Dayton St	2018	Livingston to Paterson	712	4.72	Yes	Yes	Yes	No	2.0	7.12	1.57	10.00	5	5	5	0	0	33.7	
Browning Rd	2017	Sherman to Dryden	446	25.30	Yes	Yes+	No	No	1.0	4.46	8.43	5.00	5	10	0	0	0	32.9	
1300 Spaight St	2018	Baldwin to Dickinson	1,236	7.38	Yes	Yes	Yes	No	0.5	12.36	2.46	2.50	5	5	5	0	0	32.3	
Dolphin Dr	2018	Manchester to Urich	781	11.92	Yes	Yes+	No	No	1.0	7.81	3.97	5.00	5	10	0	0	0	31.8	
North Star Dr	2018	Copernicus to Aries	1,000	27.16	No	Yes+	No	No	0.5	10.00	9.05	2.50	0	10	0	0	0	31.6	
Lone Oak Ln	2017	Weatherstone to Silkwood	1,204	7.89	Yes	Yes	Yes	No	0.0	12.04	2.63	0.00	5	5	5	0	0	29.7	
1400 Rutledge	2018	Dickinson to Rogers	884	1.41	Yes	Yes	Yes	No	1.0	8.84	0.47	5.00	5	5	5	0	0	29.3	
Lewon Dr	2016	Raymond to Black Oak Dr	689	7.20	Yes	Yes	Yes	No	0.5	6.89	2.40	2.50	5	5	5	0	2	28.8	
Bryan St	2016	Milwaukee St to Fair Oaks	564	6.99	No	Yes+	Yes	No	0.7	5.64	2.33	3.33	0	10	5	0	2	28.3	
Monterey Dr	2016	Trailsway to Wyldewood Dr	478	10.47	No	Yes+	No	No	1.3	4.78	3.49	6.25	0	10	0	0	2	26.5	
Gregory St	2015	Sheldon to Commonwealth	866	0.99	Yes	Yes	Yes	No	0.0	8.66	0.33	0.00	5	5	5	0	2	26.0	
Rieder Rd (35mph PSL)	2018	Old Gate to Portage	2,421	3.84	No	No	No	No	0.0	24.21	1.28	0.00	0	0	0	0	0	25.5	
1800 S Thompson	2018	Buckeye to Rustic Ridge	1,843	5.52	No	Yes	No	No	0.0	18.43	1.84	0.00	0	5	0	0	0	25.3	
Hillcrest Dr	2015	Sunset to Owen	1,216	3.00	No	No	Yes	No	1.0	12.16	1.00	5.00	0	0	5	0	2	25.2	
Windom Way	2017	Elka to Dryden	1,695	6.00	No	No	No	No	1.0	16.95	2.00	5.00	0	0	0	0	0	24.0	
Ziegler Rd	2016	Nakoosa Trl to Conlin St	782	4.73	No	Yes	No	No	1.5	7.82	1.58	7.50	0	5	0	0	2	23.9	
Sawmill Rd	2017	Darien Dr to N Woodmont Cir	736	32.74	No	Yes	No	No	0.0	7.36	10.91	0.00	0	5	0	0	0	23.3	
Toepfer Ave	2018	Meyer to Winnemac	550	7.66	Yes	Yes	Yes	No	0.0	5.50	2.55	0.00	5	5	5	0	0	23.1	
Dorsett Dr	2015	Whitney Way to Gilbert Street	217	26.50	Yes	Yes	No	No	0.0	2.17	8.83	0.00	5	5	0	0	2	23.0	
Chamberlain Ave	2016	Franklin Av Farley Av.	753	2.40	Yes	Yes	No	No	0.5	7.53	0.80	2.50	5	5	0	0	2	22.8	
2000 E Mifflin St	2017	Second St to Third St	518	6.60	Yes	Yes	Yes	No	0.0	5.18	2.20	0.00	5	5	5	0	0	22.4	
Longmeadow Rd	2017	7310 Longmeadow	830	22.05	No	Yes	No	No	0.0	8.30	7.35	0.00	0	5	0	0	0	20.7	
Lake Mendota Drive	2017	Minocqua Crest to Spring Harbor Dr	980	2.20	No	Yes	No	Yes	0.0	9.80	0.73	0.00	0	5	0	5	0	20.5	
Elka Ln weekend	2017	Ruskin St to Huxley St	269	2.50	No	No	No	No	2.3	2.69	0.83	11.50	5	0	0	0	0	20.0	
Allis Ave	2016	Shaffer to Spaanem	479	0.35	No	Yes	Yes	No	0.5	4.79	0.12	2.50	0	5	5	0	2	19.4	
Dryden Dr	2017	Browning Rd to Thackeray Rd	847	2.80	No	Yes	Yes	No	0.0	8.47	0.93	0.00	0	5	5	0	0	19.4	
N Blount	2018	Dayton to Mifflin	1,426	0.00	No	Yes	No	No	0.0	14.26	0.00	0.00	0	5	0	0	0	19.3	





FAIRHAVEN RD

FAIRHAVEN RD

Speed Humps--Specific Streets.pdf - Adobe Acrobat

