

OSCAR MAYER AREA

STRATEGIC ASSESSMENT REPORT

DRAFT 18.OCT.18 (80% DRAFT)



ACKNOWLEDGEMENTS

City of Madison Mayor, Officials, and Administrators

- Paul Soglin, Mayor
- Natalie Erdman, Director of Planning & Community & Economic Development
- Heather Stouder, Director of Planning Division
- Matthew Mikolajewski, Director of Economic Development Division

Project Staff

- William Fruhling, Planning Division
- Tom Otto, Economic Development Division
- Lauren Heiser-Ertel, Office of the Director

Oscar Mayer Strategic Assessment Committee

- Satya Rhodes-Conway, Chair
- Ken Opin, Vice-Chair
- Larry Palm, District 12 Alderperson
- Rebecca Kemble, District 18 Alderperson
- Steve King, District 7 Alderperson
- Maurice Sheppard
- Syed (John) Abbas
- Renee Walk
- Douglas Leikness
- Chandra Miller Fienen
- Annette M. Gelbach
- Gary Wolter
- Paul Jadin

Consultant Team

Vandewalle & Associates

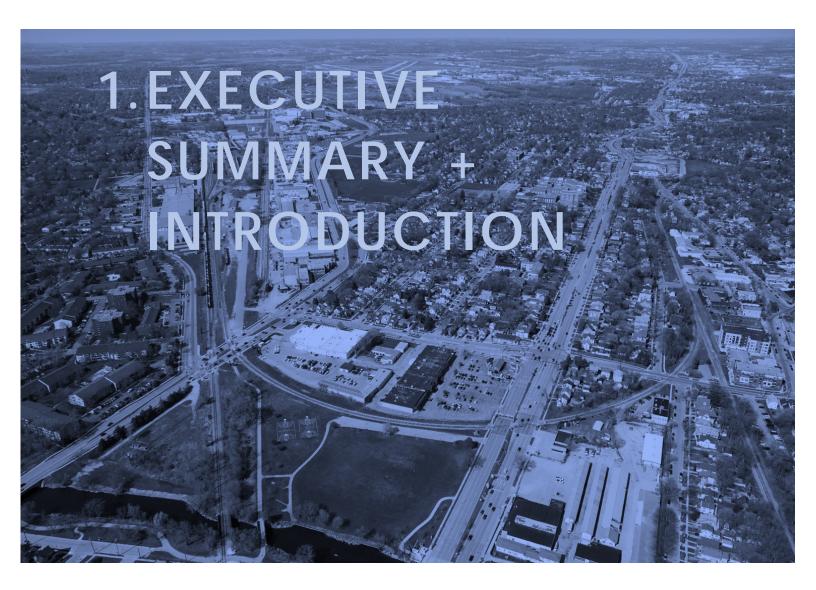
- Rob Gottschalk, Principal Planner Economic Development
- Lupita Alvarez, Assistant Planner
- Scott Harrington, Principal Planner Redevelopment
- Elona Bartnick, Associate Designer
- Mara Redding, Assistant Designer
- Nema Hadi, Assistant Designer
- Susan Hansen, Marketing Communications Creative Director
- Nicole Anderson, Project Assistant & Communications Specialist

EQT by Design, LLC

• Annette Miller, CEO/Founder

TABLE OF CONTENTS

1.	EXECUTIVE SUMMARY + INTRODUCTION		
2.	PLANNING PROCESS	8	
	COMMUNITY ENGAGEMENT		
	PLANNING TOPICS		
3.	ASSET AND OPPORTUNITY ANALYSIS	16	
4.	. VISION AND REDEVELOPMENT OBJECTIVES		
5.	RECOMMENDATIONS + NEXT STEPS	32	
6.	APPENDICES	37	
	APPENDIX 1: PLANS AND ORDINANCES		
	APPENDIX 2: EQUITABLE DEVELOPMENT RESOURCES		
	APPENDIX 3: ADOPTING RESOLUTION		



EXECUTIVE SUMMARY

The Oscar Mayer Strategic Assessment Committee, after 10 meetings, hearing from multiple stakeholders, and a variety of opportunities for public input, recommends the following vision and objectives for the former Oscar Mayer area:

Vision: Physically and economically woven into the diverse surrounding neighborhoods, the transit-oriented, employment centered, mixed-use district is now an inclusive gathering hub of the Northside. The corridor has leveraged its unmatched infrastructure capacity and location between the airport and downtown to rise as a regional economic hub for the local community and its future residents

Objectives:

- 1. Target a high density of living wage jobs.
- 2. Maintain housing affordability and minimize displacement.
- 3. Leverage the corridor's existing infrastructure and building stock.

- 4. Ensure economic recovery boosts diversity in ownership and local businesses.
- 5. Integrate a welcoming district that serves all ages and diverse cultures.
- 6. Equip the North/East side's next generation with skills to meet emerging opportunities.
- 7. Create an integrated and connected multimodal transportation system.
- 8. Deploy sustainable technologies, improve stormwater, and preserve environmental assets.
- 9. Form an identifiable and authentic mixed-use district.
- 10. Proactively utilize city financial resources and statutory powers to optimize tax base growth and achieve the vision.

In addition, the Committee recommends a boundary for the upcoming Special Area Plan process, as shown in red on the following map.

Finally, the Committee has outlined a list of recommendations designed to ensure that the objectives listed above are acted on. These include

(key recommendations highlighted in the resolution will be inserted here upon drafting of the resolution) ABERG AVI

ABERG AVI

COMMRCAL AVE

COMMRCAL

SPECIAL AREA PLAN BOUNDARY

INTRODUCTION

Oscar Mayer has been located on Madison's Northside for 97 years as a food production and headquarters facility. At its peak, Oscar Mayer employed approximately 4,000 people at this location and 1,000 people at the time its closing was announced in November 2015. Oscar Mayer's owner, Kraft Heinz, vacated the 72-acre site in July 2017, and in October 2017 executed an agreement with the Reich Brothers Holdings, LLC to purchase the property. Reich Brothers Holdings, LLC subsequently partnered with Rabin Worldwide to liquidate the facility's assets and repurpose/redevelop the property. The closing of the Oscar Mayer plant created challenges – it is a large site that threatened to sit vacant – but also opportunities. Repositioning this site and the surrounding area will have a significant impact on the future of the nearby neighborhoods, the city, and the region. To make the most of these opportunities, the City has embarked in a two-phase planning process:

- Phase 1 Strategic Assessment Report: Given its historic importance to the community, the City felt that it was necessary to take a "big picture" look at the planning area to understand its role within the region and the ways in which its redevelopment can most effectively contribute to the well-being of the community. Phase 1 (this report) explores a variety of opportunities and sets forth a direction to guide Phase 2 and other actions to strategically position the planning area for the future.
- Phase 2 Special Area Plan: This phase will build on the Strategic Assessment by taking a
 more detailed look at the site and surrounding properties and focus on topics such as land use
 and zoning, urban design, multimodal transportation connections, etc. The Special Area Plan,
 in particular, will guide future decisions about subdivisions, zoning, infrastructure investment
 and timing, and other considerations relevant to the reuse and redevelopment of the site and
 surrounding area.

In October 2017, Mayor Soglin appointed, and Common Council approved, the 13-member Oscar Mayer Strategic Assessment Committee to oversee a public process for the preparation of this report, specifically including:

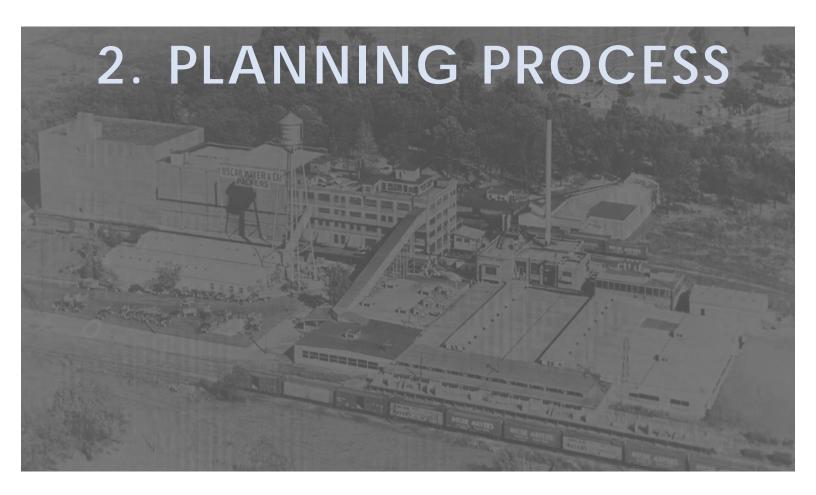
- A full and detailed description of the site and surrounding area
- The area's current role and potential future impact in the region's economy
- The recommended boundary for the Special Area Plan and identification of the properties that need future study and consideration
- Objectives for the area's long-term redevelopment, including desired outcomes
- The use of the City's Racial Equity Social Justice Tool to assess the impacts of the area's redevelopment
- Consideration of transportation linkages and infrastructure needs
- Recommendation regarding natural resources and green space that should be considered as part of the Special Area Plan

At the Committee's first meeting, Mayor Soglin emphasized the importance of the existing infrastructure, and that living wage jobs should be a priority.

The Committee started by learning about a variety of topics so they had a grounding in issues likely to arise during the process. The consultant team then provided an asset and opportunities analysis to provide additional information to help the Committee understand the potential in the planning area in terms of

existing conditions and trends. Public input provided additional dimension to the analysis. With this solid foundation, the Committee worked to establish a vision, redevelopment objectives, and recommendations.

The Committee worked with staff from the City's Planning and Economic Development Divisions, other City agencies, and a consultant team of Vandewalle and Associates and EQT by Design to develop this report.



OVERVIEW

As described in the Introduction, the Oscar Mayer Strategic Assessment Committee was established by the Mayor and Common Council to take a "big picture" look at the existing situation and future opportunities for the Oscar Mayer area. The Committee began meeting in November 2017 and met 10 times over the course of a year. The planning process started by learning about various important topics (outlined below) that would be covered in the planning process. The Committee then heard from the consultant team on existing conditions and trends at the neighborhood, city, and regional levels. Next, the consultant team presented a list of potential opportunities that they saw for the future of the planning area given their analysis. Informed by this work, the Committee established a set of redevelopment objectives, and evaluated them using the City's Racial Equity and Social Justice tool to consider their equity aspects. The Committee also developed a boundary map for the Special Area Plan. Finally, the Committee developed a set of recommendations for next steps to achieve these objectives.

This report is phase 1 of the overall planning process. Upon its adoption, a more detailed plan (known as a "Special Area Plan") will be developed to continue this effort and look at the area in more detail. This Special Area Plan is expected to begin in early 2019. The Strategic Assessment Report also includes recommendations to advance other objectives that will not be included in the Special Area Plan.

PUBLIC ENGAGEMENT

Community input was an important component of this first phase of the planning process, providing unique perspectives on "big picture" opportunities and concerns. In addition to establishing a project website and dedicated email address, all meetings of the Advisory Committee were open to the public and Madison City Channel recorded video of the presentations on the Planning Topics (described below) for posting on the City's website.

Prior to commencing the Strategic Assessment process, a grassroots community group - OSCAR - was formed in late 2016 in response to Kraft Heinz's announcement that it was ceasing operations at the Oscar Mayer plant. Acknowledging the sheer magnitude of the property and the potential impact that new uses might have on the surrounding neighborhoods, this group of neighbors began meeting to share information and discuss hopes and concerns. Over the course of 2017, the OSCAR group conducted one community survey and two public forums in an attempt to capture the wants and needs of neighbors interested in the outcome of the site. The group shared their findings with the Advisory Committee early in the process.

The Strategic Assessment process sought to continue this community dialog with the understanding that a more robust engagement effort will be integrated into phase 2 of the planning effort (the Special Area Plan). The two notable aspects of the community engagement approach employed in this process included a Northside community engagement effort and a public open house as described below.

NORTHSIDE CONSTITUENT ENGAGEMENT

EQT by Design, LLC developed a public engagement process to give voice to the diverse constituency of the City of Madison and to diverse voices specific to the Northside of Madison. The key findings presented are the results of seven focus group sessions with attendance of almost 60 individuals who offered 400+comments between the months of May and June of 2018.

Overall, as an audience of racially, culturally, and linguistically diverse individuals they expressed a need for meaningful growth and change in their community. In addition, they expressed a need to be a part of the whole decision making process that impacts where they live, how they work, and how they enjoy life with their families. They want to see decisions reflect their ideas. They want solutions that demonstrate that they belong, are welcomed, and that recognize their ability to thrive and be self-reliant, and their role in making the Northside and the city of Madison is a great place for everyone!

KEY FINDINGS:

- Transportation: transit improvements are needed for work commutes and travel within, and outside of the Northside.
- Employment: work opportunities that develop, teach, train, and grow talent while also offering wages that support families, reduce the need to work multiple jobs, and allow self-reliance and quality of life are needed.
- Youth engagement of youth with programs, opportunities, and spaces that build up their mental, emotional, and physical sense of self and sense of community, reduces their isolation, and community fear of youth.

Individuals expressed skepticism about the process or outcome; an awareness of development pressure; a feeling of isolation or unrepresentation; a fear of lost opportunity; and a desire to have a stake in the process.


When thinking about community impact, these groups expressed a strong desire for spaces that are welcoming to everyone; high impact daily life solutions (jobs, transportation & youth); ideation around economic empowerment; a walkable and welcoming community-centric cultural hub; and leverage nearby amenities like the public market and airport.

PUBLIC OPEN HOUSE

An Oscar Mayer Strategic Assessment Public Open House was held August 2, 2018. The community was invited to learn more about the Committee's efforts and to provide input on "big picture" opportunities and concerns for the Oscar Mayer site and surrounding area. The open house was set up around numerous topics with information tables hosted by Committee members, City staff, and the consultant team. Over 290 comments were collected from the 50+ attendees.

Overall, attendees recognized the importance of the site and the opportunity to be a hub that transforms the area with employment, business development, and new amenities. Open House input emphasized the importance of guiding this development for the benefit of the community by providing quality living wage jobs, improving connections to neighborhoods, and minimizing displacement. It is also important to note that the greatest fear has been that the site would remain vacant and unused.





KEY FINDINGS:

Community

- Quality living wage jobs with benefits
- Equity focus
- Green & sustainable businesses
- Beautification
- Mix of housing opportunities
- Prevent gentrification & displacement

Working & Business

- Economic driver & employment center
- Mixed-use & diversity of users
- Like Hilldale but for moderate incomes
- Hub (employment, social, transportation)

Things To Do & Greenspace

- More public gathering spaces
- More shopping & dining
- More events, festivals, things to do
- Augment parks & parks programming
- Protect wetlands & natural habitat

Moving Around

- Multi-modal transportation hub
- Improved bus service
- Improved connections to neighborhood

PLANNING TOPICS

In order to understand the challenges and opportunities for this area and to ensure that a full range of issues were covered in the process, the Committee spent several meetings learning and discussing a range of topics expected to be relevant during the planning process.

LAND USE, DESIGN, & DEVELOPMENT PROCESS

Heather Stouder and Bill Fruhling from the City's Planning Division provided background on the City's Comprehensive Plan, the Northport-Sherman-Warner Park Neighborhood Plan, Emerson East-Eken Park-Yahara Neighborhood Plan, Zoning Ordinance, Urban Design District 4, and other information relevant to policies, ordinances, and processes that guide development in the area. Appendix 1 includes key maps from this presentation.

Adopted plans in the area generally call for a combination of industrial, employment and mixed-use development. Neighborhood plans provide more detail on how these broad categories would more specifically be applied, including transitioning the northwest quadrant of the planning area from an auto dependent environment to one that is more pedestrian, transit and bicycle oriented. The Committee was also interested in drawing on the concepts for the Hartmeyer land and the Packers streetscape included in the neighborhood plans. The Committee also discussed how to build on the existing food system assets in the area.

The Committee discussed how to apply the 'Economy and Opportunity' section of the Imagine Madison comprehensive plan, and was particularly interested in incorporating the priorities of the resident panels - living wage jobs, closing gaps in educational opportunity, workforce training, and supporting small businesses, especially those owned by People of Color.

Zoning and other ordinances and policies that guide development are generally consistent with the recommendations in the adopted plans. Zoning is the primary tool that regulates land use and the City often has limited abilities to influence development projects that are permitted in the zoning districts in which the sites are located. Urban Design District 4 extends along Packers Avenue and is an ordinance designed to enhance the appearance of buildings along the primary corridor connecting the airport to the Downtown. Urban Design Commission approval is required for most development along this corridor.

One of the greatest opportunities the City has to implement its adopted plans is when a proposed project requires some type of discretionary approval (such as a rezoning or conditional use) or is seeking some type of City assistance (such as TIF funding). In these cases, the City has more leverage to ensure that the recommendations of these plans are accomplished. Examples of such recommendations may include the redevelopment objectives of this report, and the housing, transportation, economic development recommendations of the Comprehensive Plan, neighborhood plans, and other adopted plans and policies of the City.

RACIAL EQUITY & SOCIAL JUSTICE

Torianna Pettaway, the City's Equity Coordinator, conducted a workshop with the Committee on the City's Racial Equity / Social Justice Initiative (RESJI). The City has made a commitment to establish racial equity and social justice as core principles in all decisions, policies and functions of the City of Madison. The OMSAC was the first City committee to receive training on identifying and understanding bias, power, and privilege in order to be more inclusive in their decision-making process. This training provoked questions like: How is racial equity

incorporated into the development process? How can we use the RESJI tool on the TIF process? Should developers who want TIF be required to have a racial equity plan?

The resolution adopted by the Common Council that established the Committee included as part of its charge to: "use of the City's Racial Equity Social Justice Tool to assess the impacts of the area's redevelopment." The RESJI tool established by the City was used to evaluate the redevelopment objectives. The results of that analysis can be found on the City's website (www.cityofmadison.com/civil-rights/programs/racial-equity-social-justice-initiative/city-projects-using-resji-tools)

ECONOMIC DEVELOPMENT & TIF

Committee member and President of the Madison Region Economic Partnership (MadREP) Paul Jadin shared data on economic development trends and opportunities in the region and opportunities for the future of the study area. Dan Kennelly and Dan Rolfs of the City's Economic Development Division provided an overview of Connect Madison, the City's adopted Economic Development Strategy, and of the City's Tax Increment Finance (TIF) program.

Paul Jadin described MadREP's strategies for developing the region's economy by building on the area's existing assets and resources with goals of job creation and business growth. They provide potential businesses with a picture of the area in terms of workforce, quality of life, and key industries. They also provide information and resources regarding the region's business climate, including incentives, infrastructure, and potential sites that are available for companies looking to move or expand their businesses.

Connect Madison includes strategies to support Madison's growing population and increasingly diverse workforce by providing support to businesses, targeting specific areas of the city for redevelopment, focusing on transportation improvements, and investing in the future workforce by aligning job programs for adults and students with growing industries in the area. The 'development zone' concept seems particularly relevant to this area.

TIF staff advised the Committee to develop recommendations for what is important for the site(s) and the community and to consider how much value that will generate, then to balance that with the resources necessary to accomplish those goals. A TIF project plan describing the proposed expenditures must be approved when a TIF district is established and should include improvements that the City wants to see, such as: non-assessable transportation system enhancements (transit facilities, bike paths, street connections, streetscape beautification, etc.), infrastructure and stormwater management, commercial or industrial business investments, and affordable housing. The Committee discussed what priorities might be included in a TIF plan, including:

- -require \$15+/hr jobs
- -access to childcare
- -good transit
- -first source hiring requirements

During the planning process, the federal government announced Opportunity Zones, a new federal program aimed at promoting private investment in areas of the community that need it. The planning area was designated an Opportunity Zone by the State and federal governments.

TRANSPORTATION

David Trowbridge, of the City's Transportation Department, gave an overview of the City's Transportation Plan - Madison in Motion, and transportation issues in the area. Drew Beck of Madison Metro Transit discussed transit-related plans.

The City is working to establish a Bus Rapid Transit (BRT) system. Although the initial trunk route is expected to run generally east-west, future expansion would serve north Madison, running along either Sherman Avenue or Packers Avenue. Madison Metro transit provides bus service to the planning area, including the north transfer point that is located in the northwest quadrant of the planning area on land leased from the owners of the Oscar Mayer site. As this area evolves and the transit system grows, there is an opportunity to better integrate a new transfer point into the fabric of the community and integrate BRT.

Bicycle paths to connect neighborhoods and tie into the regional bicycle network have been long desired, but with the redevelopment of the area, there may be new opportunities to implement this goal. Enhanced pedestrian connections and design are also a priority.

EQUITABLE ECONOMIC DEVELOPMENT

Sarah Treuhaft, of PolicyLink, gave an overview of equitable economic development, which is an approach to local economies that takes into account the uneven access to opportunity that exists in our cities and how cities can integrate these goals into their economic development plans. According to Truehaft, Equitable Development means:

- -Everyone participates and benefits
- Having an intentional focus on eliminating inequity
- -Investing in lower-wealth communities
 - Health and safety
 - Opportunity
 - Prevent displacement
 - Connect to ownership
 - Voice in decisions
- -Connecting people to the labor market so they can benefit from job creation
- -Coordinating investments

Taking an equitable approach to economic development has the potential to grow local economies and share the benefit of doing so. Increasingly, communities around the country are implementing equitable development policies, practices, and requirements. The role of city government is to:

- -Identify and capture benefits for the community
- -Use subsidies and land use approval process to leverage for community benefit
- -Adopt policies that set a level playing field for projects

Additional resources on this topic and examples can be found in Appendix 2.

For nearly a century, Oscar Mayer provided many family-supporting jobs that did not require college degrees. As the workforce declined and the facility eventually closed, many area residents expressed concern both about being able to find work, but also concern about being displaced or priced out of the area as it redevelops.

Madison's demographics are changing, including the continuing growth of the non-white population and the economic insecurity that disproportionately affects these residents. New development in the planning area presents an opportunity to ensure that benefits to the community, especially quality jobs, are prioritized.

One of the central questions for this planning process is: If the Oscar Mayer site redevelopment is wildly successful, what do we need to do NOW to preserve affordability for surrounding neighborhoods, residents and small businesses?

REGIONAL FOOD SYSTEMS

City Food Policy Coordinator George Reistad, Dan Kennelly, of the City's Economic Development Division, and Lindsey Day Farnsworth and Michelle Miller from the UW-Madison Center for Integrated Agricultural Systems gave an in-depth presentation of the regional food system and opportunities.

The food economy is significant in the Madison area. Food preparation and service provides thousands of jobs and is predicted to be the second highest growth industry in the area by 2024. In addition, Madison's food wholesale market has huge potential, but the physical and organizational infrastructure necessary to connect local growers, producers, and the 20 million-person potential customer base within a 200-mile radius is lacking. There is a need for business-to-business services like wholesale farmers markets, cross-docking capacity, shared cold storage, and processing/packing capacity. Access to a good wholesale food supply is also an equity issue because smaller retail (corner stores, ethnic grocers, etc.) aren't well serve by big, consolidated wholesalers.

The planning area's proximity to transportation infrastructure (Interstate system, rail, and air), the soon-to-be-constructed public market, growers, suppliers and other critical components of a complete food system make this area uniquely situated to capitalize on these opportunities. In particular, the Oscar Mayer site's history as a food production facility means that it has many of the elements (such as large refrigerated warehouses and cross docking opportunities) to bring together many of the existing but disparate components necessary to take the area's food infrastructure to the next level. The City is currently hiring a consultant to develop a business plan and feasibility analysis for a cross-docking food terminal. The Oscar Mayer site will be included in the analysis.

ENVIRONMENT

Brynn Bemis, of the City's Engineering Division, provided an overview of some of the environmental considerations for the area.

As a long-time manufacturing facility, the Oscar Mayer site has some past and current cases with the State Department of Natural Resources that are typical of this type of operation. The owners are working with the State to resolve any remaining issues. Many of the potential redevelopment sites in the planning area will likely have environmental issues that will have to be remediated. A wetland exists on the Hartmeyer property that not only serves an important stormwater retention function, but as a natural feature for residents as well.

SUMMARY

After these initial meetings, the Committee discussed what themes or ideas from the presentations they wanted to make sure were carried forward in this process. Those included:

- -Great public transport
- -Connected to neighborhoods/public/3rd spaces
- -Inclusive sense of place

- -Achieve the potential for the whole site
- -Jobs local, high quality, middle skill, connected to workforce development
- -Support POC-owned businesses
- -Environmental issues especially stormwater
- -Food economy and security
- -City should be proactive and use leverage
- -Site as a catalyst but protect affordability
- -Housing
- -Opportunities for kids that are diverse and welcoming
- -Regional significance of the area
- -Wetlands



OVERVIEW

The City hired a consultant team (Vandewalle and Associates, and EQT by Design) to assist in this process. A primary role of the consultants was to examine the assets, opportunities and future role of the planning area in the region to maximize economic replacement and community benefits of the site, and its surrounding area/corridor. It was critical to inventory and leverage all major local and regional assets by breaking the analysis in to three levels:

- Regional
- Metro-Sub area
- Site/adjacent area

The assessment and opportunity analysis included a review and analysis of existing studies, plans, and data pertaining to the interviews with key property owners and stakeholders. This section summarizes the results of the analysis and describes nine opportunities the consultant team believes exist for the area based on their analysis. This helped guide the work of the Committee in setting redevelopment objectives and recommendations.



ROLE OF THE SITE IN THE AREA, CITY & REGION

This site occupies a key position in Madison's Northside, as well as in the city and region. During its nearly century in operation, the Oscar Mayer facility has had an immeasurable positive economic impact on the community in the many well-paying jobs it provided, as well as the businesses that were supported by the company, its employees, and their families.

Much of the north and east sides of Madison developed around Oscar Mayer and the neighborhoods in these areas were home to many of its employees. Many of the homes that were built and stores that were opened catered to Oscar Mayer's workforce. This contributed to a great sense of pride and social cohesion that is still present in these areas.

As such, the City is placing a strong emphasis on the future reuse of this site and emphasizing its continued future positive impact on the surrounding area, economically, socially and physically. The City views this site as a key redevelopment opportunity and feels strongly that the predominate use continue the location's tradition as a location for well-paying, family-supporting jobs.

REGIONAL CONTEXT

ECONOMIC GROWTH

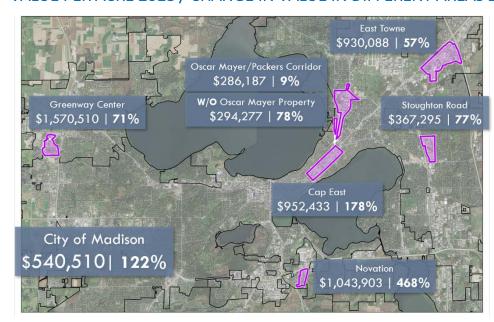
The industry clusters driving economic growth in the region are biomedical/biotech, information, technology, knowledge creation, and business and financial. In the last 10 years, these clusters have created over 23,000 jobs. Since 2000, the high concentration of knowledge-based occupations in the region is driving a significant number of millennials and gen-exers to locate in the Madison region, correlating with the significant number of high-income earners.

MAJOR EMPLOYMENT AREAS - LOCATIONAL ADVANTAGES

The west side of the Madison region is primarily dominated by tech and office uses that have contributed to the knowledge based economic clusters. While the east side remains predominantly centered around manufacturing uses, there is clear trend of tech and office uses shifting to the northeast side. One of the factors contributing towards this shift is the natural limitations to continue growing west. Additionally, the Oscar Mayer areas proximity to Intersate-90 provides easy access to Chicago, the Twin Cities, and Milwaukee.



VALUE PER ACRE 2018 / CHANGE IN VALUE IN DIFFERENT AREAS 2000 - 2018



Citywide commercial land values increased 122% during 2000-2018 or 7% annually. High growth areas experienced substantially higher rates while the Northside and eastside were below average. The Oscar Mayer area in particular is stagnant and positioned for growth.

OSCAR MAYER IMPACTS

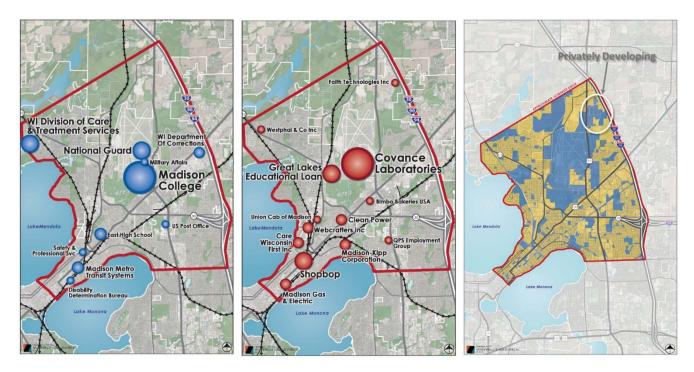
Oscar Mayer was located on Madison's Northside for 97 years as a food production and corporate headquarters facility providing thousands of secure good paying jobs with benefits for workers without specialized training or degrees. The closure of the facility created many impacts in addition to job losses. One major impact was a substantial reduction in tax base. The property was assessed at \$34 Million in 2003, \$23.5 Million in 2017, and \$1.2 million in 2018. As a large food production facility, Oscar Mayer was a very large user of utilities. Public utilities including Madison Gas & Electric, Madison Water Utility, and Madison Metropolitan Sewerage District saw dramatic decreases in revenues due to the closure. Another very large impact that is difficult to quantify is the impact on the community in

terms of a reduction in philanthropic giving, reduction in revenues to area businesses, and loss of community pride and social cohesion.



Sources: City of Madison, Madison Gas & Electric, Madison Water Utility, Madison Metropolitan Sewerage District, Workforce Development Board of South Central Wisconsin, Wisconsin State Journal

WORKFORCE & EMPLOYMENT – 10 MIN ZONE & PUBLIC LAND



Number of jobs far exceeds the workforce living within this area. While the area is considered an importer of jobs, the majority of people residing in this area are leaving for service jobs elsewhere in the city. Some of the strongest assets within this area are the diversity of private companies that chose to locate here – there are approximately 50 businesses and of those, about 16 have more than 200 employers. These companies range from bio-tech industries such as Covance to food related business, to legacy manufacturing companies such as Madison Kipp Corporation.

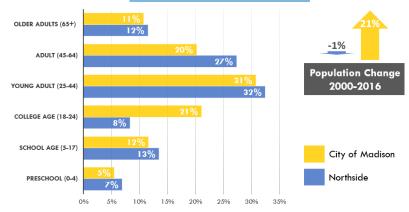
Of the City's 34,000 public administration jobs, 17,259 (or 50%) are located in the 10-minute zone and range from the National Guard, to teachers, to bus drivers. Not only are there a lot of public sector jobs, but there's a significant amount of public land primarily dominated by the airport that is non-taxable land.

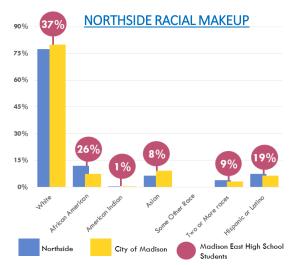
INDUSTRIES	42,620 WORKFORCE living in 10 min zone	74,497 JOBS in 10 min zone	265,539 JOBS in City of Madison	424,777 JOBS in Dane County
Agriculture/Mining	0.3%	0.1%	0.1%	0.2%
Construction	3.3%	2.2%	2.3%	3.7%
Manufacturing	7.5%	6.5%	4.1%	8.0%
Wholesale Trade	1.9%	8.2%	3.7%	4.8%
Retail Trade	9.7%	12.7%	9.3%	10.1%
Transportation/Utilities	2.7%	2.7%	1.9%	1.6%
Information	2.1%	1.3%	3.2%	3.0%
Finance/Insurance/Real				
Estate	7.8%	6.6%	9.4%	9.2%
Services	59.4%	36.0%	53.0%	49.7%
Public Administration	5.3%	23.2%	12.8%	9.2%

As part of the analysis, it was important to look at the workforce with in an approximate 10-minute drive because within this very short distance there is a very functional area that serves the community and can be accessed without natural barriers, such as the lakes.

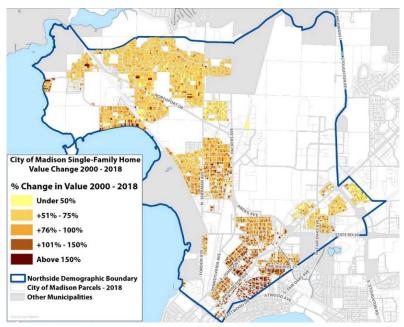
NORTH SIDE DEMOGRAPHICS

NORTHSIDE AGE DISTRIBUTION





NORTHSIDE HOUSING CHARACTERISTICS



The Northside demographic analysis took a closer look the area that was most closed tied to the corridor and that has the greatest ability to be impacted by its transition.

The Northside demographic boundary runs across the Yahara River, follows the east side of Washington, north of Stoughton Road, and through the marsh.

Decreasing population and slightly older population. While the City of Madison has experienced a growth of 21% since 2000, the Northside has a decreased by 1%. Overall, people residing in this area are slightly older than citywide with slightly higher number of schoolaged population.

The racial make-up of the Northside looks very similar to the city.
However, Madison East High School, located at the heart of the study, has a significantly more diverse student population and it is true throughout the City that the young population will continue to become much more diverse.

In the last 18 years, much of the housing stock southeast of the Oscar Mayer site has increased in value by 75-150% and this trend continues north.

Northside residents have an income of \$10,000 less than citywide. As the housing values continue to change, these residents will be spending more than 30% of their income on shelter causing them to become housing-cost burdened.

KEY ASSETS OF THE NORTHSIDE CORRIDOR



The Oscar Mayer site and surrounding area's strongest assets for economic repositioning are the rail infrastructure; its proximity to downtown, Cap East and Madison College; the designated corridor for intercity passenger rail; the planned BRT route; the airport access and gateway corridor into the city and as a connection to other employment areas north of the airport and east of Interstate 90/94.



ASSETS

- Oscar Mayer area
- Major Roadways / Bicycle Infrastructure
- Rail
- University, Downtown, Cap East
- Other Employment Areas
- Madison College and Airport
- Airport Access & Gateway Corridor
- Planned BRT
- Designated Corridor for Intercity Passenger Rail

SENSE OF SCALE OF THE CORRIDOR

At 72 acres, with over 1,700,000 square feet under roof, and with 25+ acres available for new construction/in-fill development the size and scale of the former Oscar Mayer site is difficult to visualize. For instance, CUNA Mutual Group's sprawling corporate campus could fit within the site several times. The majority of the Capitol East District could fit within the site as well.



EXISTING INFRASTRUCTURE



UTILITIES

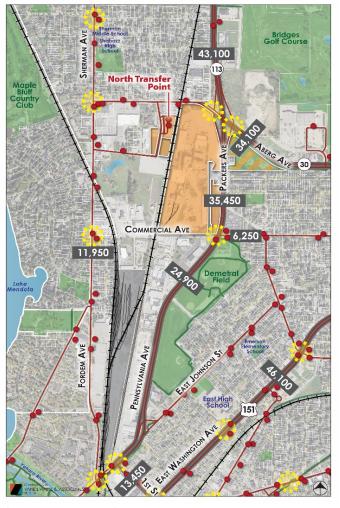
- Open Space (Public & Private)
- Electric Transmission Lines & Substation
- Fiber
- Sanitary Sewer Lines (10"+)
- Water Lines (10"+)
- Storm Sewer Lines (36"+)

Not only is the area equipped with a strong regional transportation system but the existing infrastructure assets as shown on the map, are unique to the area and present significant opportunity for businesses to locate here.

TRANSPORTATION INFRASTRUCTURE

- Existing Bus Routes & Stops
 - Signalized Intersections
 - Traffic Counts
 - Existing Bike Trails
 - Rail Lines & Spurs

The area has unmatched transportation linkages both local and regional. Improvements can be made to leverage these for even greater benefit for tomorrow's economy and lifestyle.



BIG PICTURE OPPORTUNITIES

The following is a summary of a high-level Opportunity Analysis conducted by Vandewalle and Associates. The wide-ranging opportunities were identified through a synthesis of assets at the regional, metro, Northside and corridor scale in an effort to uncover potential economic and community drivers and potential gaps for redeveloping the Oscar Mayer site area.

The following opportunities were presented to the Oscar Mayer Strategic Assessment Committee on June 12th.

OPPORTUNITY 1

POTENTIAL TARGET ECONOMIES

& CLUSTER
DEVELOPMENT

The corridor has the potential to play a key role and housing a diverse array of companies in industries that drive our economy. Targeting growth sectors and companies such as the wide-ranging health and biotech sectors, IT and gaming, business services and food and beverage can provide a wide spectrum of living-wage quality jobs to the adjacent urban workforce.

"Advancing clusters that could drive an economic transition"



DIGITAL-DRIVEN INDUSTRY 4.0NEXT GENERATION OF MANUFACTURING

This corridor has had a long history of people making things and producing products. Like all economies, the next generation of manufacturing will be digitally-driven and the corridors fiber infrastructure and workforce must position and be ready to meet the opportunities in advanced analytics, augmented reality, IoT and the interface between machines, devices, sensors, and people, additive manufacturing and advanced robotics.

As manufacturing becomes more digitally driven, our region's capacity and the skillset of our next-generation workforce must be prepared to meet these future-oriented opportunities. This requires positioning the corridor to meet the adoption of technology in the manufacturing sector by leveraging fiber infrastructure and building stock to maintain its potential for being a place that makes things.



OPPORTUNITY 3

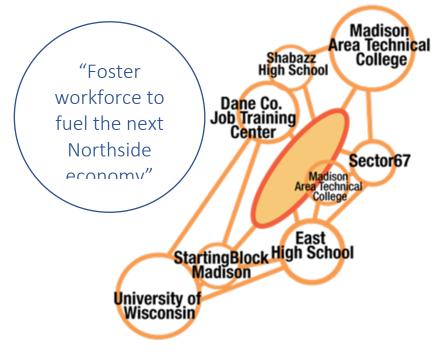
FOOD MANUFACTURING & AGGREGATION DISTRIBUTION

Oscar Mayer's legacy infrastructure, supply chain and workforce combined with the North/East side's growing food innovation assets offers the opportunity to become a marketplace/hub for regional products to help evolve the city's food innovation corridor. Exploring the utilization of onsite cold storage and docking for regional food aggregation and distribution, as well as the Packers Ave corridor building stock for small-scale production/sales should be considered.



PLACE-BASED WORKFORCE COLLABORATIVE

The high concentration of workforce development and educational institutional assets in and around the corridor should be leveraged to foster partnerships that ensure the Northside's next generation of workforce is able to capitalize on the emerging opportunities. Nimble and collaborative partnerships between companies and educational as well as startup institutions can contribute to career pathways in tech for the Northside's youth via company internships, apprenticeships, and mentoring.



OPPORTUNITY 5

HOME FOR THE NEXT LARGE CORPORATE CAMPUS TO GO TO SCAL

The large sites in the corridor and prime infrastructure offer the opportunity to be the home to the next company that goes to scale as part of our business development pipeline. The Northside's full range of housing within a two-mile radius, and the full spectrum of workforce available within a 10-minute drive, make this corridor even more attractive for companies seeking an urban walkable employment district. To realize this opportunity in the future, land banking key sites should be considered.



CREATING AN INCLUSIVE MIXED-USE DISTRICT

Incorporating restaurants, entertainment, retail and daily services and making the employment area walkable and active, is critical to the success of urban employment districts. Making it truly 'Northside authentic' and an inclusive neighborhood hub that is approachable to all should be the objective through design and use mix, and ownership, tying into the N. Sherman Ave commercial district.



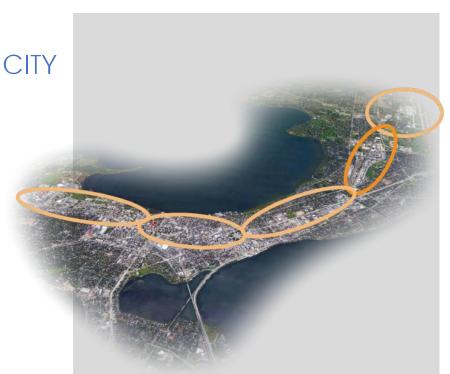
OPPORTUNITY 7 MULTI-MODAL & TRANSIT-ORIENTED HUB

This is the only corridor in the region that has the ability to not only be an intermodal hub for goods and services due to its roadway interstate access, fright rail lines, airport and foreign trade zone, but also a multi-modal hub for people because of the convergence of bus lines and transfer point, airport, bike network, future BRT and long range local and intercity rail transit potential.



A LINEAR AND URBAN CITY FUTURE

As the community grows and densifies along the infrastructure and arterial spine from Hilldale, through the Isthmus and to the airport, the Packer Avenue corridor is the next segment with the opportunity to redevelop in a transitoriented, linear urban growth pattern over time.



OPPORTUNITY 9

PROACTIVE & COMPREHENSIVE SOCIAL EQUITY & ECONOMIC FRAMEWORK

In advance of the corridors economic transformation, an opportunity exists to proactively develop a holistic social equity framework and approach to boost and preserve the existing rich culture and diverse make-up of residents and businesses of the North/East side. Exploring policies to minimize displacement and gentrification and expanding housing options will help maintain housing affordability. Leveraging the cultural fabric and entrepreneurial spirit, investing in specialized workforce and education training and capitalizing on the diverse leadership and partnerships structure will ensure all in the community have a chance to reach their full potential.



4. VISION & REDEVELOPMENT OBJECTIVES

VISION

Physically and economically woven into the diverse surrounding neighborhoods, the transit-oriented, employment centered, mixed-use district is now an inclusive gathering hub of the Northside.

THE CORRIDOR HAS LEVERAGED ITS UNMATCHED INFRASTRUCTURE CAPACITY AND LOCATION BETWEEN THE AIRPORT AND DOWNTOWN TO RISE AS A REGIONAL ECONOMIC HUB FOR THE LOCAL COMMUNITY AND ITS FUTURE RESIDENTS.

OVERVIEW

Once the Committee learned about the planning topics, considered the asset and opportunities analysis provided by the consultant team, and listened to public input, they established a vision and redevelopment objectives to guide the future of the planning area. The purpose of the redevelopment objectives outlined in this chapter is to drive the outcomes of the Special Area Plan and other efforts that may not be addressed in that plan, but are important in working towards achieving the vision. These seek to stimulate economic growth in the corridor to benefit all in the Northside community and region.

OBJECTIVE 1. TARGET A HIGH DENSITY OF LIVING WAGE JOBS

Leverage the corridor's powerful infrastructure, location, and adjacent working neighborhood fabric to fuel the addition of a diverse array of living wage quality jobs including middle-skilled occupations in growth industries such as digitally driven manufacturing, biotech and Healthcare, IT and gaming, food aggregation and manufacturing, and service economies.

OBJECTIVE 2. MAINTAIN HOUSING AFFORDABILITY AND MINIMIZE DISPLACEMENT

Explore and adopt policies, programs, and overall a comprehensive framework to ensure a variety of housing types, values, and particularly affordable housing, serve all family structures and meet the demand of future employees while consciously avoiding racial, cultural, and elderly displacement in surrounding neighborhoods.

OBJECTIVE 3. LEVERAGE THE CORRIDOR'S EXISTING INFRASTRUCTURE AND BUILDING STOCK

Capitalize on the corridors location along the urbanizing spine from Hilldale to the airport by balancing the low cost of entry for new and expanding businesses while reserving capacity for future large users and employers.

<u>OBJECTIVE 4.</u> ENSURE ECONOMIC RECOVERY BOOSTS DIVERSITY IN OWNERSHIP AND LOCAL BUSINESSES

Focus equitable development by establishing DBE/MBE/WBE preferences and goals, promoting and prioritizing the needs of local businesses to prevent displacement, and actively involving diverse leadership in high-impact decision making.

OBJECTIVE 5. INTEGRATE A WELCOMING DISTRICT THAT SERVES ALL AGES AND DIVERSE CULTURES

Prioritize the community's desire to create inclusive gathering spaces and places through uses and activities (entertainment venues, youth activities, sports, etc.) that serve and celebrate the Northside's culture and diversity.

<u>OBJECTIVE 6.</u> EQUIP THE NORTH/EAST SIDE'S NEXT GENERATION WITH SKILLS TO MEET EMERGING OPPORTUNITIES

Encourage partnerships between the numerous nearby workforce development organizations and educational institutions to proactively prepare and connect the North/East side community with future corridor employers.

OBJECTIVE 7. CREATE AN INTEGRATED AND CONNECTED MULTIMODAL TRANSPORTATION SYSTEM

Develop a robust multimodal transportation system including: improved bicycle, pedestrian, auto and localized transit that provides equitable access and connections to the surrounding neighborhoods and the larger region while also levering regional transportation assets and continuing to plan for BRT and potential local and intercity rail.

OBJECTIVE 8. DEPLOY SUSTAINABLE TECHNOLOGIES, IMPROVE STORMWATER, AND PRESERVE ENVIRONMENTAL ASSETS

Enhance water quality and quantity through best management practices for stormwater (BPM's) and enhance the wetland to boost it as a key area asset. Encourage renewable energy technology deployment and green building techniques on reuse and redevelopment projects.

OBJECTIVE 9. FORM AN IDENTIFIABLE AND AUTHENTIC MIXED-USE DISTRICT

Build a walkable high-density district that is seamlessly integrated into the surrounding neighborhoods and serves as a focal point of economic activity for the Northside. Strengthen the connection between downtown and the airport by serving as community gateway.

OBJECTIVE 10. PROACTIVELY UTILIZE CITY FINANCIAL RESOURCES AND STATUTORY POWERS TO OPTIMIZE TAX BASE GROWTH AND ACHIEVE THE VISION

Leverage and deploy redevelopment tools such as: tax increment financing, opportunity zones, public/private partnerships, grants, land use/zoning, neighborhood plans, developer and business recruitment, targeted land acquisition and land banking, to achieve the vision, densify the corridor, and significantly increase its tax base.



OVERVIEW

This section lists specific recommendations to achieve the vision and redevelopment objectives established by the Committee. Many of these recommendations will provide focus and strategic direction to the Special Area Plan. Others relate to topics that aren't effectively addressed in such a plan but are important to achieving the desired future for the area. This section also recommends a planning area that will be the focus of the special area plan. To facilitate action on these recommendations, an implementation matrix is included that identifies suggested next steps, the agencies primarily responsible for each, supporting commissions, general timeframe, and other notes.

RECOMMENDATIONS

- 1. The Special Area Plan (SAP) process should commence as soon as possible to align with major property owner development planning and ensure the effort dovetails with the likely 2019 Tax Increment District (TID) project plan creation.
- 2. Develop an interim strategy for requests on land use changes until the Special Area Plan is complete.
- 3. Develop a detailed implementation strategy to advance and help realize the redevelopment objectives in concert with the SAP and TID.

- 4. The SAP process should include public participation to review the concept alternatives developed through the process, and should include dialogue with all major property owners.
- 5. The SAP contract should dedicate adequate funds to community engagement.
- 6. To achieve the vision and objectives, the City or a partner entity should consider working with property owners to acquire and combining key sites for optimization.
- 7. Consider partnering with current owners of the little league fields and the Roth Street to preserve the wetlands and maintain the ball fields as park and open space.
- 8. Identify opportunities to create additional affordable housing in the corridor and identify strategies to support long-term renters and homeowners whose housing costs threaten to displace them.
- 9. Explore how affordable retail/commercial space is in the area and identify strategies to maintain affordability for small and locally owned business.
- 10. Proactively connect the site owners and tenants with training/hiring organizations.
- 11. Actively plan for redevelopment of the corridor, including potential relocation of the North Transfer Point, alignment of future BRT, and location of various amenities so the city doesn't lose any opportunities.
- 12. The SAP should involve sustainability experts, particularly on green stormwater management, to advice on the plan and/or connect them with the owners.
- 13. The Special Area Plan should focus on the area shown in red on the following map.




IMPLEMENTATION MATRIX

The matrix below lists each of the recommendations and the objectives they support, identifies the City agency and supporting commission (or committee) primarily responsible for its implementation, the timeframe, and additional notes.

	RECOMMENDATION (OBJECTIVES SUPPORTED)	RESPONSIBLE AGENCY (COMMISSION)	TIMEFRAME	NOTES
1.	The Special Area Plan (SAP) process should commence as soon as possible to align with major property owner development planning and ensure the effort dovetails with the likely 2019 Tax Increment District (TID) project plan creation. (Objectives 2, 3, 5, 7, 8, 9, 10)	Planning Division, Economic Development Division (Plan Commission, Economic Development Commission)	Short (0-6 months)	
2.	Develop an interim strategy for requests on land use changes until the Special Area Plan is complete. (Objectives 1, 3, 10)	Planning Division (Plan Commission)	Short (0-6 months)	The Committee feels strongly that the City should do all it can to realize the full potential of the area, rather than approaching redevelopment proposals and approvals piecemeal.
3.	Develop a detailed implementation strategy to advance and help realize the redevelopment objectives in concert with the SAP and TID. (Objectives 1, 2, 4, 6, 10)	Economic Development Division, Planning Division (Economic Development Commission, Plan Commission)	Medium (6-24 months)	
4.	The SAP process should include public participation to review the concept alternatives developed through the process, and should include dialogue with all major property owners. (Objectives 1, 2, 3, 4, 5, 6, 9)	Planning Division, Economic Development Division (Plan Commission, Economic Development Commission)	Short (0-6 months)	

	RECOMMENDATION (OBJECTIVES SUPPORTED)	RESPONSIBLE AGENCY (COMMISSION)	TIMEFRAME	NOTES
5.	The SAP contract should dedicate adequate funds to community engagement. (Objectives 2, 4, 5, 6, 9)	Planning Division (Plan Commission)	Short (0-6 months)	Consider making this a separate contract rather than part of the planning contract for the Special Area Plan. Ensure the process continues to proactively engage Northside constituent representatives, focus groups, underrepresented constituent groups, and individuals who have already been involved, receive input on concept alternatives.
6.	To achieve the vision and objectives, the City or a partner entity should consider working with property owners to acquire and combining key sites for optimization. (Objective 10)	Economic Development Division – Office of Real Estate Services (Economic Development	Long (24 months+)	
7.	Consider partnering with current owners of the little league fields and the Roth Street to preserve the wetlands and maintain the ball fields as park and open space. (Objective 5)	Commission) Parks Division (Board of Parks Commissioners)	Long (24 months+)	
8.	Identify opportunities to create additional affordable housing in the corridor and identify strategies to support long-term renters and homeowners whose housing costs threaten to displace them.	Department of Planning and Community and Economic Development	Medium (6-24 months)	
	(Objective 2)	(Housing Committee)		
9.	Explore how affordable retail/commercial space is in the area and identify strategies to maintain affordability for small and locally owned business. (Objectives 4)	Economic Development Division (Economic Development Commission)	Medium (6-24 months)	

RECOMMENDATION (OBJECTIVES SUPPORTED)	RESPONSIBLE AGENCY (COMMISSION)	TIMEFRAME	NOTES
10. Proactively connect the site owners and tenants with training/hiring organizations.	Economic Development Division	Medium (6-24 months)	Training/hiring organizations may include the Urban League, BIG STEP, Madison College, and others.
(Objective 6)	(Economic Development Commission)		
11. Actively plan for redevelopment of the corridor, including potential relocation of the North Transfer Point, alignment of future BRT, and location of various amenities so the city doesn't lose any opportunities. (Objective 7)	Transportation Department (Transportation Policy and Planning Board)	Medium (6-24 months)	
12. The SAP should involve sustainability experts, particularly on green stormwater management, to advice on the plan and/or connect them with the owners. (Objective 8)	Planning Division, Engineering Division (Plan Commission)	Short (0-6 months)	Experts may be associated with the UW or local non-profits.



OVERVIEW

The following appendices are included in this report to provide additional information and/or resources regarding various aspects of this report. They include:

Appendix 1: City Plans and Ordinances

Appendix 2: Equitable Development Resources

Appendix 3: Adopting Resolution

APPENDIX 1: CITY PLANS AND ORDINANCES

The City has adopted a number of plans that guide what can be developed in the area and informed the Committee. The Comprehensive Plan and neighborhood plans provide guidance primarily focused on land use and design. Other plans, such as the Economic Development Strategy and Transportation Plan (Madison in Motion) provide guidance on how this area fits into larger city systems and activities. The Committee learned about these plans and ordinance that guide development. This appendix summarizes those mechanisms that are in place currently that guide development. All of these can be found on the City's website at www.cityofmadison.com.

COMPREHENSIVE PLAN

During the planning process, the City adopted its new Comprehensive Plan that sets community goals in a variety of areas (including for land use, transportation, economic development, and other topics). As other plans are developed, including the upcoming Special Area Plan for Phase 2 of this effort, those plans will provide the focus to implement the Comprehensive Plan in a more specific way to a smaller geographic area. The following Future Land Use Map is an excerpt from the Comprehensive Plan focusing on the planning area.

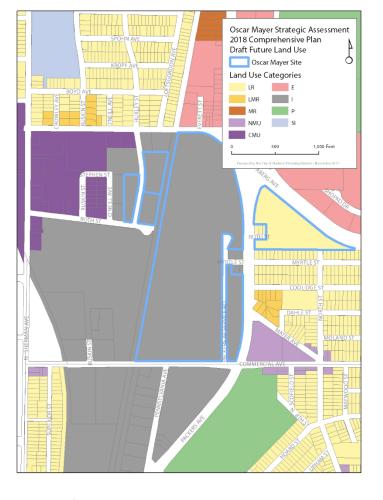
NEIGHBORHOOD PLANS

The City has adopted two neighborhood plans covering portions of the planning area. Both were adopted prior to the announcement that the Oscar Mayer facility would be closing.

NORTHPORT—WARNER PARK-SHERMAN NEIGHBORHOOD PLAN (2009)

A significant recommendation from this plan

includes the development concepts shown on the following page for the area bounded by the Oscar Mayer site and Commercial, Sherman, and Aberg Avenues. The goal was to create more of a mixed-use, transit-oriented place with better connections and improved aesthetics. This plan also includes recommendations for trees and an enhanced streetscape along Packers Avenue, and for the Sherman Flyer and Hartmeyer Bike Paths.



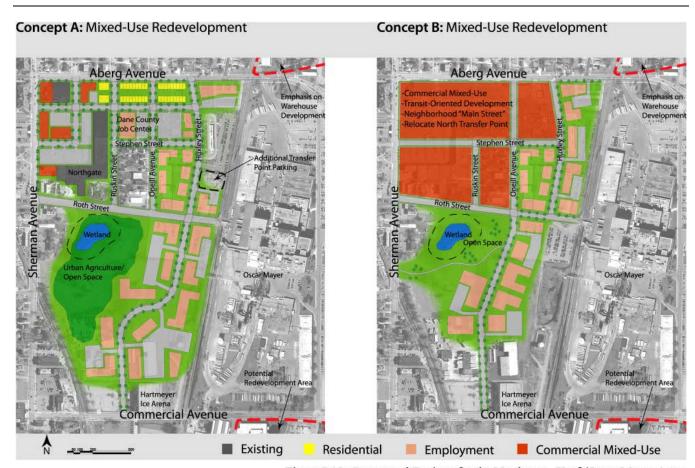


Figure I-10: Conceptual Designs for the Northgate - Kraft/Oscar Mayer Area.

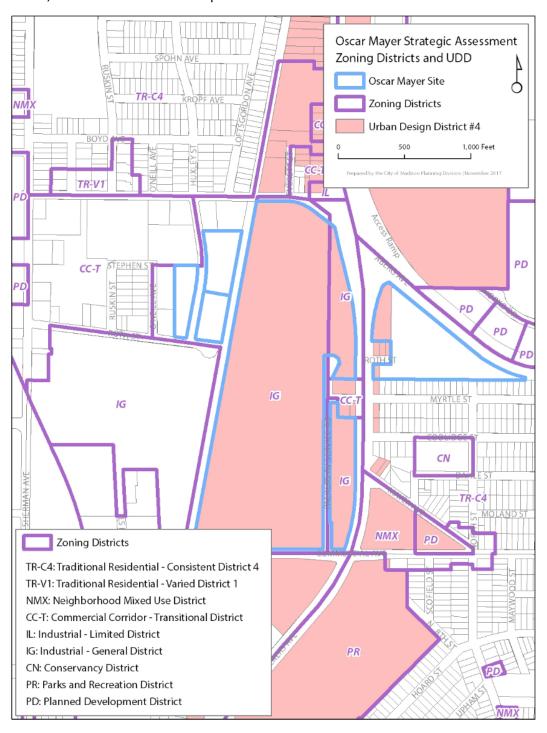
EMERSON EAST-EKEN PARK-YAHARA NEIGHBORHOOD PLAN (2016)

This plan provides important planning context regarding land use, transportation, housing, parks and open space, and community health and wellness for neighborhoods bordering the Oscar Mayer area on the east and south. It also includes a number of general recommendations supporting businesses and food-related infrastructure. One notable recommendation is to "build the Oscar Mayer Path."



ZONING / URBAN DESIGN DISTRICT 4

The establishment of any new use and the construction/alteration of any building must comply with the City's Zoning Ordinance. Many properties in the planning area are also subject to the requirements of the Urban Design Ordinance. As shown on the following map, most of the planning area is zoned for commercial and industrial uses. The Packers Avenue corridor is also in Urban Design District 4, which runs from the airport towards downtown.



APPENDIX 2: EQUITABLE DEVELOPMENT RESOURCES

(need to edit this down - 2 pages max)

Equitable economic development – an approach to local economies that takes into account the uneven access to opportunity that exists in our cities – has the potential to grow local economies and share the benefit of doing so. Our economy is plagued by inequality and racial disparities, but cities can and should lead by taking and equitable approach to economic development.

By dismantling barriers to full participation experienced by low-income people and communities of color in the economy, this approach unlocks the full potential of local economies. According to PolicyLink, "Through accountable public action and investment, it (equitable economic development) grows quality jobs and increases entrepreneurship, ownership, and wealth. The result is a stronger, more competitive city."

This means thinking about the following principles and approaches when planning economic development in a city:

- Taking a race-conscious approach that acknowledges historical inequality and structural racism
- Prioritizing wealth-generation in the community
- Working to connect neighborhoods to the regional economy
- Focusing on "economic gardening" growing local businesses instead of trying to attract them from other places and supporting small businesses and entrepreneurs
- Preferencing jobs available to those without college degrees and those that pay a living wage and offer benefits
- Working to raise the standard of living of lower-wealth households
- Being transparent and publicly accountable in the use of public dollars
- Leveraging city contracting and purchasing to support local businesses and workers
- Tracking the potential for displacement of communities of color and low-income households, and working to mitigate those impacts

As is often true when incorporating equity into our work, taking an equitable economic development approach is crosscutting, and touches many parts of what cities do, especially affordable housing, transit, workforce development, and community development work. A comprehensive approach should include strong leadership from the mayor, training for staff, adoption of equity principles and/or an assessment tool, and the use of data to identify needs and track outcomes. And, of course, this approach can't be effective without a meaningful partnership with the communities most impacted by inequities in your community.

Resources:

All-In Cities: Building an Equitable Economy from the Ground Up, Sarah Treuhaft, PolicyLink. Read here.

All-In Cities Policy Toolkit http://allincities.org/toolkit

Equitable Development as a Tool to Advance Racial Equity, Ryan Curren, Nora Liu, Dwayne Marsh, *Local and Regional Government Alliance on Race & Equity*, September 1st, 2015. Read here.

The Government Alliance on Race and Equity is a national network of government working to achieve racial equity and advance opportunities for all. https://www.racialequityalliance.org/

Puget Sound Regional Equity Network: Principles of Equitable Development, *Growing Transit Communities, Puget Sound Regional Council and Impact Capital,* February 1st, 2013. Read here.

Equitable Development Principals and Scorecard, January 1st, 2016. Read here.

Twin Cities Region Equitable Development Principals & Scorecard, *Community Engagement Steering Committee Equitable Development working group*, June 2nd, 2014. Read here.

National Equity Atlas, a comprehensive data resource to track, measure, and make the case for inclusive growth. http://nationalequityatlas.org/

Where is Gentrification Happening in Your City?, Chris Bousquet, Data-Smart City Solutions, June 5th, 2017.

Ensuring Racial Equity in Public Contracting, Judith Dangerfield, PolicyLink. Read here.

Local and Targeted Hiring, Julia Gross, *PolicyLink*. Read here.

Community Control of Land & Housing. Exploring strategies for combating displacement, expanding ownership, and building community wealth. Jarrid Green with Thomas M. Hanna. The Democracy Collaborative. https://democracycollaborative.org/community-control-of-land-and-housing

Implementing Equitable Transit-Oriented Development. *SPARCC*. https://www.sparcchub.org/resources/implementing-equitable-transit-oriented-development/

Delivering Community Benefits through Economic Development: A Guide for Elected and Appointed Officials. Partnership for Working Families. http://www.forworkingfamilies.org/resources/publications/cba-elected-officials

Examples

Many cities have prepared equity plans that include or focus on economic development, or vice versa, including Pittsburgh (https://www.mayorsinnovation.org/images/uploads/pdf/19 - https://www.mayorsinnovation.org/images/uploads/pdf/19 - https://www.mayorsinnovation.org/images/uploads/pdf/20 - <a href="https://www.mayorsinnova

Grand Rapids Michigan began working on equitable economic development as part of a city-wide effort to address racial equity as a member of the Government Alliance on Race and Equity (https://www.racialequityalliance.org/). The city also participated in a fellowship with NLC's Rose Center (https://downtowngr.org/our-work/projects/rose-center-fellowship) which resulted in recommendations to focus economic incentives on TOD corridors and historically disinvested neighborhoods; plan and invest in transit that supports equitable access, and fund a community land trust, among others. Grand Rapids is also leveraging their contracting and purchasing power to support micro local businesses and un-or under-employed workers, while investing in affordable housing. They have develop an Economic Equity Dashboard

(https://app.powerbigov.us/view?r=eyJrljoiZjdkNGJjMzgtMTJlNy00ODdiLWExNjAtZTA5MTBmNjQzNmlyliwidCl6lmlwNWM5ZTY1LTE4YmMtNGRkMS1iNWUxLWNmMTNjY2M4Njk4MyJ9) and worked with their downtown business association and school district to infuse equity into their Downtown and River Action Plan (https://www.mayorsinnovation.org/images/uploads/pdf/10 - Towards an Equity-Driven Growth Model in Downtown Grand Rapids.pdf).

Portland Oregon made a strong commitment to equity in the Portland Plan, and now is mapping the vulnerability of different neighborhoods to displacement, and using that data to guide planning and investments to support low-income households and small businesses. Their Neighborhood Economic Development Strategy (https://www.mayorsinnovation.org/images/uploads/pdf/7 -

<u>Executive Summary%2C Portland NED Strategy.pdf</u>) is "intended to proactively support: (1) **communities of color** citywide and (2) residents and businesses within "**priority neighborhoods.**" Priority neighborhoods are those:

- Experiencing lagging commercial investment and increased poverty;
- Experiencing gentrification pressures;
- Facing substantial change due to major public infrastructure improvements; or
- Whose businesses risk losing ground to suburban or big box competitors.

They are also proactively working to avoid the gentrification and displacement that can come with major transit investments by planning now for housing investments along potential light-rail corridors. As evidenced by their SW Corridor Economic Housing Strategy (https://www.mayorsinnovation.org/images/uploads/pdf/8_-

<u>SW Corridor Equitable Housing Strategy.pdf</u>). In addition, each Bureau of the City prepares a racial equity plan to guide their work (https://www.portlandoregon.gov/oehr/70048).

Oakland California's best known work on equitable development is the Oakland Army Base

(http://www2.oaklandnet.com/government/o/CityAdministration/d/project-

implementation/o/OaklandArmyBase/index.htm). The site was a US Army base until 1999, and is being redeveloped into a modern logistics and warehousing center. In order to make sure the surrounding community benefits from the redevelopment, the City conducted a year-long stakeholder engagement process that resulted in a suite of "jobs policies" (http://juliangross.net/oakland-army-base.html) including commitments to provide living wages, local hiring, apprenticeship requirements, and establishing a Community Jobs Oversight Commission. The project has been held up as a model for equitable development (https://nextcity.org/daily/entry/oakland-army-base-jobs-community-benefits-development). Oakland is also

(https://nextcity.org/daily/entry/oakland-army-base-jobs-community-benefits-development). Oakland is also promoting equity in its business permitting process, specifically by reserving cannabis dispensary permits for businesses owned by and employing local residents and formerly incarcerated individuals

(https://www.oaklandca.gov/news/2018/city-announces-first-cannabis-dispensary-permit-recipients-under-equity-program). Oakland is also experiencing significant displacement pressure, both of residents and businesses, and is working to preserve affordable housing and small business space. Notably, this work has included the arts community (https://www.ncclf.org/oakland-mayor-libby-schaaf-announces-major-1-7m-philanthropic-investment-to-help-create-safe-affordable-space-for-oaklands-arts-community//).

Several cities are working on equity through hiring, contracting and procurement, including Los Angeles (https://www.mayorsinnovation.org/images/uploads/pdf/13 - Executive Directive 15 - Equitable Workforce and Service Restoration.pdf); San Francisco (https://oewd.org/local-hire); and Boston (https://www.cityofboston.gov/news/Default.aspx?id=20529).

Atlanta established Displacement Free Zones (https://www.oaklandca.gov/news/2018/city-announces-first-cannabis-dispensary-permit-recipients-under-equity-program), and worked with the Westside Future Fund to set up an anti-displacement fund to help people stay in their homes (https://www.mayorsinnovation.org/images/uploads/pdf/14_-_Anti-Displacement_Tax-Fund_Factsheet.pdf).

Boston requires developers to pay into two funds, one that supports affordable housing, and one that supports jobs and workforce development (https://www.mayorsinnovation.org/images/uploads/pdf/17_-
Neighborhood Jobs Trust Impact Report.pdf).

Multiple cities are looking at how they allocate economic development incentives, including Houston (https://www.mayorsinnovation.org/images/uploads/pdf/18 -

<u>Summary of Proposed Revisions and FAQ.pdf</u>), and Austin (http://www.austintexas.gov/news/city-austin-approves-new-economic-development-guiding-principles-and-policy).

(do we need some sort of citation or credit for this?)

APPENDIX 3: ADOPTING RESOLUTION

(to be added upon adoption by the Common Council)