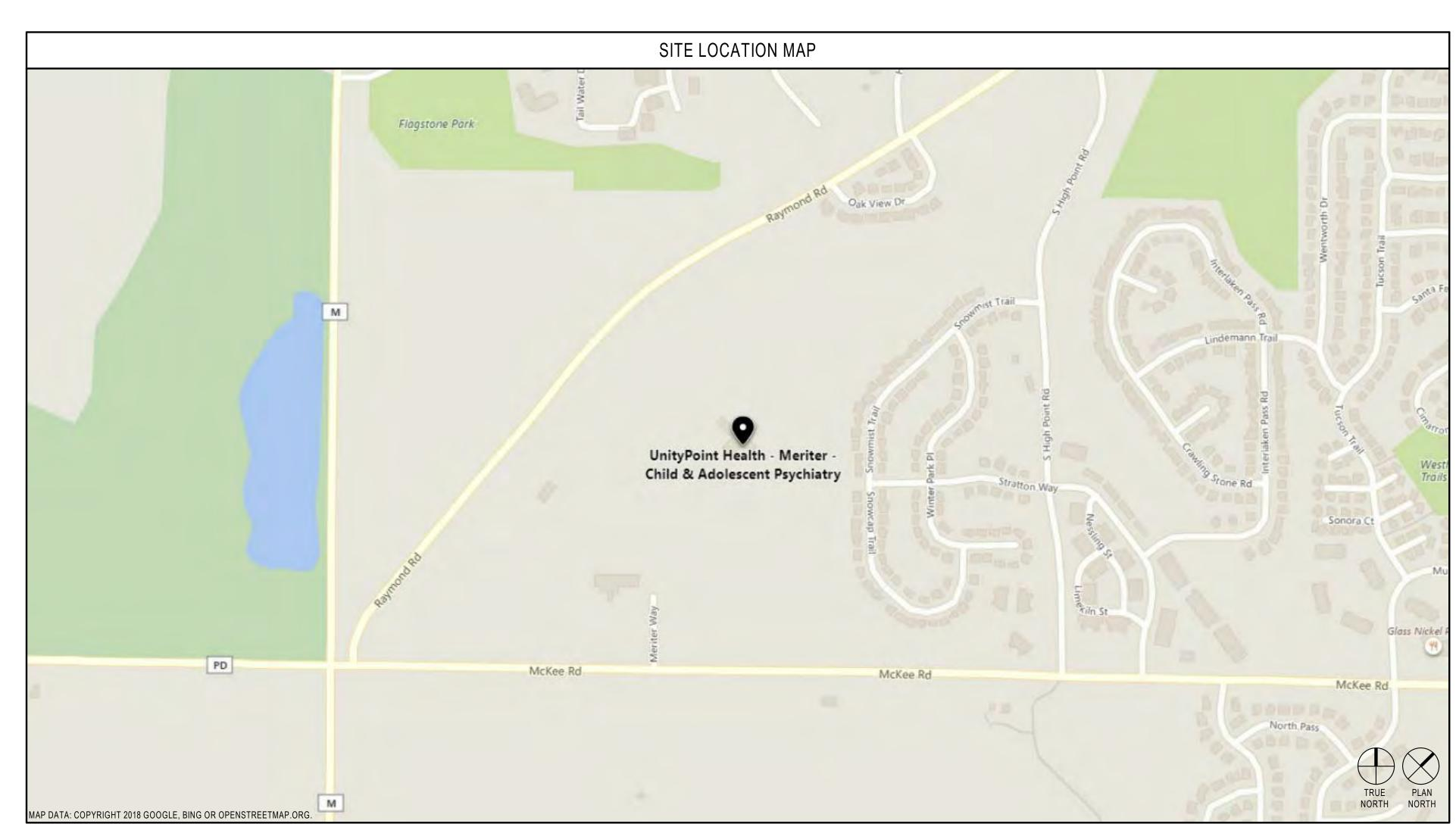
CHILD & ADOLESCENT PSYCHIATRY EXPANSION

UNITYPOINT HEALTH - MERITER MADISON, WISCONSIN

LAND USE

INITIAL/FINAL APPROVAL APPLICATION AUGUST 1, 2018 (RESUBMITTED SEPTEMBER 12, 2018)



SHEET NUMBER	SHEET NAME
100	TITLE SHEET
200.AS	EXISTING SURVEY
200.LP	OVERALL LANDSCAPE PLAN
201.AS	OVERALL SITE PLAN
201.LP	LANDSCAPE ENLARGEMENT PLAN
202.AS	SITE PLAN
202.LP	PLANTING SCHEDULE AND POINTS SHEET
203.AS	FIRE ACCESS PLAN
203.LP	LANDSCAPE DETAILS
204.CD	SITE DEMOLITION PLAN
205.CG	SITE GRADING PLAN
206.CU	SITE UTILITY PLAN
207.SC	EXISTING SITE CONDITIONS
401.1DI	FIRST LEVEL ZONE 1 - DIMENSION PLAN
401.2DI	FIRST LEVEL ZONES 2 AND 3 - DIMENSION PLAN
500	ROOF PLAN
510	EXTERIOR ELEVATIONS
900.S1	SITE PLAN ELECTRICAL
900.S2	SITE PLAN ELECTRICAL LIGHTING DETAILS

UnityPoint Health
Meriter

Child & Adolescent

Psychiatry

Expansion



1241 John Q. Hammons Drive, Ste. 50 Madison, WI 53717 608.829.3701 bwbr.com

sultants

This document may be an electronic file or may be printed from an electronic file provided to the user. It is the sole responsibility of the user to ensure that the content and quality is consistent with the content and quality of the paper documents on file at BWBR.

I hereby certify that this plan, specification or report was prepared by me or under my direct supervision and that I am a duly Licensed Architect under the laws of the State of Wisconsin.

Name

Date Issue Date Reg. No.

Item Date

CONSTRUCTION ONLY

This Sheet may be a Reduced Copy.

The bar above is 1" long on a Full Size Sheet.

Drawing Scales apply to Full Size Sheets.

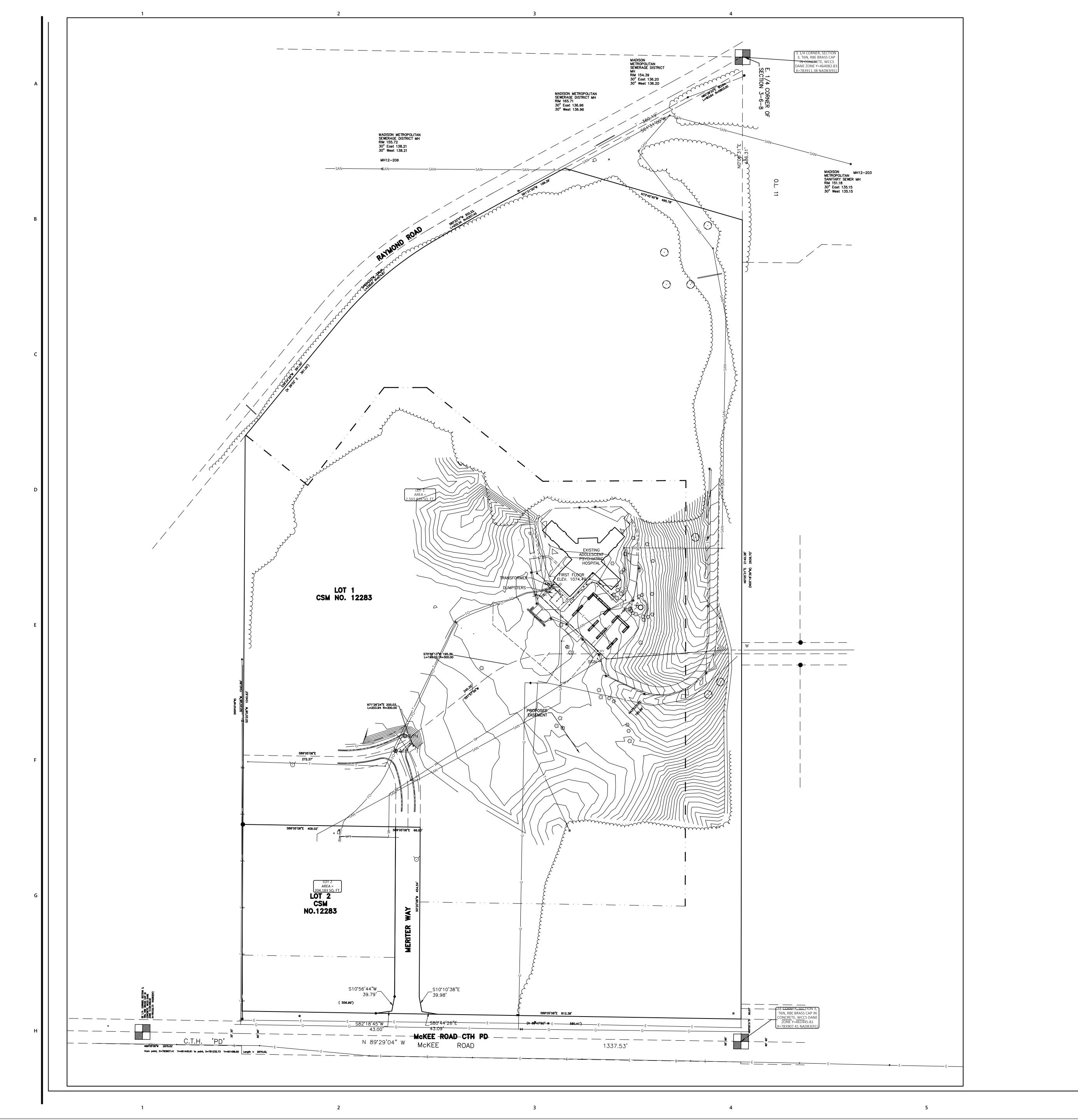
Keyplan

Comm. No. Drawn
3.2017088.00 DJL

TITLE SHEET

Sheet No.

00



UnityPoint Health
Meriter

Child & Adolescent
Psychiatry
Expansion

BWBR

1241 John Q. Hammons Drive, Ste. 5 Madison, WI 53717 608.829.3701



This document may be an electronic file or may be printed from an electronic file provided to the user. It is the sole responsibility of the user to ensure that the content and quality is consistent with the content and quality of the paper documents on file at BWBR.

I hereby certify that this plan, specification or report was prepared by me or under my direct supervision and that I am a duly Licensed Architect under the laws of the State of Wisconsin.

Name
Date Reg. No.

Issued For

Item Date

The bar above is 1" long on a Full Size Sheet. Drawing Scales apply to Full Size Sheets.

LEGAL DESCRIPTION

LOT 1, CSM 12283, DOCUMENT NO. 4366425, VOLUME 25, PAGES 99-102

LOT AREA IS: 2,503,939 SQUARE FEET - 57.48 ACRES
ZONING DESIGNATION IS: CI



CALL DIGGERS HOTLINE

1-800-242-8511

TOLL FREE

WIS STATUTE 182.0175(1974)

REQUIRES MIN. 3 WORK DAYS

NOTICE BEFORE YOU EXCAVATE

ATTENTION: ALL UTILITY LOCATIONS ARE SHOWN FROM FIELD OBSERVATION BASED UPON LOCATES AND/OR INFORMATION RECEIVED FROM OTHER SURVEYS AND VARIOUS UTILITY COMPANIES. BEFORE THE START OF ANY EXCAVATION, A COMPLETE LOCATE OF ALL UTILITIES WITHIN THE CONSTRUCTION AREA SHOULD BE COMPLETED.

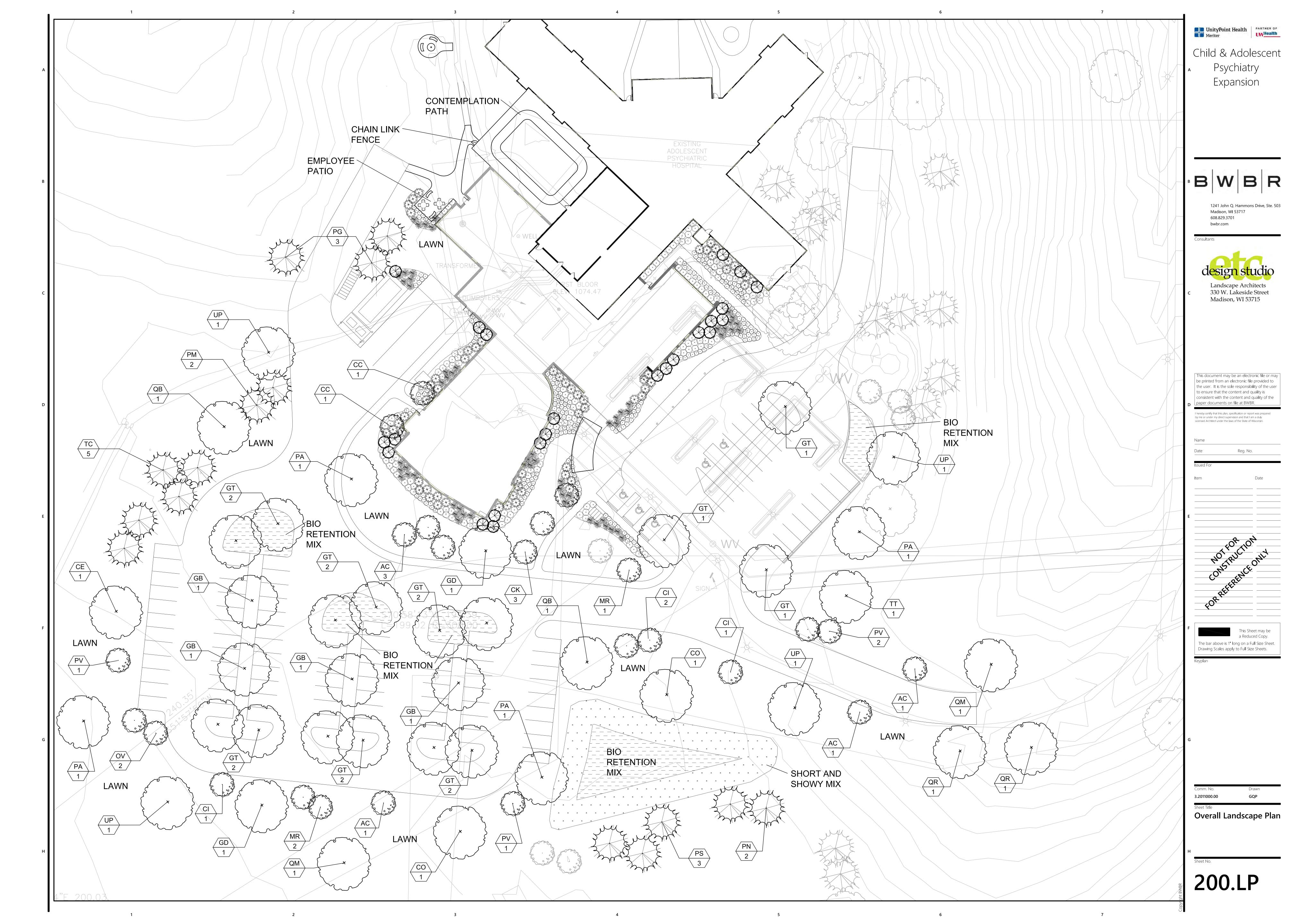
Comm. No. Drawn

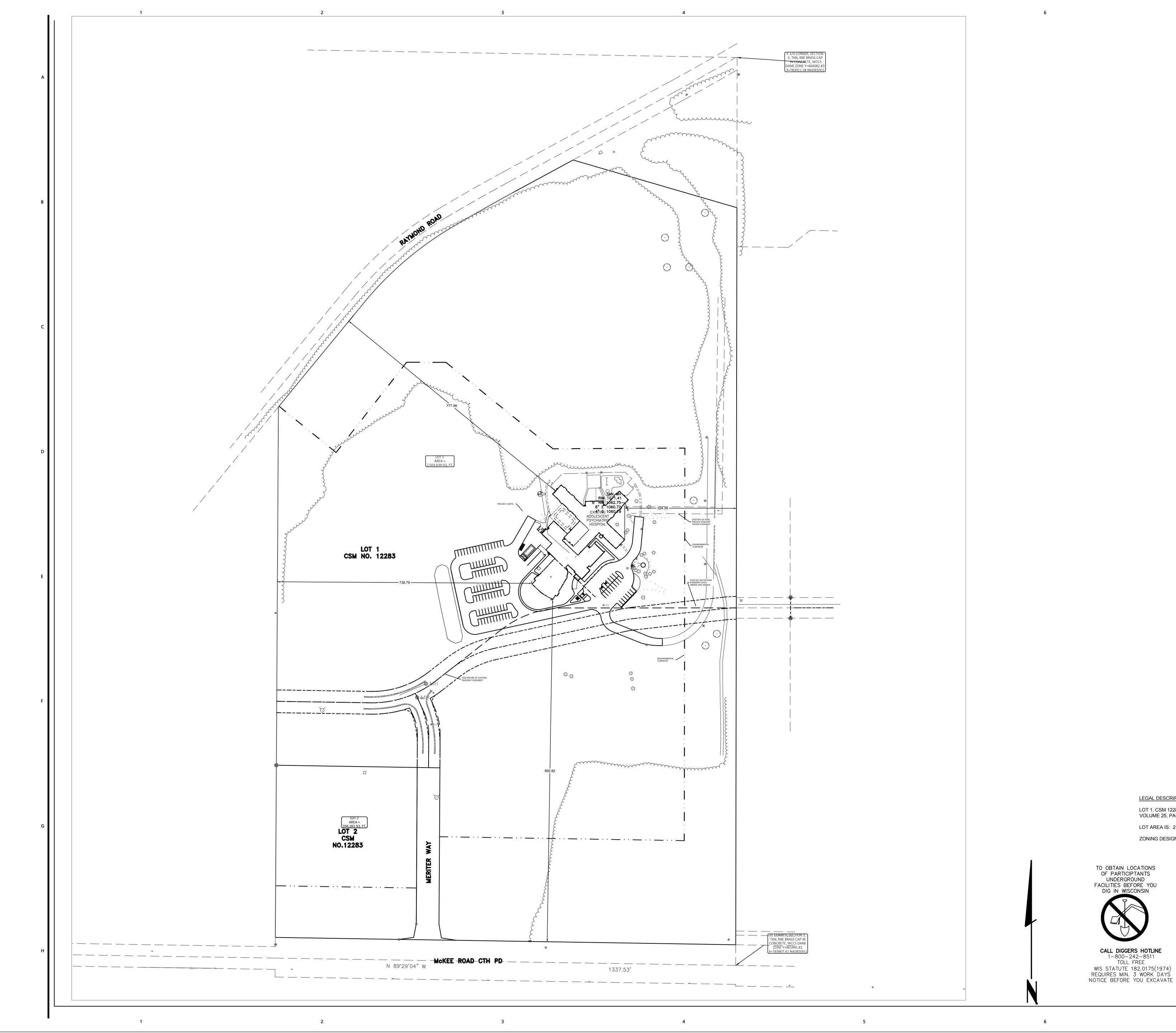
JFT

EXISTING SURVEY

heet No.

200.AS





Child & Adolescent Psychiatry Expansion



1241 John Q. Hammons Drive, Ste. 503



This document may be an electronic file or may be printed from an electronic file provided to the user. It is the sole responsibility of the us to ensure that the content and quality is consistent with the content and quality of the paper documents on file at BWBR.

I hereby certify that this plan, specification or report was prepared by me or under my direct supervision and that I am a duly Licensed Architect under the laws of the State of Wisconsin.

The bar above is 1" long on a Full Size Sheet. Drawing Scales apply to Full Size Sheets.



LEGAL DESCRIPTION LOT 1, CSM 12283, DOCUMENT NO. 4366425, VOLUME 25, PAGES 99-102 LOT AREA IS: 2,503,939 SQUARE FEET - 57.48 ACRES

ATTENTION: ALL UTILITY LOCATIONS ARE SHOWN FROM FIELD OBSERVATION BASED UPON LOCATES AND/OR INFORMATION RECEIVED FROM OTHER SURVEYS AND VARIOUS UTILITY COMPANIES. BEFORE THE START OF ANY EXCAVATION, A COMPLETE LOCATE OF ALL UTILITIES WITHIN THE CONSTRUCTION AREA SHOULD BE COMPLETED.

ZONING DESIGNATION IS: CI

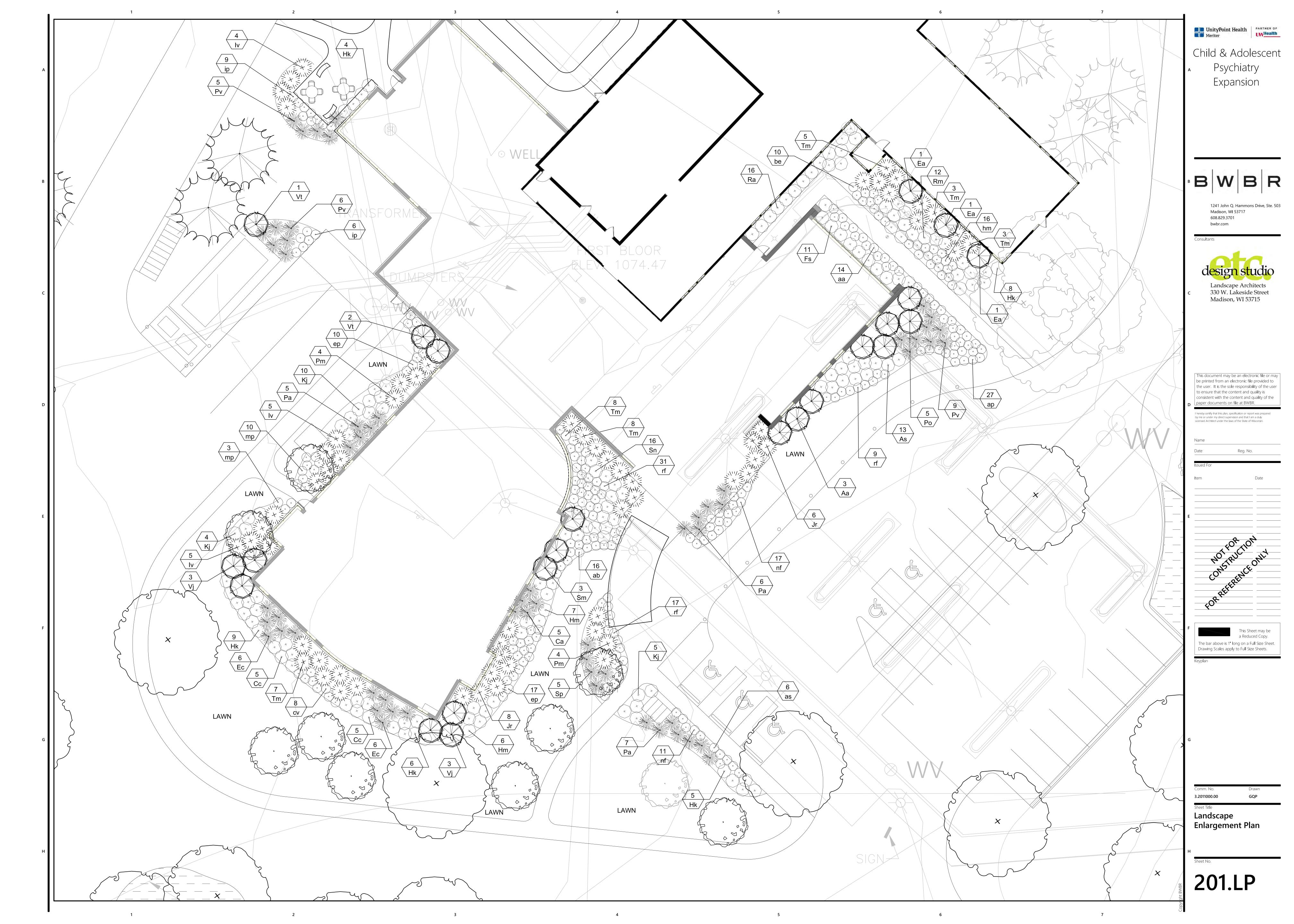
TO OBTAIN LOCATIONS OF PARTICIPTANTS UNDERGROUND FACILITIES BEFORE YOU

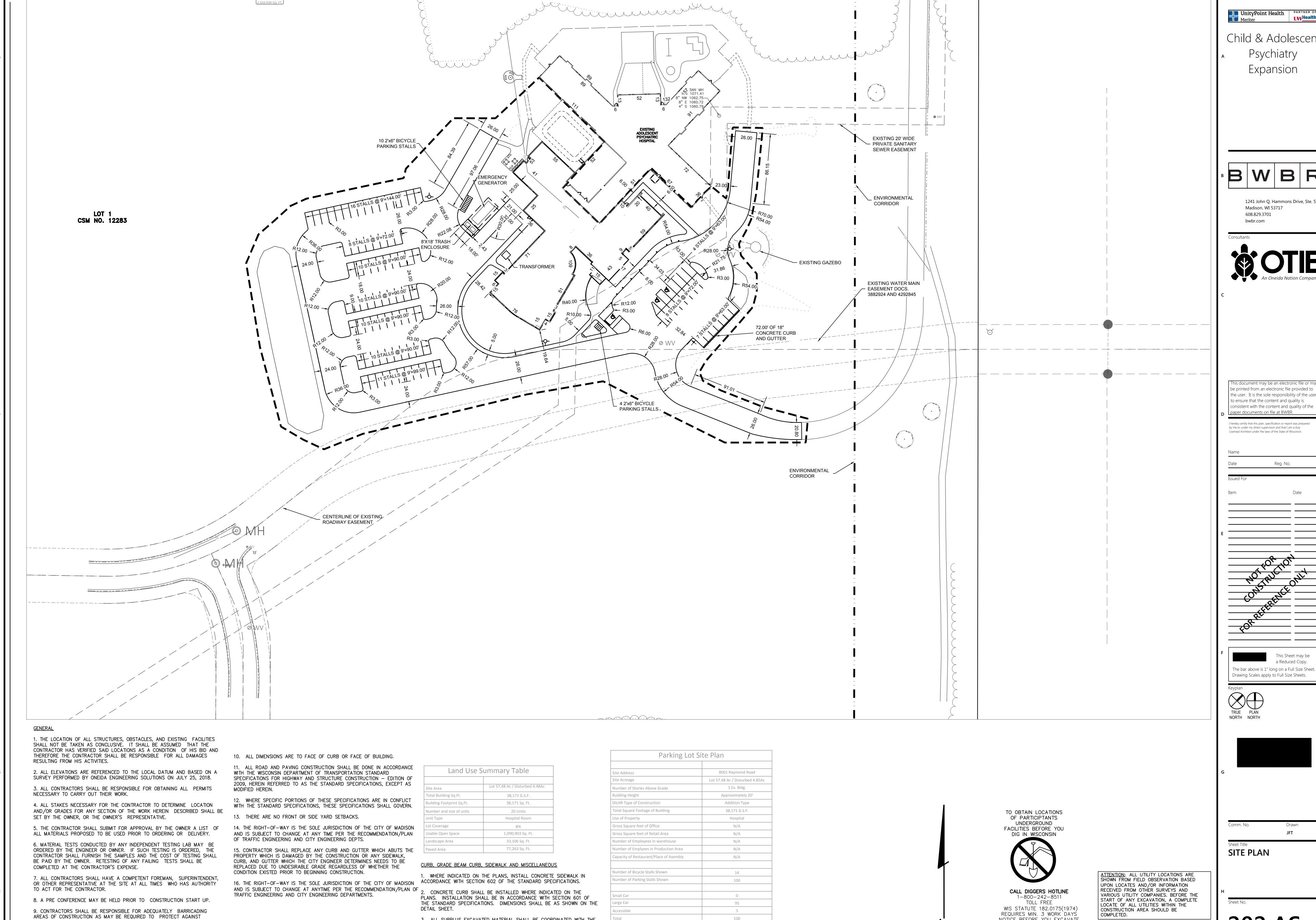
DIG IN WISCONSIN

CALL DIGGERS HOTLINE

1-800-242-8511 TOLL FREE

OVERALL SITE PLAN





Number of Trees Shown

3. ALL SURPLUS EXCAVATED MATERIAL SHALL BE COORDINATED WITH THE

GENERAL CONTRACTOR FOR ITS TEMPORARY LOCATION.

PERSONAL INJURY AS WELL AS WARN TRAFFIC OF THE CONSTRUCTION SITE

OTHER SIGNS MUST BE PRE-APPROVED BY OWNER.

WHERE NECESSARY. SIGNING SHALL BE IN ACCORDANCE WITH THE WISCONSIN DEPARTMENT OF TRANSPORTATION MANUAL OF TRAFFIC CONTROL DEVICES. ALL

Child & Adolescent Psychiatry Expansion

1241 John Q. Hammons Drive, Ste. 503



his document may be an electronic file or may be printed from an electronic file provided to to ensure that the content and quality is consistent with the content and quality of the paper documents on file at BWBR

by me or under my direct supervision and that I am a duly Licensed Architect under the laws of the State of Wisconsin.



NOTICE BEFORE YOU EXCAVATE

LANDSCAPE PLANT LEGEND

	Botanical name	Common Name	Size	Root	Quanity	Remarks
SHA	ADE TREES					
CE	Celtis occidentalis	Common Hackberry	3" Cal.	B&B		
СО	Carya ovata	Shagbark Hickory	3" Cal.	B&B		
GB	Ginko biloba	Ginko Tree	3" Cal.	B&B		
GT	Gleditsia tricanthos 'Skyline'	Skyline Honeylocust	3" Cal.	B&B		
GD	Gymnocladus dioicus	Kentucky Coffeetree	3" Cal.	B&B		
PA	Platanus x acerfolia	American Sycamore	3" Cal.	B&B		
QB	Quercus bicolor	Swamp White Oak	3" Cal.	B&B		
QM	Quercus macrocarpa	Bur Oak	3" Cal.	B&B		
QR	Quercus rubra	Red Oak	3" Cal.	B&B		
TT	Tilia tomentosa	Silver Linden	3" Cal.	B&B		
UP	Ulmus x 'Pioneer'	Pioneer Elm	3" Cal.	B&B		
EVE	L RGREEN TREES		J Gai.	1 505		
PG	Picea glauca	White Spruce	6' - 8' HT.	B&B		
PM	Pseudotsuga menziensii	Douglas Fir	6' - 8' HT.	B&B		
PN	Pinus nigra	Austrian Pine	6' -8' HT.	B&B		
PS	Pinus strobus	Eastern White Pine	6' -8' HT.	B&B		
TC	Tsuga canadensis	Canadian Hemlock	4' -6' HT.	B&B		
	RNAMENTAL TREES	2	7 - 0 111.			
AC	Amelanchier x grandiflora	Autumn Brilliance Serviceberry	5-6' HT.	B&B	1	
CC	'Autmn Brilliance' Carpinus caroliniana	American Hornbeam	2"-3"Cal.	B&B		
CK	Cornus kousa	(Musclewood) Kousa Dogwood	5-6' HT.	B&B		
CI	Crataegus crus-galli	Thornless Cockspur Hawthorn	2" Cal.	B&B		
MR	var inermis	·		B&B		
	Malus 'Red Jewel' Ostrya virginiana	Red Jewel Crabapple American Hophornbean	2" Cal. 2"-3" Cal.	B&B		
OV		Canada Red Chokecherry	2" Cal.			
PV SHRU	Prunus virginiana 'Schubert'	Canada Ned Chokecherry	Z Gai.	B&B		
	ово П Aronia arbutifolia	Brilliant Red Chokeberry	3 gal	B&B	<u> </u>	
Aa As	'Brilliantissima' Amelanchier stoleniffera	Running Serviceberry	1 gal	B&B		
Cc	Caryopteris x clandonensis	Arthur Simmonds Caryopteris	3 gal	Pot		
	Arthur Simmonds	Sunrise Forsythia	3 gal	Pot		
Fs	Forsythia x 'Sunrise'	Dwarf Burning Bush	3 gal	Pot		
Ea 	Euonymus alatus 'Compactus'	_	_			
Hm	Hydrangea macropylla 'Bailmer'	Endless Summer Hydrangea	3 gal	Pot Pot		
Hk	Hypericum kalmianum	St. Johns Wort	2 gal			
Kj	Kerria Japonica	Japenese Kerria	2 gal.	Pot		
Po	Physocarpus opulifolius ' Nanus' Rhus aromatica 'Grow Low'	Dwarf Ninebark 'Gro low' Sumac	3 gal.	CG		
Ra			2 gal	CG		
Rg	Rhus glabara Ribes alpinum	Smooth Sumac Green Mound	5 gal	Pot		
Rm	'Green Mound'	Alpine Currant	2 gal	Pot		
Sn	Spirea nipponica 'Snowmound'	Snowmound spirea	2 gal	Pot		
Sm	Syringa patula 'Miss Kim"	Miss Kim Lilac	3 gal	Pot		
Vj	Viburnum x juddi	Judd Viburnum	5 gal	B&B		
Vt	Viburnum trilobum 'Spring Green'	Spring Green American Cranberrybush Viburnum	5 gal	B&B		
GRAS	SSES	L K-d F	•	•		
	Calamagrostis x acutifolia 'Karl Foerster'	Karl Foerster's Feather Reed Grass	1 Gal.	CG		
Ca	Tall Footstol			1		
Ca Ec	Elymus canadensis	Canadian Wild Rye	1 Gal.	CG		
		Canadian Wild Rye Dwarf Fountain Grass	1 Gal. 2 Gal.	CG CG		

Sporobolus heterolepis

Prairie Dropseed

2 Gal.

CG

lv	Illex veticillat	a	Winterbe	rry			5 Gal.	CG	I			
Jr	Juniperus rar	mlooo	Ramlosa	iunina	.r		5 Gal.	CG				
 Гт	Taxus taunto		Taunton	-			5 Gal.	CG				
	_		_				5 Gal.	CG				
² m	Pinus mugo v	zar. mugo	Mugo Pin				J Gai.					
	1											
ab	Amsonia 'Blu	ue Starflower'	Blue Sta		er ———		1 Gal.	Container				
a	Astilbe x are		Fanal As	stilbe			1 Gal.	Container				
р	Aster novae- 'Purple D	ome'	Purple D	ome			1 Gal.	Container				
s	Aster novae- 'Septemb		Septeml	per Ru	uby Aster		1 Gal.	Container				
е	Bergenia co	rdifolia	Heartlea	f Berg	enia		1 Gal.	Container				
V	Coreopsis ve 'Zagreb'	erticillata	Zagreb 0	Coreo	psis		1 Gal.	Container				
p	 	urpurea 'Magnus'	Magnus	Purpl	e Coneflov	wer	1 Gal.	Container				
ım	Heuchera m 'Purple Pala		Purple F	alace	Coralbells	5	1 Gal.	Container				
ıs	Hosta siebol	diana	Francis	Williar	ms Hosta		1 Gal.	Container				
)	'Francis Willi Liatrus pync		Prairie E	 Nazino	netar		1 Gal.	Container				
, .p	Monarda 'Pet	•			Beebalm							
	+	ennii 'Walkers'	Walkers				1 Gal.	Container				
	 '				ack-eyed		1 Gal.	Container				
f	Rudbeckia fu	ılgida 'Goldstrum'	Sus			<u> </u>	1 Gal.	Container				
Bio-	Retentiion Seed	Mix				Bio-F	Retentiion Seed Mi	X				
VILDFLO	OWERS	COMMON NAME	COLOR	HEIGHT	BLOOM		FLOWERS	COMMON NAME		COLOR	HEIGHT	BLO
	incarnata	Marsh (Red) Milkweed Heath Aster	Red White	3-5' 2-4'	June-Aug		n cernuum rpha canescens	Nodding Onion Leadplant		Pink Purple	1-2' 1-3'	July-/ June-/
	ae-angliae	New England Aster	Purple	1-2'	Aug-Oct Sep-Oct		egia canadensis	Wild Columbine	- 1	Red	1-3'	Apr-J
	eucantha (alba)	White Wild Indigo	White	3-5'	May-June	l '	pias incarnata pias tuberosa	Marsh (Red) Milkwe Butterfly Weed	ea	Red Orange	3-5' 2-3'	June- June-
	la americana becarpa	Tall Bellflower Wild Senna	Yellow	2-5' 4-6'	July-Oct Aug-Sep		pias tuberosa pias verticillata	Whorled Milkweed		Cream	2-3 1-2'	July-
	rista fasciculata	Partridge Pea	Yellow	1-3'	June-Aug		azureus	Sky Blue Aster		Blue	1-3'	Aug-
	a purpurea	Purple Coneflower	Purple	3-4'	July-Aug July-Aug		laevis	Smooth Blue Aster		Blue	3-5'	Aug-
	ım perfoliatum	Boneset	White	2-5'	July-Sep	Aster	novae-angliae	New England Aster		Purple	1-2'	Sep-
	cnostachya	Prairie Blazing Star	Purple	2-4'	July-Sep	Baptis	sia australis	Blue Wild Indigo		Blue	3-5'	May-
atris spi		Marsh Blazing Star	Purple	3-4'	July-Sep	Baptis	sia leucantha (alba)	White Wild Indigo		White	3-5'	May-J
obelia ca	ardinalis	Cardinal Flower	Red	3-5'	July-Sep		sia leucophaea (bracteata)	Cream Wild Indigo		Cream	1-2'	May-J
	philitica	Great Blue Lobelia	Blue	1-2'	July-Sep	Cham	naecrista fasciculata	Partridge Pea		Yellow	1-3'	June-
	fistulosa	Wild Bergamot	Lavender	2-4'	June-Aug	Corec	psis lanceolata	Lance-Leaf (Sand) C	oreopsis	Yellow	1-3'	May-
	on digitalis	Foxglove Beard Tongue	White	1-3'	May-July	Corec	opsis palmata	Prairie Coreopsis		Yellow	1-2'	June-
	gia virginiana	Obedient Plant	Blue	2-3'	July-Sep	Dalea	candida	White Prairie Clover		White	1-2'	June-
•	emum virginianum	Mountain Mint	White	1-3'	July-Sep	Dalea	purpurea	Purple Prairie Clove	r	Purple	1-2'	June-
atibida p		Yellow Coneflower	Yellow	4-5'	July-Aug	Echin	acea pallida	Pale Purple Coneflo	wer	Purple	3-5'	June-
udbecki		Black-Eyed Susan	Yellow	1-3' 4-5'	June-Sep	Echin	acea purpurea	Purple Coneflower		Purple	3-4'	July-
	a subtomentosa laciniatum	Sweet Black-Eyed Susan Compass Plant	Yellow	4-5'	July-Sep June-Sep	Eryng	ium yuccifolium	Rattlesnake Master		White	3-4'	July-
	terebinthinaceum	Prairie Dock	Yellow	4-9'	July-Sep	l '	psis helianthoides	Early Sunflower		Yellow	3-5'	June-
	ohioensis	Ohio Goldenrod	Yellow	1-3'	July-Sep		nthus occidentalis	Western Sunflower		Yellow	2-3'	Aug-
_	m dasycarpum	Purple Meadow Rue	Cream	3-6'	June-July		saspera	Rough Blazing Star		Purple	1-3'	Aug-
	ntia ohiensis	Ohio Spiderwort	Blue	2-4'	May-July		s pycnostachya	Prairie Blazing Star		Purple	2-4'	July-
erbena l	hastata	Blue Vervain	Blue	3-5'	July-Sep		ia cardinalis	Cardinal Flower		Red	3-5'	July-
							us perennis arda fistulosa	Wild Lupine Wild Bergamot		Blue Lavender	1-3' 2-4'	May-June-
RASSES	s, SEDGES & RUSHES	COMMON NAME	COLOR	HT	BLOOM		emon cobaea	Showy Beard Tongu	e	Purple	1-2'	May-
romus c	<u>, </u>	Fringed Brome	Green	2-4'	June-July		emon digitalis	Foxglove Beard Ton		White	1-3'	May-
	ostis canadensis	Blue Joint Grass	Green	3-6'	June-Aug		emon grandiflorus	Large-Flowered Bea		Lavender	1-3'	June-
arex beb		Bebb's Oval Sedge	Green	1-2'	June-July		ntilla arguta	Prairie Cinquefoil		White	1-2'	June-
arex cra arex crir		Crawford's Sedge Fringed Sedge	Green	1-3' 1-3'	June-July		anthemum virginianum	Mountain Mint		White	1-3'	July-
arex crir arex stip		Fringed Sedge Common Fox Sedge	Green Green	1-3'	June-July June-July		ida pinnata	Yellow Coneflower		Yellow	4-5'	July-
	pinoidea	Brown Fox Sedge	Green	1-3'	Apr-May		eckia fulgida speciosa	Showy Black-Eyed S	usan	Orange	2-4'	July-
	anadensis	Canada Wild Rye	Green	3-5'	June-Oct		eckia hirta	Black-Eyed Susan		Yellow	1-3'	June-
	rginicus	Virginia Wild Rye	Green	3-5'	July-Aug		eckia subtomentosa	Sweet Black-Eyed St	ısan	Yellow	4-5'	July-
lyceria g		Reed Manna Grass	Green	3-5'	June-July		a humilis	Wild Petunia		Lavender	1-2'	July-
lyceria s	striata	Fowl Manna Grass	Green	2-5'	June-July		e regia	Royal Catchfly Old Field Goldenrod		Red Yellow	1-4' 1-2'	July-
RASSE	s, SEDGES & RUSHES	COMMON NAME	COLOR	нт	BLOOM		ago nemoralis ago ohioensis	Old Field Goldenrod Ohio Goldenrod		Yellow	1-2' 1-3'	Aug- July-
incus ef		Common Rush	Green	1-2'	May-July							
	virgatum	Switchgrass	Green	4-6'	May-Sep		DFLOWERS ago rigida	Stiff Goldenrod		COLOR Yellow	HT 3-5'	BLO July-
cirpus at	trovirens	Dark-Green Bulrush	Green	3-5'	July-Aug		ago rigida ago sciaphila	Cliff Goldenrod		Yellow	1-2'	July- July-
cirpus cy	perinus	Wool Grass	Green	3-5'	July-Aug		ago sciapnila ago speciosa	Showy Goldenrod		Yellow	3-5'	July-
							ago speciosa escantia bracteata	Prairie Spiderwort		Purple	1-2'	May-
							escantia practeata	Ohio Spiderwort		Blue	2-4'	May-
							escantia oniensis ena stricta	Onio Spiderwort Hoary Vervain		Purple	1-3'	July-
							ena stricta nicastrum virginicum	Culver's Root		White	3-5'	July- July-
						Zizia a	aptera	Heart-Leaved Golde	n Alexanders	Yellow	1-3'	May-
						GRAS	SSES, SEDGES & RUSHES	COMMON NAME		COLOR	нт	BLO
							-					
						Agro	oyron trachycaulum	Slender Wheatgrass		Green	2-3'	Apr-N
							oyron trachycaulum eloua curtipendula	Slender Wheatgrass Side Oats Grama		Green	2-3' 1-3'	
						Boute Brom	elcua curtipendula us kalmii	Side Oats Grama Prairie Brome			1-3' 1-3'	July-
						Boute Brom	eloua curtipendula	Side Oats Grama Prairie Brome Copper-Shouldered		Green Green Green	1-3' 1-3' 1-3'	July- June- June-
						Boute Brom Carex Carex	eloua curtipendula us kalmii a bicknellii a brevior	Side Oats Grama Prairie Brome Copper-Shouldered Plains Oval Sedge		Green Green Green	1-3' 1-3' 1-3' 1'	Apr-N July-/ June June Apr-N
						Boute Brom Carex Carex Carex	eloua curtipendula us kalmii s bicknellii	Side Oats Grama Prairie Brome Copper-Shouldered		Green Green Green	1-3' 1-3' 1-3'	July- June- June-

Koeleria cristata (macrantha) Schizachyrium scoparium

Sporobolus heterolepis

Little Bluestem

Prairie Dropseed

Green 1-2' June-Sep

Green 2-3' June-Aug

Green 2-3' July-Aug



CITY OF MADISON LANDSCAPE WORKSHEET

Section 28.142 Madison General Ordinance

cet Location /	Address 8001 Raymond Road, Madison, WI 53719
ne of Project	Unity Point Meriter Child Psych
	Mike Brasser
act Phone	Contact Email mike.brasser@unitypoint.org

** Landscape plans for zoning lots greater than ten thousand (10,000) square feet in size MUST be prepared by a registered landscape architect. **

Landscape Calculations and Distribution

Required landscaped areas shall be calculated based upon the total developed area of the property. Developed area is defined as all parts of the site that are not left in a natural state within a single contiguous boundary, including building footprints, parking and loading areas, driveways, internal sidewalks, patios, and outdoor activity areas. Developed area does not include other land within required setbacks and natural areas on the same property that are left undisturbed.

(a) One (1) landscape unit shall be provided for each three hundred (300) square feet of developed area, with the exception of the IL and the IG districts as specified in (b) below.

Total square footage of developed area _____195,145 Developed area divided by three hundred (300) square feet = 651 Landscape Units

(b) Within the Industrial – Limited (IL) and Industrial – General (IG) districts, one (1) landscape unit shall be provided for every six hundred (600) square feet of developed area.

Total square footage of developed area ____ Developed area divided by six hundred (600) square feet = _____ Landscape Units

(c) One landscape unit consists of five (5) landscape points. Landscape points are calculated as shown in the following table.

Landscape units multiplied by five (5) landscape points = 3255 Total Points Required

Tabulation of Points and Credits

Use the table to indicate the quantity and points for all existing and proposed landscape elements. Calculations yielding a fraction up to one-half (1/2 or 0.5) shall be rounded down to the nearest whole number; fractions of more than one half (1/2) shall be rounded up.

Dlant Trans/Florant	Minimum Size at	Daimte		Existing caping	New/ Proposed Landscaping		
Plant Type/ Element	ant Type/ Element Installation Points		Quantity	Points Achieved	Quantity	Points Achieved	
Overstory deciduous tree	2½ inch caliper	35	13	455	39	1365	
Ornamental tree	1 1/2 inch caliper	15	4	60	17	375	
Evergreen tree	3 feet tall	15	9	135	15	225	
Shrub, deciduous	18" or 3 gallon container size	2	6	12	164	328	
Shrub, evergreen	18" or 3 gallon container size	3	1	3	62	186	
Ornamental grasses	18" or 3 gallon container size	2	8	16	48	96	
Ornamental/ decorative fencing or wall	n/a	4 per 10 lineal ft.					
Sub Totals				681		2610	

Total Number of Points Provided 3256

3/2013

UnityPoint Health
Meriter

UnityPoint Health

Child & Adolescent Psychiatry Expansion

BWBR

1241 John Q. Hammons Drive, Ste. 503 Madison, WI 53717 608.829.3701

Consultants

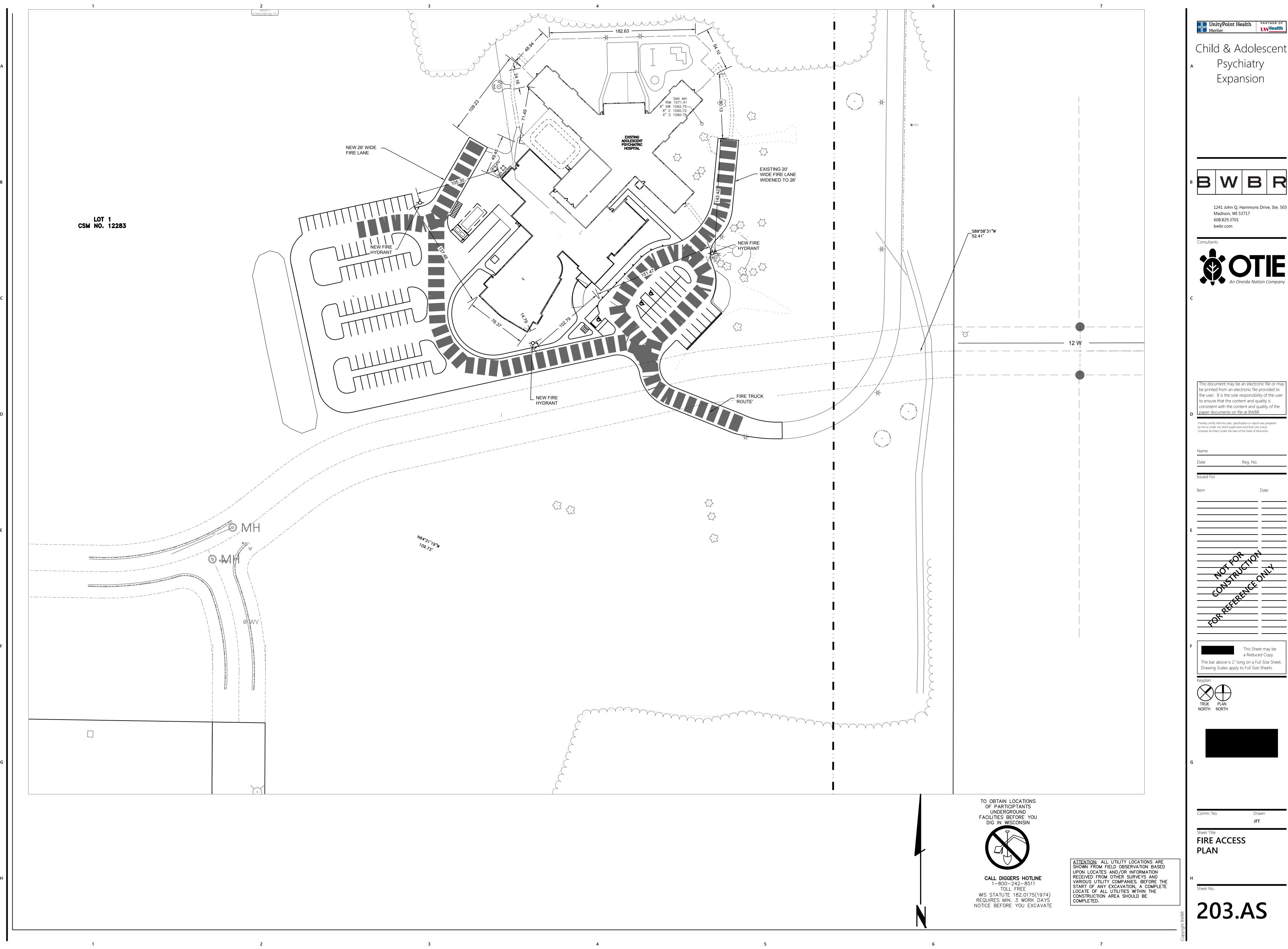


This document may be an electronic file or may be printed from an electronic file provided to to ensure that the content and quality is consistent with the content and quality of the paper documents on file at BWBR. I hereby certify that this plan, specification or report was prepared by me or under my direct supervision and that I am a duly Reg. No.

This Sheet may be The bar above is 1" long on a Full Size Sheet. Drawing Scales apply to Full Size Sheets.

Planting Schedule **Points Sheet**

202.LP

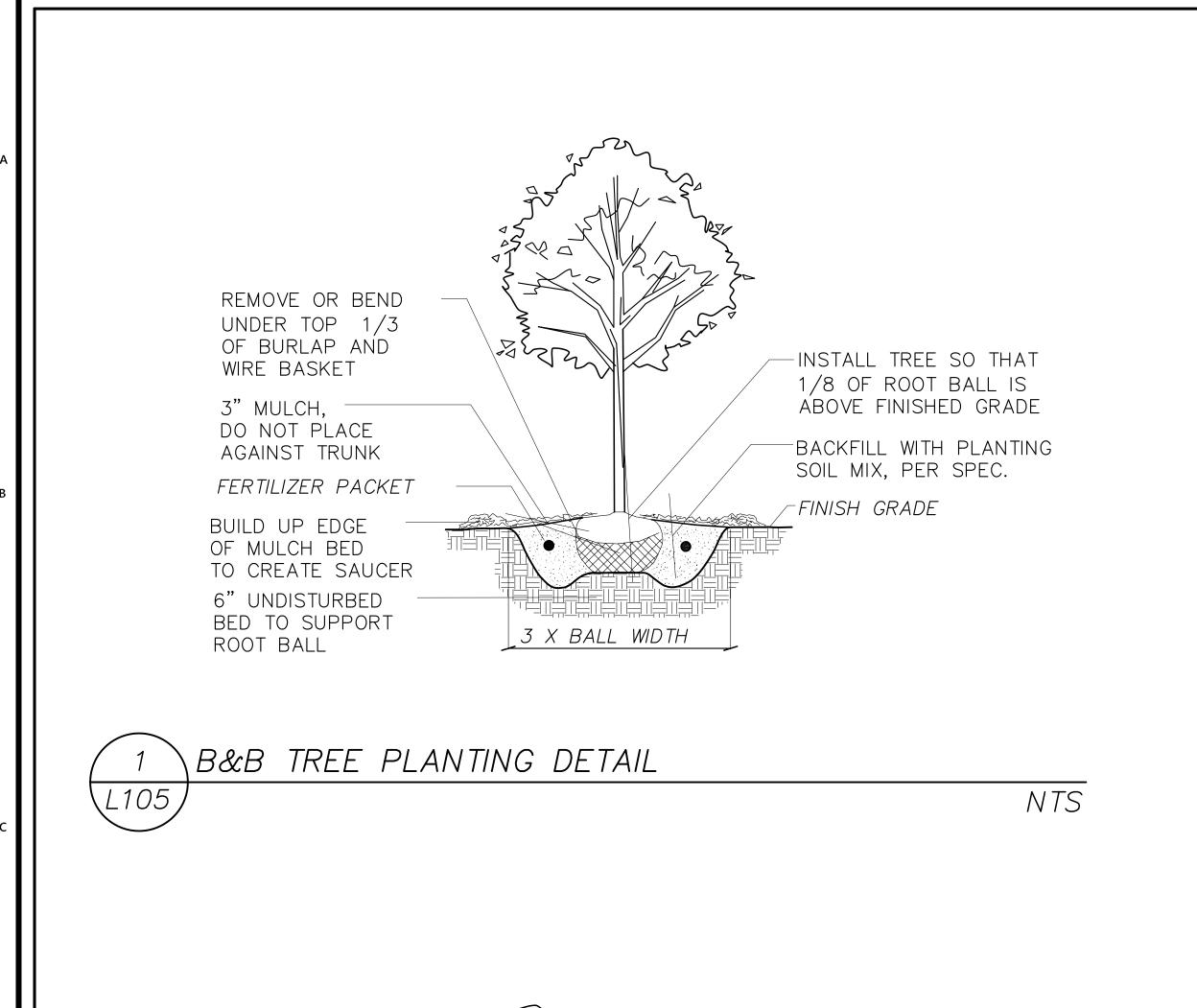


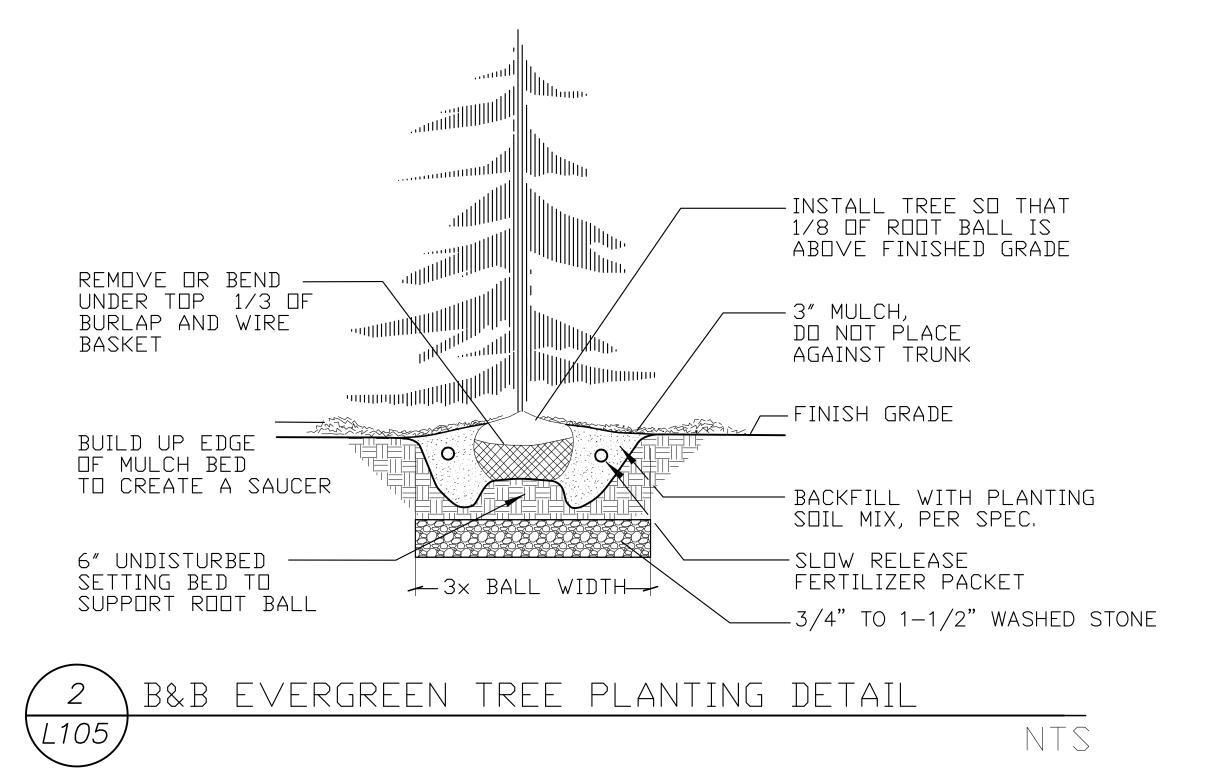
Child & Adolescent

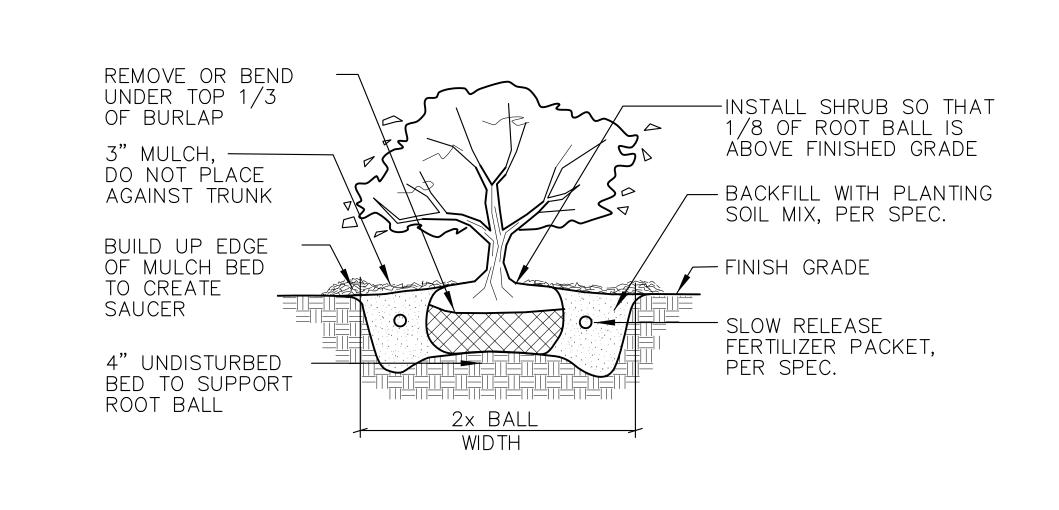
1241 John Q. Hammons Drive, Ste. 503 Madison, WI 53717



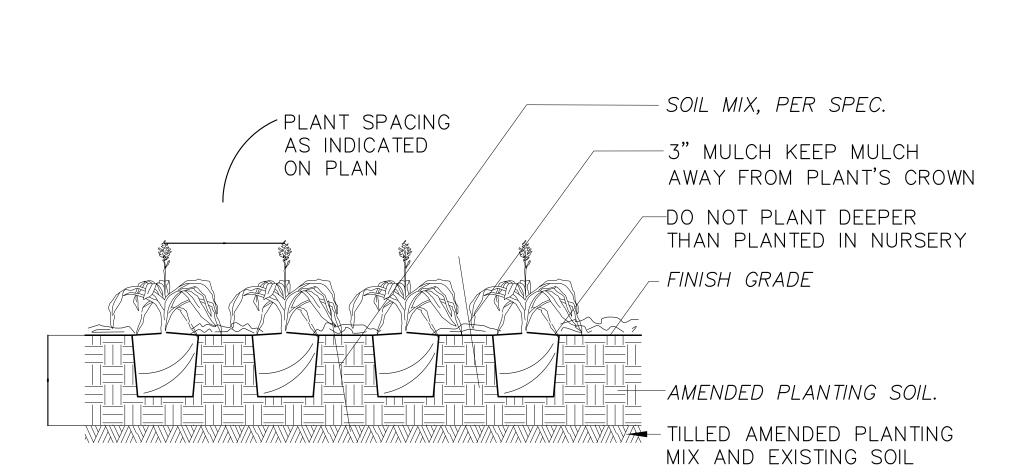


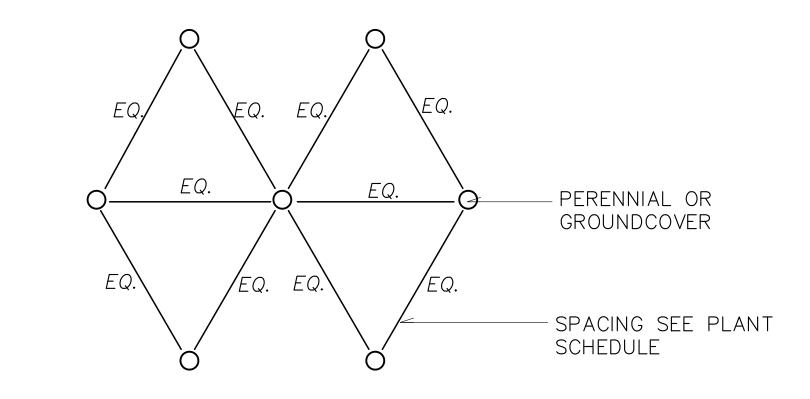






\B&B SHRUB PLANTING DETAIL







2x BALL WIDTH

3" MULCH, ——— DO NOT PLACE AGAINST TRUNK

BUILD UP EDGE

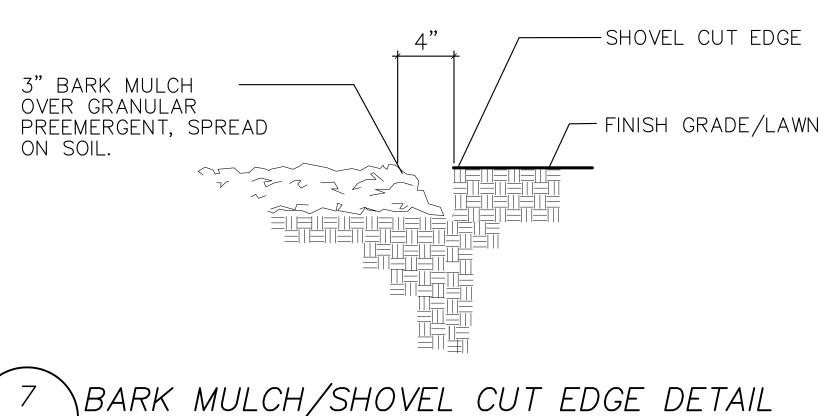
OF MULCH BED

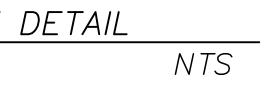
TO CREATE

SAUCER









DO NOT PLANT DEEPER

BACKFILL WITH PLANTING

SOIL MIX, PER SPEC.

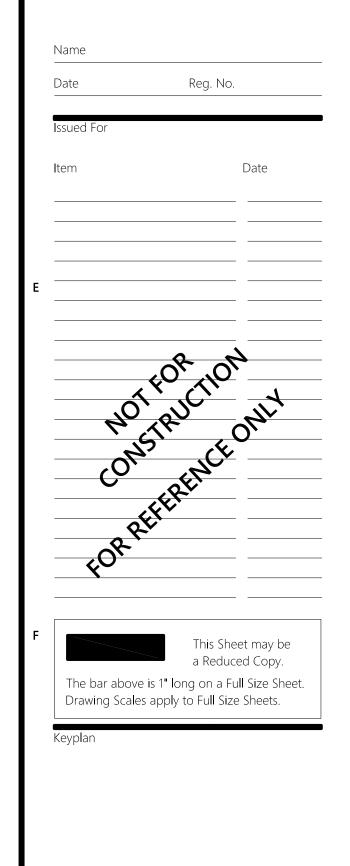
- FINISH GRADE

PER SPEC.

SLOW RELEASE

FERTILIZER PACKET,

THAN PLANTED AT NURSERY



UnityPoint Health
Meriter

UnityPoint Health

Child & Adolescent

Psychiatry

Expansion

WBR

1241 John Q. Hammons Drive, Ste. 503

Landscape Architects 330 W. Lakeside Street

This document may be an electronic file or may

be printed from an electronic file provided to the user. It is the sole responsibility of the user

consistent with the content and quality of the

to ensure that the content and quality is

by me or under my direct supervision and that I am a duly

Licensed Architect under the laws of the State of Wisconsin.

paper documents on file at BWBR.

Madison, WI 53715

Madison, WI 53717

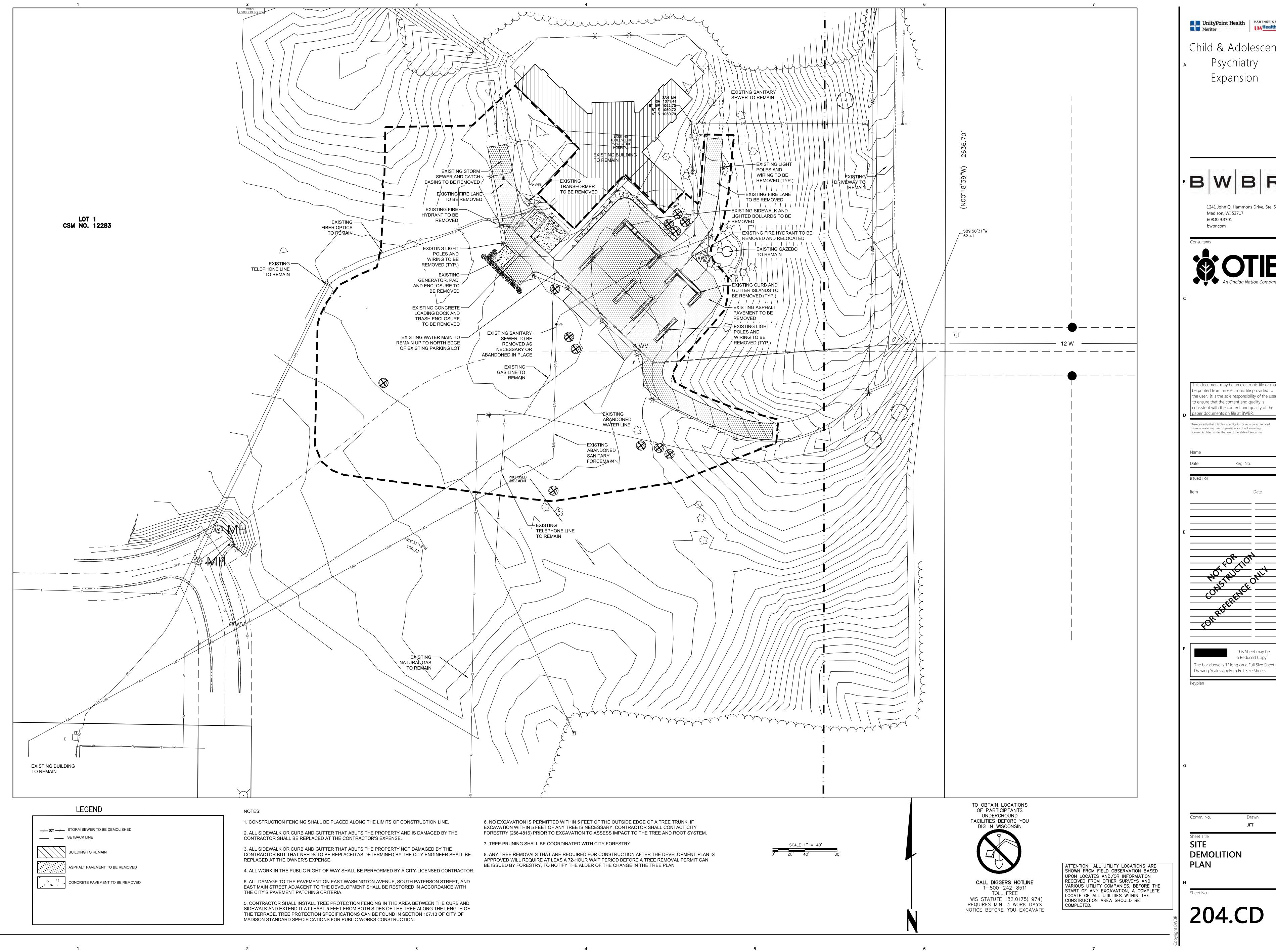
608.829.3701

В

NTS

203.LP

Landscape Details



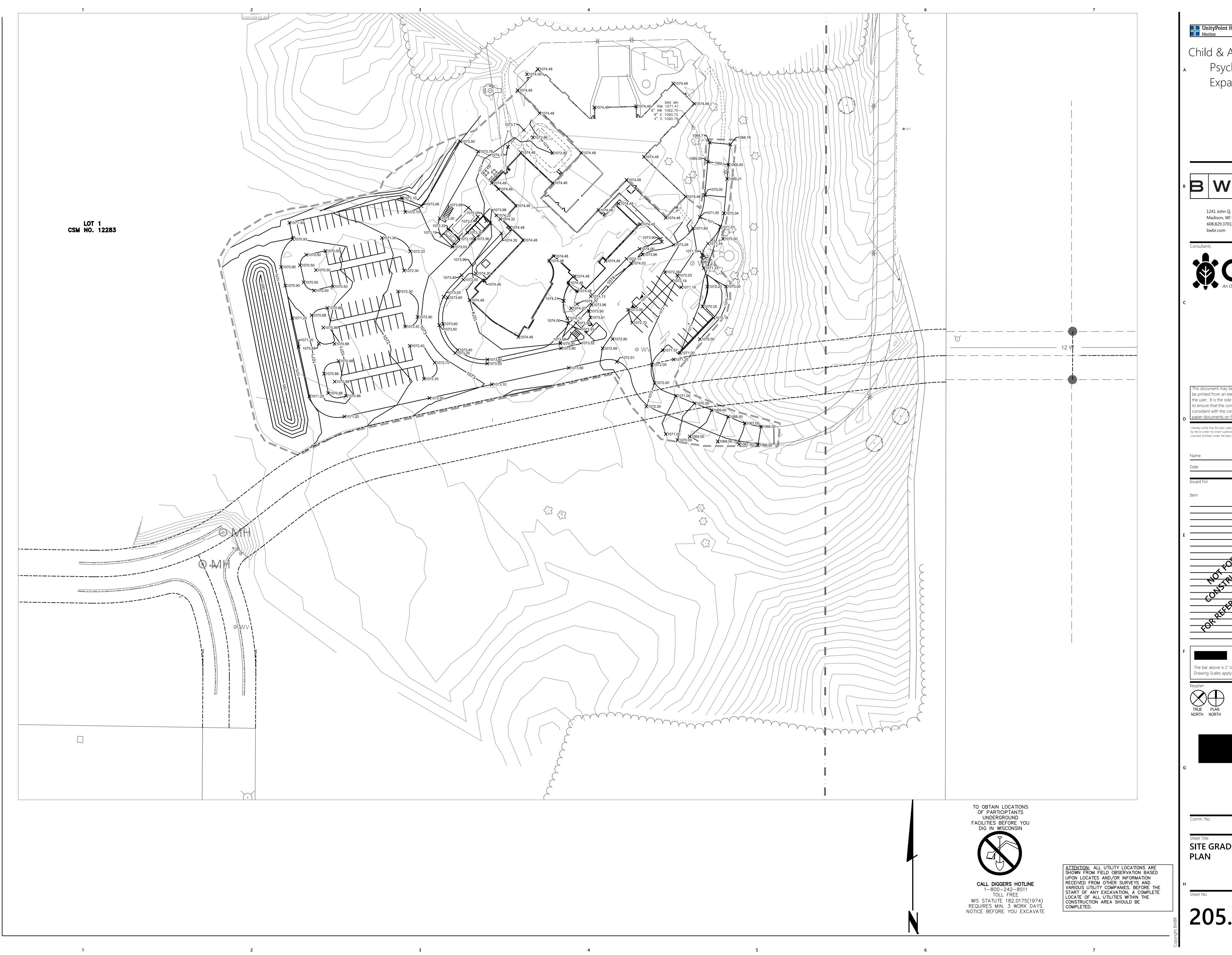
Child & Adolescent Psychiatry Expansion

1241 John Q. Hammons Drive, Ste. 503



This document may be an electronic file or may be printed from an electronic file provided to the user. It is the sole responsibility of the us to ensure that the content and quality is consistent with the content and quality of the paper documents on file at BWBR.

by me or under my direct supervision and that I am a duly Licensed Architect under the laws of the State of Wisconsin.



Child & Adolescent Psychiatry Expansion

1241 John Q. Hammons Drive, Ste. 503 Madison, WI 53717



This document may be an electronic file or may be printed from an electronic file provided to the user. It is the sole responsibility of the use to ensure that the content and quality is consistent with the content and quality of the paper documents on file at BWBR.

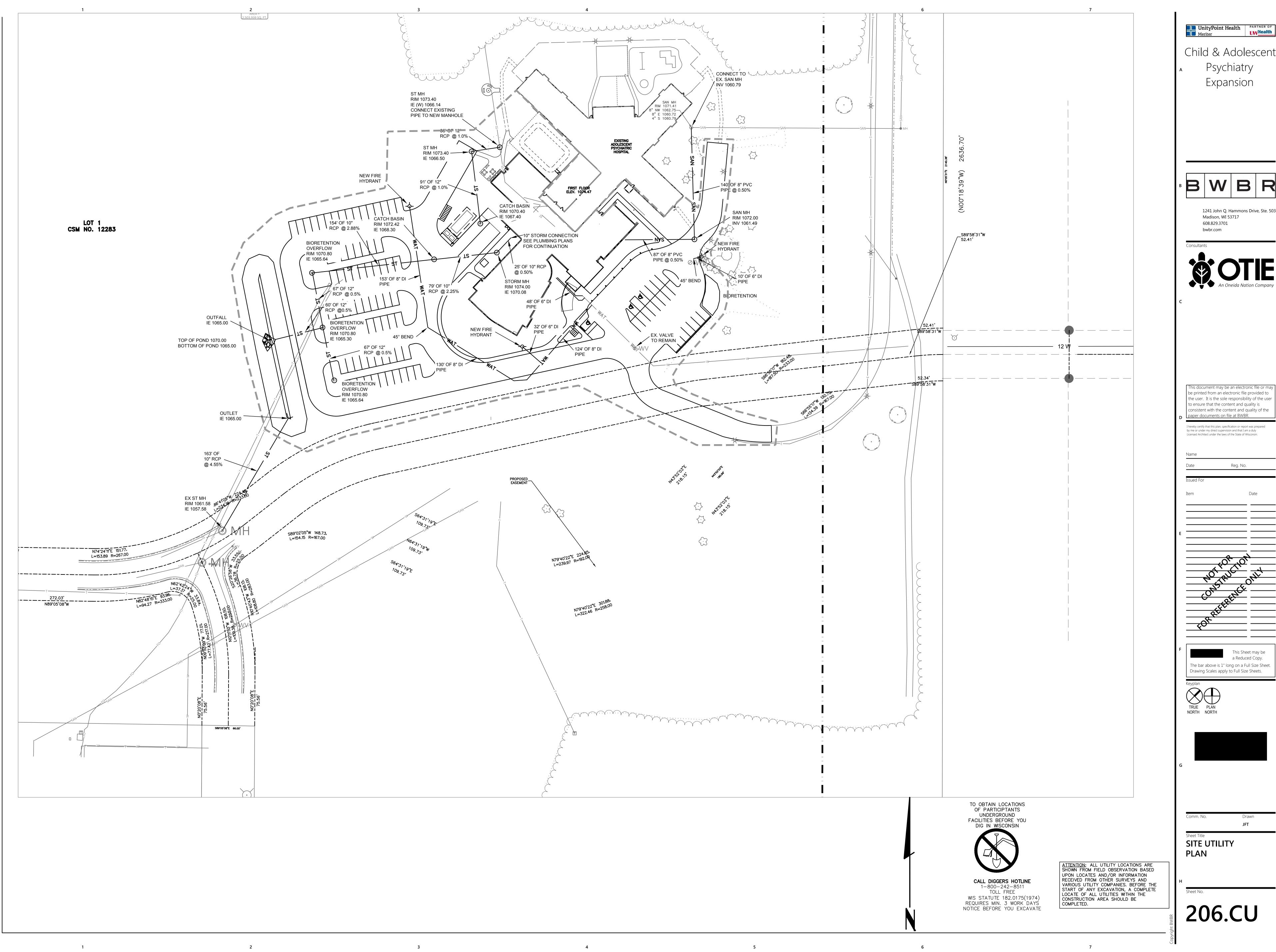
I hereby certify that this plan, specification or report was prepared by me or under my direct supervision and that I am a duly Licensed Architect under the laws of the State of Wisconsin.

The bar above is 1" long on a Full Size Sheet. Drawing Scales apply to Full Size Sheets.



SITE GRADING

205.CG



UnityPoint Health
Meriter

Child & Adolescent Psychiatry Expansion

1241 John Q. Hammons Drive, Ste. 503



be printed from an electronic file provided to to ensure that the content and quality is consistent with the content and quality of the paper documents on file at BWBR.



SITE UTILITY

206.CU

EXISTING SITE CONTEXT





UnityPoint Health
Meriter

PARTNER OF

Child & Adolescent

Psychiatry

Expansion



1241 John Q. Hammons Drive, Ste. 5 Madison, WI 53717 608.829.3701 bwbr.com

Consultants

This document may be an electronic file or may be printed from an electronic file provided to the user. It is the sole responsibility of the user to ensure that the content and quality is consistent with the content and quality of the paper documents on file at BWBR.

I hereby certify that this plan, specification or report was prepared by me or under my direct supervision and that I am a duly Licensed Architect under the laws of the State of Wisconsin.

Name

E Reg. No.

Issued For

Item Date

CONTROL

CONT

This Sheet may be a Reduced Copy.

The bar above is 1" long on a Full Size Sheet.

Drawing Scales apply to Full Size Sheets.

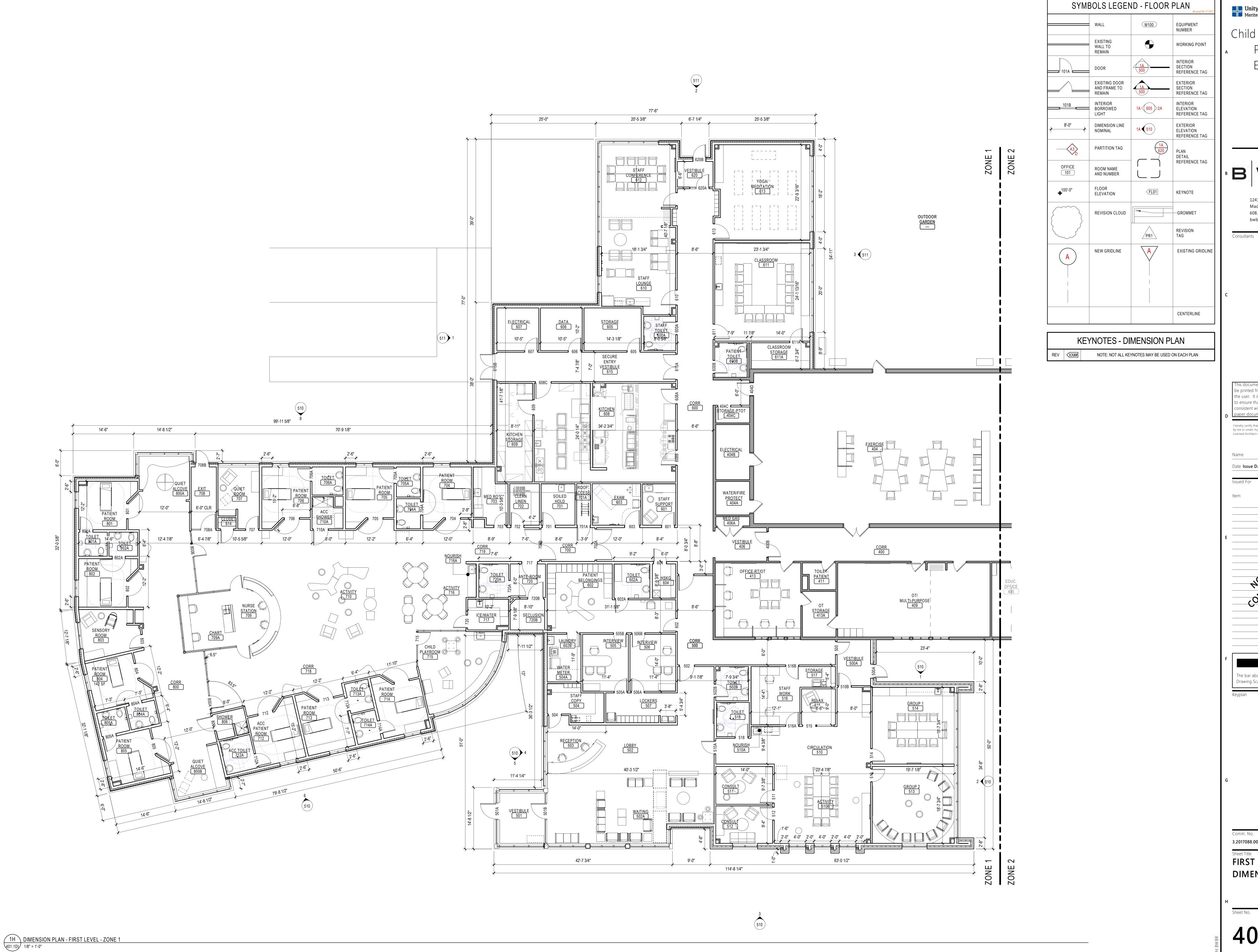
Keyplan

Comm. No. **3.2017088.00**

EXISTING SITE
CONDITIONS

Sheet No

207.SC



UnityPoint Health
Meriter

Meriter

Child & Adolescent

Psychiatry

Expansion

В

1241 John Q. Hammons Drive, Ste. 503 Madison, WI 53717 608.829.3701 bwbr.com

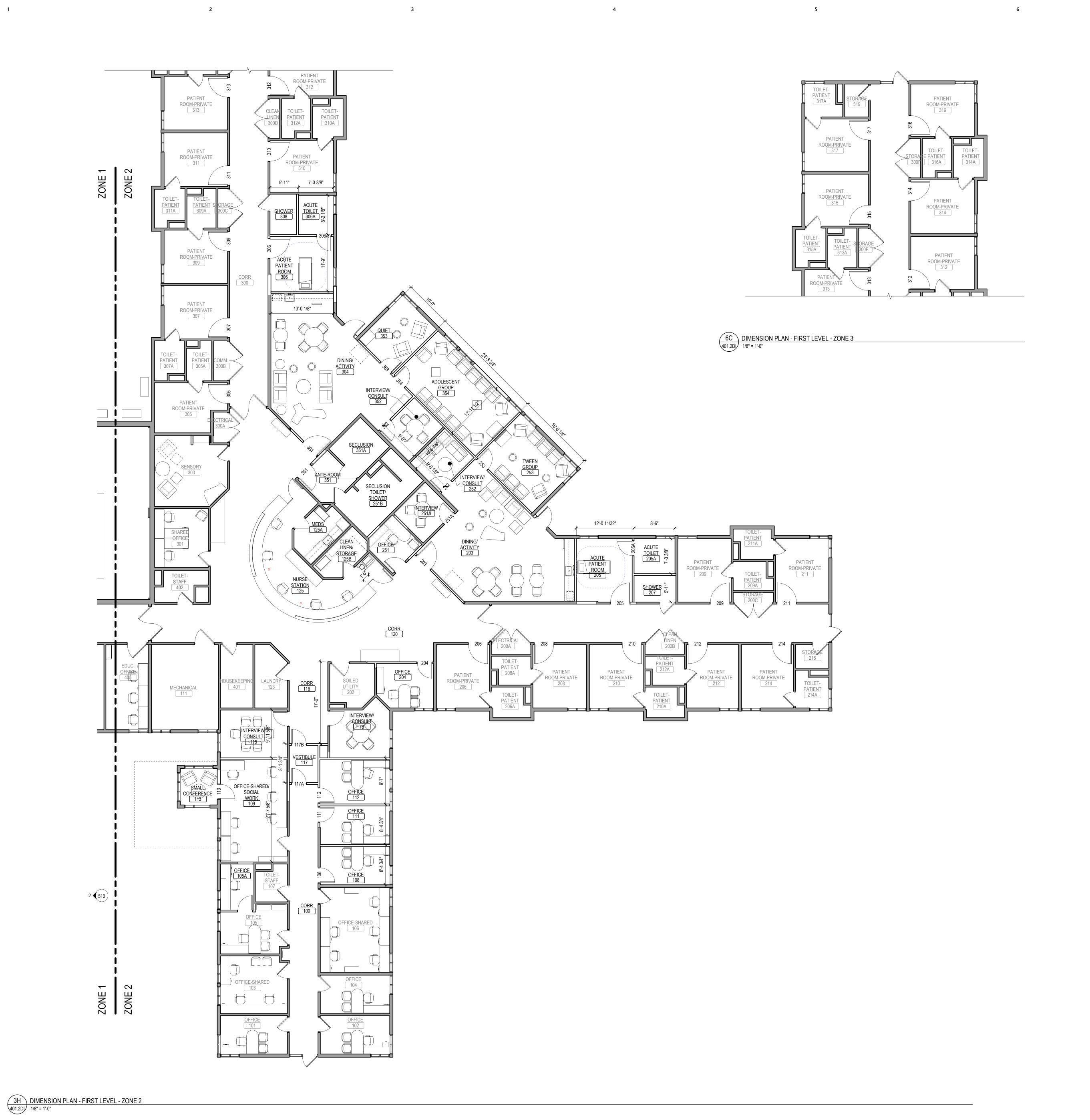
to ensure that the content and quality is consistent with the content and quality of the paper documents on file at BWBR. I hereby certify that this plan, specification or report was prepared by me or under my direct supervision and that I am a duly Licensed Architect under the laws of the State of Wisconsin.

Date **Issue Date** Reg. No.

This Sheet may be The bar above is 1" long on a Full Size Sheet. Drawing Scales apply to Full Size Sheets.

FIRST LEVEL ZONE 1 -**DIMENSION PLAN**

401.1DI



SYM	BOLS LEGEN	ND - FLOOR	PLAN Revised 06-17-2017	UnityPoint Health Meriter PARTNER OF
	WALL	M100	EQUIPMENT NUMBER	Child & Adolescen
	EXISTING WALL TO REMAIN	•	WORKING POINT	Psychiatry
101A	DOOR	1A 500	INTERIOR SECTION REFERENCE TAG	Expansion
	EXISTING DOOR AND FRAME TO REMAIN	1A 500	EXTERIOR SECTION REFERENCE TAG	
101B	INTERIOR BORROWED LIGHT	1A 605 2A	INTERIOR ELEVATION REFERENCE TAG	
**************************************	DIMENSION LINE NOMINAL	1A (510)	EXTERIOR ELEVATION REFERENCE TAG	
——————————————————————————————————————	PARTITION TAG	1A 620	PLAN DETAIL	
OFFICE 101	ROOM NAME AND NUMBER		REFERENCE TAG	BWBF
+ ^{100'-0"}	FLOOR ELEVATION	FL01	KEYNOTE	1241 John Q. Hammons Drive, Ste. 50
	REVISION CLOUD	0	GROMMET	Madison, WI 53717 608.829.3701 bwbr.com
		PR1	REVISION TAG	Consultants
A	NEW GRIDLINE	A	EXISTING GRIDLINE	
				С
			CENTERLINE	

KEYNOTES - DIMENSION PLAN

REV XX## NOTE: NOT ALL KEYNOTES MAY BE USED ON EACH PLAN

	This document may be an electronic file or may
	be printed from an electronic file provided to
	the user. It is the sole responsibility of the user
	to ensure that the content and quality is
	consistent with the content and quality of the
D	paper documents on file at BWBR.
ľ	
	I hereby certify that this plan, specification or report was prepared

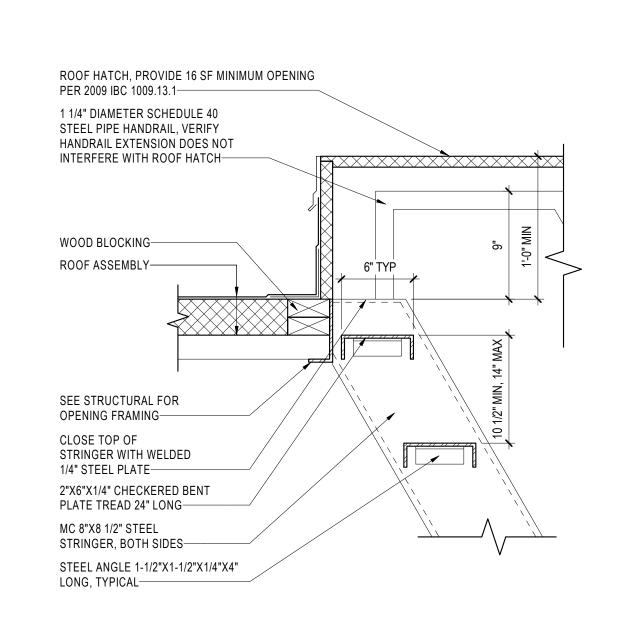
by me or under my direct supervision and that I am a duly Licensed Architect under the laws of the State of Wisconsin.

Date **Issue Date** Reg. No.

This Sheet may be The bar above is 1" long on a Full Size Sheet. Drawing Scales apply to Full Size Sheets.

FIRST LEVEL ZONES 2 **AND 3 - DIMENSION** PLAN

401.2DI



1C SECTION DETAIL - SHIP'S LADDER AT ROOF HATCH
500 1 1/2" = 1'-0"



IMAGE ABOVE SERVES	AS A SIMILAR EXAMPLE	OF THE INTENDED I	ROOFTOP UNIT	SCREENING SYS

SYMBOLS LEGEND - ROOF PLAN Revised 06-17-2017							
(RP01	KEYNOTE	ROOF PAVERS					
RD OF RD	RD: ROOF DRAIN OFRD: OVERFLOW ROOF DRAIN (SET 2" MIN ABOVE RD)						
+4	INSULATION THICKNESS						
→	DIRECTION OF TAPERED SLOPE, 1/4" PER FOOT UNO						
->	DIRECTION OF STRUCTURAL SLOPE, 1/4" MINIMUM PER FOOT. 5" INSULATION THICKNESS.	NOTE: NOT ALL SYMBOLS MAY BE USED ON EACH PLAN					

	KEYNOTES - ROOF PLAN							
REV	⟨XX##	NOTE: NOT ALL KEYNOTES MAY BE USED ON EACH PLAN						
	RP01	ROOF HATCH, SEE DETAIL 1C/500, SEE STRUCTURAL FOR OPENING LOCATION						
	RP02	APPROXIMATE LOCATION AND DIMENSIONS OF ROOFTOP MECHANICAL UNIT, SEE MECHANICAL DRAWINGS						
	RP03	ROOFTOP UNIT SCREENING, PREFABRICATED ALUMINUM SYSTEM, ATTACHES DIRECTLY TO RTU						
	RP04	EXISTING ROOF, INDICATED BY SOLID GREY						



UnityPoint Health
Meriter

Child & Adolescent

Psychiatry Expansion

1241 John Q. Hammons Drive, Ste. 503 Madison, WI 53717 608.829.3701 bwbr.com

Consultants

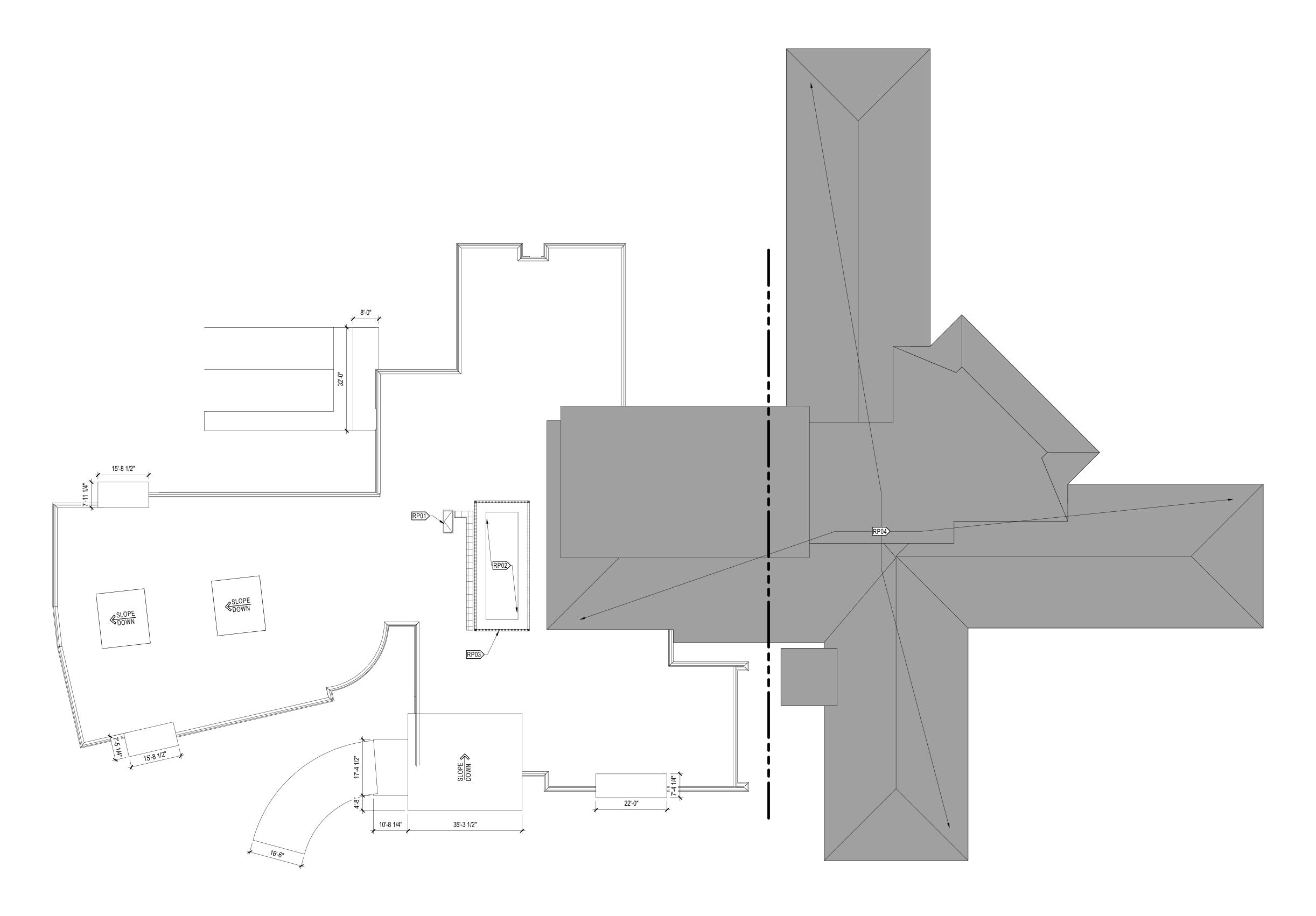
be printed from an electronic file provided to the user. It is the sole responsibility of the user to ensure that the content and quality is consistent with the content and quality of the paper documents on file at BWBR. I hereby certify that this plan, specification or report was prepared by me or under my direct supervision and that I am a duly Licensed Architect under the laws of the State of Wisconsin.

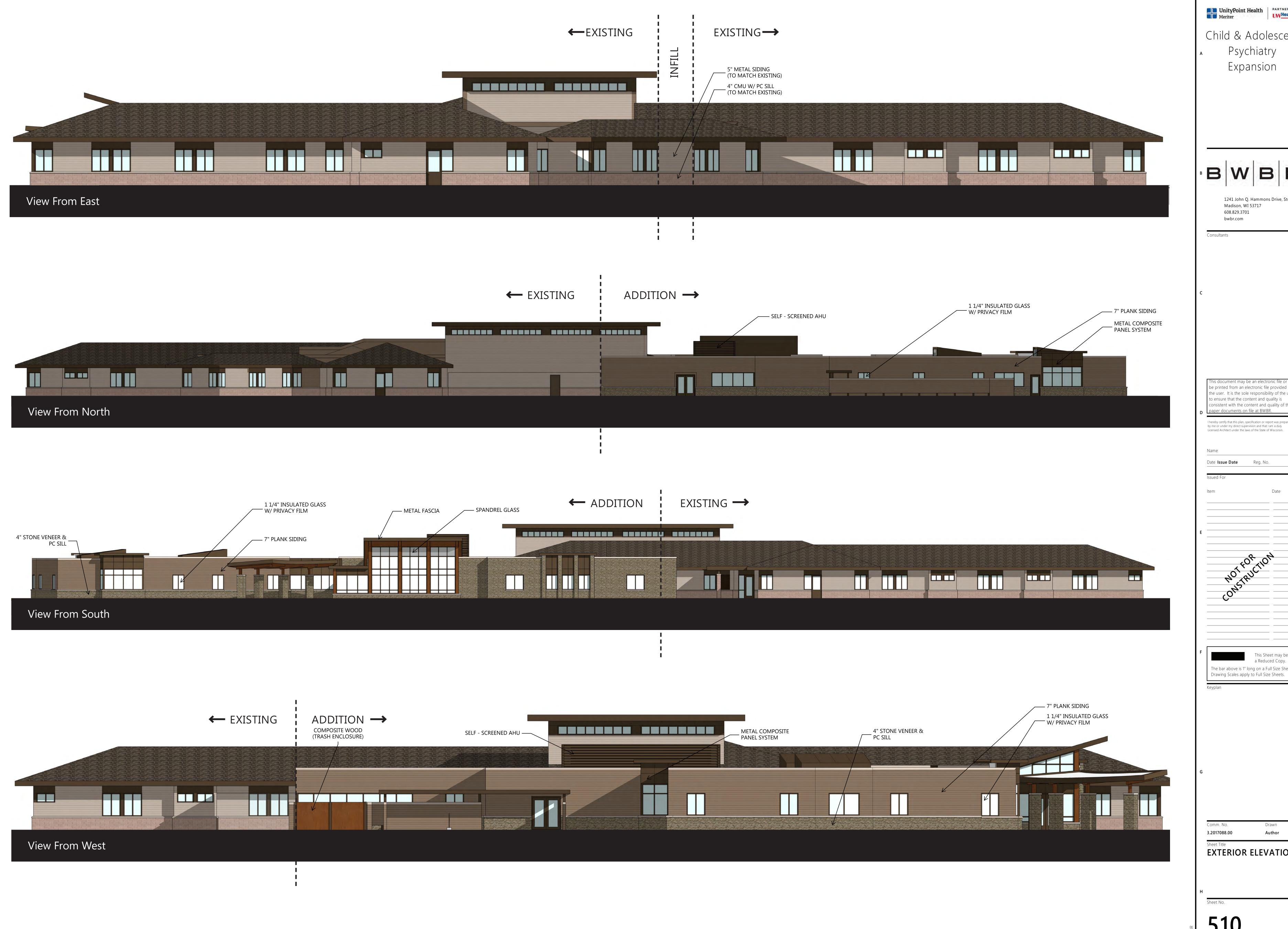
Date **Issue Date** Reg. No.

This Sheet may be The bar above is 1" long on a Full Size Sheet. Drawing Scales apply to Full Size Sheets.

Sheet Title
ROOF PLAN

500





UnityPoint Health
Meriter

PARTNER OF
WHealth Child & Adolescent Psychiatry Expansion

> BWBR 1241 John Q. Hammons Drive, Ste. 503 Madison, WI 53717 608.829.3701

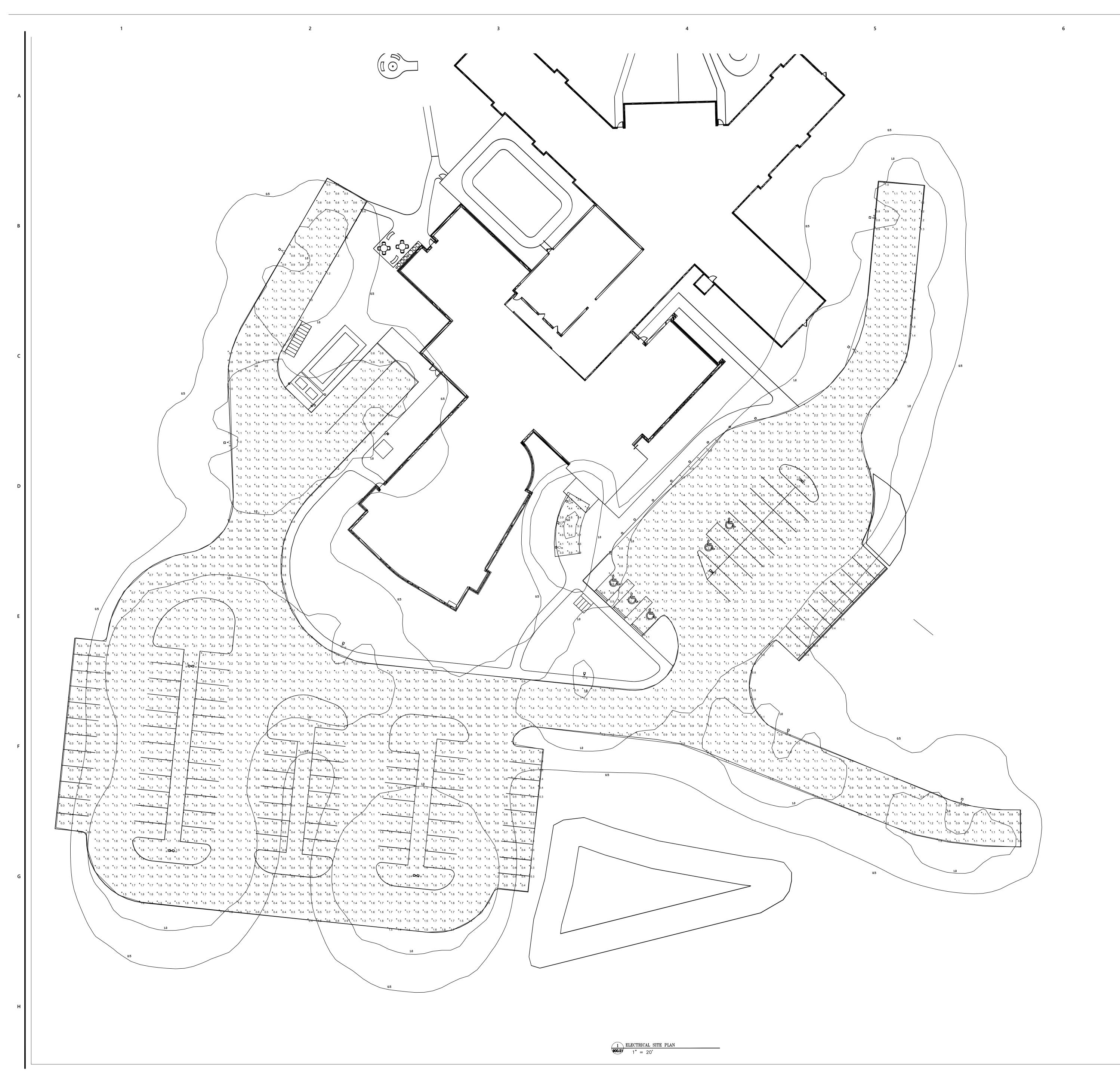
be printed from an electronic file provided to the user. It is the sole responsibility of the user to ensure that the content and quality is consistent with the content and quality of the paper documents on file at BWBR. I hereby certify that this plan, specification or report was prepared by me or under my direct supervision and that I am a duly Licensed Architect under the laws of the State of Wisconsin.

Date **Issue Date** Reg. No. This Sheet may be

The bar above is 1" long on a Full Size Sheet.

EXTERIOR ELEVATIONS

510



UnityPoint Health
Meriter


PARTNER OF
WHealth

Child & Adolescent Psychiatry Expansion

BWBR

1241 John Q. Hammons Drive, Ste. 503 Madison, WI 53717 608.829.3701 bwbr.com

ants



218 S. Main Street Ste. A Lodi, WI 53555 1-608-712-5597 www.springcreekengineering.com

This document may be an electronic file or may be printed from an electronic file provided to the user. It is the sole responsibility of the user to ensure that the content and quality is consistent with the content and quality of the paper documents on file at BWBR.

I hereby certify that this plan, specification or report was prepared by me or under my direct supervision and that I am a duly Licensed Architect under the laws of the State of Wisconsin.

Name Joseph W Bainbridge

Date Reg. No. E-25198

Issued For

Item Date

CONSTRUCTION TO CONSTRUCT ON THE CONSTRU

This Sheet may be a Reduced Copy.

The bar above is 1" long on a Full Size Sheet.

Drawing Scales apply to Full Size Sheets.

m. No. Draw

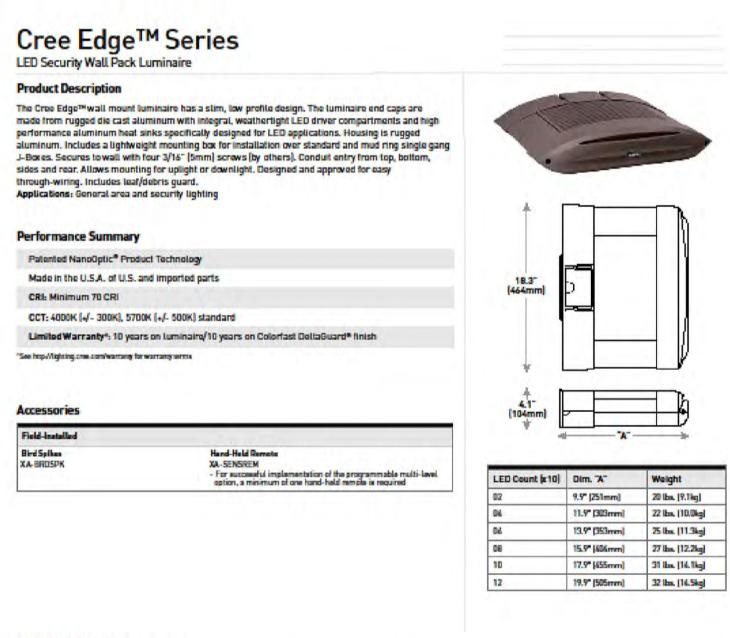
SITE PLAN ELECTRICAL

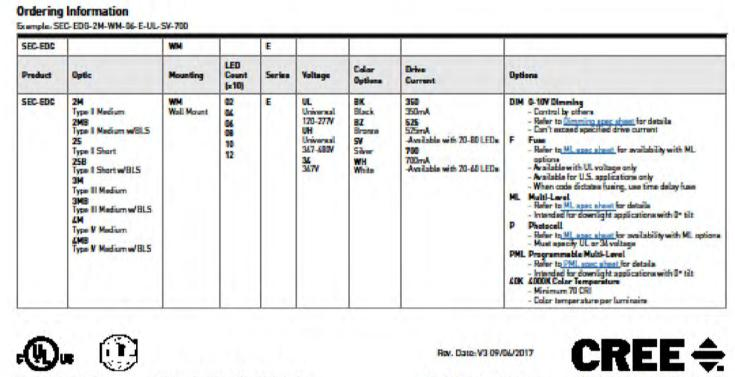
Sheet No

900.S1

LIGH	HTING FIXTURES											
MARK	FIXTURE		VOLT	SOURCE		MTG.		MANUFACTURER		REMARKS		
	TYPE	DIFF.		# -W	TYPE	TYPE	HT.	NAME	CAT NO			
S1	AREA	-	UNIV	1-102	LED	POLE	30'	CREE		CAST ALUMINUM HOUSING, 10,000L, 4000K, TYPE 3 DIST,		
	LTG									BRONZE FINISH, DIRECT ARM MOUNT.		
S2	CANOPY	1	UNIV	1-23	LED	WALL	10'	CREE	SEC EDG 3M	CAST ALUMINUM HOUSING, 2,000L, 4000K, TYPE 3 DIST,		
										BRONZE FINISH.		

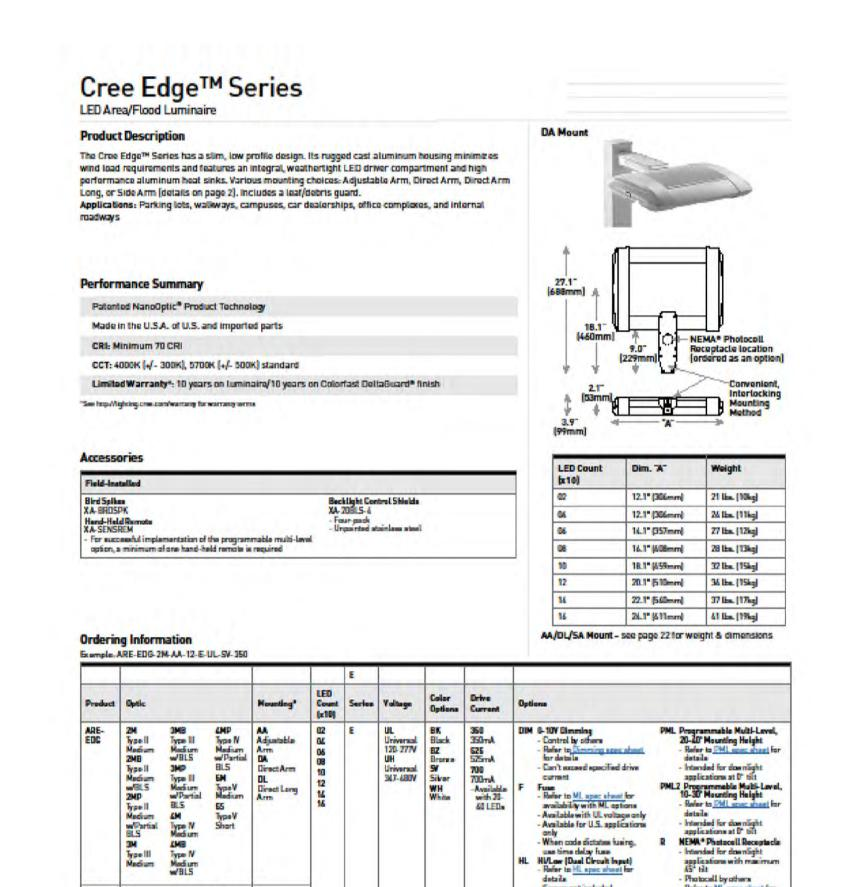
LIGHTING CALCULATION							
AREA	AREA	TOTAL	POWER	AVERAGE	MAX	MIN	UNIFORMITY
	SQ. FT.	WATTS	DENSITY W/SQ FT	FC	FC	FC	AVE:MIN
PARKING AND DRIVES	80687	1951	0.02	1.3	2.7	0.3	4.3:1
CANOPY	233	69.9	0.3	4.4	5.6	2.8	1.6:1





Canada: www.croe.com/canada T [800] 473-1234 F [800] 890-7507

US: lighting.croe.com T (800) 236-6800 F (262) 504-5415



·**(k)** • (1)

T [800] 236-6800 F (262) 504-5415

US: lighting.croe.com

when code dictates having,
use time delay fuse

HL HV.Lev [Dual Circuit Input]
Refer to HL spec wheet for
details
- Sensor not included

ML Multi-Level
- Refer to ML spec wheet for
details
- Intended for downlight
applications at 0° tilt

P Photocoll.

ASSOC Color Temperature

Missrum 70 CRI
Color temperature

Missrum 70 CRI
Color temperature

Laminaire

Canada: www.croe.com/canada T (800) 473-1234 F (800) 890-7507

Note: Level
 Refer to ML upon about for details
 Intended for downlight applications at 0° till
 Photocell
 Refer to ML upon about for availability with ML options
 Available with UL voltage only



Sheet Title
SITE PLAN

This Sheet may be a Reduced Copy.

The bar above is 1" long on a Full Size Sheet. Drawing Scales apply to Full Size Sheets.

ELECTRICAL LIGHTING DETAILS

900.S2

RECEIVED

OCT 1 8 2007

Arnold & O'Sheridan, Inc.

CERTIFIED SURVEY MAP PART OF THE NE 1/4 AND THE SE 1/4 OF THE SE 1/4 OF SECTION 3, T6N, R8E, CITY OF MADISON, DANE COUNTY, WISCONSIN. Map No. 12283

"Approved for recording by the Secretary of the Plan Commission of the City of Madison, Dane County, Wisconsin day of OCTOBER, 2007".

FOR Mark Olinger, SECRETARY, PLAN COMMISSION

3 6 6 4 2 5 DANE COUNTY REGISTER OF DEEDS

Document No. 4366425 Received for recording on this 11st day of October 2007, at 3:17 P.m. and recerded in Volume 76 of Certified Survey maps on pages 99-102.

Vist Chletoniski by MicrePeul Dane county Rigister of Doods Deput

ARNOLD & O'SHERIDAN, INC IIII DEMING WAY SUITE 200 MADISON, WI 53717

Surveyor's Certificate

1, Francis R. Thousand, registered land surveyor, hereby certify: That in full compliance with the provisions of Chapter 236 of the Wisconsin Statutes and the subdivision regulations of the City of Madison, and under the direction of Meriter Hospital Inc, owner of said land, I have surveyed, divided, mapped, and dedicated this property and that such plat correctly represents all exterior boundaries and the subdivision of the land surveyed and is described as follows: Part of the SE 1/4 and the NE 1/4 of the SE 1/4 of Section 3, T6N, R8E, City of Madison, Dane County,

Wisconsin, To-wit:

Commencing at the East 1/4 corner of the said Section 3; thence 500°05'11"W along the East line of the said SE 1/4 436.31 feet to the point of beginning; thence continuing along said East line, 500°05'31"W, 2140.38 feet to the North line of Mckee Road; thence along said North line, N89°05'08"W, 1337.27 feet; thence N00°20'08"E, 1540.86 feet to the Southerly line of Raymond Road; thence along said Southerly line, N39°24'29"E, 391.50 feet and a point of curve; thence Northeasterly along a curve to the right which has a radius of 974.87 feet and a chord which bears N49°24'23"E, 336.91 feet to a point of compound curve; thence Northeasterly along a curve to the right which has a radius of 5307. 45 feet and a chord which bears N60°22'17"E, 202.33 feet; thence N61°31'00"E, 199.39 feet; thence \$73°45'45"E, 495.78 feet to the point of beginning. This Parcel FRANCIS R.
THOUSAND
S-1363
MADISON,
WIS.
SURVEYORRENTATION
SURVEYO

contains 2,741,773 sq. ft. - 62.94 acres.

day of JUNE Dated this ______ , 2007.

Madison, Wisconsin

Francis R. Thousand Land Surveyor 5-1363 Arnold & O'Sheridan, Inc. IIII Deming Way Madison, ÑI 53717 Phone (608)821-8530

NOTE: Fax (608)821-8501

NOTE: REVISED 9/28/07, 10/15/07

I. A 20-FOOT WIDE EASEMENT FOR A BIKE AND PEDESTRIAN PATH WILL BE LOCATED WITHIN A 200-FOOT WIDE CORRIDOR FROM THE EASTERN PROPERTY LINE OF LOT I. THE LOCATION OF THE EASEMENT WILL BE DETERMINED AS PART OF THE MASTER PLANNING PROCESS. HOWEVER, THE FINAL LOCATION WILL BE DETERMINED BY THE TRAFFIC ENGINEERING DIVISION AND THE EASEMENT SHALL BE PROVIDED TO THE CITY OF MADISON FOR ACCEPTANCE BY NOVEMBER 1, 2008.

2. THE LOCATION OF THE EASEMENT FOR THE SIDEWALK FROM ICE AGE FALLS TO LOT 2 WILL BE DETERMINED DURING THE MASTER PLANNING PROCESS. THE EASEMENT WILL BE GRANTED TO TO THE CITY OF MADISON AS REQUIRED BY THE CITY ENGINEER'S OFFICE.

3. AREAS SHOWN AS ENVIRONMENTAL CORRIDORS SHALL BE RESERVED AS OPEN SPACE WHERE

NO CONSTRUCTION OR BUILDING IS ALLOWED EXCEPT FOR UNDERGROUND UTILITIES, BIKE PATHS, TRAILS AND ROADS TO SERVE THE REMAINDER OF THE PROPERTY.

Madison Common Council Certificate

"Resolved that this certified survey map located in the City of Madison was hereby approved by Enactment Number 07-00758, File ID Number 04806, adopted on the 17 day of , 2001, and that said enactment further provided for the acceptance of those lands dedicated and rights conveyed by said Certified Survey Map to the City of Madison for public use."

Dated this 11 day of OCTOBER, 20 UT.

Maribeth Witzel-Behl, City Clerk

City of Madison, Dane County Wisconsin

SURVEYED FOR: MERITER HOSPITAL, INC 202 S. PARK STREET MADISON, WI 53715

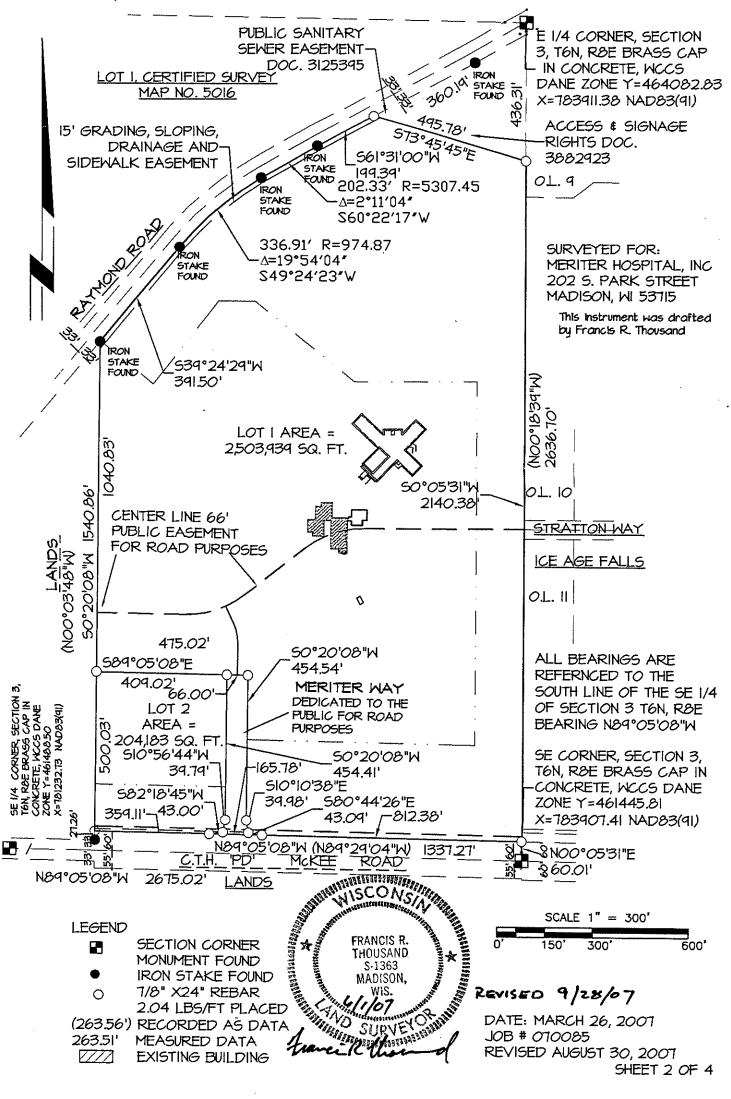
This instrument was drafted by Francis R. Thousand

REVISED SEPTEMBER 21, 2007 REVISED AUGUST 30, 2007 DATE: MARCH 26, 2007 JOB # 070085

SHEET I OF 4

CERTIFIED SURVEY MAP

PART OF THE NE I/4 AND THE SE I/4 OF THE SE I/4 OF SECTION 3, T6N, R8E, CITY OF MADISON, DANE COUNTY, WISCONSIN.

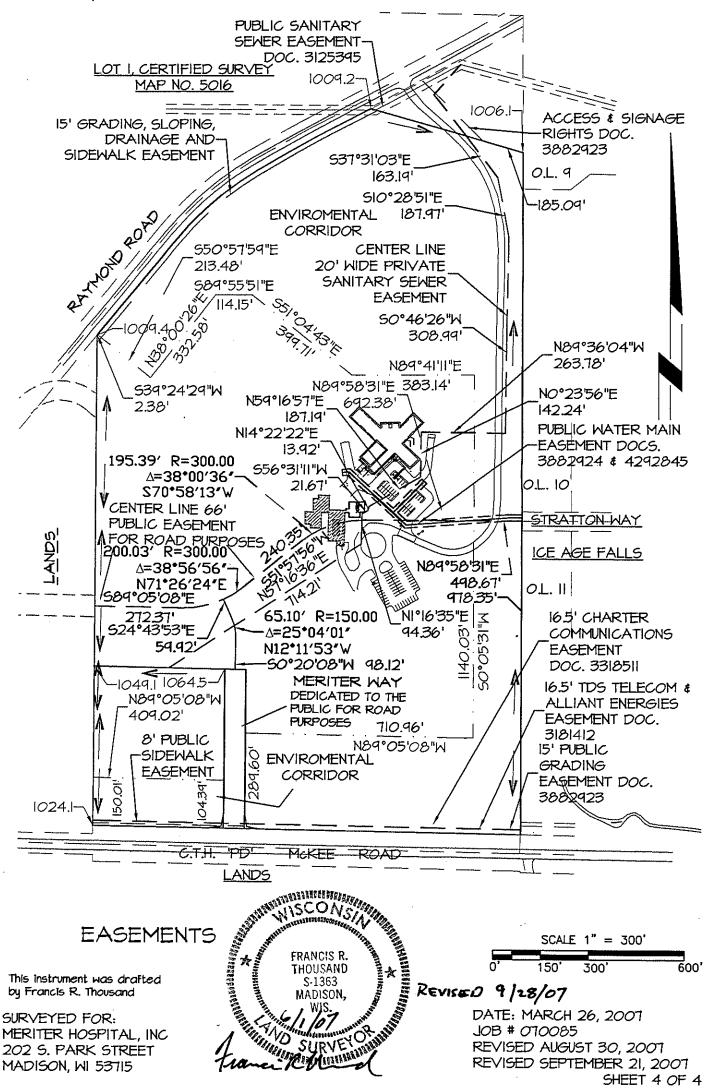


·
CERTIFIED SURVEY MAP PART OF THE NE 1/4 AND THE SE 1/4 OF THE SE 1/4 OF SECTION 3, T6N, R8E, CITY OF MADISON, DANE COUNTY, WISCONSIN.
OWNERS CERTIFICATE Meriter Hospital, Inc., as owner, does hereby certify that I have caused the land described on this Certified Survey Map to be surveyed, divided, mapped and dedicated as represented
on the Certified Survey Map. Witness the hand and seal of said Owner this 15th day of OGebir 2007.
Meriter Hospital, Inc
STATE OF WISCONSIN) (S.S. COUNTY OF DANE)
COUNTY OF DANE)
Personally came before this _/ day of <u>Dctober</u> , 2008. Said Owner to me known to be the person who executed the foregoing instrument and acknowledge the same.
My Commission Expires 1 - 20-08 Waves ann Chh
Massis ann Close
Notary Public
I. DOCUMENT NOS. 3882924 AND 4292845 ARE EASEMENTS GRANTED TO THE CITY OF MADISON INTENDED FOR PUBLIC WATER MAIN PURPOSES ONLY, CONTRARY TO RECORDED TEXT. PUBLIC SANITARY SEMER EASEMENT PURPOSES WERE REMOVED FROM THE EASEMENT AT THE REQUEST OF MERITER HOSPITAL INC. AND AGREED TO BY THE CITY OF MADISON ENGINEERING DIVISION, YET PUBLIC SANITARY SEMER TEXT MISTAKENLY REMAINED IN BOTH RECORDED DOCUMENTS. BY APPROVAL AND RECORDING OF THIS CERTIFIED SURVEY MAP, THE PUBLIC SANITARY EASEMENT USAGE LANGUAGE CONTAINED IN BOTH PREVIOUSLY RECORDED DOCUMENTS, IS HEREBY, REMOVED, RESCINDED AND RELEASED AND REPLACED BY INTENDED PUBLIC WATER MAIN USAGE ONLY. 2. ARROWS INDICATE THE DIRECTION OF SURFACE DRAINAGE SMALE AT INDIVIDUAL PROPERTY LINES. SAID DRAINAGE SWALE SHALL BE GRADED WITH THE CONSTRUCTION OF EACH PRINCIPAL STRUCTURE AND MAINTAINED BY THE LOT OWNER UNLESS MODIFIED WITH THE APPROVAL OF THE CITY ENGINEER. ELEVATIONS GIVEN ARE FOR THE PROPERTY CORNERS AT GROUND LEVEL AND SHALL BE MAINTAINED BY THE LOT OWNER. ALL LOTS WITHIN THIS CERTIFIED SURVEY ARE SUBJECT TO PUBLIC EASEMENTS FOR DRAINAGE PURPOSES, WHICH SHALL BE A MINIMUM OF 6 FEET IN WIDTH MEASURED FROM THE PROPERTY LINE TO THE INTERIOR OF EACH LOT EXCEPT THAT THE EASEMENT SHALL BE 12 FEET IN WIDTH ON THE PERIMETER OF THE CERTIFIED SURVEY. FOR PURPOSES OF TWO (2) OR MORE LOTS COMBINED FOR A SINGLE DEVELOPMENT SITE, OR WHERE TWO (2) OR MORE LOTS FOR A SHARED DRIVEWAY AGREEMENT, THE PUBLIC EASEMENT FOR DRAINAGE PURPOSES SHALL BE A MINIMUM OF SIX (6) FEET IN WIDTH AND SHALL BE MEASURED ONLY FROM THE EXTERIOR PROPERTY LINES OF THE COMBINED FOR THE CERTIFIED SURVEY. FOR PURPOSES SHALL BE A MINIMUM OF SIX (6) FEET IN WIDTH AND SHALL BE MEASURED ONLY FROM THE EXTERIOR PROPERTY LINES OF THE COMBINED LOTS THAT THE EASEMENT FOR DRAINAGE PURPOSES. SHALL BE A MINIMUM OF SIX (6) FEET IN WIDTH AND SHALL BE MEASURED ONLY FROM THE EXTERIOR PROPERTY LINES OF THE PRIMCIER OF THE CERTIFIED SURVEY. EASEMENTS SHALL NOT BE REQUIRED ON PROPERTY LINES SHARED DRIVEWAY AGREEMENT, EXCEPT
THE STORM WATER MANAGEMENT REQUIREMENTS OF CHAPTER 37 OF THE MADISON GENERAL ORDINANCES.
SURVEYED FOR: MERITER HOSPITAL, INC 202 S. PARK STREET MADISON, WI 53715 FRANCIS R. THOUSAND S-1363 MADISON, WIS. REVISED 9/28/07 DATE: MARCH 26, 2007 JOB # 070085 PENISED ANGUST 30, 2007
SURVEYED FOR: MERITER HOSPITAL, INC SURVEYED FOR: SURVEYED FOR: SURVEYED FOR:
202 S. PARK STREET MADISON, WI 53715 DATE: MARCH 26, 2007 JOB # 070085

This instrument was drafted by Francis R. Thousand

REVISED AUGUST 30, 2007 SHEET 3 OF 4

CERTIFIED SURVEY MAP
PART OF THE NE 1/4 AND THE SE 1/4 OF THE SE 1/4 OF SECTION 3, T6N, R8E, CITY OF MADISON,
DANE COUNTY, WISCONSIN.





DOCUMENT #

12/13/2007

03:11PM

Exempt #:

Rec. Fee:

11.00

Pages:

AFFIDAVIT OF CORRECTION

RE: Certified Survey Map No. 12283, Recorded in Volume 76, pages 99, 100, 101, and 102, Dane County Register of Deeds Office as Document No. 4366425.

I, Francis R. Thousand, Registered Land Surveyor in the State of Wisconsin and the Surveyor who drafted Certified Survey Map No. 12283, recorded in Volume 76, pages 99, 100, 101, and 102, as Document No. 4366425, in the Dane County Register of Deeds Office do hereby certify that the following change should be made:

Return to:

ARNOLD & O'SHERIDAN, INC

1111 DEMING WAY

MADISON, WI 53717

060803400998 Parcel Number

On sheet 4 of 4, on Lot 1, the line segment on the center line of the 20' wide private sanitary sewer easement between the segment labeled as "S00°46'26"W, 308.99" and the segment labeled as "S10°28'51" E 187.97" should be labeled as "S01°02'19" W 309.21'."

day of DECEMBER

Francis R. Thousand

Land Surveyor # S-1363

Fred Bowden

STATE OF WISCONSIN COUNTY OF Dane

Personally came before me this 13 day of December, 2007, the above named Francis R. Thousand, to me known to be the person who executed the foregoing instrument and acknowledge the same.

Notary Public, State of Wisconsin

My commission expires:

070085

This document was drafted by Francis Thousand

