

g \mathbf{C} ::\MD\2016\20165029\ /12/2018 4:55 PM

X

NOTICE:

In accordance with Wisconsin statute 182.0175, damage to transmission facilities, excavator shall be solely responsible to provide advance notice to the designated "ONE CALL SYSTEM" not less than three working days prior to commencement of any excavation required to perform work contained on this drawing, and further, excavator shall comply with all other requirements of this statute relative to excavator's work. DISCLAIMER:

The underground utilities shown have been located from field survey information and existing drawings. The surveyor makes no guarantees that the underground utilities shown comprise all such utilities in the area, either in service or abandoned. The surveyor further does not warrant that the underground utilities shown are in the exact location indicated although he does certify that they are located as accurately as possible from information available. The surveyor has not physically ocated the underground utilities.

1

3

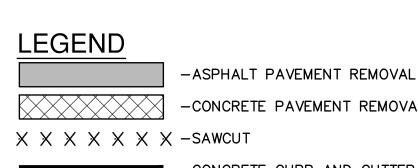
5				
	Ē	10' 20' 40 SCALE: 1" = 20'		<section-header><section-header><section-header><section-header><section-header><section-header><section-header><section-header></section-header></section-header></section-header></section-header></section-header></section-header></section-header></section-header>
PUBLIC SPACE SPACE STRET BARNOS REFERENCED TO THE STRET BARNOS STRET BARNOS STRET BARNOS STRET STRET BARNOS STRET BARNOS STRET BARNOS STRET STRET BARNOS STRET STRET STRET STRET STRET STRET STRET STRET STRET STRET STRET STRET STRET STRET STRET STRET STRET STRET STRET STRET STRET STRET STRET STRET STRET STRET STRET STRET STRET STRET STRET STRET STRET STRET STRET STRET STRET STRET STRET STRET STRET STRET STRET STRET STRET STRET STRET STRET STRET STRET STRET STRET STRET STRET STRET STRET STRET STRET STRET STRET STRET STRET STRET STRET STRET STRET STRET STRET STRET STRET STRET STRET STRET STRET STRET STRET STRET STRET STRET STRET STRET STRET STRET STRET STRET STRET STRET STRET STRET STRET STRET STRET STRET STRET STRET STRET STRET STRET STRET STRET STRET STRET STRET STRET STRET STRET STRET STRET STRET STRET STRET STRET STRET STRET STRET STRET STRET STRET STRET STRET STRET STRET STRET STRET STRET STRET STRET STRET STRET STRET S			В	
PARKING METER FLUSH BOX CAS MALVE	— W — — E — — TEL — — TV — — GAS —	- EASEMENT LINE SANITARY SEWER STORM SEWER WATER MAIN BURIED ELECTRIC BURIED TELEPHONE BURIED TELEVISION BURIED GAS	A	I LANDUSE APPLICATION 07.12.18 # REVISION / ISSUE DATE SEAL

GENERAL NOTES

- 1. THE BASE SURVEY WAS PREPARED BY BIRRENKOTT SURVEYING INC. ON OCTOBER 21, 2015.. ALL UNDERGROUND UTILITIES AND STRUCTURES HAVE BEEN SHOWN TO A REASONABLE DEGREE OF ACCURACY AND IT SHALL BE THE CONTRACTOR'S RESPONSIBILITY TO VERIFY THEIR EXACT LOCATION AND TO AVOID DAMAGE THERETO.
- 2. REFER TO SHEET C100 FOR BENCHMARKS, DATUM, AND TOPOGRAPHIC ELEMENTS.
- 3. CONTRACTOR SHALL VERIFY LOCATION OF WORK AND REPORT ANY DISCREPANCIES TO THE ENGINEER PRIOR TO COMMENCING WORK.

REMOVAL NOTES

- CONTRACTOR SHALL VERIFY ALL EXISTING UTILITY LINES NOTED 1. FOR ABANDONMENT OR REMOVAL. EXISTING UTILITIES THAT ARE TO BE ABANDONED OR REMOVED SHALL BE RESPECTIVELY ABANDONED OR REMOVED TO THE LOCATIONS INDICATED ON THIS PLAN. ALL UTILITY STRUCTURES LOCATED ALONG REMOVED UTILITY LINES SHALL BE REMOVED IN THEIR ENTIRETY.
- 2. ASPHALT AND CONCRETE PAVEMENT NOTED FOR REMOVAL SHALL BE SAW CUT TO FULL DEPTH PRIOR TO REMOVAL.
- 3. CONCRETE CURB AND GUTTER AND SIDEWALK NOTED FOR REMOVAL SHALL BE REMOVED AT THE NEAREST JOINT.
- 4. ITEMS SCHEDULED FOR REMOVAL AND EXCESS EXCAVATED MATERIALS SHALL BE DISPOSED OF OFF-SITE IN ACCORDANCE WITH ANY APPLICABLE REGULATIONS.
- 5. CONTRACTOR IS RESPONSIBLE FOR SECURING THE JOB SITE TO PROTECT THE PUBLIC.
- 6. CONTRACTOR IS RESPONSIBLE FOR COMPLIANCE WITH LOCAL ORDINANCES FOR DUST CONTROL.
- 7. UTILITIES SHALL BE REMOVED TO LOCATIONS INDICATED ON PLANS.
- 8. CONTRACTOR SHALL COMPLY WITH LOCAL, STATE, AND FEDERAL CODES, RULES AND REGULATIONS APPLICABLE TO DEMOLITION WORK INCLUDING BUT NOT LIMITED TO EROSION CONTROL, AIR POLLUTION, NOISE POLLUTION, AND WASTE DISPOSAL.
- 9. CONTRACTOR SHALL REPLACE PAVEMENT, CURB AND GUTTER, TREES, LAWN AREA, ANY ABOVE GROUND APPETENCIES, OR ANY OTHER ITEM THAT WAS DAMAGED AS A RESULT OF CONSTRUCTION RELATED ACTIVITIES AS DEEMED BY OWNERS REPRESENTATIVE THAT WAS NOT CALLED OUT FOR REMOVAL OR REPLACEMENT. CONTRACTOR SHALL REPLACE/REPAIR DAMAGED ITEM TO THE SATISFACTION OF OWNER'S REPRESENTATIVE AT NO ADDITIONAL COST TO THE OWNER.
- 10. TREE PROTECTION FENCING LOCATIONS SHOWN ARE APPROXIMATE. ALL EXISTING TREES OUTSIDE OF PROJECT LIMITS ARE INTENDED TO REMAIN. FINAL LOCATIONS OF FENCING SHALL BE DETERMINED IN THE FIELD AND AS IDENTIFIED ON CONSTRUCTION DETAILS. ADDITIONAL FENCING MAY BE REQUIRED. COORDINATE WITH OWNER'S REPRESENTATIVE. TREE PROTECTION FENCE SHALL REMAIN IN PLACE THROUGHOUT CONSTRUCTION.
- 11. REMOVE ALL PLANTER POTS AND TRASH CANS. COORDINATE WITH THE CITY OF MADISON ON FINAL LOCATION.
- 12. CONTRACTOR SHALL FILL ALL EXISTING VAULTS SURROUNDING THE BUILDING THAT ARE TO BE ABANDONED.



 \otimes

s∽

- -CONCRETE PAVEMENT REMOVAL
- -CONCRETE CURB AND GUTTER REMOVAL -SITE FEATURE REMOVAL
- -INLET PROTECTION
- -TREE PROTECTION
- -TREE REMOVAL

CAP EXISTING WATER SERVICE

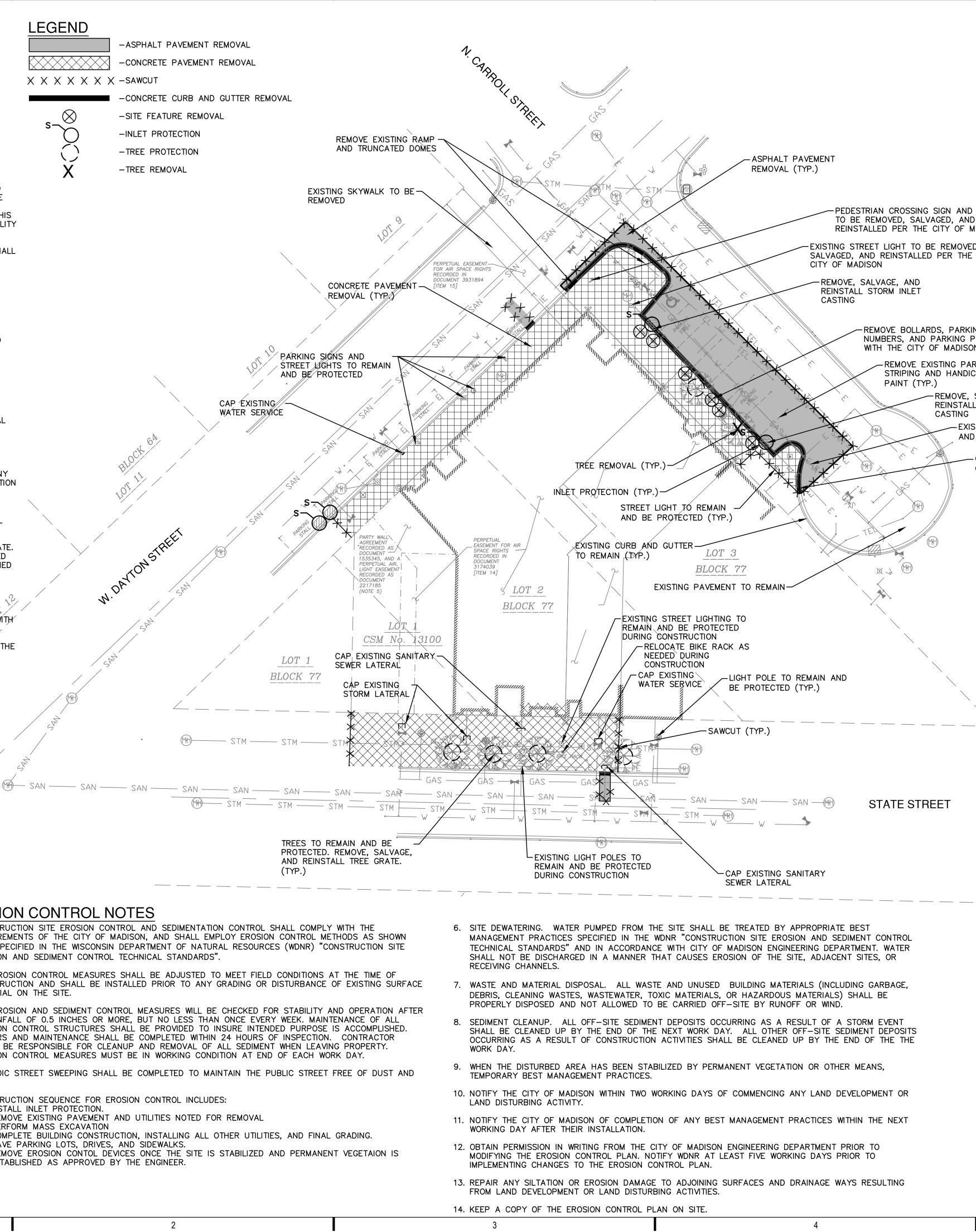
EROSION CONTROL NOTES

- 1. CONSTRUCTION SITE EROSION CONTROL AND SEDIMENTATION CONTROL SHALL COMPLY WITH THE REQUIREMENTS OF THE CITY OF MADISON, AND SHALL EMPLOY EROSION CONTROL METHODS AS SHOWN AND SPECIFIED IN THE WISCONSIN DEPARTMENT OF NATURAL RESOURCES (WDNR) "CONSTRUCTION SITE EROSION AND SEDIMENT CONTROL TECHNICAL STANDARDS".
- 2. ALL EROSION CONTROL MEASURES SHALL BE ADJUSTED TO MEET FIELD CONDITIONS AT THE TIME OF CONSTRUCTION AND SHALL BE INSTALLED PRIOR TO ANY GRADING OR DISTURBANCE OF EXISTING SURFACE MATERIAL ON THE SITE.
- 3. ALL EROSION AND SEDIMENT CONTROL MEASURES WILL BE CHECKED FOR STABILITY AND OPERATION AFTER A RAINFALL OF 0.5 INCHES OR MORE, BUT NO LESS THAN ONCE EVERY WEEK. MAINTENANCE OF ALL EROSION CONTROL STRUCTURES SHALL BE PROVIDED TO INSURE INTENDED PURPOSE IS ACCOMPLISHED. REPAIRS AND MAINTENANCE SHALL BE COMPLETED WITHIN 24 HOURS OF INSPECTION. CONTRACTOR SHALL BE RESPONSIBLE FOR CLEANUP AND REMOVAL OF ALL SEDIMENT WHEN LEAVING PROPERTY. EROSION CONTROL MEASURES MUST BE IN WORKING CONDITION AT END OF EACH WORK DAY.
- 4. PERIODIC STREET SWEEPING SHALL BE COMPLETED TO MAINTAIN THE PUBLIC STREET FREE OF DUST AND DIRT
- 5. CONSTRUCTION SEQUENCE FOR EROSION CONTROL INCLUDES:
- INSTALL INLET PROTECTION. REMOVE EXISTING PAVEMENT AND UTILITIES NOTED FOR REMOVAL
- PERFORM MASS EXCAVATION
- COMPLETE BUILDING CONSTRUCTION, INSTALLING ALL OTHER UTILITIES, AND FINAL GRADING. 5. PAVE PARKING LOTS, DRIVES, AND SIDEWALKS. 6. REMOVE EROSION CONTOL DEVICES ONCE THE SITE IS STABILIZED AND PERMANENT VEGETAION IS ESTABLISHED AS APPROVED BY THE ENGINEER.

In accordance with Wisconsin statute 182.0175, damage to ransmission facilities, excavator shall be solely responsible to provide advance notice to the designated "ONE CALL SYSTEM" not less than three working days prior to commencement of any excavation required to perform work contained on this drawing, and further, excavator shall comply with all other requirements of this statute relative to excavator's work. DISCLAIMER

The underground utilities shown have been located from field survey information and existing drawings. The surveyor makes no guarantees that the underground utilities shown comprise Il such utilities in the area, either in service or abandoned. The surveyor further does not warrant that the underground utilities shown are in the exact location indicated although he does certify that they are located as accurately as possible rom information available. The surveyor has not physically ocated the underground utilities.

NOTICE:



	5	
AND POLE AND OF MADISON AOVED, THE PARKING SIGNS, PARKING ING PAY STATION. COORDINATE ADISON ON STORAGE LOCATION S PARKING ANDICAP	$\int_{C} \int_{C} \int_{C$	<section-header><section-header><section-header><section-header><section-header><section-header></section-header></section-header></section-header></section-header></section-header></section-header>
DVE, SALVAGE, AND STALL STORM INLET TING -EXISTING UTILITIES TO REMAIN AND BE PROTECTED (TYP.) CONCRETE CURB AND GUTTER REMOVAL (TYP.) PUBLIC SPACE		B
		Image: Seal Image: Seal Seal Image: S
		PROJECT #: #PIn

GENERAL NOTES

1

- 1. THE BASE SURVEY WAS PREPARED BY BIRRENKOTT SURVEYING INC. ON OCTOBER 21, 2015. ALL UNDERGROUND UTILITIES AND STRUCTURES HAVE BEEN SHOWN TO A REASONABLE DEGREE OF ACCURACY AND IT SHALL BE THE CONTRACTOR'S RESPONSIBILITY TO VERIFY THEIR EXACT LOCATION AND TO AVOID DAMAGE THERETO.
- 2. REFER TO SHEET C100 FOR BENCHMARKS, DATUM, AND TOPOGRAPHIC ELEMENTS.
- 3. CONTRACTOR SHALL VERIFY LOCATION OF WORK AND REPORT ANY DISCREPANCIES TO THE ENGINEER PRIOR TO COMMENCING WORK.

LAYOUT NOTES

- 1. THE BUILDING OUTLINES SHOWN ARE FOR REFERENCE PURPOSES ONLY AND SHALL NOT BE USED FOR STAKING PURPOSES. THE CONTRACTOR SHALL COORDINATE WITH THE ARCHITECT AND STRUCTURAL ENGINEER ON THE STAKING OF THE BUILDING.
- 2. DIMENSIONS AND RADII ARE SHOWN FROM FACE OF CURB TO BUILDING FACE OR TO RIGHT-OF-WAY LINE WITHIN THE SIDEWALK.
- 3. CONTRACTOR SHALL MATCH EXISTING SIDEWALK JOINTING PATTERN.
- 4. CONTRACTOR SHALL COORDINATE WITH THE CITY OF MADISON ON ANY RELOCATION AND REINSTALLATIONS OF STREET LIGHTS, SIGNS, AND PAY STATION.
- 5. ALL PROPOSED WORK WITHIN RIGHT-OF-WAY WILL NEED TO MEET CITY OF MADISON STANDARDS AND SPECIFICATIONS.

LAND USE SUMMARY

TOTAL PARCEL AREA	13,210 S.F	0.30 ACRES
RIGHT-OF-WAY PAVED AREA	7,185 S.F.	0.16 ACRES
RIGHT-OF-WAY LANDSCAPED AREA	0 S.F.	0.00 ACRES
TOTAL SITE AREA	20,395 S.F.	0.47 ACRES

BUILDING SUMMARY

BASEMENT	13,125 S.F.
1ST FLOOR/LOBBY/LOWER LOBBY	13,125 S.F.
2ND FLOOR	12,989 S.F.
3RD FLOOR	12,989 S.F.
4TH FLOOR	12,579 S.F.
5TH FLOOR	10,131 S.F.
6TH FLOOR	10,131 S.F.
7TH FLOOR	10,131 S.F.
8TH FLOOR	10,131 S.F.
BAR/LOUNGE/TERRACE	10,057 S.F.
ROOF/MECH	5,216 S.F.
GROSS BUILDING	106,388 S.F
OVERALL BUILDING SITE	13,237 S.F.
LOT COVERAGE	99%
USEABLE OPEN SPACE	0 S.F.
LANDSCAPE AREA	0 S.F.
PAVED AREA	0 S.F.
TOTAL ROOM NUMBER	133

UNIT SIZE BREAKDOWN BY BEDROOM = SEE ARCHITECTURAL PLANS/ NUMBER AND SIZE OF TENANT UNIT = SEE ARCHITECTURAL PLANS

LOT

Х Г

NOTICE:

LEGEND -PROPOSED ASPHALT PAVEMENT -PROPOSED CONCRETE SIDEWALK -PROPOSED FLUSH CURB AND GUTTER R -PROPOSED RAMP LAND USE SUMMARY NOTES

2

1. EIGHT (8) PARKING SPACES OFF CARROLL STREET ARE BEING ELIMINATED.

60

alock

DAYTONSTREET

.

(MH)-

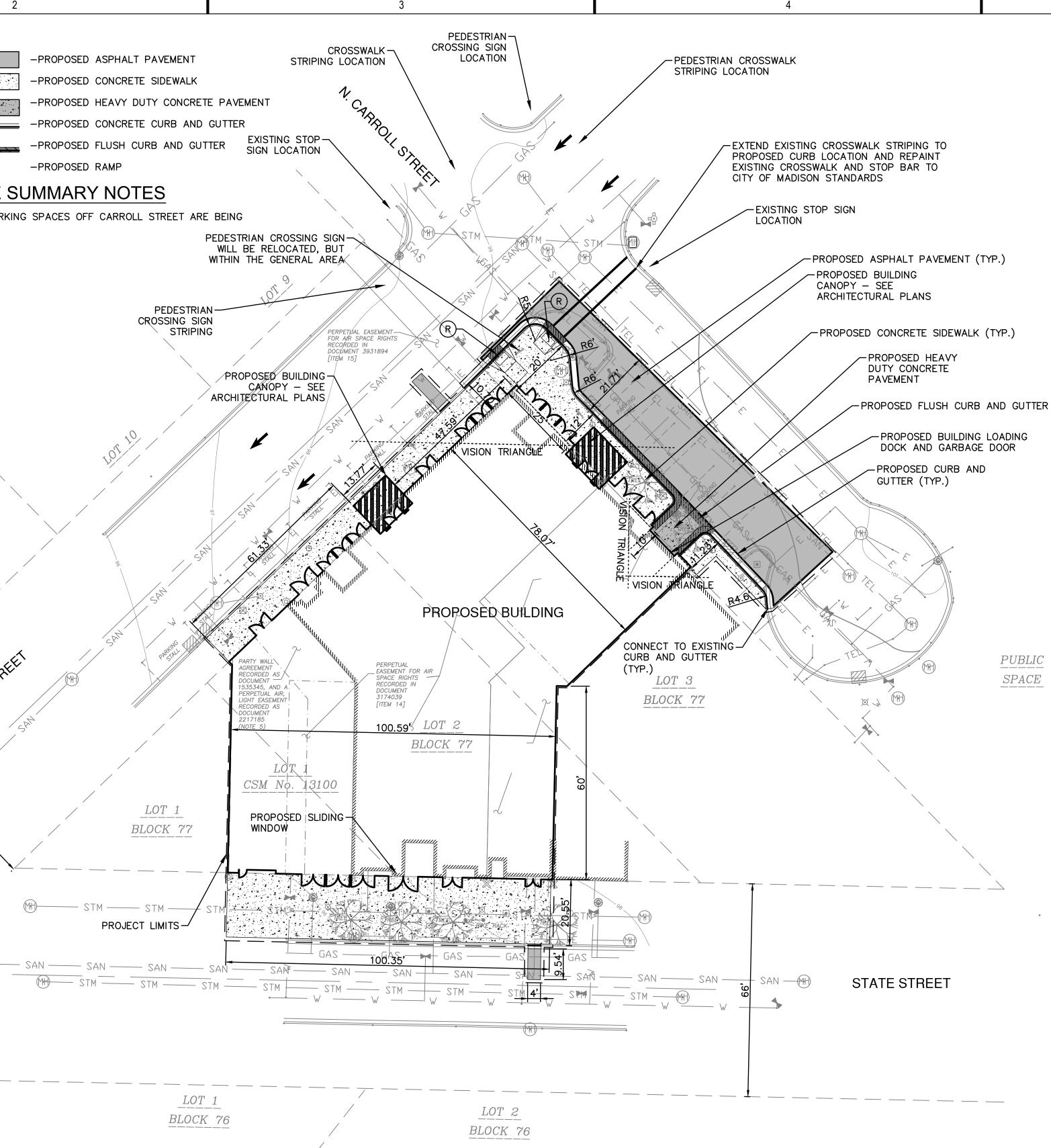
N

101

In accordance with Wisconsin statute 182.0175, damage to transmission facilities, excavator shall be solely responsible to provide advance notice to the designated "ONE CALL SYSTEM" not less than three working days prior to commencement of any excavation required to perform work contained on this drawing, and further, excavator shall comply with all other requirements of this statute relative to excavator's work. DISCLAIMER:

The underground utilities shown have been located from field survey information and existing drawings. The surveyor makes no guarantees that the underground utilities shown comprise all such utilities in the area, either in service or abandoned. The surveyor further does not warrant that the underground utilities shown are in the exact location indicated although he does certify that they are located as accurately as possible rom information available. The surveyor has not physically ocated the underground utilities.

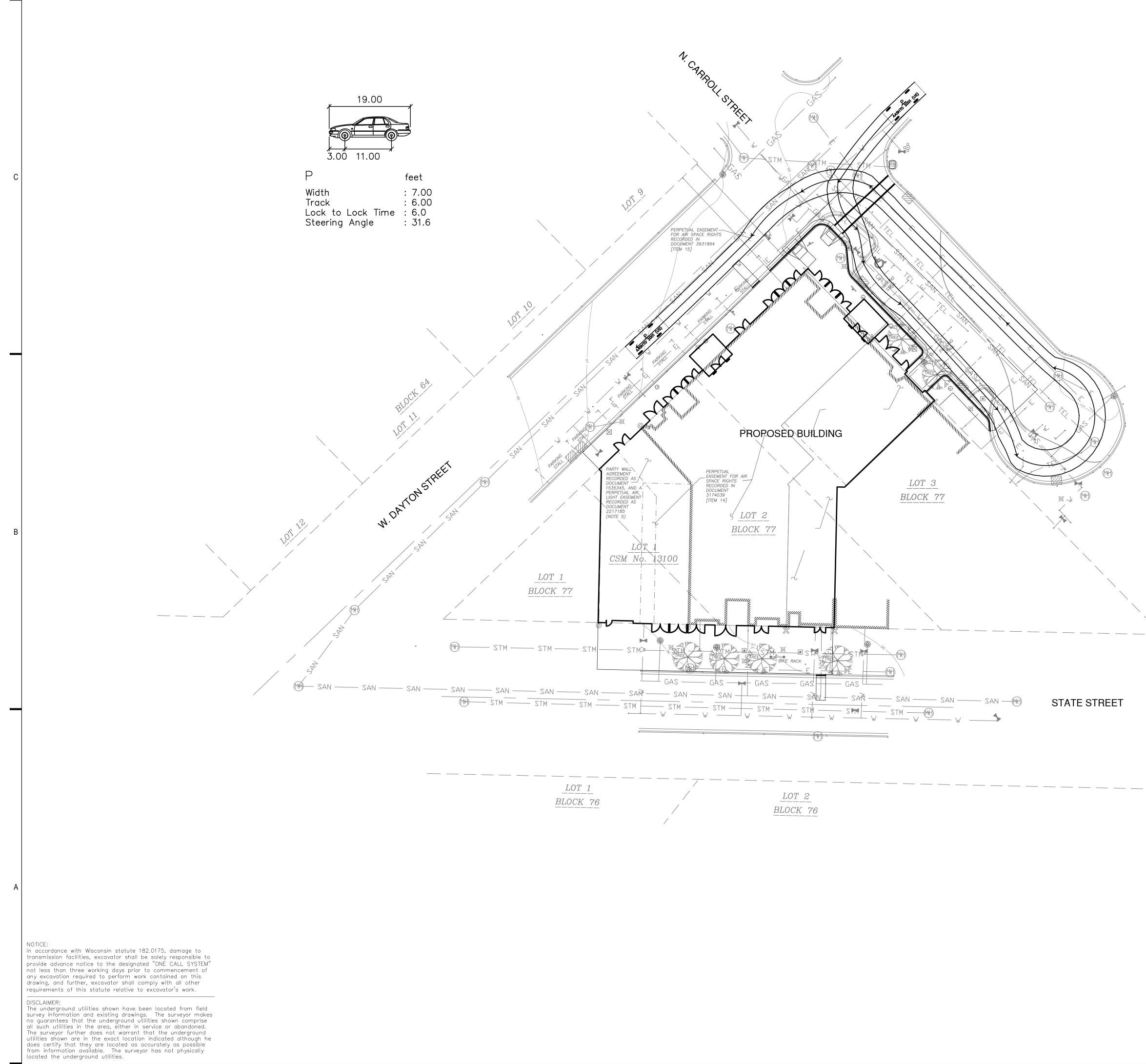
2



3

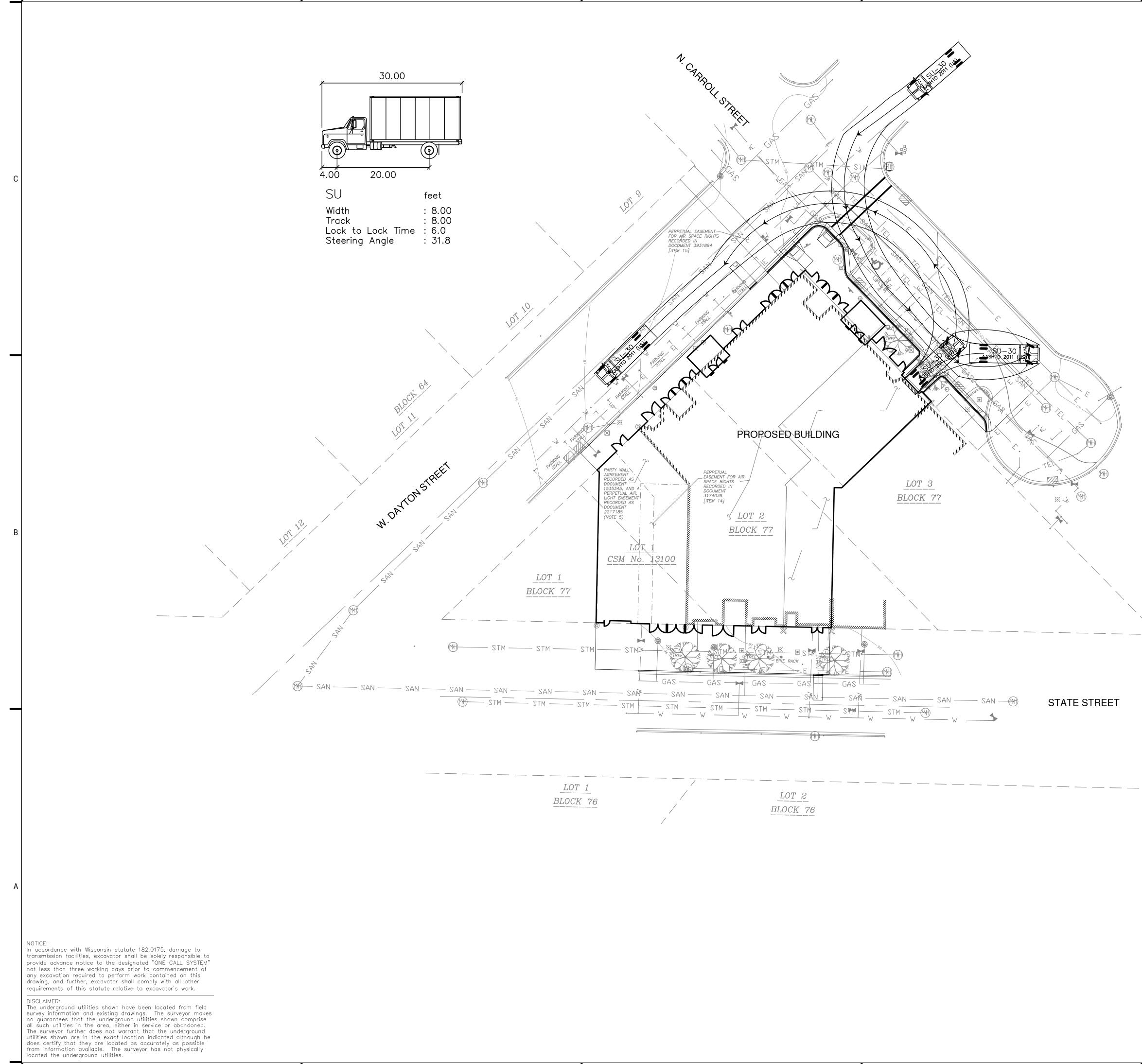
5	
$ \begin{array}{c} $	<section-header><section-header><section-header><section-header><section-header><section-header><section-header><section-header><section-header><section-header><text><text><text><text></text></text></text></text></section-header></section-header></section-header></section-header></section-header></section-header></section-header></section-header></section-header></section-header>
	B
	# REVISION / ISSUE DATE SEAL

<u>PUBLIC</u> SPACE



X:\MD\2016\20165029\CAD\Site\dwg\00\C_301_AutoTurnExhibit_Car 7/12/2018 4:56 PM

	5		I					
		0 10' 20 SCALE: 1				MADISON Z:11213_122_State_StreetiCADI3dW	ID RESTA ATE ST. I, WI. 537	AURANT 03 .SD Rev.pin
					X	KKAD	ARCHITECTURE	STUDIO
				С	GRAE 5126 V MADIS P. 604 MEP ENC CDA 46 RIV WEST	URAL/CIVIL ENGINE F V. TERRACE SON, WI 5371 .242.1550	DRIVE 8	
PUBLIC								
<u>SPACE</u>								
				В				
\								
٠								
•					1	LANDUSE APPLIC	ATION	07.12.18
					#	REVISION / ISSUE		DATE
				A	SHEET	UTO TURN E	IAL SUPERVISION QUIREMENTS	N, AND THEY
						C 3	0	1

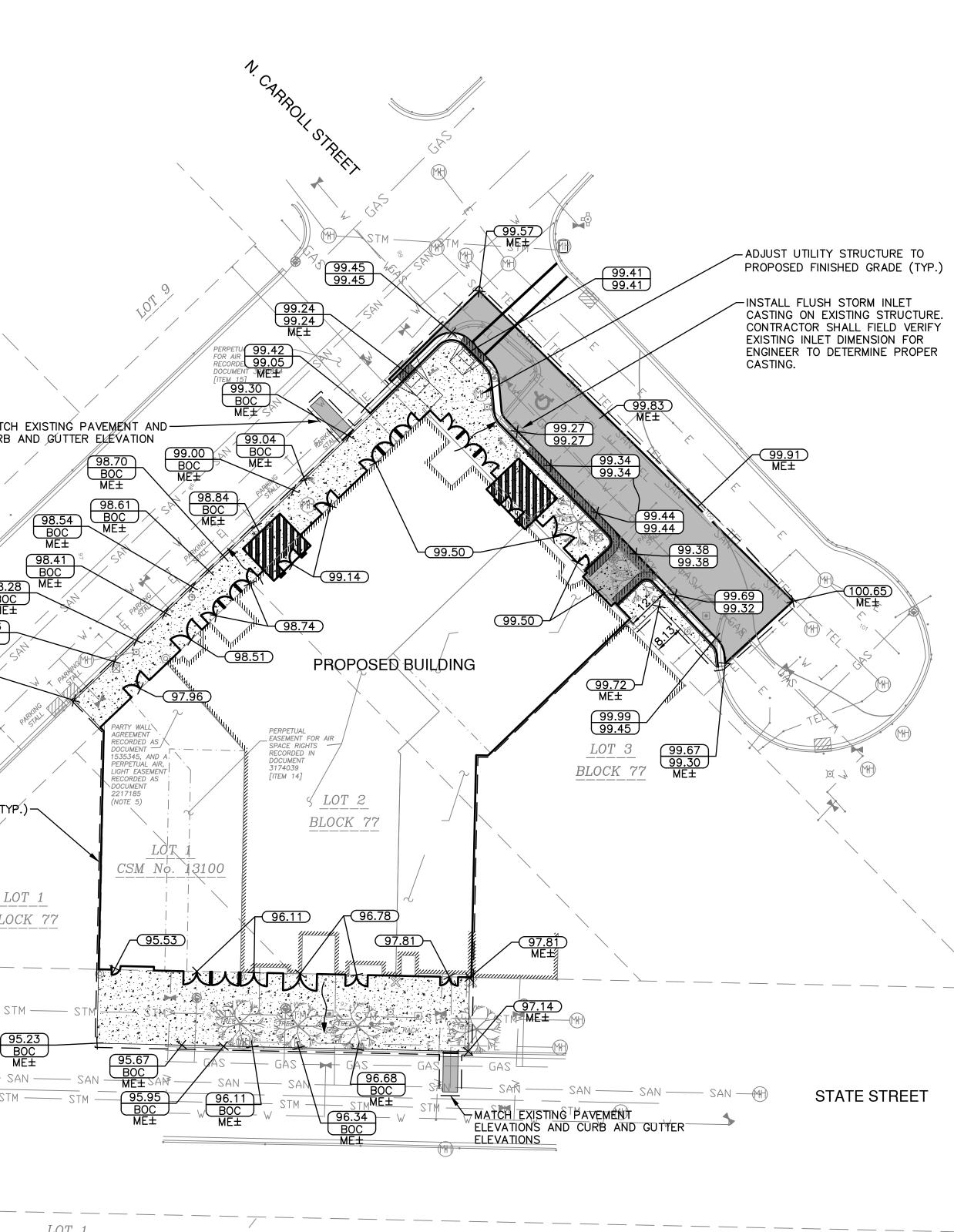


 \mathbf{C} X:\MD\2016\20165029\(7/12/2018 4:56 PM

	5		
	$\int_{C} \int_{C} \int_{C$	С	<section-header><section-header><section-header><section-header><section-header><section-header><section-header><section-header><text><text><text></text></text></text></section-header></section-header></section-header></section-header></section-header></section-header></section-header></section-header>
PUBLIC SPACE		В	
			Image:
			THESE DOCUMENTS HAVE BEEN PREPARED BY ME OR UNDER MY CLOSE PERSONAL SUPERVISION, AND THEY COMPLY WITH ALL CITY REQUIREMENTS SHEET TITLE: AUTO TURN EXHIBIT - TRUCK

-PROPOSED ASPHALT PAVEMENT	
-PROPOSED CONCRETE SIDEWALK	
-PROPOSED HEAVY DUTY CONCRETE PAVEMENT	
-PROPOSED CONCRETE CURB AND GUTTER	
98.50 –BACK OF CURB GRADE 98.06 –FLANGE GRADE	
(98.50) -SPOT GRADE	
ME± –MATCH EXISTING GRADE	
<u>GENERAL NOTES</u>	
 THE BASE SURVEY WAS PREPARED BY BIRRENKOTT SURVEYING INC. ON OCTOBER 21, 2015. ALL UNDERGROUND UTILITIES AND STRUCTURES HAVE BEEN SHOWN TO A REASONABLE DEGREE OF ACCURACY AND IT SHALL BE THE CONTRACTOR'S RESPONSIBILITY TO VERIFY THEIR EXACT LOCATION AND TO 	
AVOID DAMAGE THERETO. 2. REFER TO SHEET C100 FOR BENCHMARKS, DATUM, AND TOPOGRAPHIC ELEMENTS.	
3. CONTRACTOR SHALL VERIFY LOCATION OF WORK AND REPORT ANY DISCREPANCIES TO THE ENGINEER PRIOR TO COMMENCING	MATCH CURB
WORK. GRADING NOTES	01 10
1. ADA REGULATIONS REQUIRE A MAXIMUM SLOPE OF 1:20 (5%) ALONG THE	\\$//.
LENGTH OF THE ACCESSIBLE ROUTE AND A MAXIMUM SLOPE OF 1:50 (2%) ACROSS THE WIDTH OF THE ACCESSIBLE ROUTE. ADA REGULATIONS REQUIRE A MAXIMUM SLOPE OF 1:50 (2%) IN ALL DIRECTIONS WITHIN AN ADA PARKING	
STALL AND ADJACENT UNLOADING ZONE.	
2. ALL HANDICAP RAMPS SHALL HAVE A MAXIMUM 12:1 SLOPE AND MAXIMUM LENGTH OF 6 FEET.	98.2 BOO
3. RIM ELEVATIONS IN CURB AND GUTTER ARE FLANGE GRADES.	ME= 97.86
4. RIM ELEVATIONS WITHIN PAVEMENTS AND LANDSCAPING ARE AT CENTER OF STRUCTURE.	BOC ME± (97.21)
	BOC ME±
	SAM
TREE	(MH)
TONS	
N. DAYTONSTREET	PROJECT LIMITS (TY
3	
V/ SAM	
SPIN SPIN	
	/ <u> </u>
	STM S'
MA SAN - SAN - SAN - SAN - SAN - SAN	
MA SAN — SAN	SAN SAN S
	31
NOTICE: In accordance with Wisconsin statute 182.0175, damage to	
transmission facilities, excavator shall be solely responsible to provide advance notice to the designated "ONE CALL SYSTEM" not less than three working days prior to commencement of	
any excavation required to perform work contained on this	
drawing, and further, excavator shall comply with all other	
requirements of this statute relative to excavator's work. DISCLAIMER:	
requirements of this statute relative to excavator's work. DISCLAIMER: The underground utilities shown have been located from field survey information and existing drawings. The surveyor makes no guarantees that the underground utilities shown comprise	
requirements of this statute relative to excavator's work. DISCLAIMER: The underground utilities shown have been located from field survey information and existing drawings. The surveyor makes	

1



4

4

3

LOT 1 BLOCK 76

2

LOT 2 BLOCK 76

5		
$ \begin{array}{c} $	С	<section-header><section-header><section-header><section-header><section-header><section-header><section-header><section-header><section-header><section-header></section-header></section-header></section-header></section-header></section-header></section-header></section-header></section-header></section-header></section-header>
PUBLIC SPACE	В	
-		1 LANDUSE APPLICATION 07.12.18 # REVISION / ISSUE DATE SEAL

1	2
GENERAL NOTES	LEGEND
 THE BASE SURVEY WAS PREPARED BY BIRRENKOTT SURVEYING INC. ON OCTOBER 21, 2015. ALL UNDERGROUND UTILITIES AND STRUCTURES HAVE BEEN SHOWN TO A REASONABLE DEGREE OF ACCURACY AND IT SHALL BE THE CONTRACTOR'S RESPONSIBILITY TO VERIFY THEIR EXACT LOCATION AND TO AVOID DAMAGE THERETO. 	
2. REFER TO SHEET C100 FOR BENCHMARKS, DATUM, AND TOPOGRAPHIC ELEMENTS.	— — — — — — PROPOSED ELECTRICAL — — — — EASE — PROPOSED UTILITY EASEN
 CONTRACTOR SHALL VERIFY LOCATION OF WORK AND REPORT ANY DISCREPANCIES TO THE ENGINEER PRIOR TO COMMENCING WORK. 	 –PROPOSED MANHOLE –PROPOSED CATCH BASIN
UTILITY NOTES	
1. CONTRACTOR SHALL VERIFY ELEVATION OF EXISTING INVERTS PRIOR TO INSTALLATION OF PROPOSED UTILITIES.	► -PROPOSED HYDRANT
2. BUILDING LATERALS SHALL BE CONSTRUCTED IN ACCORDANCE WITH LOCAL AND STATE PLUMBING CODES. SITE UTILITY CONTRACTOR SHALL STUB LATERAL TO 5 FEET OUTSIDE BUILDING. SEE INTERIOR PLUMBING PLANS FOR CONTINUATION OF PIPING INTO BUILDING BY BUILDING PLUMBING CONTRACTOR.	CONNECT PROPOSED UTILITY PLUG CONNECT PROPOSED W SERVICE TO EXISTING V WITH A CUT IN CONNE
3. GENERAL CONTRACTOR SHALL COORDINATE WITH LOCAL GAS, TELEPHONE, AND ELECTRICAL UTILITIES FOR EXACT LOCATION, SIZE AND DEPTH OF EXISTING AND NEW SERVICE. CONTRACTOR SHALL COORDINATE ANY MODIFICATIONS WITH UTILITIES PRIOR TO STARTING CONSTRUCTION.	CONTRACTOR TO FIELD EXISTING WATER MAIN AND COORDINATE WITH OF MADISON FOR ALL AND CONNECTIONS FOR
4. SANITARY SEWER SHALL BE PVC, ASTM D3034, SDR 35	WATER LATERAL
UNLESS INDICATED OTHERWISE. 5. WATER MAIN SHALL BE AWWA C900, CLASS 150, DR-18 PVC	
UNLESS INDICATED OTHERWISE. 6. BUILDING ROOF DRAINS SHALL BE SDR-35, ASTM D3034, PVC,	
UNLESS OTHERWISE NOTED. 7. RIM ELEVATIONS IN CURB AND GUTTER ARE FLANGE GRADES.	
8. PIPE LENGTHS AND INVERTS ARE TO CENTER OF STRUCTURES.	
9. CRUSHED STONE BACKFILL SHALL BE USED UNDER AND WITHIN 5' OF ALL PAVED AREAS.	
10. CONTRACTOR SHALL MAINTAIN STORM SEWER DRAINAGE DURING CONSTRUCTION BY MEANS AND METHODS OF THE CONTRACTOR.	BIOCK 64
11. ALL CANOPY STORM SEWER DRAINS SHALL BE CONNECTED TO EXISTING STORM SEWER SYSTEM.	W. DAYTON STREET
101 12	W.DAVI SAN SAN
	STM
	· MI STM
	LAT
	— SAN — SAN — SAN — SAN — SAN —
	CONNECT F
	LATERAL T MAIN WITH I.E. 91.20

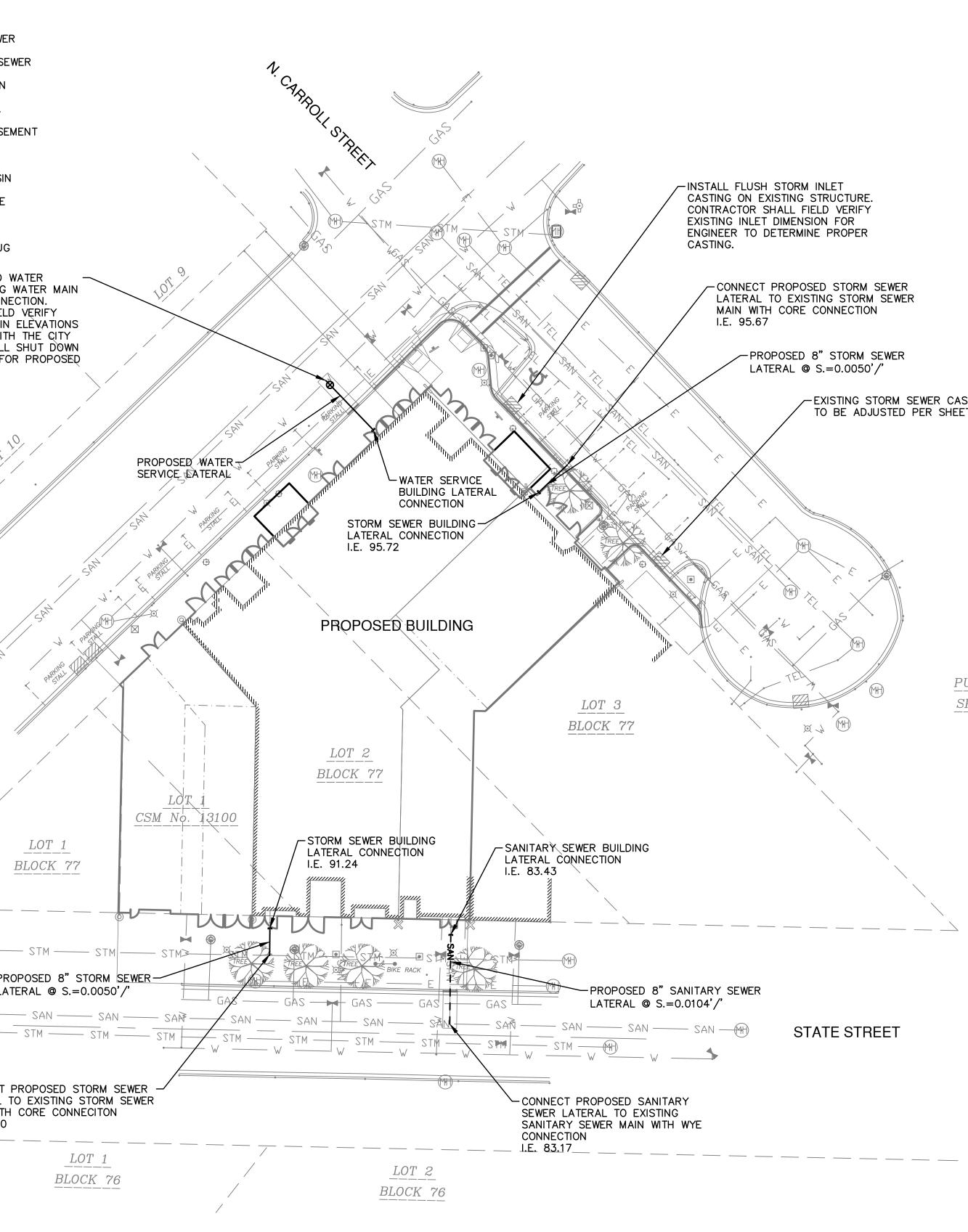
NOTICE: In accordance with Wisconsin statute 182.0175, damage to transmission facilities, excavator shall be solely responsible to provide advance notice to the designated "ONE CALL SYSTEM" not less than three working days prior to commencement of any excavation required to perform work contained on this drawing, and further, excavator shall comply with all other requirements of this statute relative to excavator's work. DISCLAIMER:

The underground utilities shown have been located from field survey information and existing drawings. The surveyor makes no guarantees that the underground utilities shown comprise all such utilities in the area, either in service or abandoned. The surveyor further does not warrant that the underground utilities shown are in the exact location indicated although he does certify that they are located as accurately as possible from information available. The surveyor has not physically located the underground utilities.

1

Ц,Х

2



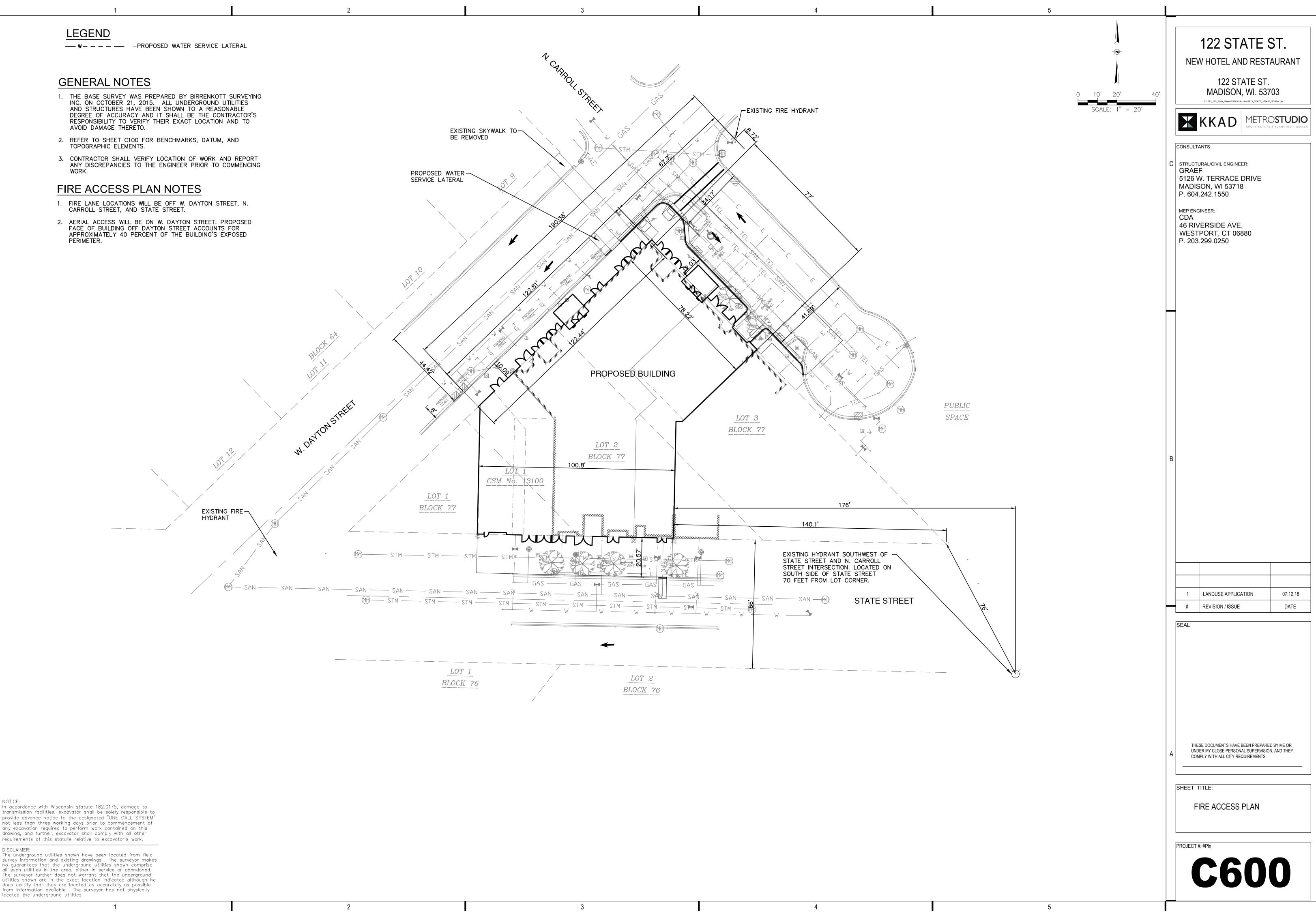
3

5		
STING STING STING ST C400		<section-header> 122 STATE ST. NEW HOTEL AND RESTAURANT 122 STATE ST. MADISON, WI. 53703 ZUTE THE ENGINEON WI. 53703 ZUTE THE ENGINEON WI. 53703 WERCOURD MERCOURSUMERT MERCOURSUMERT STRUCTURAL/CIVIL ENGINEER: GRAEF 5126 W. TERRACE DRIVE MADISON, WI 53718 P. 604.242.1550 MERENGINEER: CDA A RIVERSIDE AVE. WESTPORT, CT 06880 P. 203.299.0250</section-header>
UBLIC RPACE	В	
	A	1 LANDUSE APPLICATION 07.12.18 # REVISION / ISSUE DATE SEAL SEAL SEAL THESE DOCUMENTS HAVE BEEN PREPARED BY ME OR UNDER MY CLOSE PERSONAL SUPERVISION, AND THEY COMPLY WITH ALL CITY REQUIREMENTS SHEET TITLE: SHEET TITLE: SITE UTILITY PLAN PROJECT #: #PIn CC55000
5		



- DEGREE OF ACCURACY AND IT SHALL BE THE CONTRACTOR'S RESPONSIBILITY TO VERIFY THEIR EXACT LOCATION AND TO AVOID DAMAGE THERETO.
- TOPOGRAPHIC ELEMENTS.

- APPROXIMATELY 40 PERCENT OF THE BUILDING'S EXPOSED



NOTICE: DISCLAIMER:

survey information and existing drawings. The surveyor makes no guarantees that the underground utilities shown comprise all such utilities in the area, either in service or abandoned. The surveyor further does not warrant that the underground utilities shown are in the exact location indicated although he does certify that they are located as accurately as possible from information available. The surveyor has not physically