

NOT FOR CONSTRUCTION



DATE: 13 MAY 2018

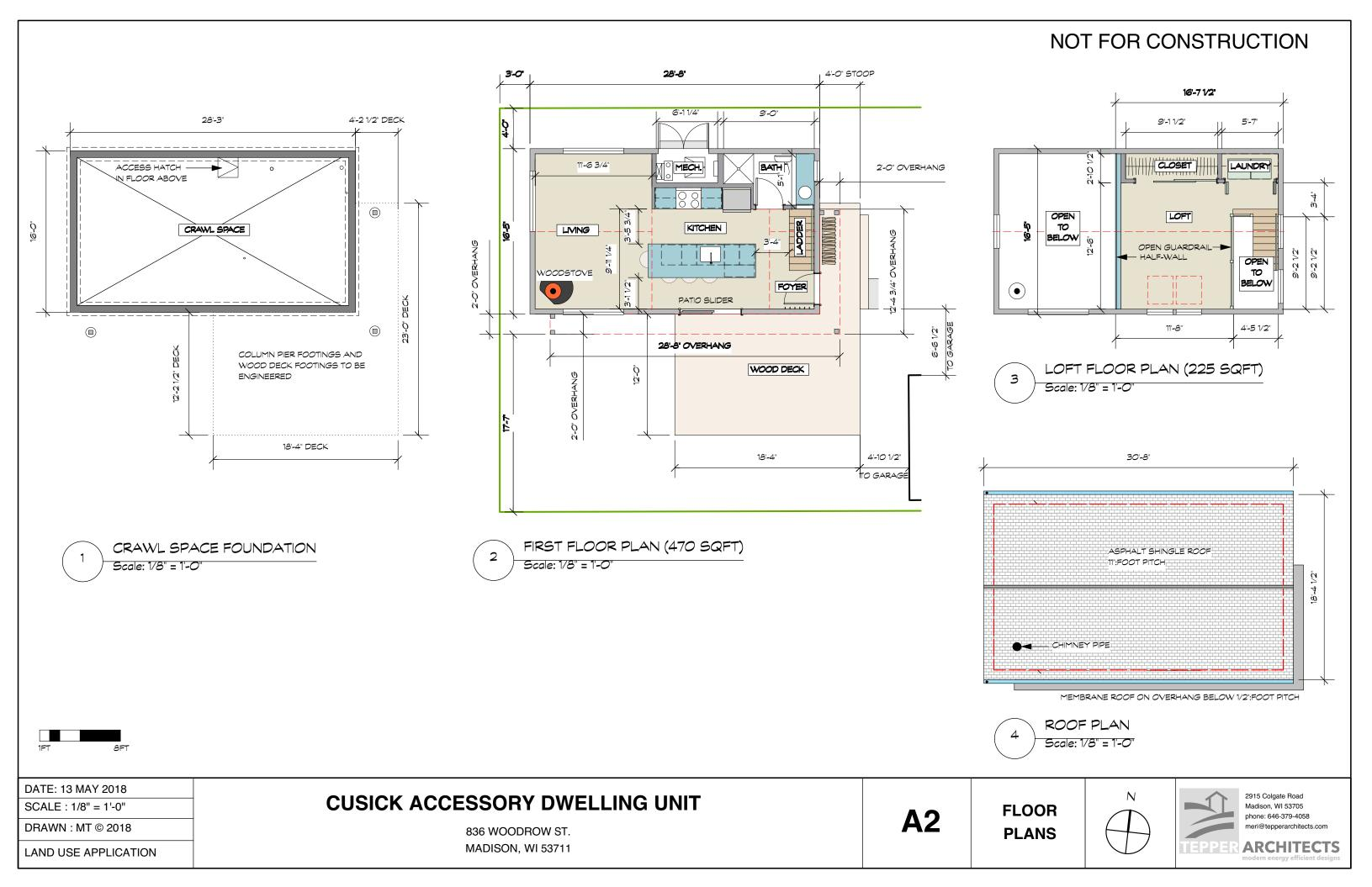
SCALE : as noted

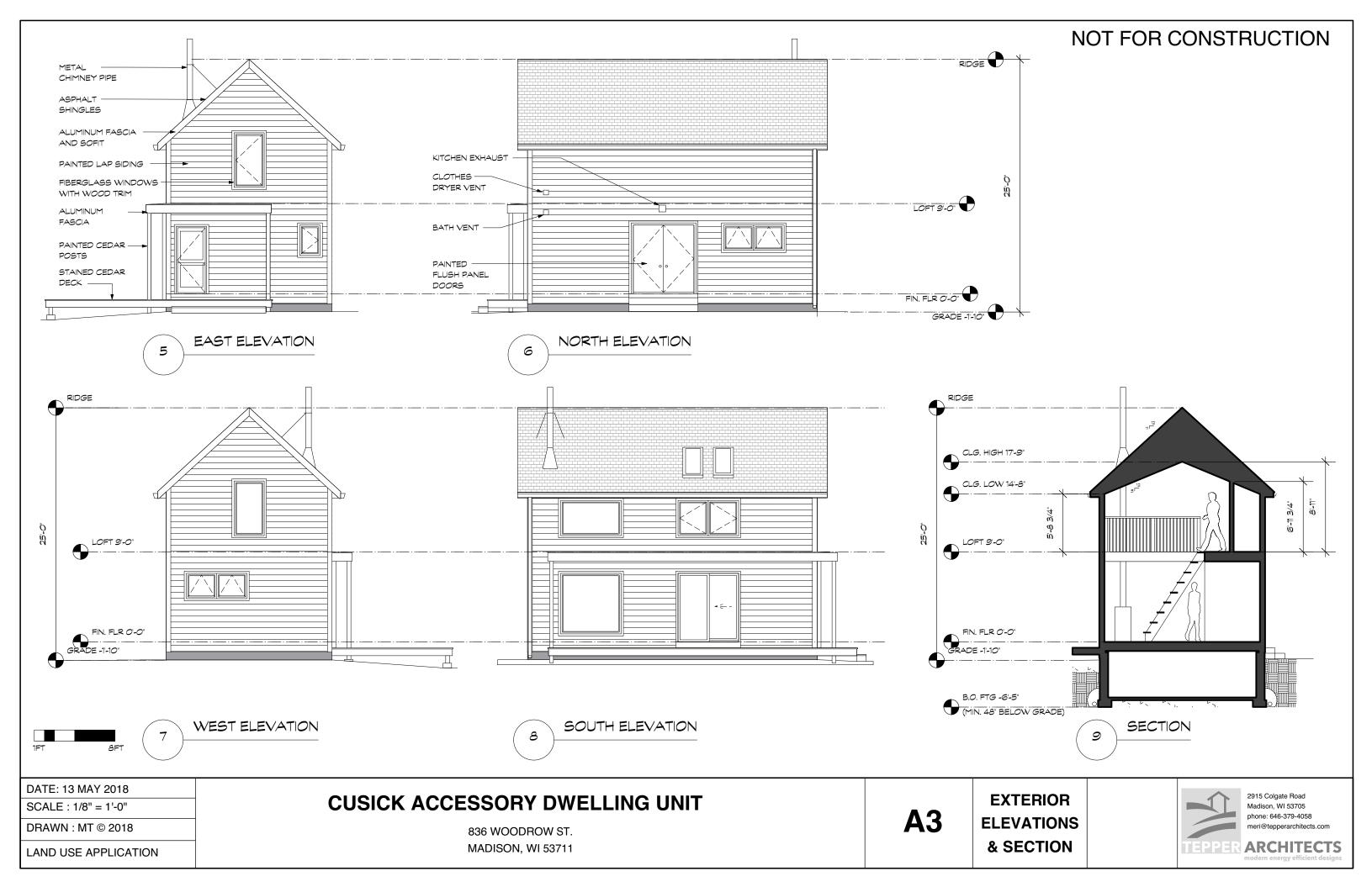
DRAWN : MT © 2018

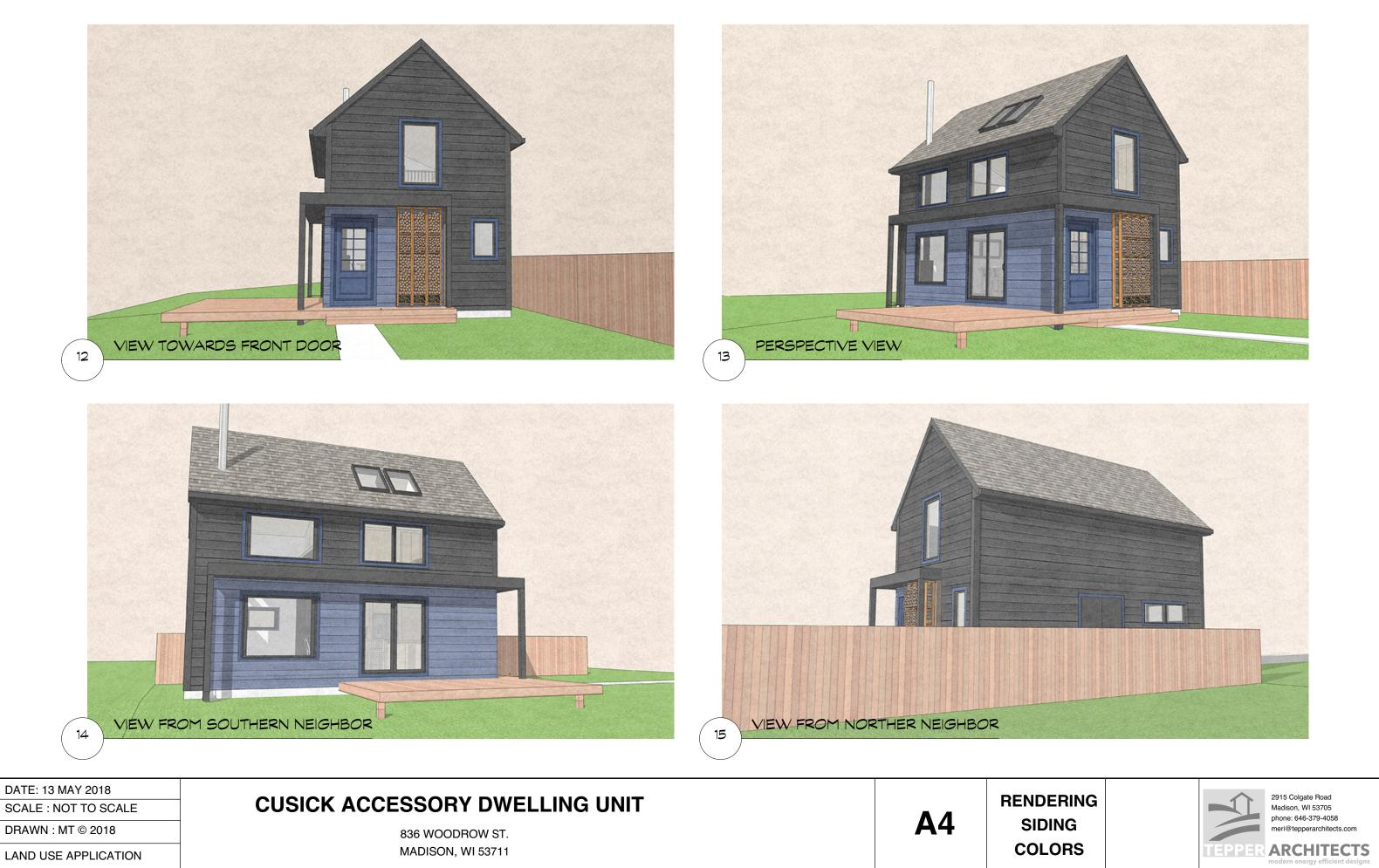
LAND USE APPLICATION

CUSICK ACCESSORY DWELLING UNIT

836 WOODROW ST. MADISON, WI 53711







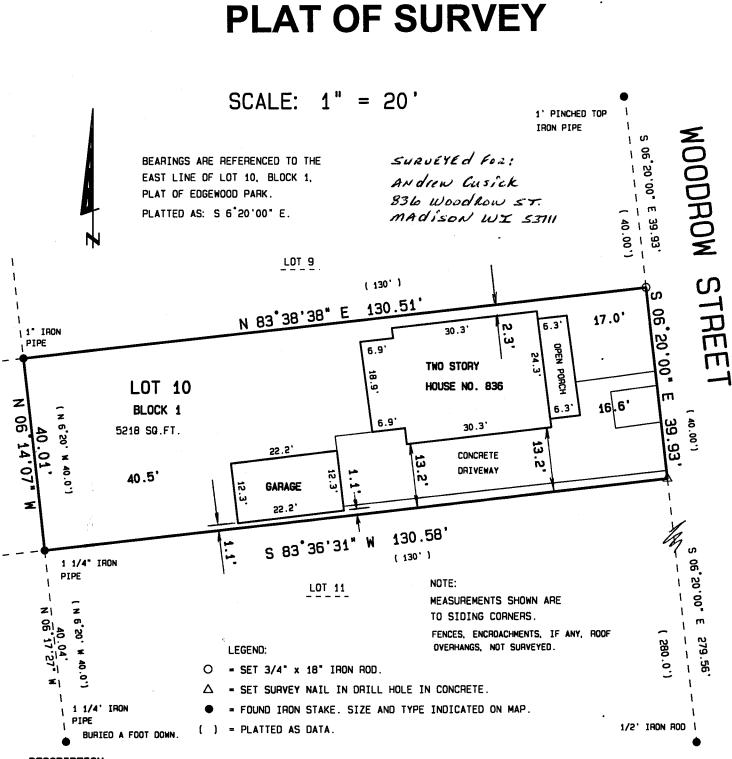
LAND USE APPLICATION

Cusick Accessory Dwelling Unit 836 Woodrow St. Madison, WI 53711

Legal Description EDGEWOOD PARK, LOT 10, BLOCK 1, CITY OF MADISON, DANE COUNTY WISCONSIN

Project Lot Area = 5218 SF or .12 acres

Zoning District TR-C2



DESCRIPTION:

LOT 10, BLOCK 1, EDGEWOOD PARK, IN THE CITY OF MADISON, DANE COUNTY, WISCONSIN.

NOTES:

The disturbance of a survey stake by anyone is in violation of Section 236.32 of Wisconsin Statutes. Wetlands if present have not been delineated. This survey is subject to any and all easements and agreements both recorded and unrecorded.

SURVEYOR'S CERTIFICATE:

I, Kevin M. Radel, Wisconsin Registered Land Surveyor S-1852, do hereby certify that by the order of those listed hereon, I have surveyed, monumented and mapped the above described lands.

I do further certify that this is a true and correct representation of the boundaries of the lands surveyed, including any features shown hereon, and that I have fully complied with the Administrative Code No. 7.01 in surveying and mapping the same to the best of my knowledge and belief.

Fr

Kevin M. Radel Registered Land Surveyor S-1852 Dated: 0CT. 30, 2017



ARROW Land Surveying A Division of Radel and Associates, Inc. 109 Kingston Way Waunakee, WI 53597 Tel: (608) 849-8116

PREPARED BY

17R - 97 Job No. ___

