

Hearing Impaired TDD (800) 542-2289

	2016.05.16 LANDMARKS COMMISSION	
	2017.06.02 PERMIT SET	
<u> </u>	2018.05.14 LANDMARKS REVISION	
Revisions		

Issue Date:
Project No.
Drawn:
Checked: 2017.06.02 Approved:

Sheet Title

138 S. Franklin St.

SITE PLAN

Sheet No. **AS100**

5/8/2018 9:38:22 AM

BUILDING & CODE INFO. 2 STORIES + BASEMENT Occupancy: EXISTING DR1 Building Codes: Gross Building Areas: 2009 IBC 4,619 SF 1,362 SF BASEMENT 1,332 SF FIRST FLOOR 436 SF FRONT PORCH 157 SF BACK PORCH 1,332 SF SECOND FLOOR Site Area: Parking: 0.1 ACRES 2 CAR PARKING PAD Setbacks: FRONT: SIDE: BACK: AVG. OR <20' 5' MINIMUM 18-4" MINIMUM <u>Height</u> 35' MAX. 20 PSF Wind Load: Snow Load: 30 PSF

Balcony, Deck, Porch 40 PSF

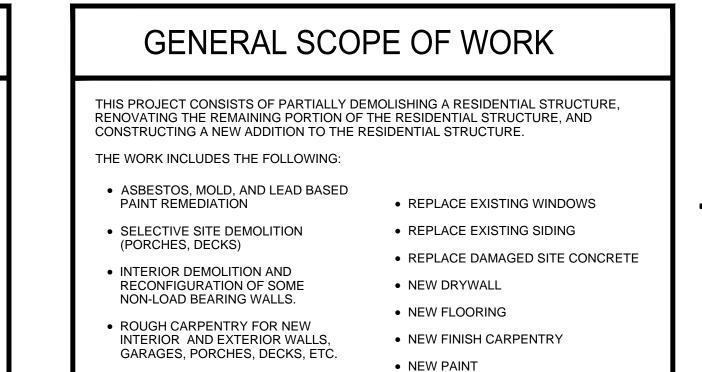
50 PSF

20 PSF

Live Loads: Floor

Garage Floor

Ceiling w/ Storage

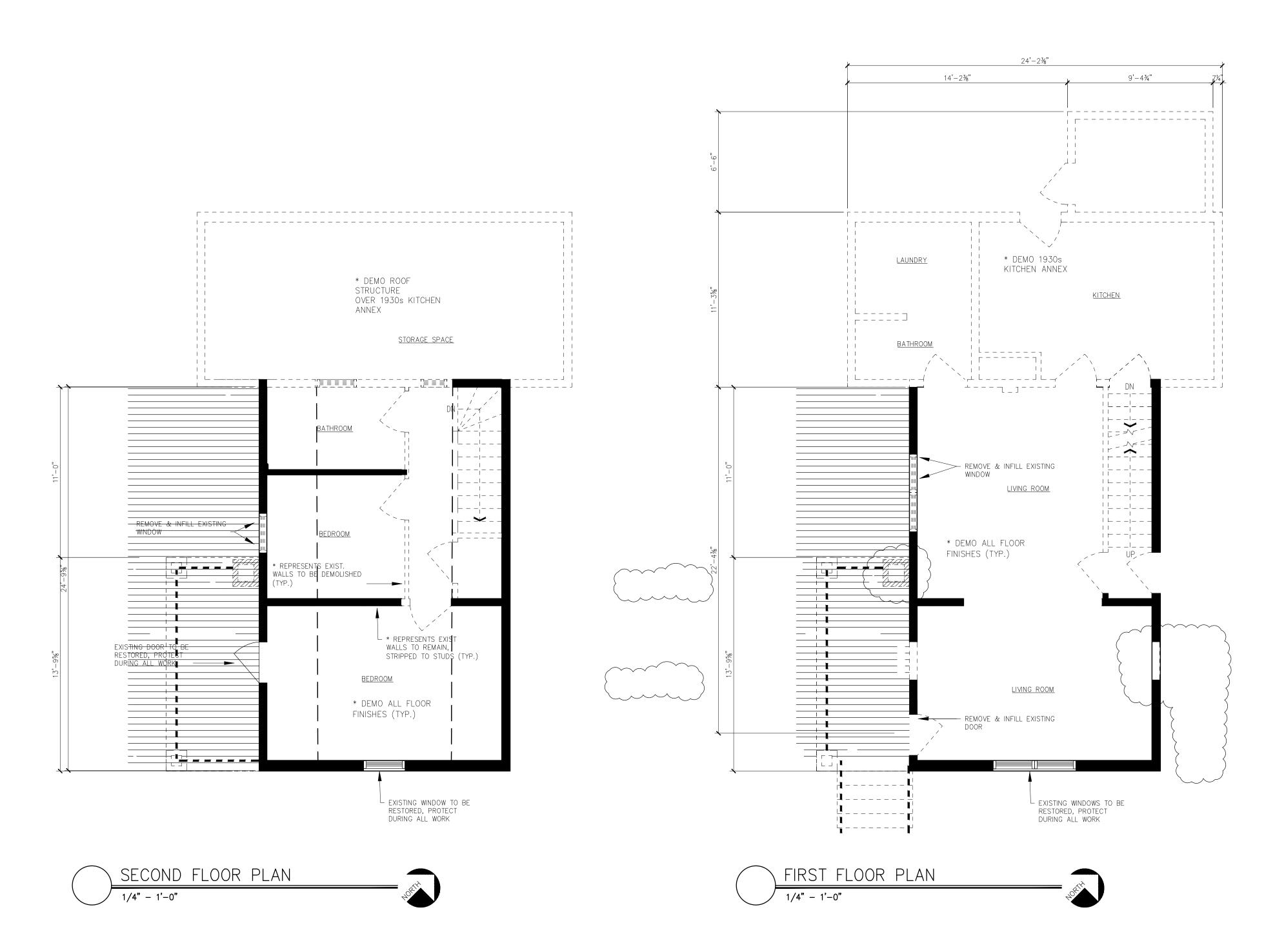


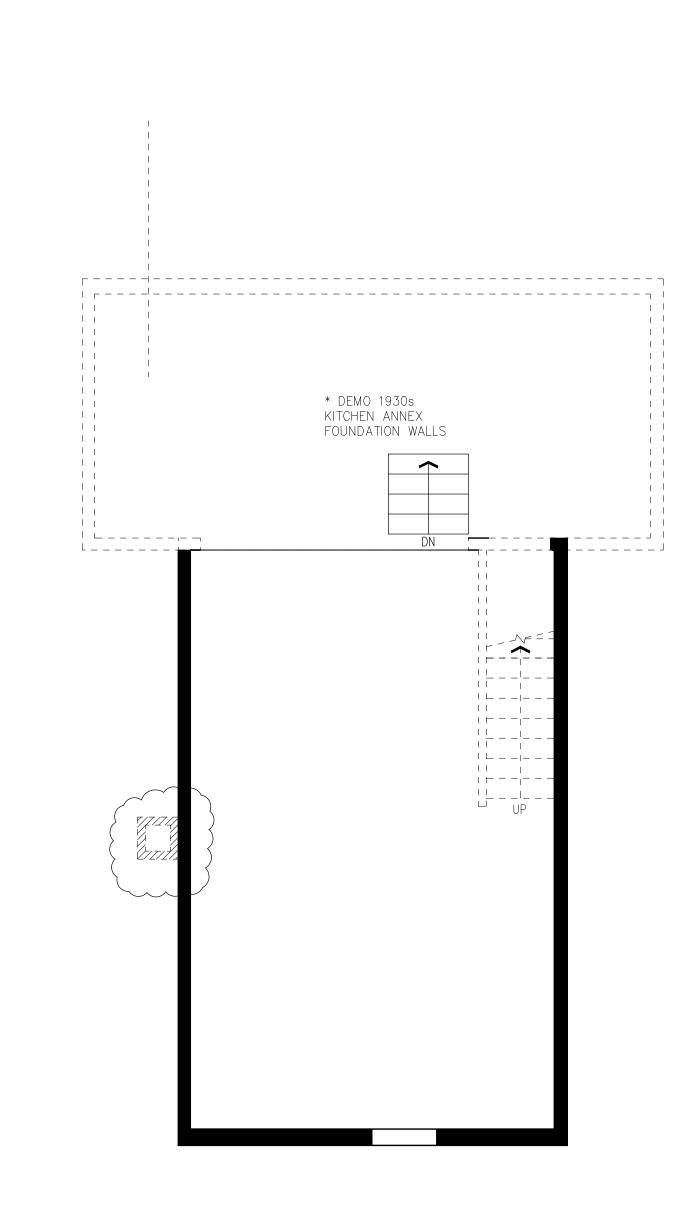
NEW APPLIANCES, ETC.

NEW PLUMBING SYSTEMS

NEW MECHANICAL SYSTEMS

REPLACE EXISTING ROOFING SYSTEMS





BASEMENT PLAN

2016.05.16 LANDMARKS COMMISSION 2017.06.02 PERMIT SET /5 | 2018.05.14 LANDMARKS REVISIC Revisions

2017.06.02 Issue Date: Project No. Drawn: Checked: Approved:

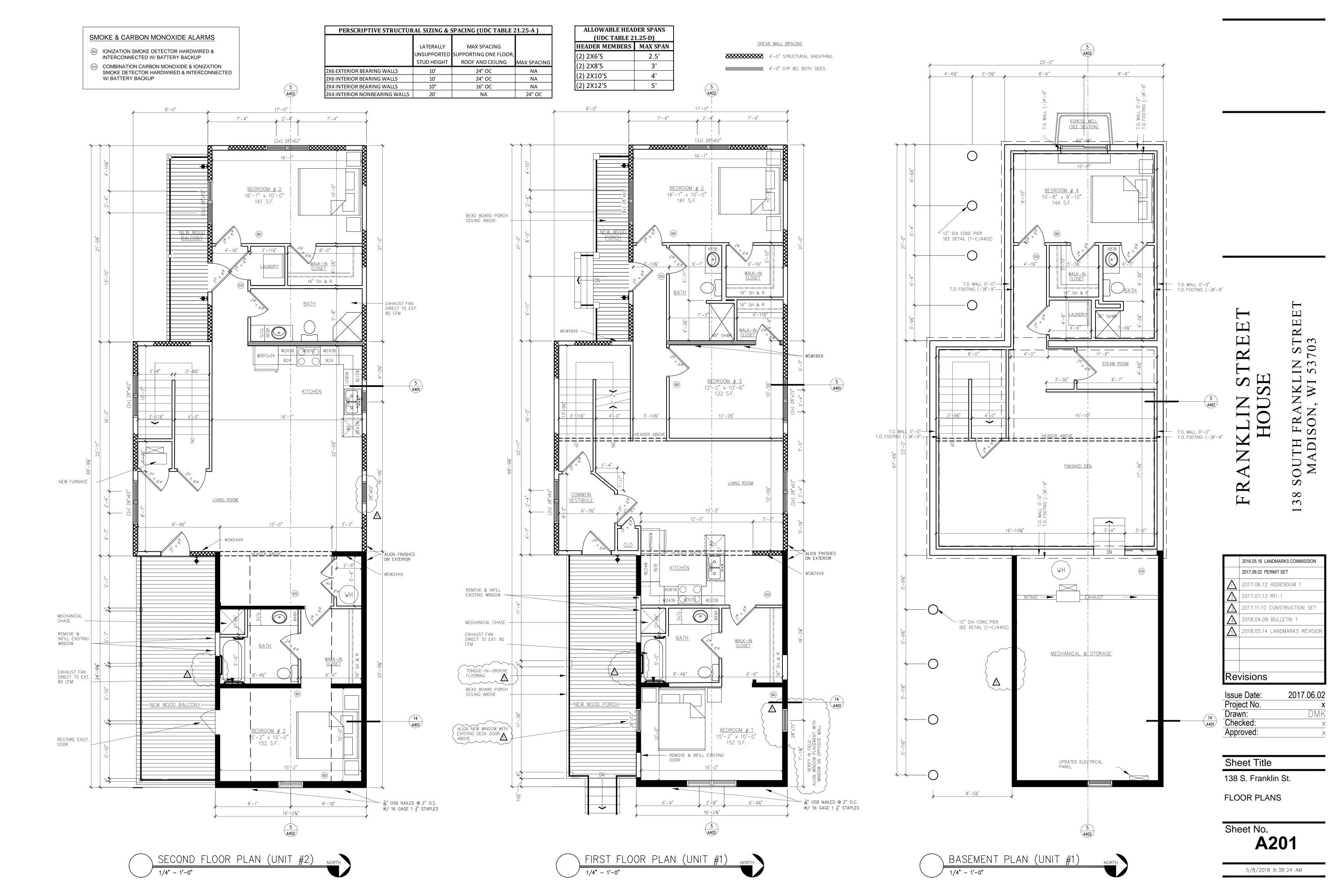
Sheet Title

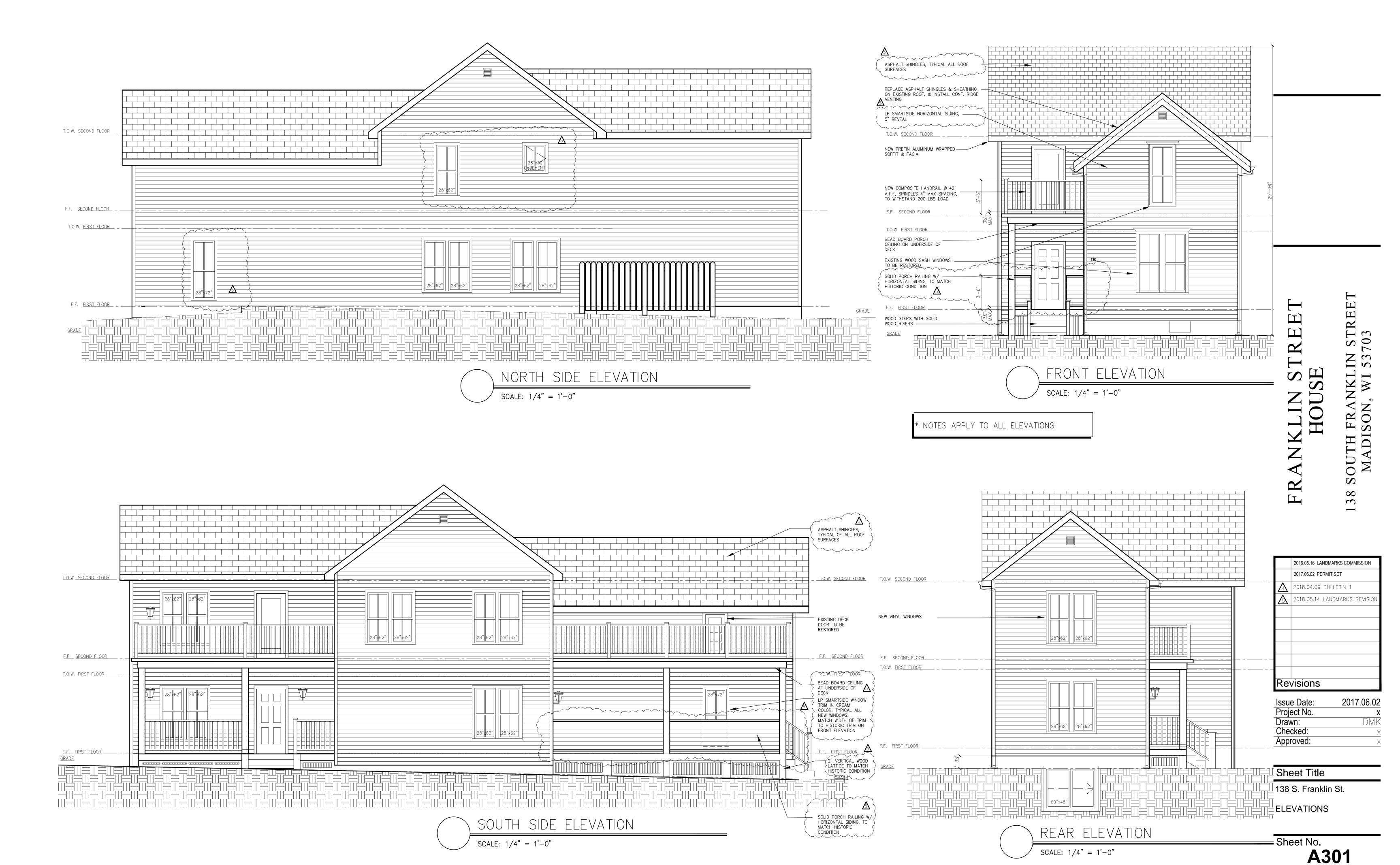
138 S. Franklin St.

DEMOLITION PLANS

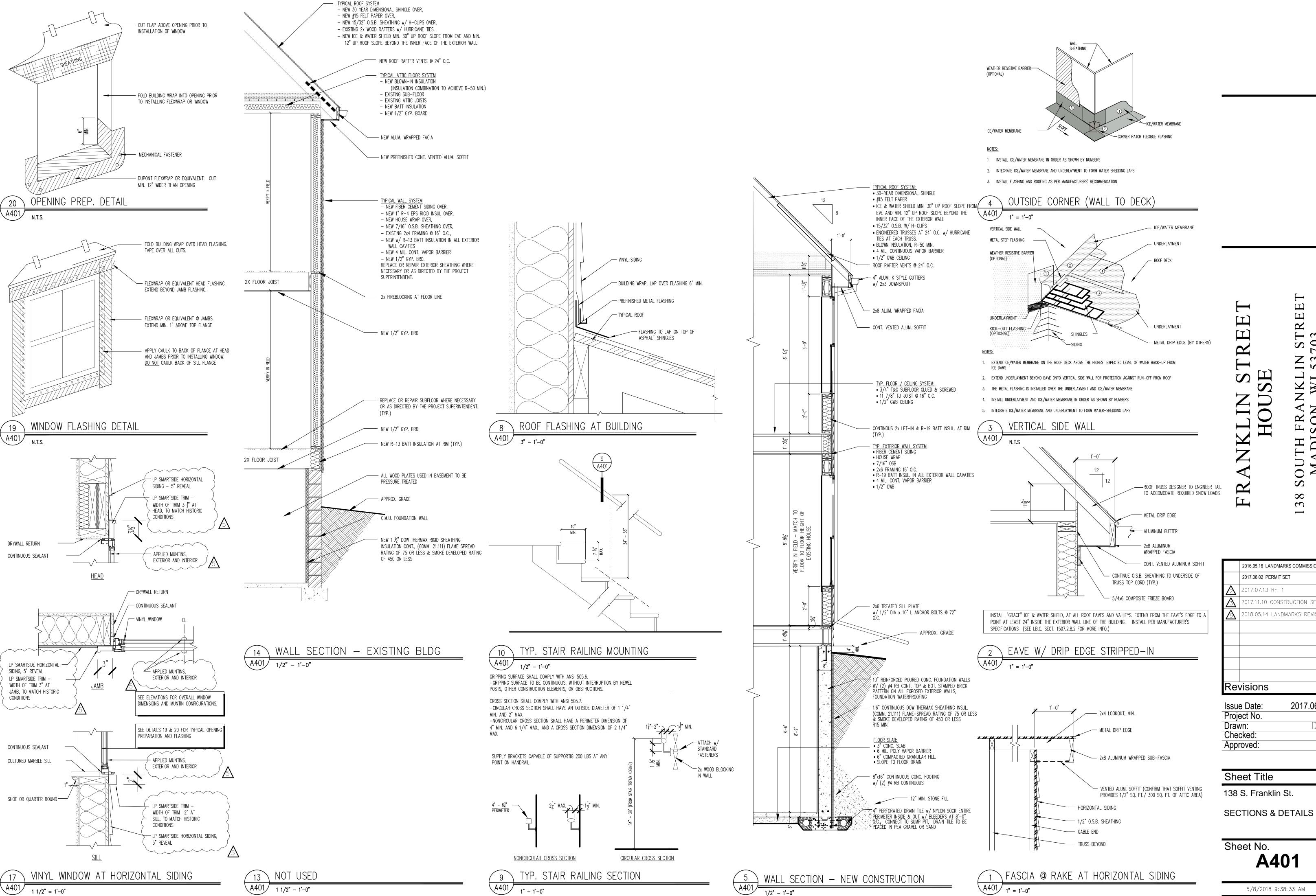
Sheet No. A101

5/8/2018 8:18:07 AM





5/8/2018 9:47:04 AM



2016.05.16 LANDMARKS COMMISSION 2017.06.02 PERMIT SET 2017.07.13 RFI 1 2017.11.10 CONSTRUCTION SET 2018.05.14 LANDMARKS REVISIO Revisions

S

2017.06.02 Issue Date: Project No. Drawn: Checked: Approved:

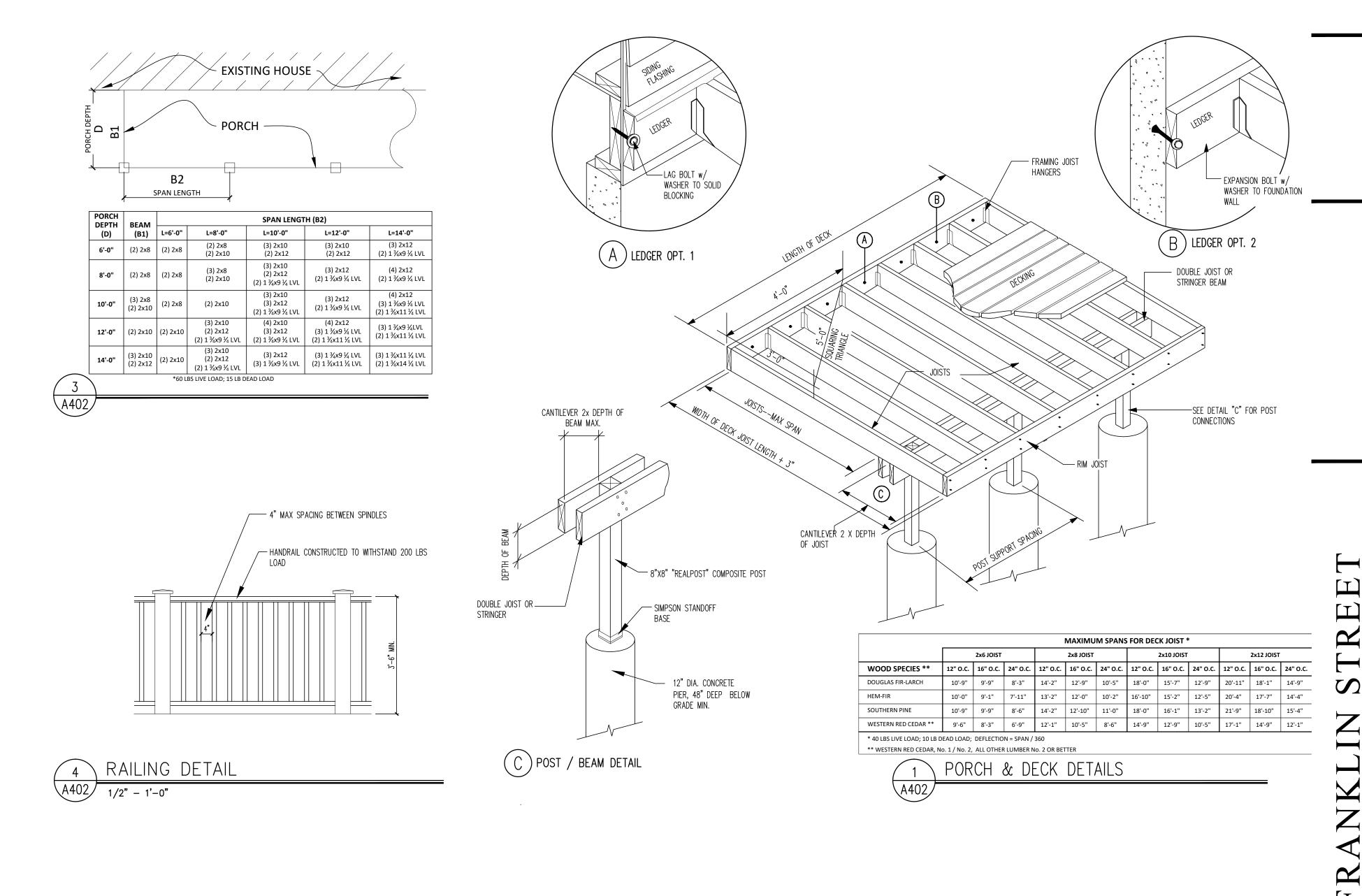
Sheet Title

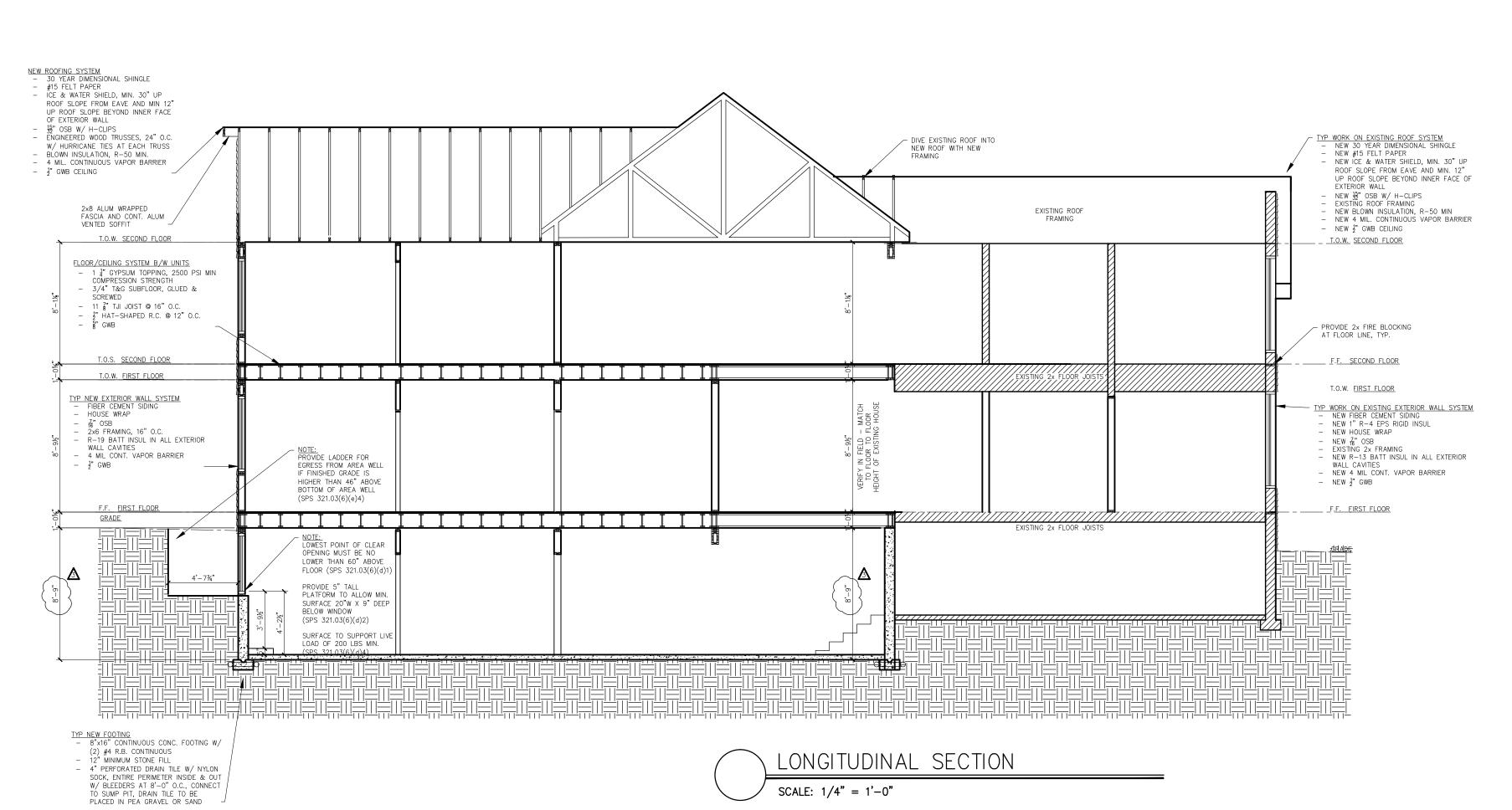
138 S. Franklin St.

Sheet No.

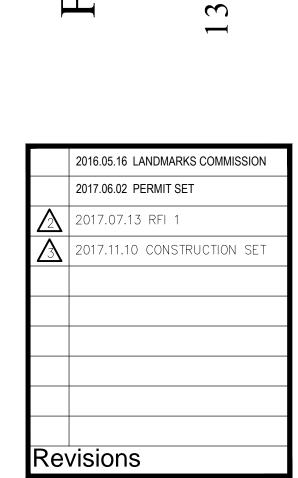
A401

5/8/2018 9:38:33 AM





SCALE: 1/4" = 1'-0"



NKLIN STREET WI 53703

S

Issue Date:	2017.06.02
Project No.)
Drawn:	DMŁ
Checked:	>
Approved:	>
Approvea:	

Sheet Title

138 S. Franklin St.

PORCH & DECK DETAILS

Sheet No.

A402

11/10/2017 11: 20: 23 AM