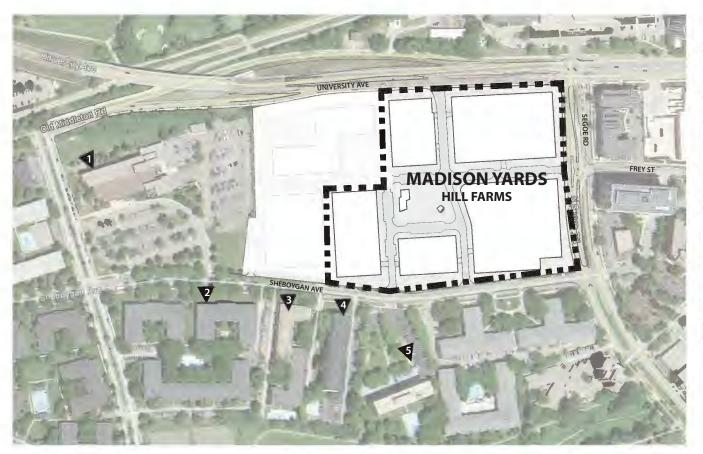


FIGURE 1 - LOCATOR MAP













1. AMERICAN RED CROSS



4. HILLDALE TOWER



5. PARK TOWER AT HILLDALE

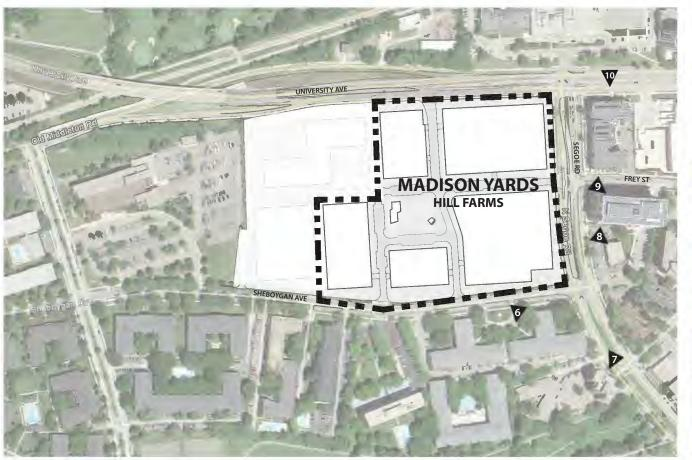
CONTEXTUAL SITE INFORMATION





MADISON YARDS HILL FARMS

MARCH 23, 2018





6. THE NORMANDY APARTMENTS



7. SEGOE GARDENS ASSISTED LIVING



8. VENTURE



9. WESTON PLACE



10. OVERLOOK AT HILLDALE

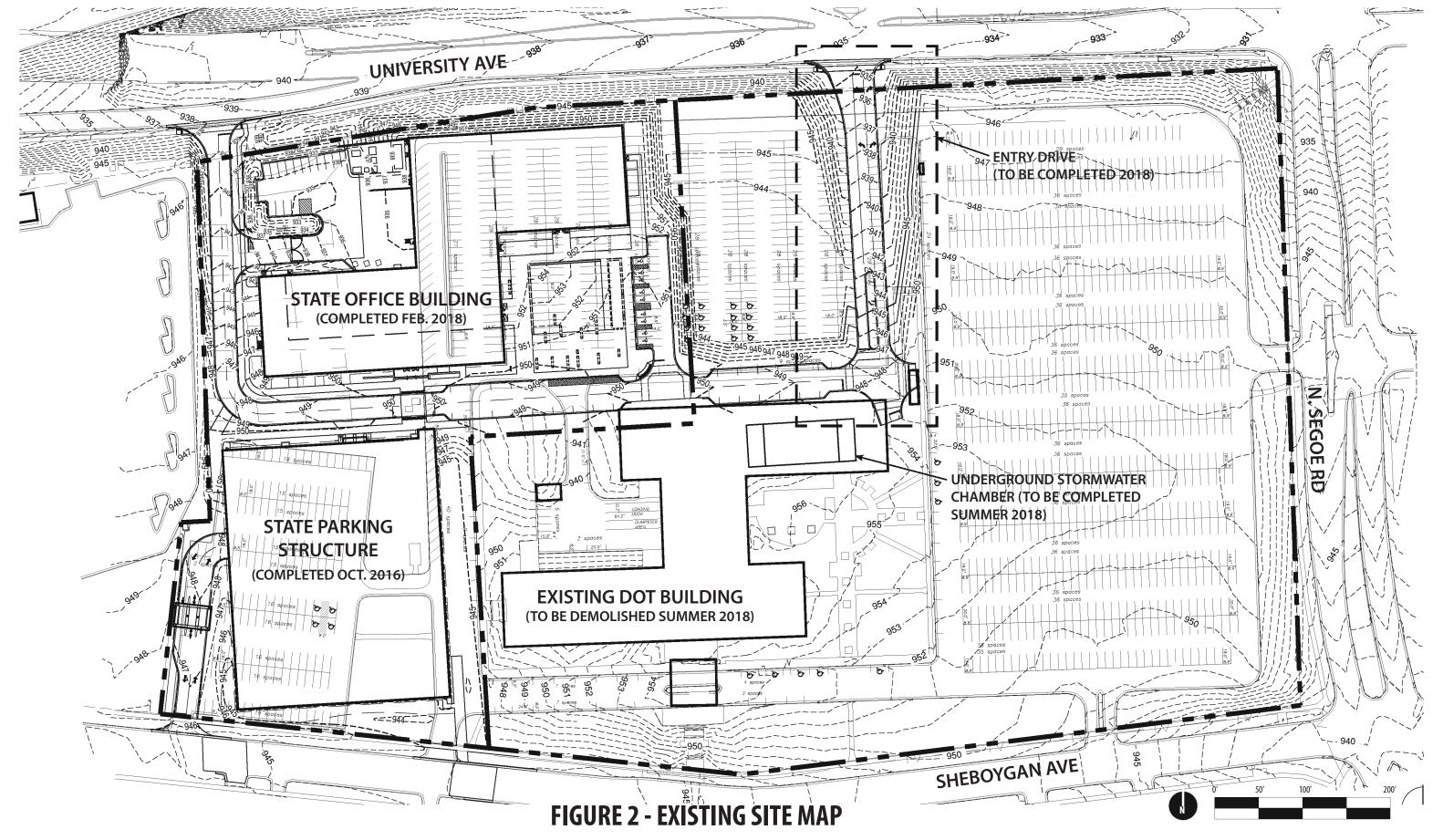
CONTEXTUAL SITE INFORMATION





MADISON YARDS
HILL FARMS

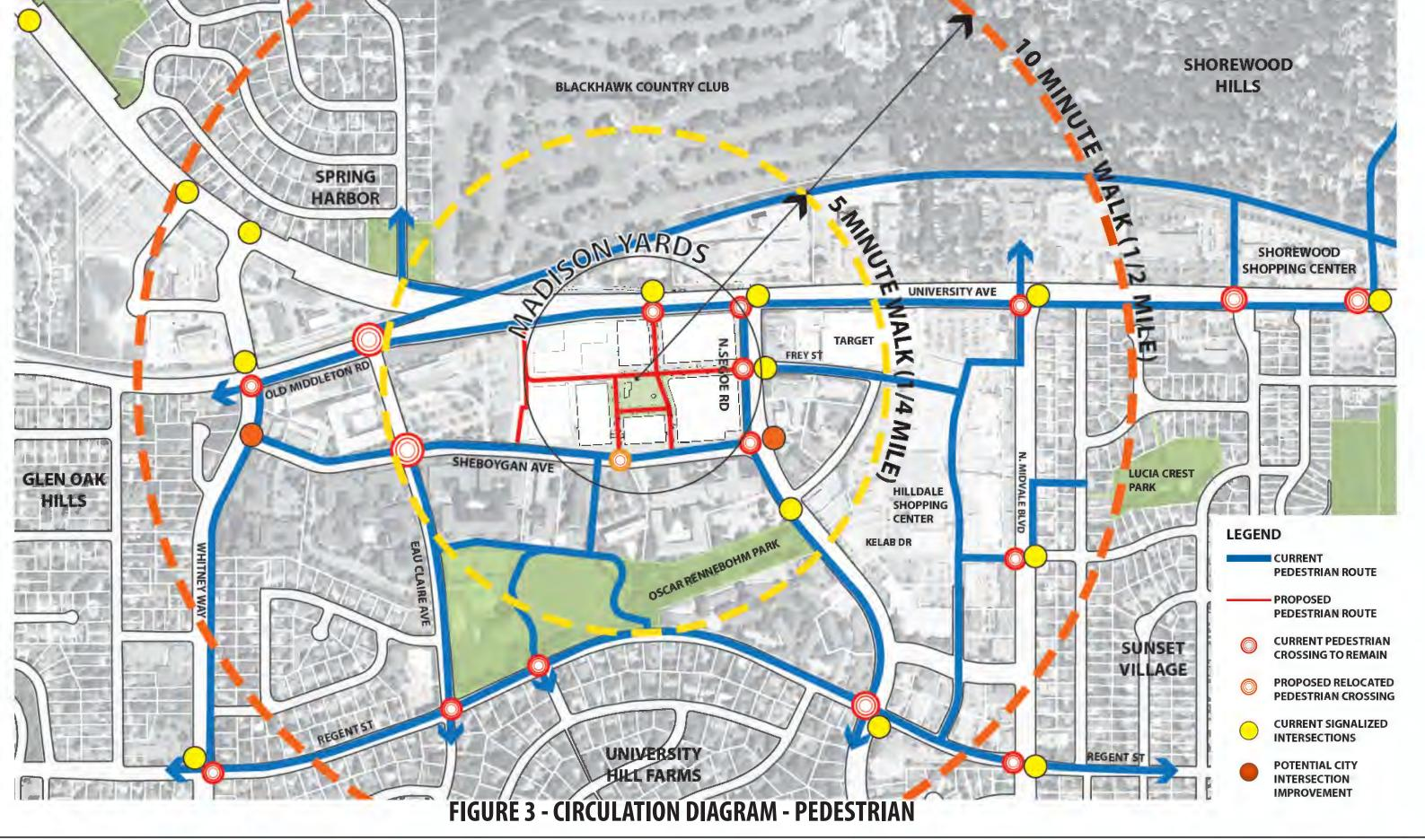








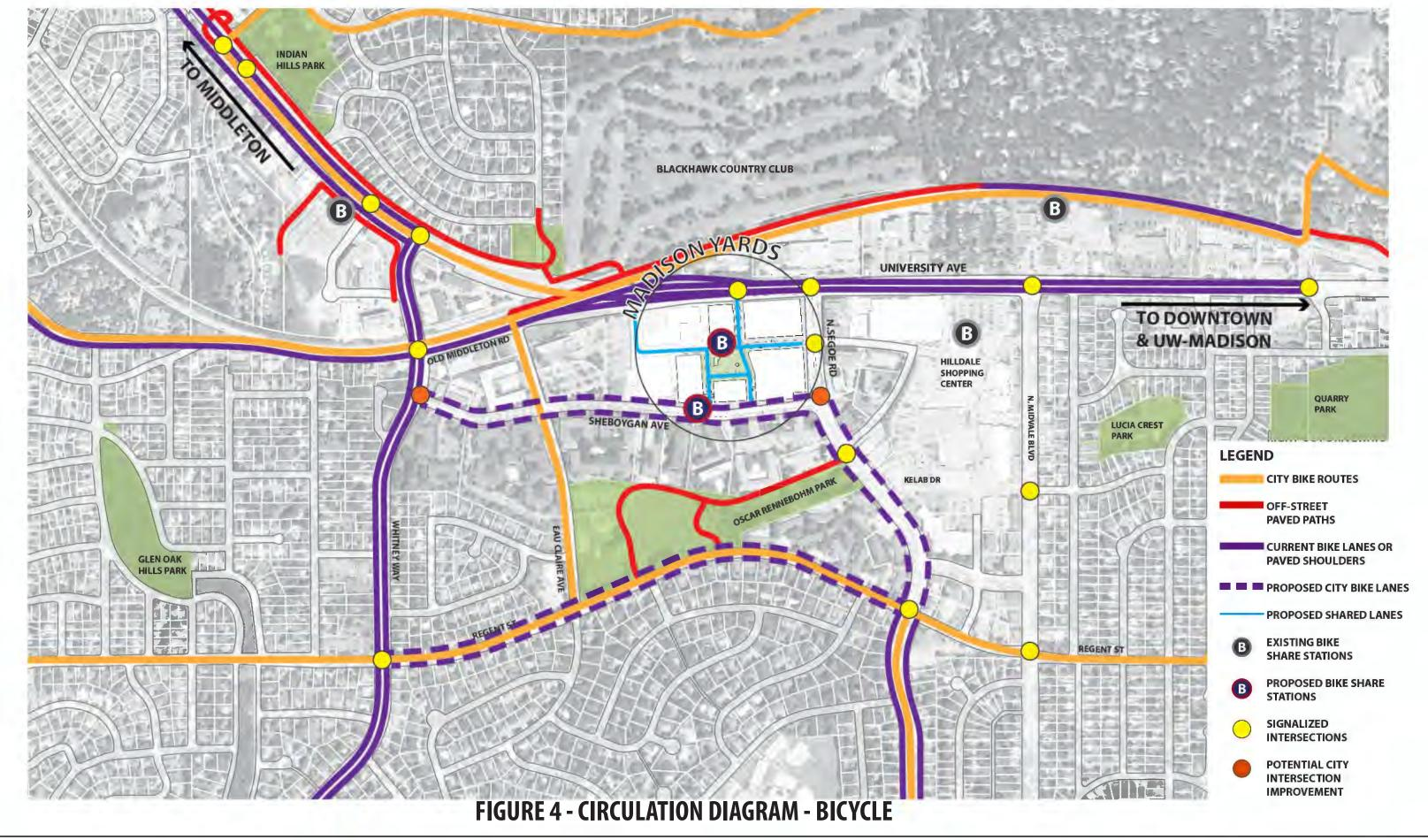








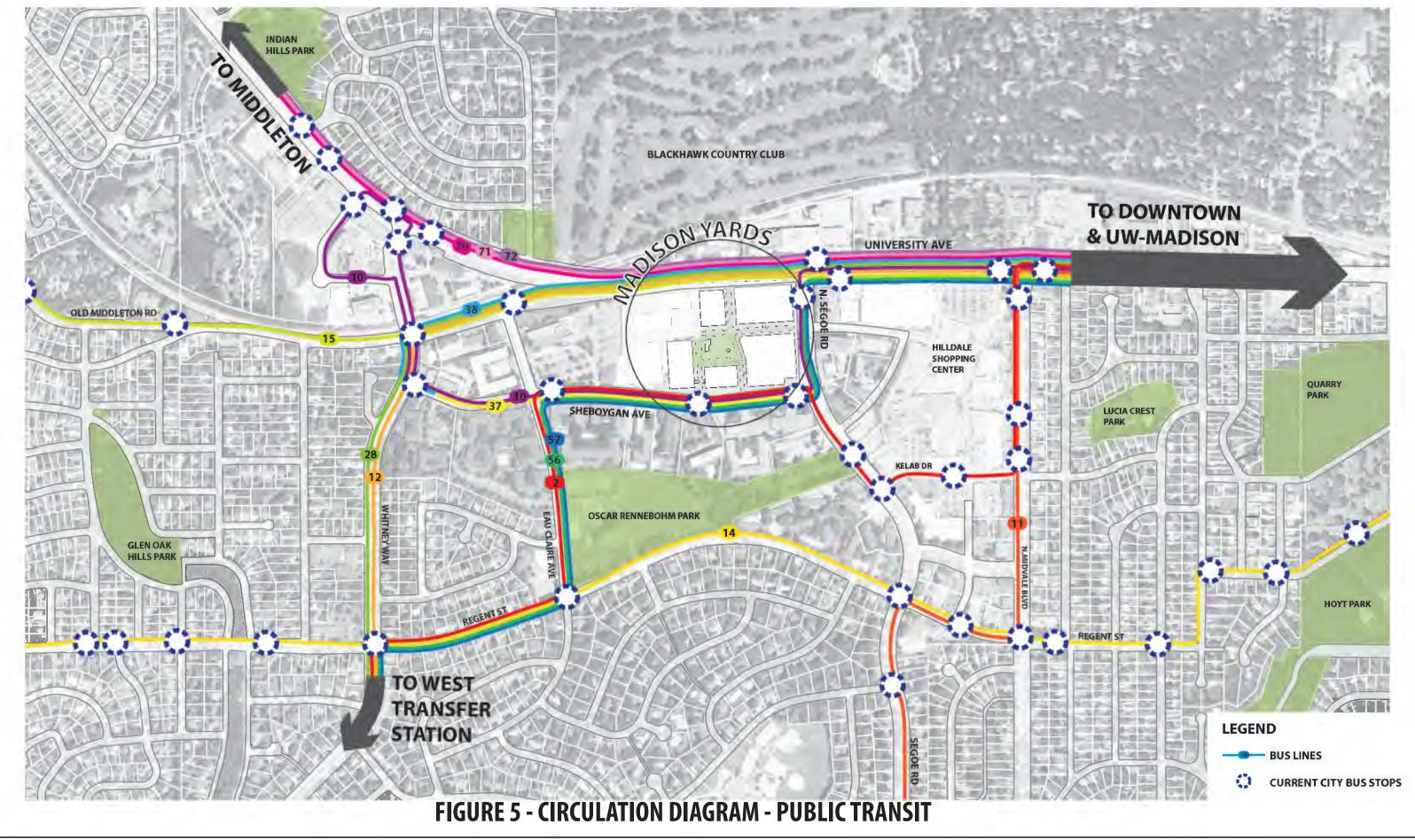








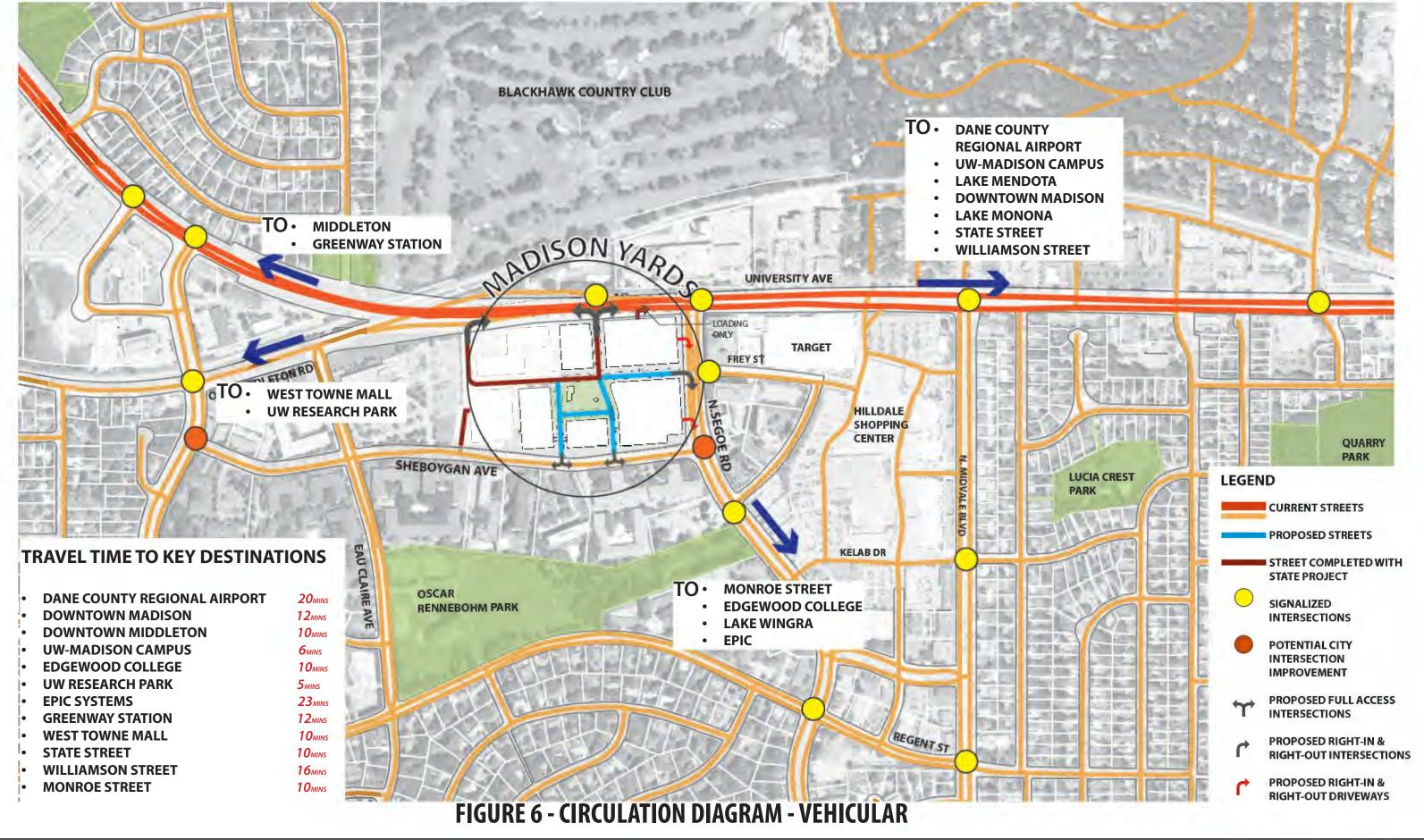








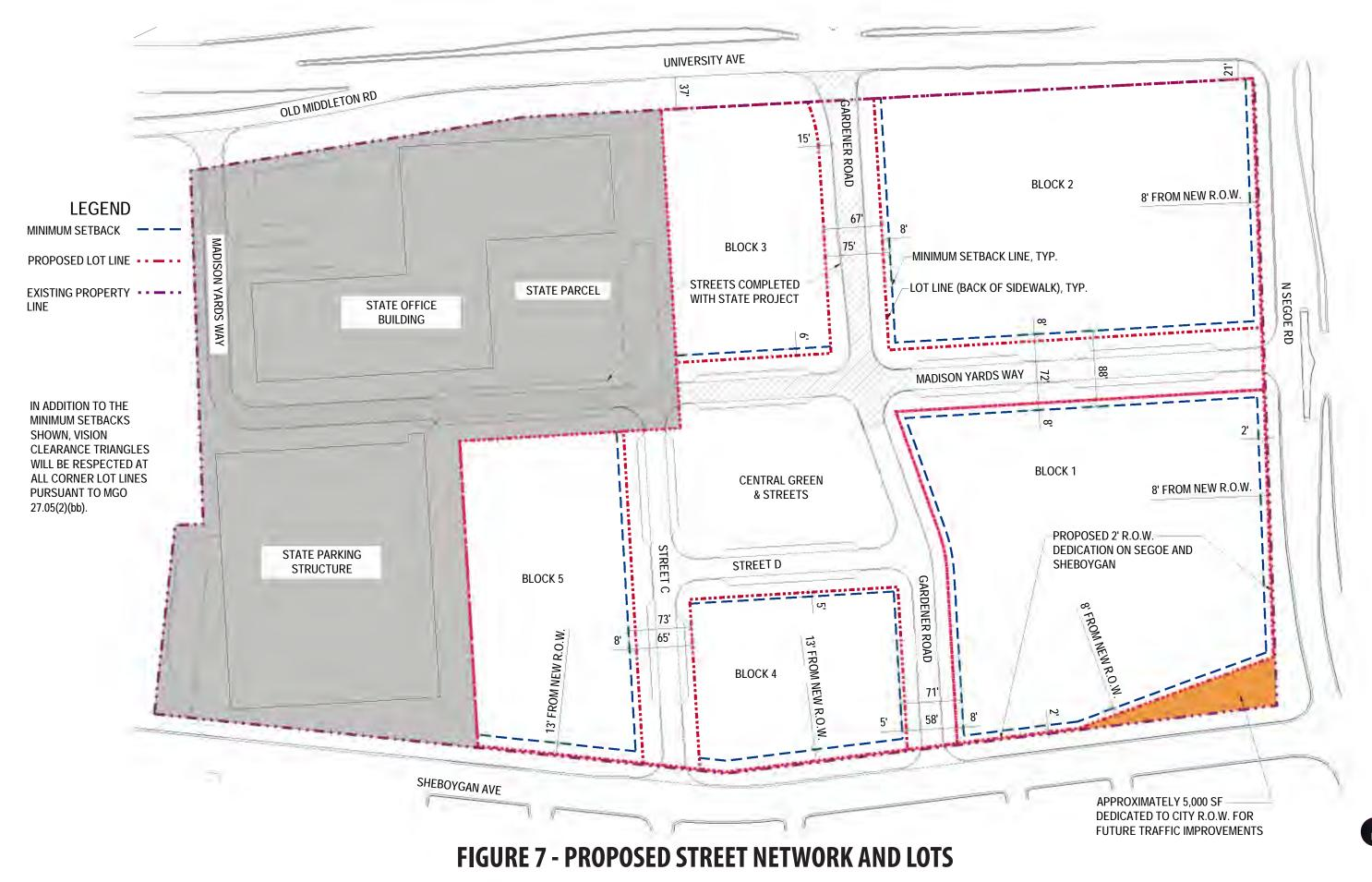




















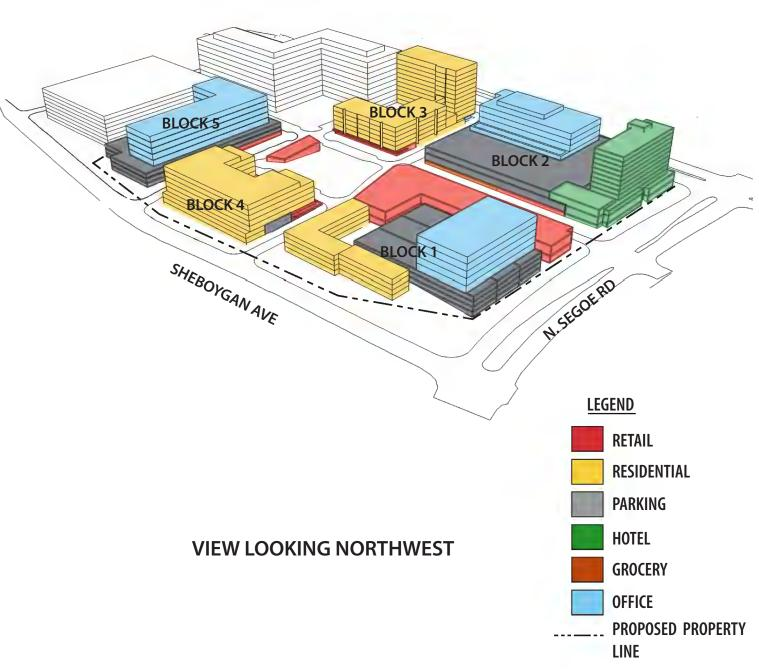


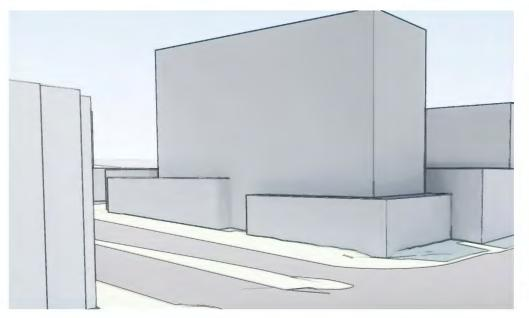
FIGURE 841T BWADSNEG MASSING

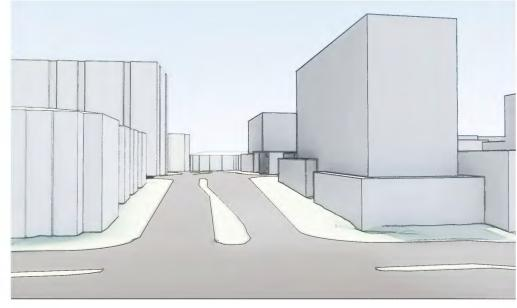
NOTE: POTENTIAL MASSING ONLY. DOES NOT REPRESENT FINAL ARCHITECTURE OR CONFIGURATION (WILL BE ADDRESSED IN FUTURE SIP SUBMITTALS).

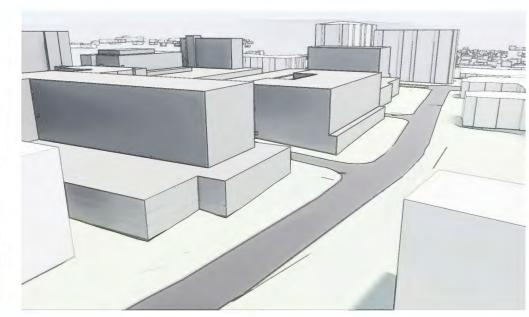








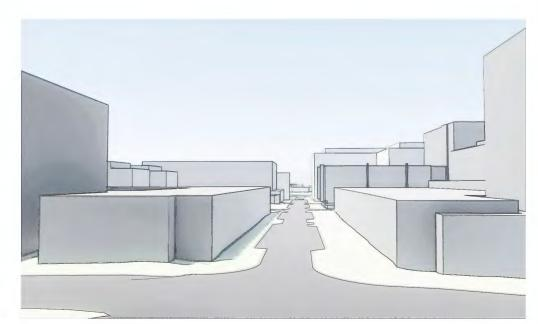




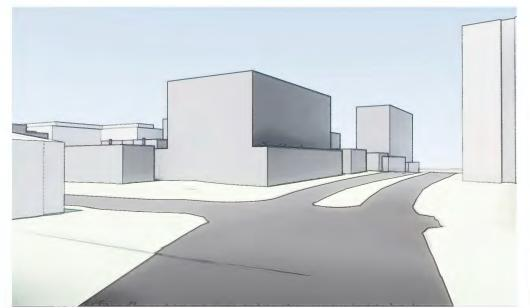
LOOKING EAST ON UNIVERSITY AT SEGOE

LOOKING SOUTH AT SEGOE AT UNIVERSITY

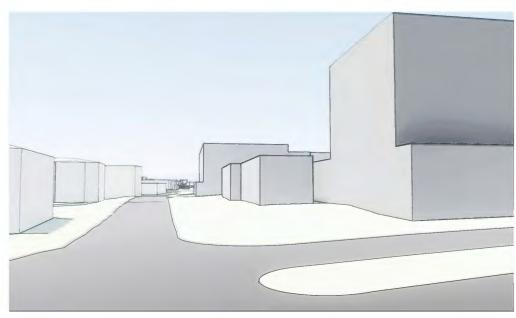
LOOKING NE FROM SHEBOYGAN







LOOKING NW AT SEGOE AND SHEBOYGAN



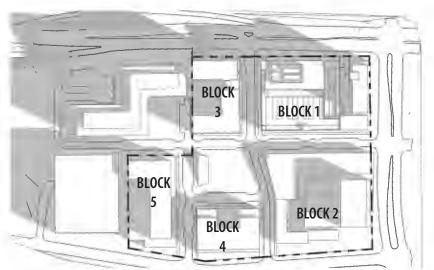
LOOKING WEST ON SHEBOYGAN AT SEGOE

FIGURE 8B - BUILDING MASSING

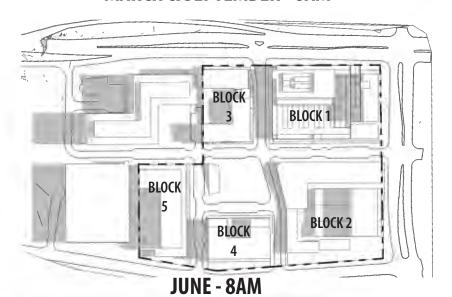


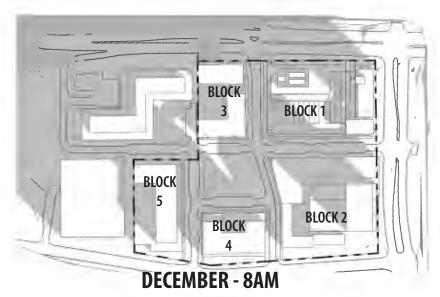


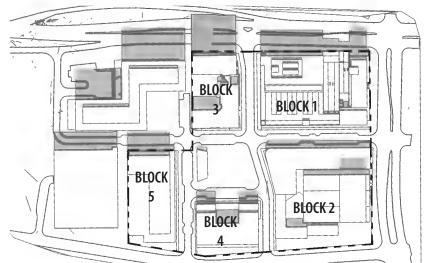




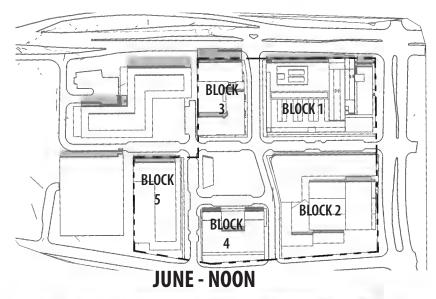
MARCH & SEPTEMBER - 8AM







MARCH & SEPTEMBER - NOON



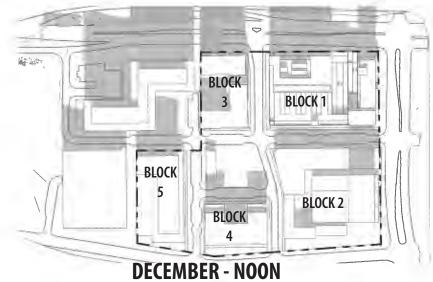
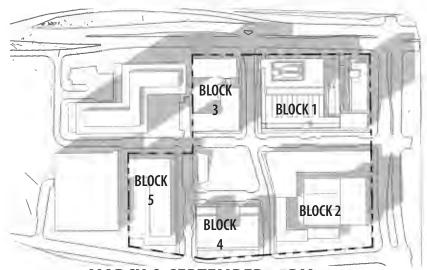
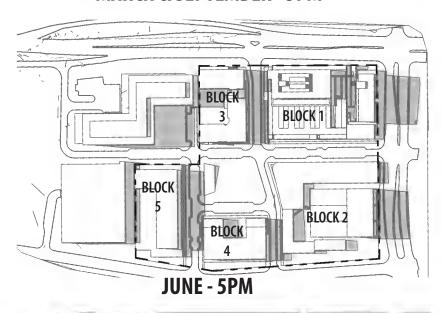
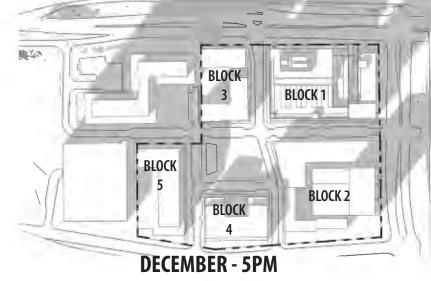


FIGURE 9 - SHADE STUDIES



MARCH & SEPTEMBER - 5PM









MADISON YARDS



UNIVERSITY AVE N. SEGOE RD ARDENER RD **BLOCK 3 BLOCK 2 STATE OFFICE BUILDING** MADISON YARDS WAY **STATE PARKING BLOCK 5 BLOCK 1 STRUCTURE** STREET D GARDENER RD **BLOCK 4** SHEBOYGAN AVE





LEGEND

STREET TREE SOIL CELLS

STREET TREE PLANTERS

PERMEABLE PAVEMENT

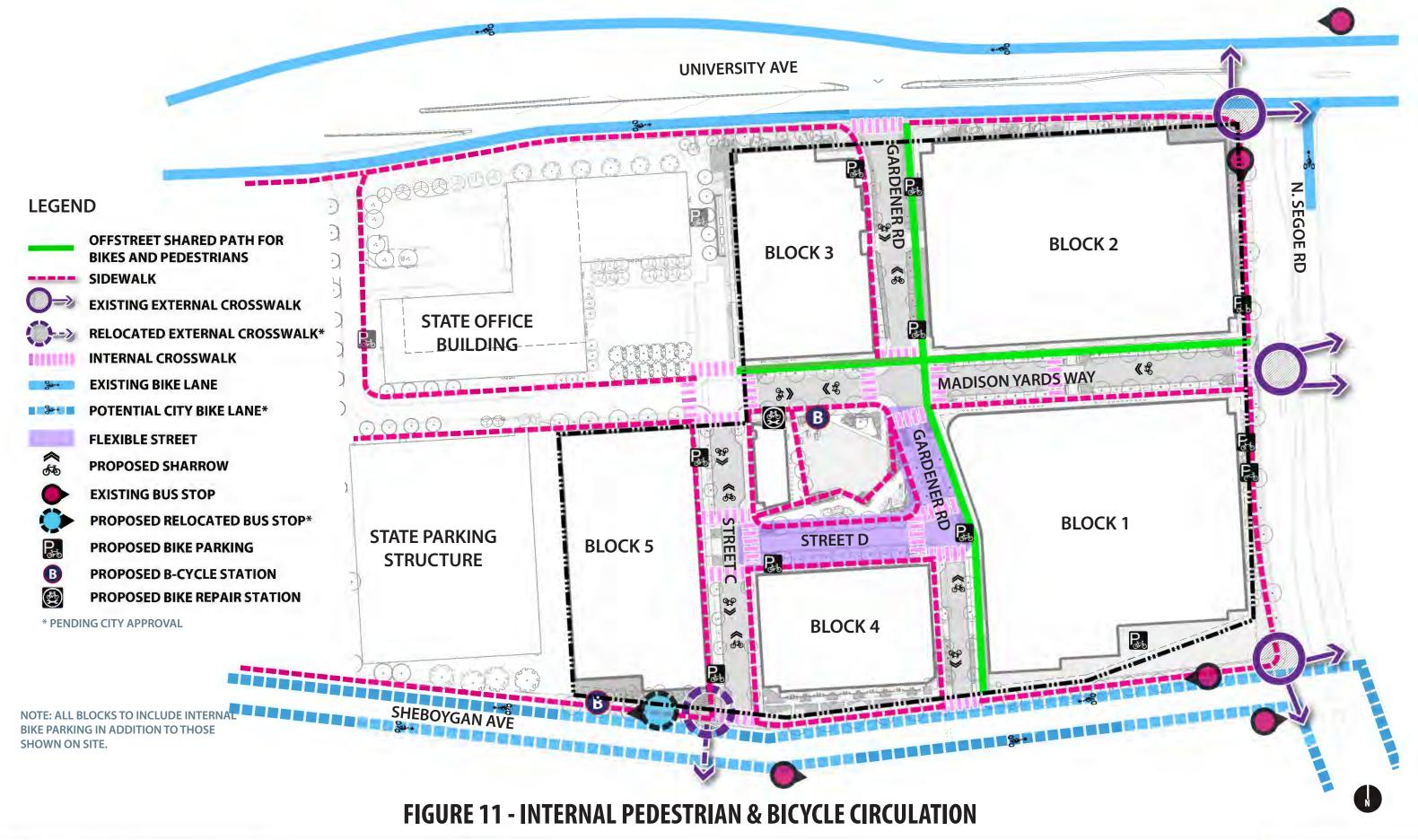
NOTE: POTENTIAL GREEN

DETAILED PLANS WILL BE PROVIDED AT THE SIP LEVEL.

UNDERGROUND DETENTION CHAMBER













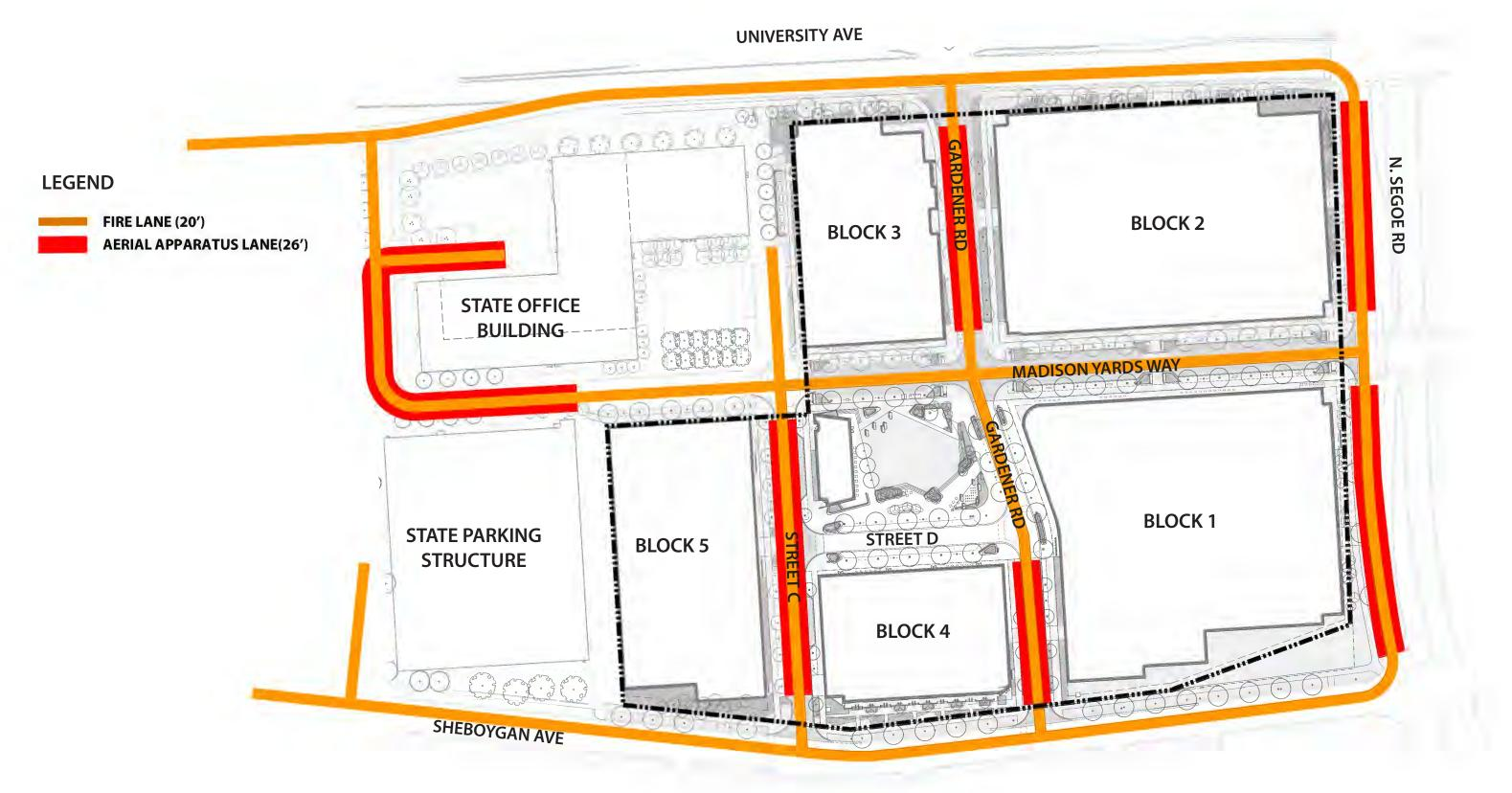


FIGURE 12 - FIRE ACCESS DIAGRAM










MAIN STREET - ANN ARBOR, MI



PLAN VIEW



PEDESTRIAN CENTRIC

The streets at Madison Yards are dimensioned based on examples of existing, high quality pedestrian environments. The three examples provided are well known as attractive, pedestrian-oriented, retail corridors that provide sufficient space for quality seating vegatation and circulation.

LARIMER STREET - DENVER, CO



PLAN VIEW

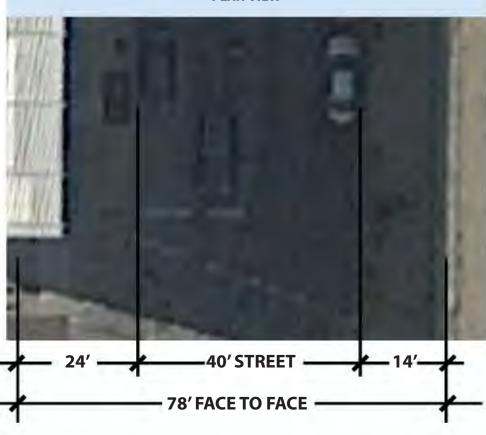


FIGURE 13A - PRECEDENT STREET SECTIONS

ST. PAUL AVENUE - MILWAUKEE, WI



PLAN VIEW



Note: All dimensions approximate, based on Google Earth









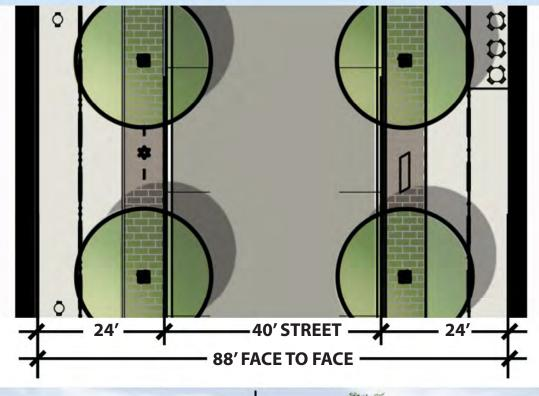
STATE STREET - MADISON WI



PLAN VIEW



MADISON YARDS WAY - MADISON WI





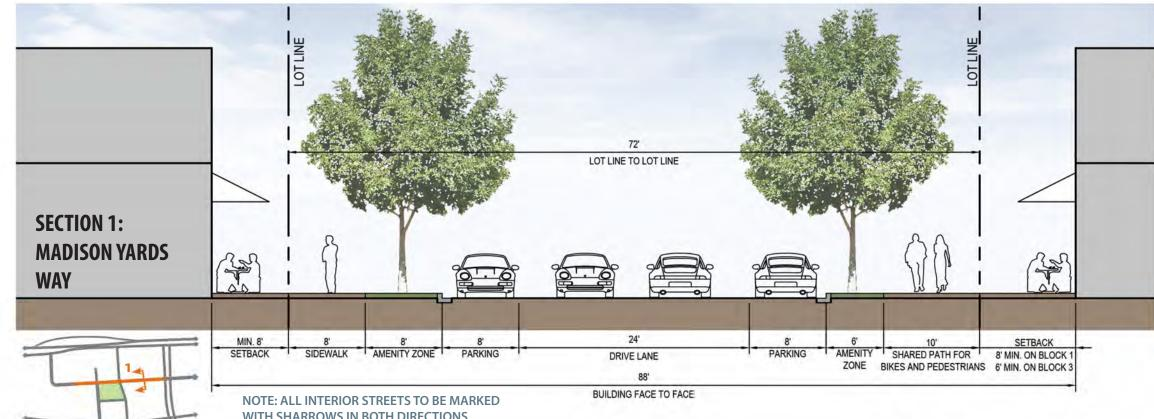



FIGURE 13B - PROPOSED STREET SECTIONS







MADISON YARDS
HILL FARMS



FESTIVAL STREET

Based on the concept of a *woonerf*, or shared street, the streets to the east and south of the central green are designed for use by pedestrians and vehicles. These street segments will function as normal streets for day to day use, but they are designed to be closed down for special events to extend

UNIVERSITY AVE BLOCK 3 (PRIMARY PUBLIC P PARKING) **STATE OFFICE** BUILDING 0000 **FESTIVAL STREET** (CLOSED DURING SPECIAL BLOCK 5 STATE PARKING **EVENTS**) STRUCTURE BLOCK 1 **BLOCK 4** VEHICULAR **CIRCULATION** SHEBOYGAN AVE the pedestrian plaza in the central green for larger functions such as the farmers' market or a concert. A ribbon curb and a row of objects such as bollards, planters, trees, light fixtures and stone markers delineate the travel areas while keep the space flexible for pedestrians during events.

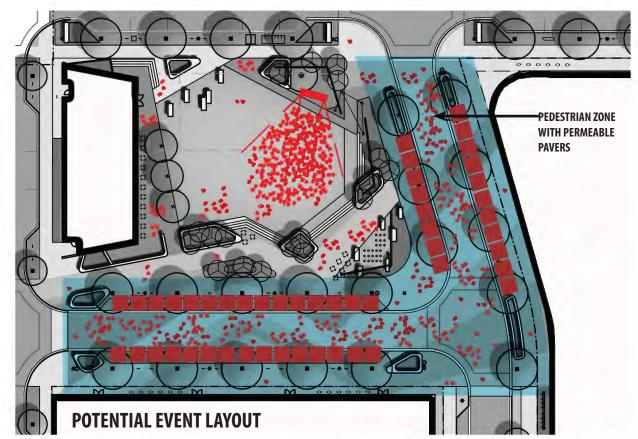






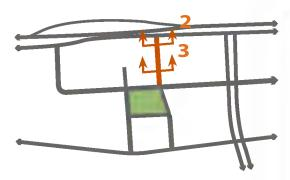
FIGURE 13C- PROPOSED STREET SECTIONS - FESTIVAL STREET



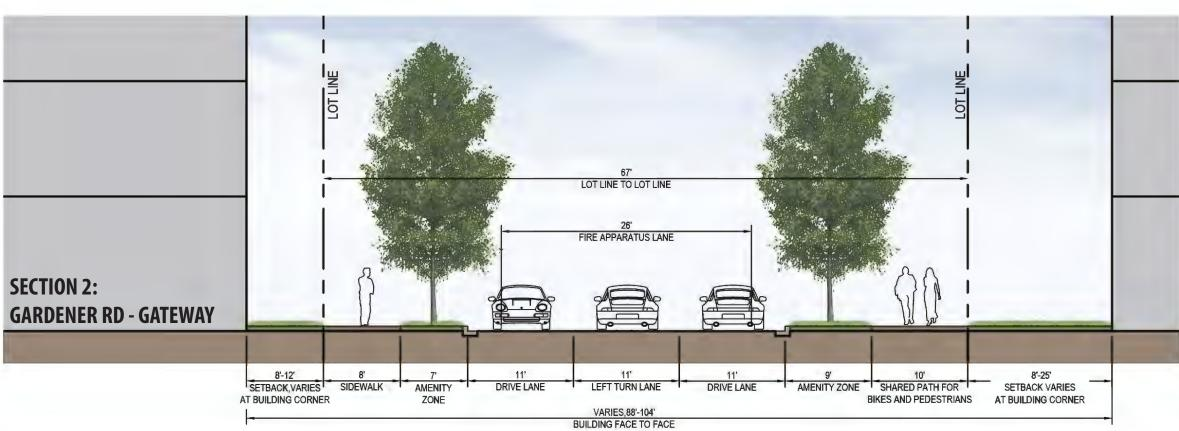


MADISON YARDS
HILL FARMS





NOTE: ALL INTERIOR STREETS TO BE MARKED WITH SHARROWS IN BOTH DIRECTIONS.

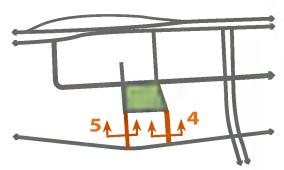




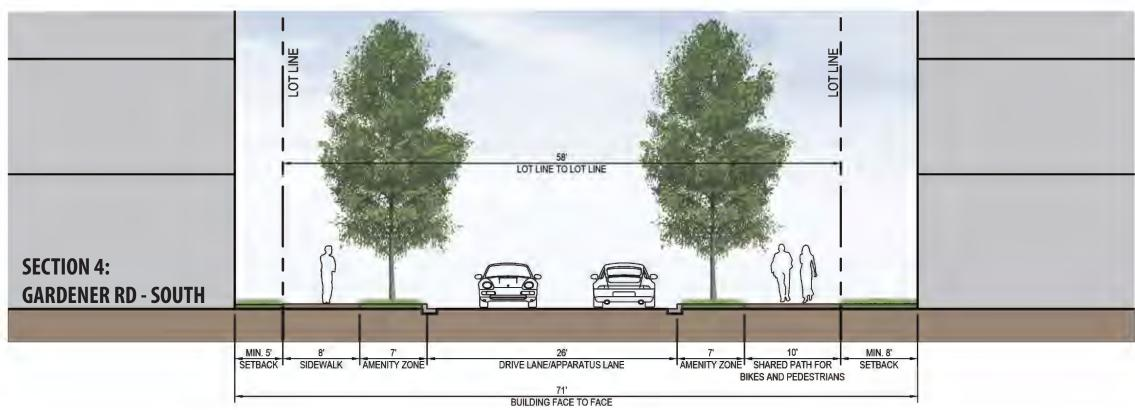








NOTE: ALL INTERIOR STREETS TO BE MARKED WITH SHARROWS IN BOTH DIRECTIONS.



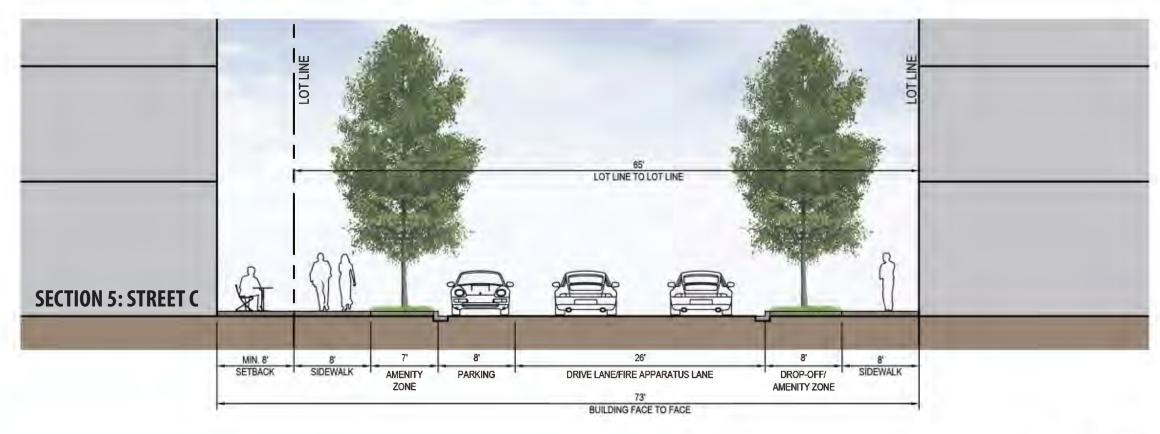



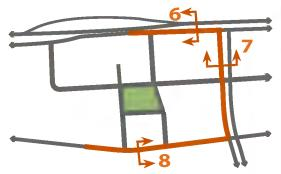
FIGURE 13E - PROPOSED STREET SECTIONS



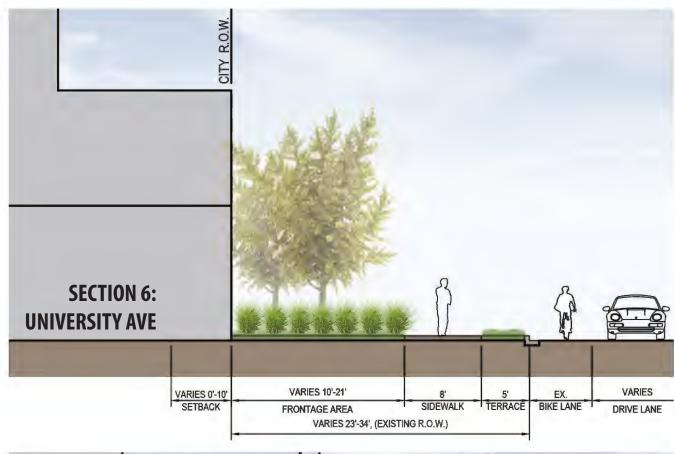


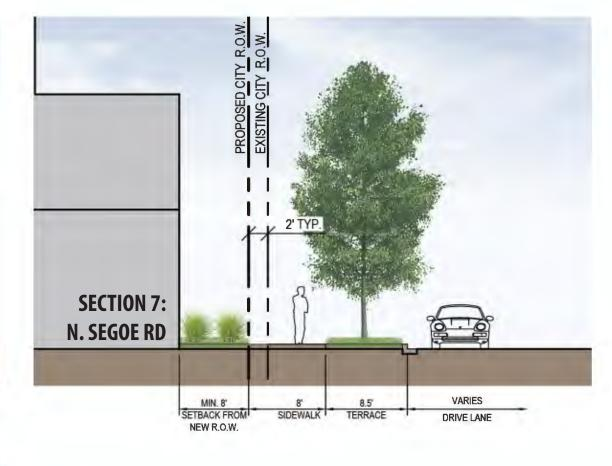






NOTE: ALL INTERIOR STREETS TO BE MARKED WITH SHARROWS IN BOTH DIRECTIONS.





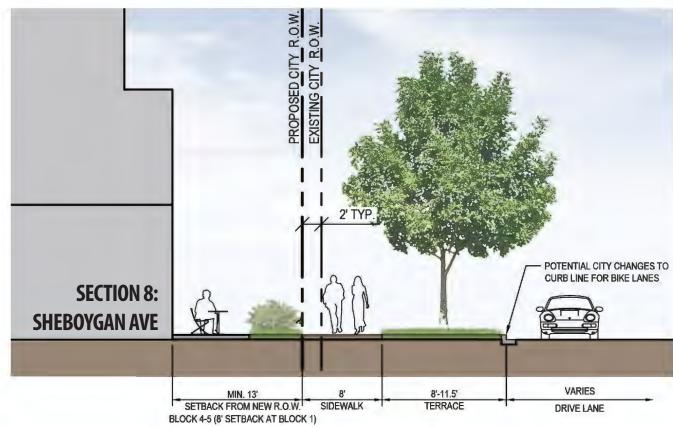


FIGURE 13F - PROPOSED STREET SECTIONS - EXTERIOR













VIEW FROM UNIVERSITY AVE AND N. SEGOE RD



VIEW FROM UNIVERSITY AVE AND GARDENER RD



VIEW FROM MADISON YARDS WAY AND N. SEGOE RD



VIEW FROM SHEBOYGAN AVE AND GARDENER RD

NOTE: POTENTIAL MASSING ONLY. DOES NOT REPRESENT FINAL ARCHITECTURE OR CONFIGURATION (WILL BE ADDRESSED IN FUTURE SIP SUBMITTALS).









VIEW OF MADISON YARDS WAY AND GARDENER RD, TOWARDS CENTRAL GREEN



VIEW OF CENTRAL GREEN FLEXIBLE STREET (STREET D), LOOKING EAST



VIEW OF CENTRAL GREEN, LOOKING SOUTHWEST

IOTE: POTENTIAL MASSING ONLY. DOES NOT REPRESENT FINAL ARCHITECTURE OR CONFIGURATION (WILL BE ADDRESSED IN FUTURE SIP SUBMITTALS).





