URBAN DESIGN COMMISSION APPLICATION



City of Madison **Planning Division** 126 S. Hamilton St. P.O. Box 2985 Madison, WI 53701-2985 (608) 266-4635



FOR OFFICE USE ONLY	/ :
Paid	Receipt #
Date received	
Received by	
Aldermanic District	
Zoning District	
Urban Design District	
Submittal reviewed by	

	the If you form	desired m u need an i	neeting nterpre er accon	g date and ter, transla nmodations	d the tor, m s to ac	cation, including action requested. aterials in alternate access these forms, mediately.	Zoning Urban	nanic Dist District Design Di tal reviev	
1.	Proj	ect Infor	matio	n					
	Add Title	ress:	5501	Spring T	ide V	Vay			
2.		ication 1 meeting New dev Informat	date r elopm	equested		apply) and Requested D February 7, 2018 Alteration to an existing Initial approval		ously-app Final app	·
3.	Proj	ect Type							
		Project in Mixed-Us Project in Campus I District (I Planned I Gen Spec	the Doe District the Sulpstitute (SC) Develoeral Decific Imports (ST)	ct (UMX), c iburban Ei ional Disti pment (PI evelopmer plementa	Core In Mix mploy rict (Core) at Plation F	District (DC), Urban ed-Use Center District (MXC ment Center District (SEC) II), or Employment Campu n (GDP)	;)),	Signage area, ar	hensive Design Review (CDR) Variance (i.e. modification of signage height, and setback) pecify
4.	Арр	licant, A	gent, a	and Prop	erty	Owner Information			
	Stre Tele	licant nar et addres phone ect conta	S	608-83	Inive 36-36	90	Email	tate/Zip gheld@	Middleton, WI 53562 Oknothebruce.com
		ect conta et addres							
	Tele	phone					Email		
						Grosse, Hanzel & Sim			NACE III AND EDECO
		et addres phone	S	608-57				tate/Zip <u>dickh</u>	anzel@yahoo.com

submittal

11" x 17" collated paper copies. Landscape and

Lighting plans (if required)

must be full-sized. Please

refrain from using plastic

covers or spiral binding.

fourteen (14)

Each include

5. Required Submittal Materials

- **Application Form**
- X Letter of Intent
 - If the project is within an Urban Design District, a summary of how the development proposal addresses the district criteria is required
 - For signage applications, a summary of how the proposed signage is consistent with the applicable CDR or Signage Variance review criteria is required.
- Development plans (Refer to checklist provided below for plan details) X
- Filing fee
- Electronic Submittal* X

Both the paper copies and electronic copies must be submitted prior to the application deadline before an application will be scheduled for a UDC meeting. Late materials will not be accepted. A completed application form is required for each UDC appearance.

For projects also requiring Plan Commission approval, applicants must also have submitted an accepted application for Plan Commission consideration prior to obtaining any formal action (initial or final approval) from the UDC. All plans must be

*Electronic copies of all items submitted in hard copy are required. Individual PDF files of each item submitted should be compiled on a CD or flash drive, or submitted via email to udcapplications@cityofmadison.com. The email must include the project address, project name, and applicant name. Electronic submittals via file hosting services (such as Dropbox.com) are not allowed. Applicants who are unable to provide the materials electronically should contact the Planning Division at (608) 266-4635 for assistance.

6. Applicant Declarations

with Urban Design
that if any required Design Commission
anuary 24, 2018

7.1

Fees are required to be paid with the first application for either initial or final approval of a project, unless the project is part of the combined application process involving the Urban Design Commission in conjunction with Plan Commission and/or Common Council consideration. Make checks payable to City Treasurer. Credit cards may be used for application fees of less

Please consult the schedule below for the appropriate fee for your request:

- Urban Design Districts: \$350 (per §35.24(6) MGO). Minor Alteration in the Downtown Core District (DC) or Urban Mixed-Use District (UMX): \$150 (per §33.24(6)(b) MGO) Comprehensive Design Review: \$500 (per §31.041(3)(d)(1)(a) MGO) Minor Alteration to a Comprehensive Sign Plan: \$100 (per §31.041(3)(d)(1)(c) MGO)
- All other sign requests to the Urban Design Commission, including, but not limited to: appeals from the decisions of the Zoning Administrator, requests for signage variances (i.e. modifications of signage height, area, and setback), and additional sign code approvals: \$300 (per §31.041(3)(d)(2) MGO)

A filing fee is not required for the following project applications if part of the combined application process involving both Urban Design Commission and Plan Commission:

- Project in the Downtown Core District (DC), Urban Mixed-Use District (UMX), or Mixed-Use Center District (MXC)
- Project in the Suburban Employment Center District (SEC), Campus Institutional District (CI), or Employment Campus District (EC)
- Planned Development (PD): General Development Plan (GDP) and/or Specific Implementation Plan (SIP)
- Planned Multi-Use Site or Residential Building Complex

URBAN DESIGN COMMISSION APPROVAL PROCESS



Introduction

The City of Madison's Urban Design Commission (UDC) has been created to:

- Encourage and promote high quality in the design of new buildings, developments, remodeling, and additions so as to maintain and improve the established standards of property values within the City.
- Foster civic pride in the beauty and nobler assets of the City, and in all other ways possible assure a functionally efficient and visually attractive City in the future.

Types of Approvals

There are three types of requests considered by the UDC:

- <u>Informational Presentation</u>. Applicants may, at their discretion, request to make an Informational Presentation to the UDC prior to seeking any approvals to obtain early feedback and direction before undertaking detailed design. Applicants should provide details on the context of the site, design concept, site and building plans, and other relevant information to help the UDC understand the proposal and provide feedback. (Does not apply to CDR's or Signage Variance requests)
- <u>Initial Approval</u>. Applicants may, at their discretion, request initial approval of a proposal by presenting preliminary design information. As part of their review, the Commission will provide feedback on the design information what should be addressed at Final Approval stage.
- <u>Final Approval</u>. Applicants may request Final Approval of a proposal by presenting all final project details. Recommendations or concerns expressed by the UDC in the initial approval must be addressed at this time.

Presentations to the Commission

Primarily, the UDC is interested in the appearance and design quality of projects. Emphasis should be given to the site plan, landscape plan, lighting plan, building elevations, exterior building materials, color scheme, and graphics.

When presenting projects to the UDC, applicants must fill out a registration slip provided in the meeting room and present it to the Secretary. Presentations should generally be limited to 5 minutes or as extended by motion by consent of the Commission. The Commission will withhold questions until the end of the presentation.

Applicants are encouraged to consider the use of various graphic presentation material including a locator map, photographs, renderings/model, scale drawings of the proposal in context with adjacent buildings/uses/signs, etc., as may be deemed appropriate to describe the project and its surroundings. Graphics should be mounted on rigid boards so that they may be easily displayed. Applicants/presenters are responsible for all presentation materials, AV equipment and easels.

URBAN DESIGN DEVELOPMENT PLANS CHECKLIST



The items listed below are minimal application requirements for the type of approval indicated. Please note that the UDC and/or staff may require additional information in order to have a complete understanding of the project.

1. Informational Presentation

- ☑ Locator Map
- Contextual site information, including photographs and layout of adjacent buildings/structures
- ▼ Two-dimensional (2D) images of proposed buildings or structures.

Providing additional information beyond these minimums may generate a greater level of feedback from the Commission.

Requirements for All Plan Sheets

- 1. Title block
- 2. Sheet number
- 3. North arrow
- 4. Scale, both written and graphic
- 5. Date
- 6. Fully dimensioned plans, scaled at 1"= 40' or larger

** All plans must be legible, including the full-sized landscape and lighting plans (if required)

2. Initial Approval

Locator Map
Letter of Intent (If the project is within a Urban Design District, a summary of how the development proposal addresses the district criteria is required)
Contextual site information, including photographs and layout of adjacent buildings/structures
Site Plan showing location of existing and proposed buildings, walks, drives, bike lanes, bike parking, and existing trees over 18" diameter
Landscape Plan and Plant List (must be legible)
Building Elevations in both black $\&$ white and color for all building sides (include material callouts)
PD text and Letter of Intent (if applicable)

Providing additional information beyond these minimums may generate a greater level of feedback from the Commission.

3. Final Approval

Αl	l	the re	quireme	ents of	the	Initial	App	proval	(see a	bove), p	lus:
----	---	--------	---------	---------	-----	---------	-----	--------	--------	------	------	------

- ☐ Grading Plan
- ☐ Proposed Signage (if applicable)
- ☐ Lighting Plan, including fixture cut sheets and photometrics plan (*must be legible*)
- ☐ Utility/HVAC equipment location and screening details (with a rooftop plan if roof-mounted)
- ☐ PD text and Letter of Intent (if applicable)
- ☐ Samples of the exterior building materials (presented at the UDC meeting)

4. Comprehensive Design Review (CDR) and Variance Requests (Signage applications only)

- □ Locator Map
 □ Letter of Intent (a summary of <u>how</u> the proposed signage is consistent with the CDR or Signage Variance criteria is required)
- ☐ Contextual site information, including photographs of existing signage both on site and within proximity to the project site
- ☐ Site Plan showing the location of existing signage and proposed signage, dimensioned signage setbacks, sidewalks, driveways, and right-of-ways
- ☐ Proposed signage graphics (fully dimensioned, scaled drawings, including materials and colors, and night view)
- ☐ Perspective renderings (emphasis on pedestrian/automobile scale viewsheds)
- ☐ Graphic of the proposed signage as it relates to what the Ch. 31, MGO would permit



January 24, 2018

Tim Parks
Department of Planning & Development
City of Madison
126 S. Hamilton Street
PO Box 2985
Madison, Wisconsin 53701

Re: Design Progression Letter Lot 520 Autumn Lake 5501 Spring Tide Way Madison, WI KBA Project #1644

Mr. Parks:

The following design progressions have been made to the plans at 5501 Spring Tide Way since the Plan Commission and UDC received the Land Use & UDC Submittal in January 2017.

Site

• The dense vegetation along City View Drive that had screened the auto salvage yard to the west has been removed as part of the improvement of City View Drive. This has significantly impacted the viability of the approved site plan. We have redesigned the site to reduce the number of units with views to the west. A private street running east-west through the lot was added to comply with zoning requirements that the buildings "front" on a street.

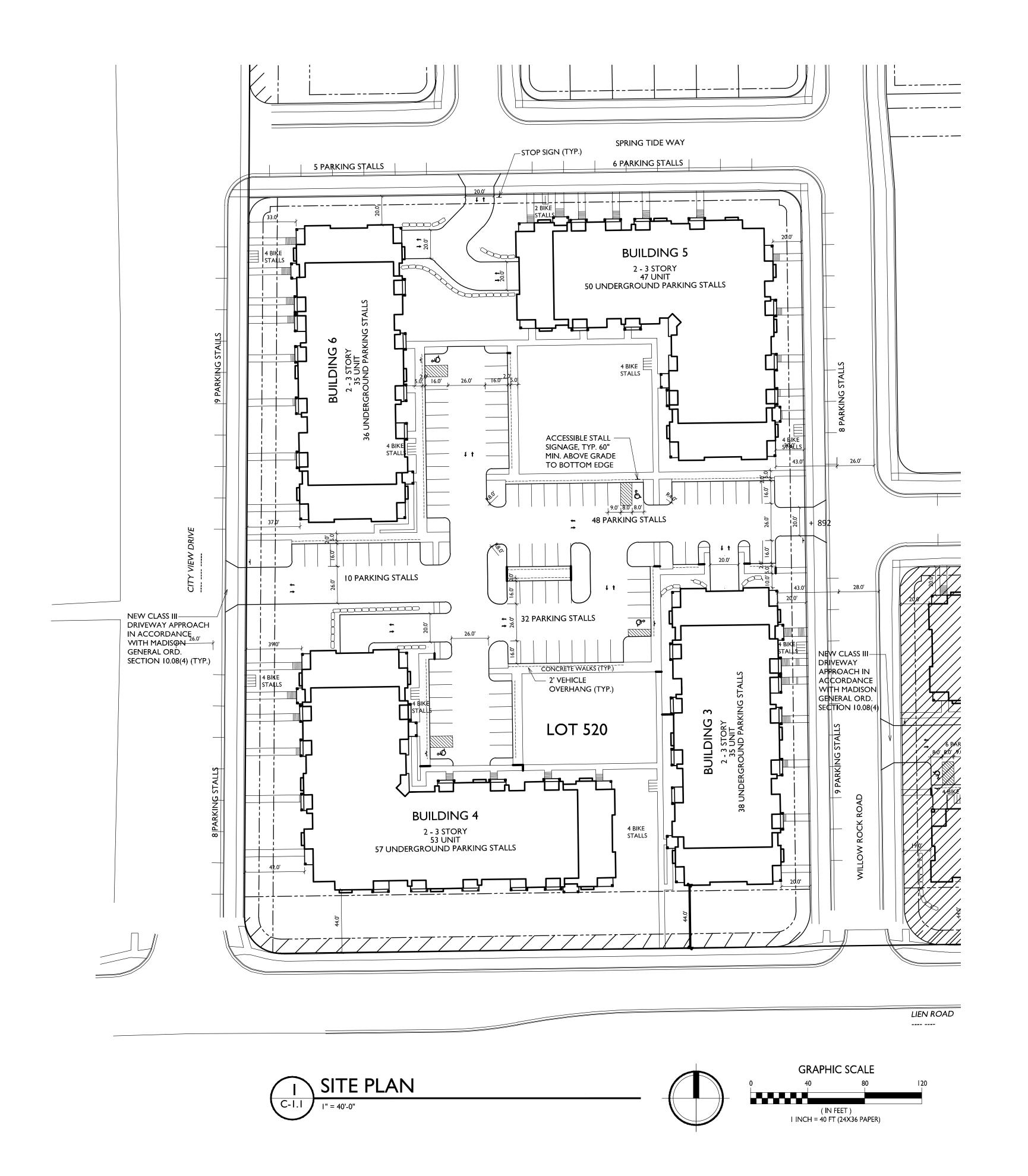
Architecture

• The number of buildings and their configuration has changed, but the massing and architecture of the buildings will remain substantially the same as the approved plan.

Thank you for your time reviewing our proposal.

Sincerely,

My Herl Greg Held



LOT 520 SITE DEVELOPMENT DATA

DENSITIES LOT AREA

DWELLING UNITS LOT AREA/ D.U. DENSITY

35 UNITS/ACRE 2-3 STORIES

207,365 S.F./4.9 ACRES

170 DU 1,220 S.F. /D.U.

170 UNITS

LOT COVERAGE 120,808 S.F. = 58% (75% MAX **USABLE OPEN SPACE** 86,557 S.F. 509 S.F./ D.U.

USABLE OPEN SPACE / D.U.

BUILDING HEIGHT

DWELLING UNIT MIX: EFFICIENCY ONE BEDROOM TWO BEDROOM TOTAL UNITS

VEHICLE PARKING STALLS: SURFACE

UNDERGROUND 261 VEHICLE STALLS RATIO 1.5 STALLS/UNIT

BICYCLE PARKING STALLS SURFACE

SURFACE GUEST UNDERGROUND GARAGE-WALL HUNG 38 UNDERGROUND GARAGE STD. 2'X6' 116 188 BICYCLE STALLS

Phone: 7601 University Ave, Ste 201 608.836.3690 Middleton, WI 53562

GENERAL NOTES:

THE APPLICANT SHALL REPLACE ALL SIDEWALK AND CURB AND GUTTER WHICH ABUTS THE PROPERTY WHICH IS DAMAGED BY THE CONSTRUCTION OR ANY SIDEWALK AND CURB AND GUTTER WHICH THE CITY ENGINEER DETERMINES NEEDS TO BE REPLACED BECAUSE IT IS NOT AT A DESIRABLE GRADE REGARDLESS OF WHETHER THE CONDITION EXISTED PRIOR TO BEGINNING CONSTRUCTION.

- ALL WORK IN THE PUBLIC RIGHT-OF-WAY SHALL BE PERFORMED BY A CITY LICENSED CONTRACTOR. ALL DAMAGE TO THE PAVEMENT, ADJACENT TO THIS
- DEVELOPMENT SHALL BE RESTORED IN ACCORDANCE WITH THE CITY OF MADISON'S PAVEMENT PATCHING CRITERIA. APPROVAL OF PLANS FOR THIS PROJECT DOES NOT INCLUDE ANY APPROVAL TO PRUNE, REMOVE, OR PLANT TREES IN THE PUBLIC RIGHT-OF-WAY. PERMISSION FOR SUCH ACTIVITIES
- MUST BE OBTAINED FROM THE CITY FORESTER, 266-4816. EASEMENT LINES SHOWN ON THIS SHEET ARE FOR GENERAL REFERENCE ONLY - SEE CSM AND CIVIL SHEETS FOR ADDITIONAL AND MORE COMPLETE EASEMENT INFORMATION

Issued for Land Use & UDC -Jan. 18, 2017

ARCHITECTS

PROJECT TITLE Village at Autumn Lake

Lot 520 5501 Spring Tide Way SHEET TITLE Site Plan

SHEET NUMBER

APPROVED SITE PLAN C-1.



PROJECT NO. © Knothe & Bruce Architects, LLC







DWELLING UNIT MIX: EFFICIENCY ONE BEDROOM

TWO BEDROOM TOTAL UNITS

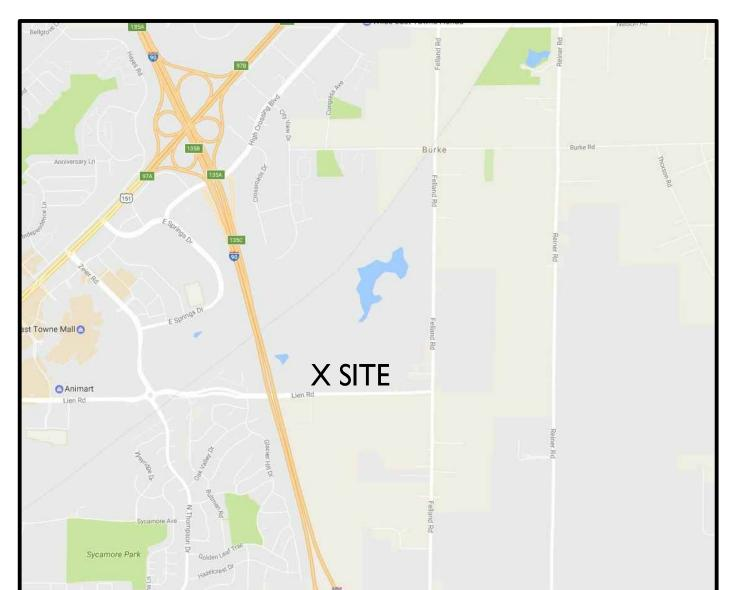
PARKING STALLS: SURFACE

UNDERGROUND 169 256 TOTAL

RATIO

PROJECT TITLE Village at Autumn Lake

1.51



SITE LOCATION MAP

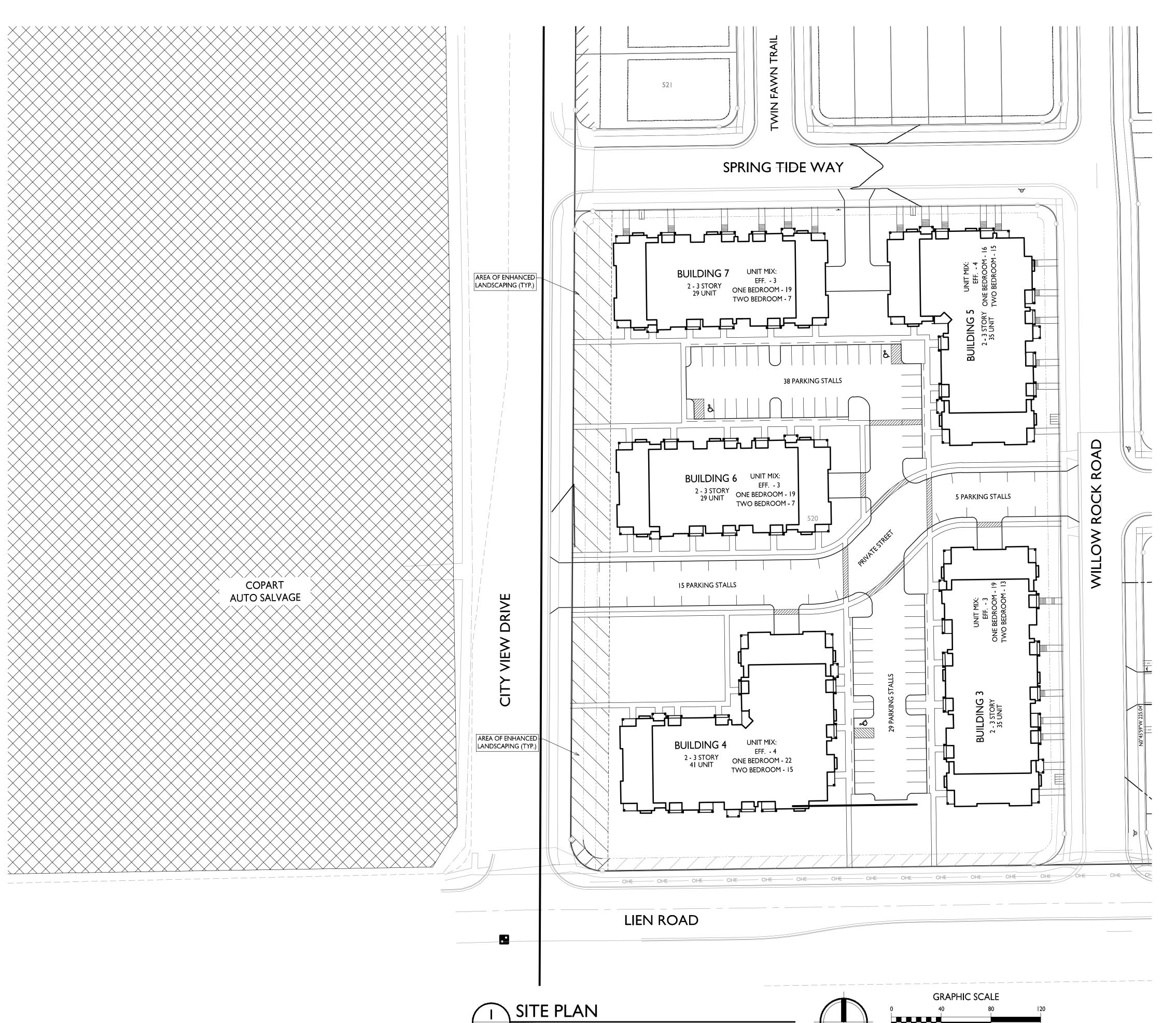
Lot 520 5501 Spring Tide Way SHEET TITLE

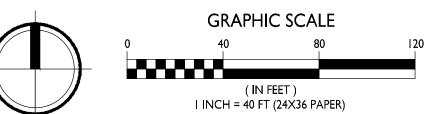
Site Plan

SHEET NUMBER

C-1.1

PROJECT NO. © Knothe & Bruce Architects, LLC







Building #3

East Elevation along Willow Rock Road

Building #5



Building #5

North Elevation along Spring Tide Way

Building #6

ROOF	GAF WEATHERED WOOD
STONE MASONRY	MILL CREEK CASTLE ROCK
STONE SILLS AND BANDS	BUPF
HORIZONTAL SIDING	
BUILDING 3	COMPOSITE - IRON GRAY
BUILDING 4	COMPOSITE - RICH ESPRESSO
BUILDING 5	COMPOSITE - COUNTRYLÂNE RED
BUILDING 6	COMPOSITE - CHESTINUT BROWN
SHAKE SIDING	COMPOSITE - CORBLESTONE
FASCIA / SOFFIT / TRIM	COMPOSITE - COBBLESTONE
WINDOWS	WEATHER-SHIELD TAN
RAILING	ALUMINUM - BLACK
UNIT ENTRANCES	METAL - WOOD FINISH
BUILDING ENTRANCES	ALUMINUM STOREFRONT - TAN

Elevations Lot 520 Autumn Lake 5501 Spring Tide Way, Madison, WI March 8, 2017





