

**Boards of Park Commissioners** May 10, 2017 #imaginemadison



# MEETING OUTLINE

Project Background

Phase 2: Strategies

Phase 2: Future Land Use Map

Looking Forward: Phase 3



# PROJECT BACKGROUND

## What is the Comprehensive Plan?

- Central organizing plan for other City plans
- Guides decision-making & investment
- 20-year vision, 10-year focus

# Topics Organized into 6 Buckets








NEIGHBORHOODS & HOUSING
Complete Neighborhoods | Housing Access



Growing Economy | Equitable Education & Advancement







# Guiding Lenses











# Guiding Lenses











# Project Timeline

Phase 1

Where are we headed?

**FALL 2016** 

Phase 2
How will we get there?

**SPRING 2017** 

Phase 3
What first?

FALL 2017

Phase 4
Plan review and approval


**SPRING 2018** 



#### **Your Voice**

- Have we identified the issues in Madison that are relevant to you?
- What goals should we set to address these issues?


**GOALS** 



#### **Your Voice**

- What strategies should we use to achieve the goals?
- What changes would you suggest to the Future Land Use map?

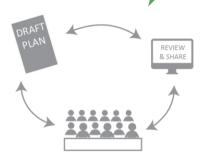
**STRATEGIES** 



#### **Your Voice**

- How should we prioritize these actions?
- Where should we prioritize growth?





#### **Your Voice**

• Are there any changes to the draft plan that you would suggest?

**ADOPTION** 



# Public Engagement

### imaginemadisonwi.com



Resident Panels



Social Media





#### Promotional Video



Mini-Documentary



Youth Engagement



Community Meetings



Planning Pop-Ins





## 4,598+

## people engaged in Phase 1 of Imagine Madison



Open Houses 165 participants



Interview Videos 8 participants



Website Views 3,015 participants



Planning Pop-ins 409 participants



Surveys Taken 356 participants



Resident Panels 228 participants



Hip Hop Planning Camp
60 participants



Social Media 357 followers 25,000 Residents

ENGAGEMENT GOAL



# Phase 2: STRATEGIES

## **Timeline**

Phase 1

Where are we headed?

**FALL 2016** 



#### **Your Voice**


- Have we identified the issues in Madison that are relevant to you?
- What goals should we set to address these issues?

**GOALS** 

Phase 2

How will we get there?

**SPRING 2017** 




#### **Your Voice**

- What strategies should we use to achieve the goals?
- What changes would you suggest to the Future Land Use map?

**STRATEGIES** 

Phase 3 What first?

**FALL 2017** 



#### **Your Voice**

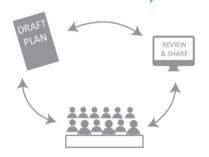
- How should we prioritize these actions?
- Where should we prioritize growth?

**PRIORITIES** 

Phase 4

Plan review and approval

**SPRING 2018** 



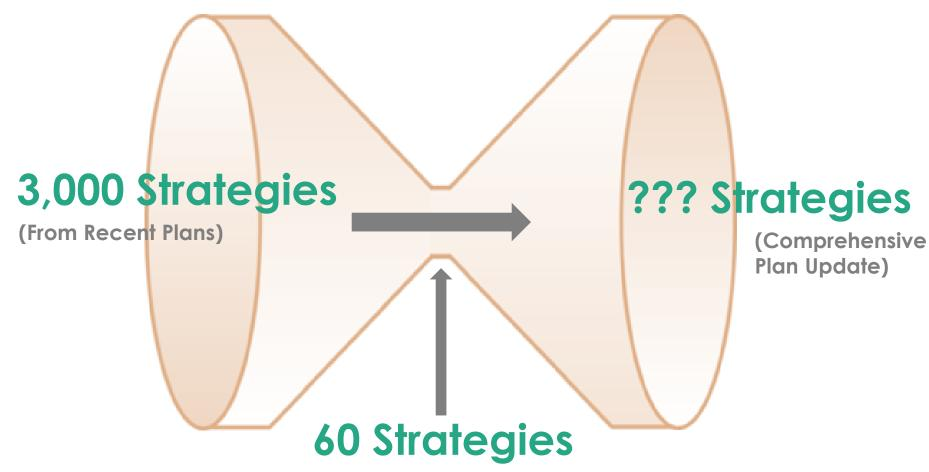
#### **Your Voice**

• Are there any changes to the draft plan that you would suggest?

**ADOPTION** 



# Strategies Process



(To Initiate Community Discussion)



# Strategies Example

## **Bucket:**

Green & Resilient



## Goal:

Madison will have a model park and open space system that preserves our significant natural features and offers spaces for recreation and bringing residents together.

## **Strategies:**

- Use parks and open spaces as a framework for development of an interconnected greenway, habitat, nature access, and path system.
- Improve public access to the lakes and seek opportunities to further protect shoreline areas.







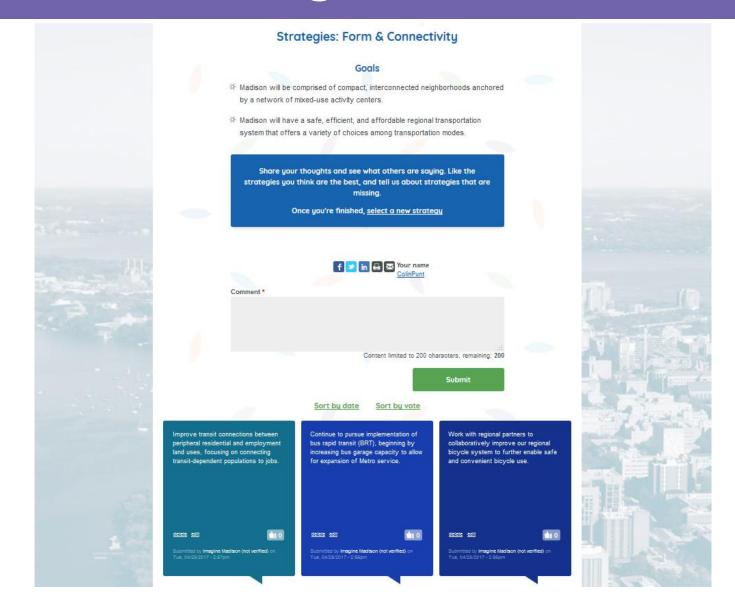








# Online Strategies Feedback

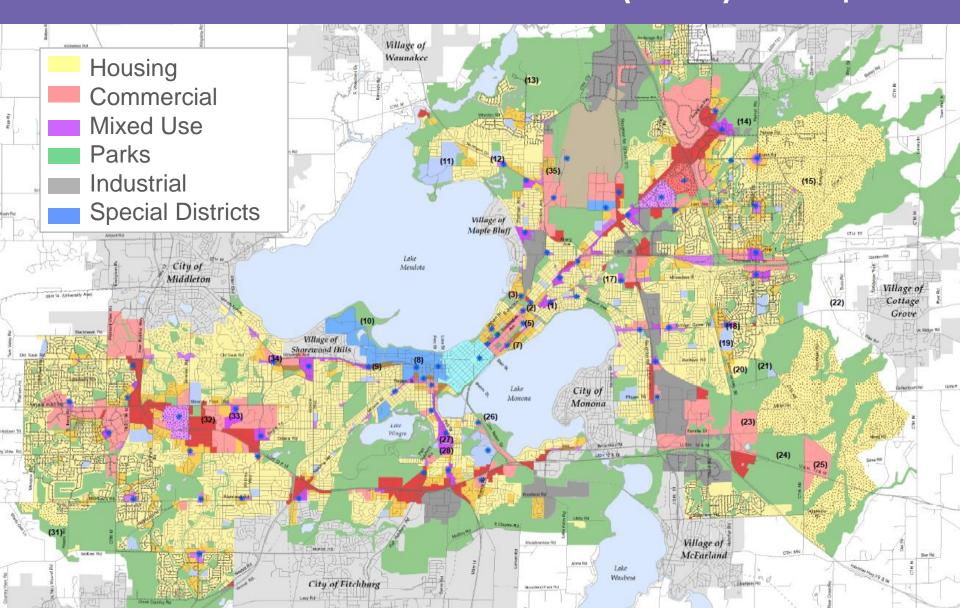






# Phase 2: FUTURE LAND USE MAP

## 2006 Future Land Use (FLU) Map



## FLU Map Amendment Process



February-March: Early comment period

March-April: Staff reviews FLU Map and early change requests

April 25: Draft FLU Map published

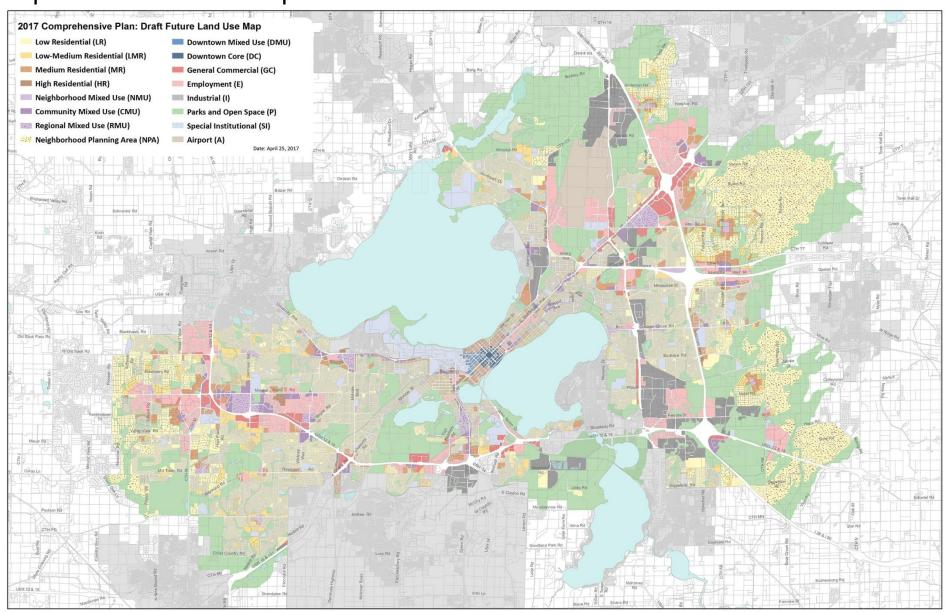
April 25-June 21: Comment period

June-July: Staff updates FLU Map

July-August: Plan Commission reviews updated FLU Map



## **Updated Draft FLU Map**



Web map viewer:

http://cityofmadison.maps.arcgis.com/home/webmap/viewer.html?webmap=905d24f65e7b400c8ccc9800bbfe7055

# Land Use Map Changes

## **Identified Needs**

- More differentiation between less dense residential uses
- Higher ceiling for more dense residential uses
- Clarification of mixed-use districts
- Simplification and Clarification of some other designations

## Research & Reasoning

- On-the-ground conditions
- Existing Height, Density, and Zoning
- Recent Development Approvals (past 10 years) Height & Density
- Expected future growth



# Land Use Map Changes

## 1. Land Use Designations

- Added a fourth residential designation (Low-Medium Residential)
- Added building height and form
- Adjustments to the residential and mixed-use districts

## 2. Recently Adopted Plans and Recent Development

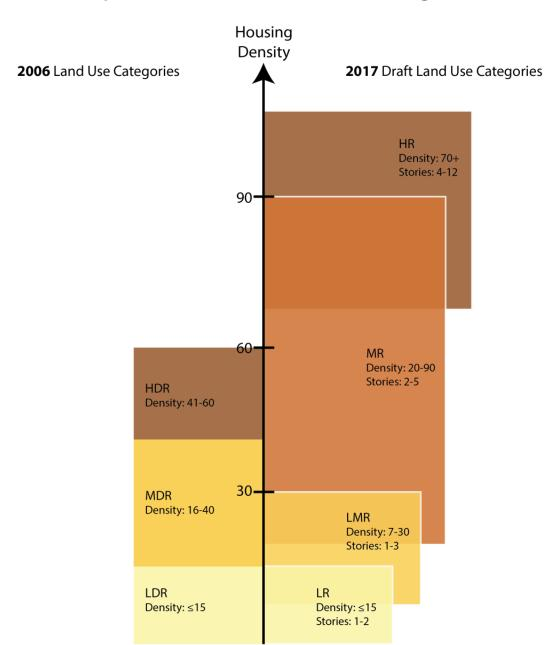
- Neighborhood Plans (existing neighborhoods)
- Neighborhood Development Plans (planned growth areas)
- Recent Development

## 3. Administrative Updates

- Standardizing schools as Special Institutional
- Standardizing larger parks as Parks & Open Space

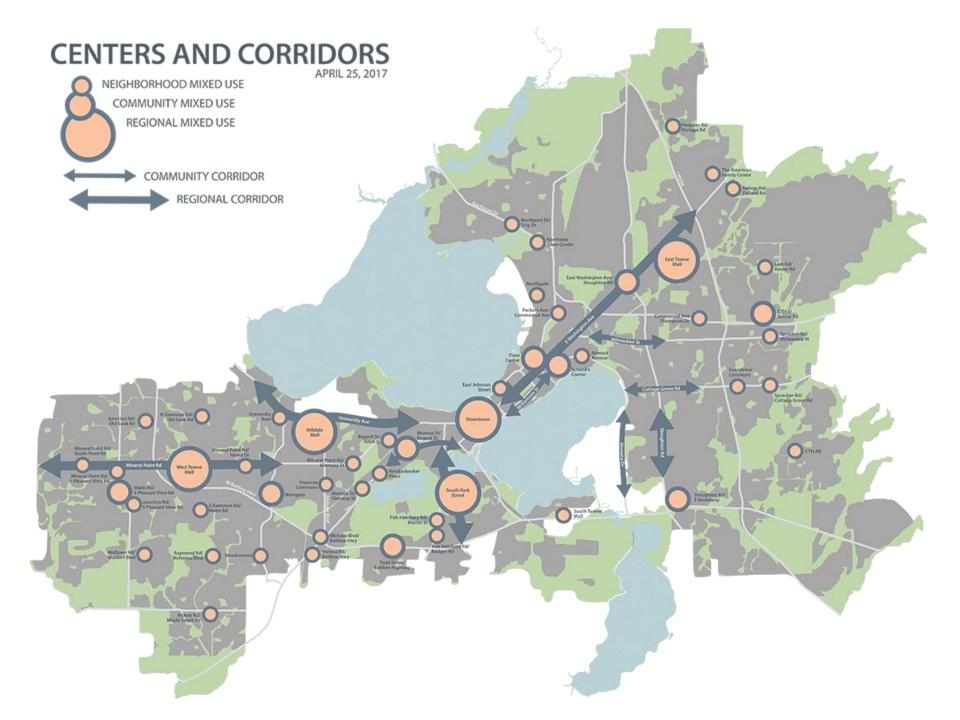


### **Comprehensive Plan Residential Categories**

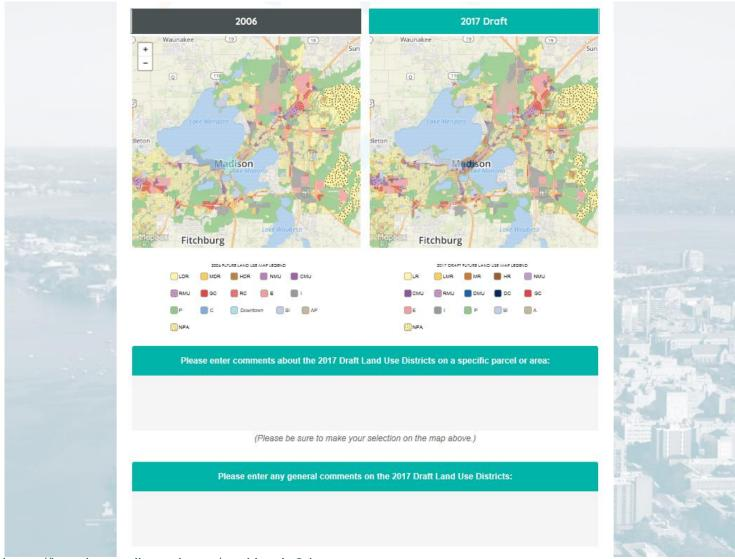


### **Updated Residential Categories:**

- Added a fourth residential category (Low-Medium Residential)
- Added building height and form



# Online Map Feedback







# PHASE 3

## **Timeline**

Phase 1

Where are we headed?

**FALL 2016** 



#### **Your Voice**


- Have we identified the issues in Madison that are relevant to you?
- What goals should we set to address these issues?

**GOALS** 

Phase 2

How will we get there?

**SPRING 2017** 




#### **Your Voice**

- What strategies should we use to achieve the goals?
- What changes would you suggest to the <u>Future Land Use map</u>?

**STRATEGIES** 

Phase 3 What first?

**FALL 2017** 



#### **Your Voice**

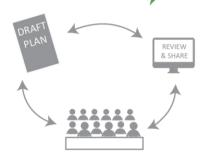
- How should we prioritize these actions?
- Where should we prioritize growth?

**PRIORITIES** 

Phase 4

Plan review and approval

**SPRING 2018** 



#### **Your Voice**

• Are there any changes to the draft plan that you would suggest?

**ADOPTION** 





## Contact Us



www.lmagineMadisonWl.com



@ImagineMadison



@ImagineMsnWl



imaginemadison@cityofmadison.com

**Brian Grady** 

(608) 261-9980

**Colin Punt** 

(608) 243-0455

**Kirstie Laatsch** 

(608) 243-0470