

A401 SCALE: 3/32" = 1'-0"

- 2 APPROXIMATE LOCATIONS OF SIGNAGE AND CUSTOM PERFORATED
- APPROXIMATE LOCATIONS SHOWN FOR GENERAL COORDINATION OF


SHEET NO.

SHEET NAME EXTERIOR ELEVATIONS

A401

811 E. WASHINGTON AVENUE - 3 132' - 0" MADISON, WISCONSIN 53703

COPYRIGHT STRA	NG, INC. 2017	
DRAWING SET	SITE PLAN REVIEW	
DRAWN	JZ	
CHECKED	JC	
DATE	07-07-2017	
PROJECT NO.	2016090	
PROJECT TITLE		
GEBHARDT DEVELOPMENT - THE COSMOS PROJECT		



INTERIOR DESIGN STRANG, INC. 6411 MINERAL POINT ROAD MADISON, WI 53705-4395

ARCHITECTURE

ENGINEERING

REVISIONS





EXTERIOR RENDERING (VIEW LOOKING EAST)



SHEET NAME EXTERIOR RENDERING

A901

811 E. WASHINGTON AVENUE MADISON, WISCONSIN 53703

	FOR RUCTION	
COPYRIGHT STRA	NG, INC. 2017	
DRAWING SET	SITE PLAN REVIEW	
DRAWN	JZ	
CHECKED	JC	
DATE	07-07-2017	
PROJECT NO.	2016090	
PROJECT TITLE GEBHARDT DEVELOPMENT - THE COSMOS		
PROJECT		

UDC APPROVED 3/8/17: DETAIL OF ARCHITECTURAL FEATURE

OWNER REVIEW

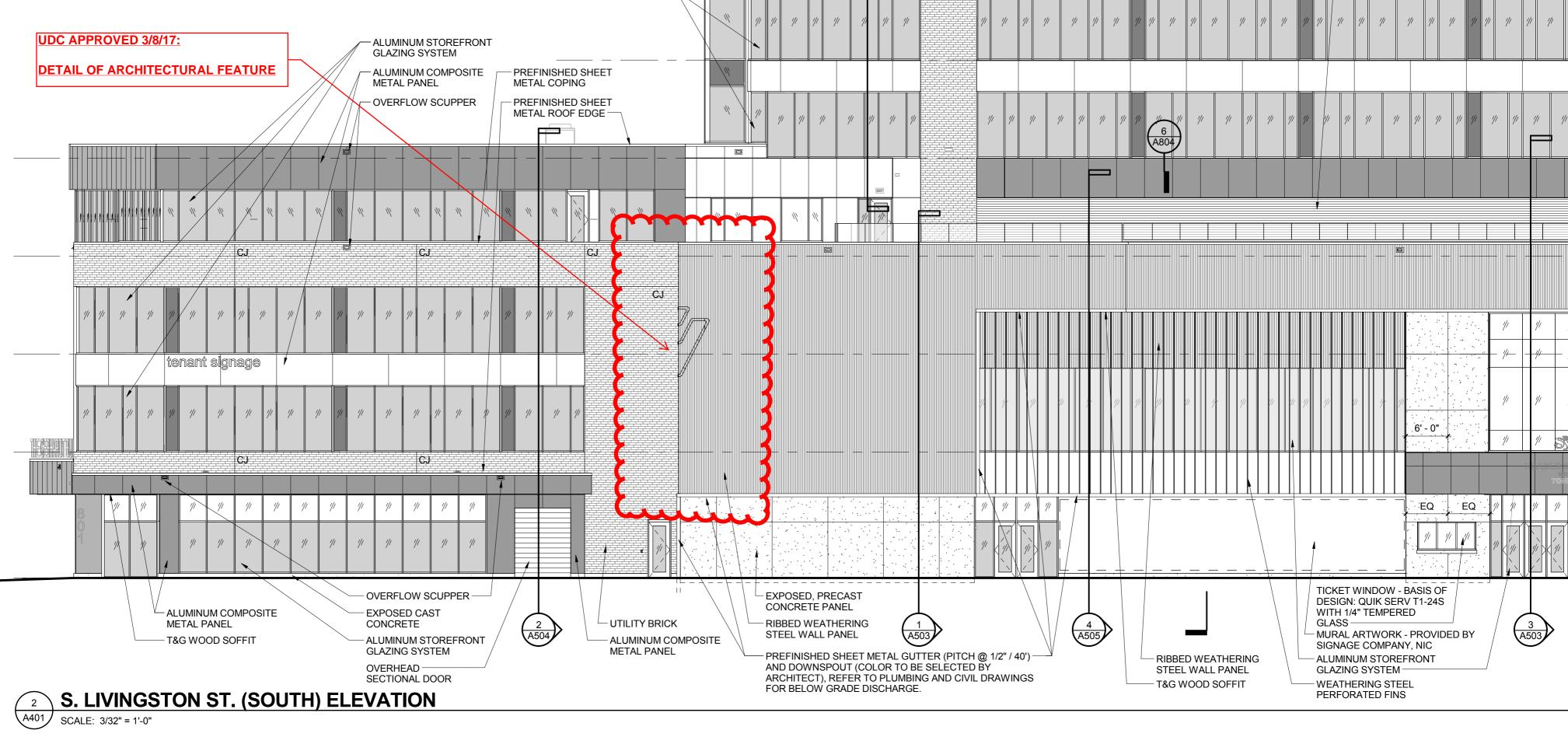
SET

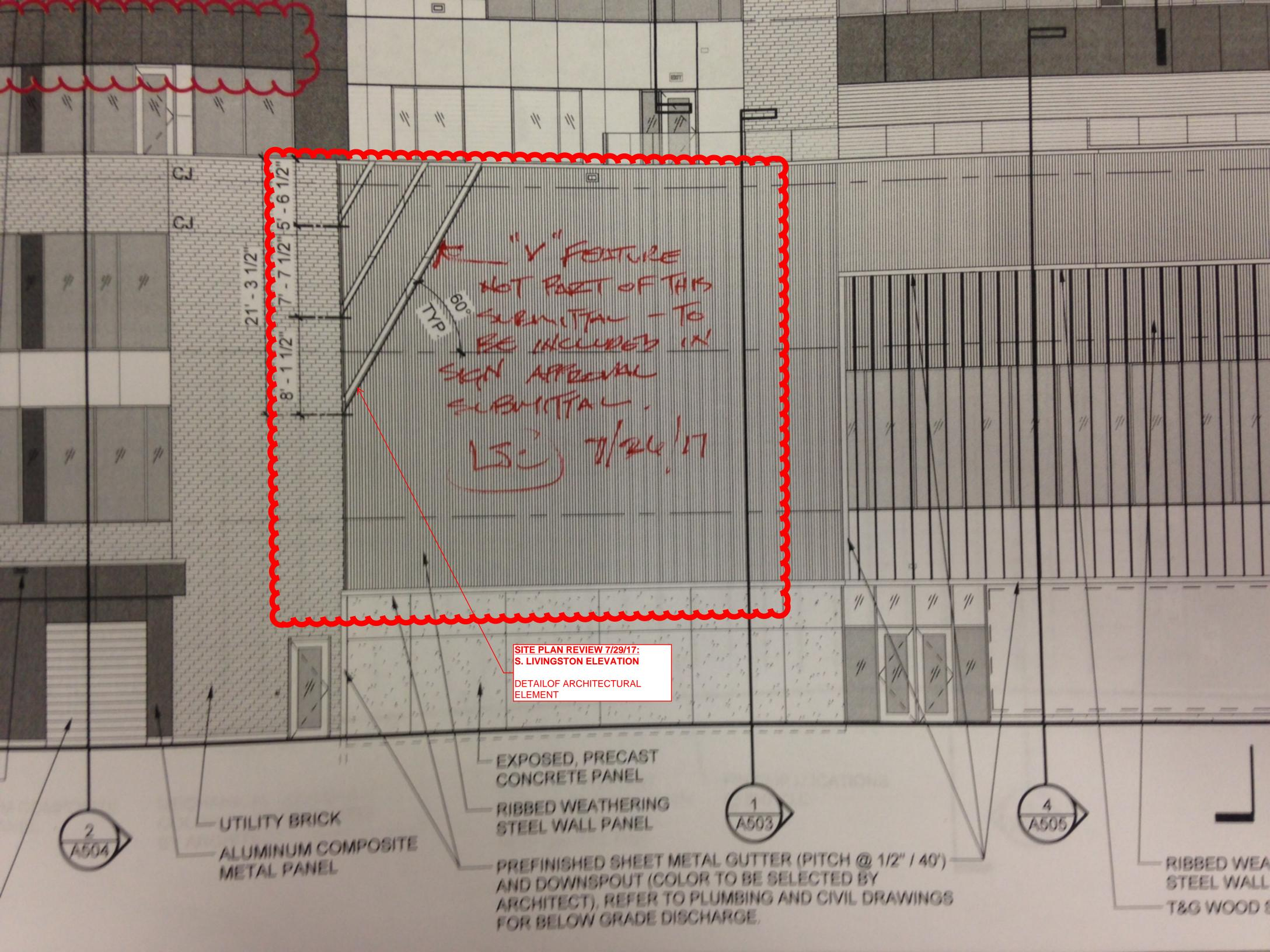
STRANG, INC. 6411 MINERAL POINT ROAD MADISON, WI 53705-4395

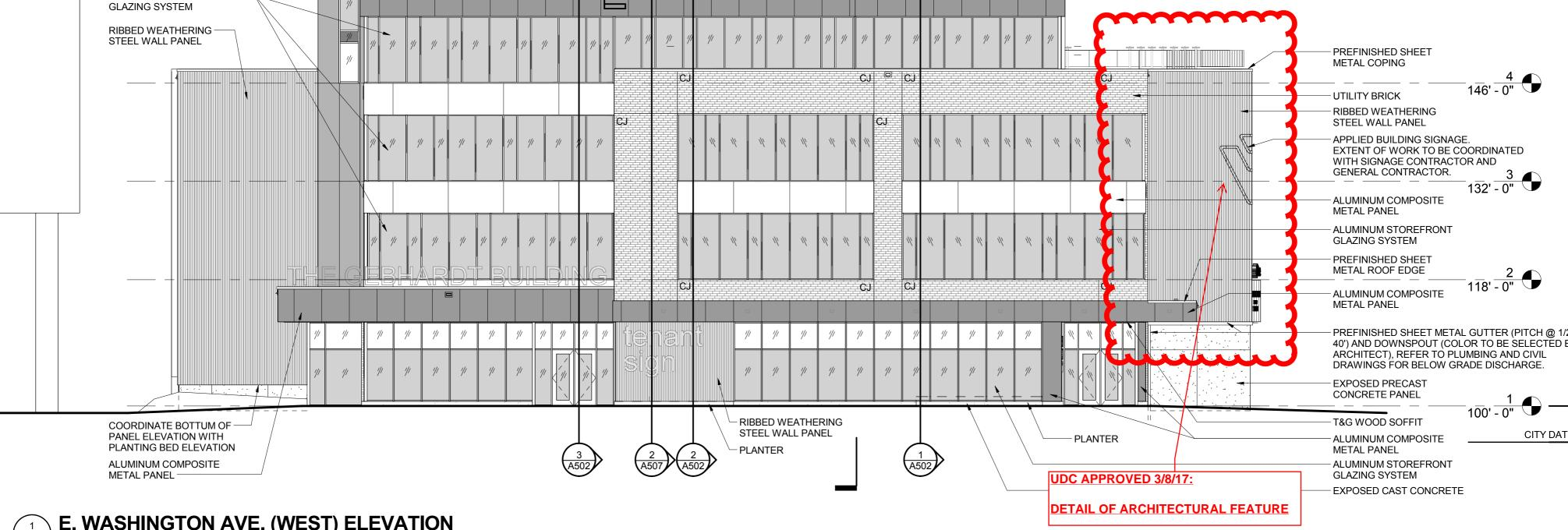
ARCHITECTURE ENGINEERING

INTERIOR DESIGN

STRANG







E. WASHINGTON AVE. (WEST) ELEVATION

A401 SCALE: 3/32" = 1'-0"

