550 Junction Road

**Applicant** 

Lokre Companies/Ross Treichel

From: PD

To: Amended PD(GDP-SIP)

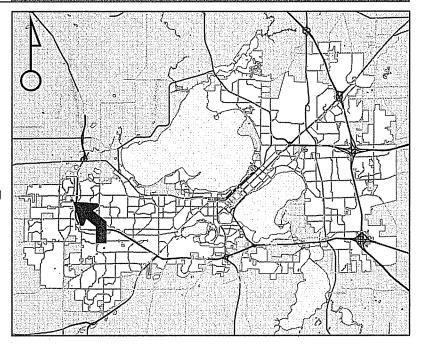
Existing Use Vacant

Proposed Use

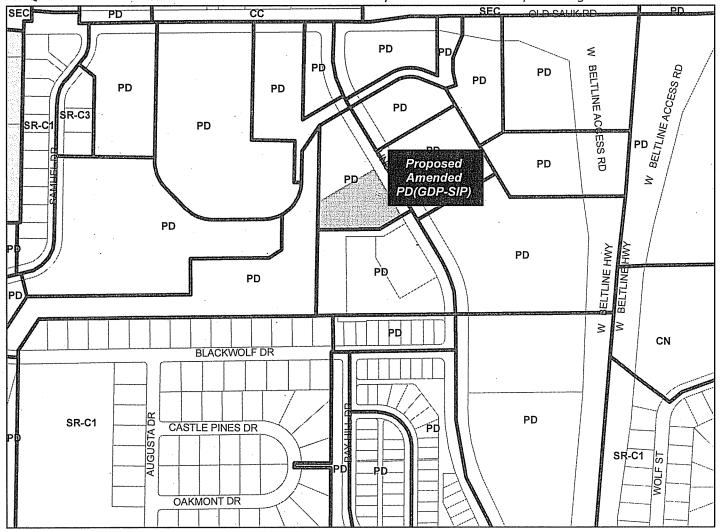
Construct five-story mixed-use containing 12,000 square feet of commercial space and 32 apartments

Public Hearing Date Plan Commission 28 August 2017

Common Council 05 September 2017



For Questions Contact: Chris Wells at: 261-9135 or cwells@cityofmadison.com or City Planning at 266-4635




Scale: 1" = 400'

City of Madison, Planning Division: PPE: Date: 23 August 2017







Date of Aerial Photography : Spring 2016

City of Madison Planning Division 126 S. Hamilton St. P.O. Box 2985 Madison, WI 53701-2985 (608) 266-4635

1. Project Information

Address:

Title:

X

X



All Land	Use Ap	plications	must be	filed	with	the
Zoning C	Office at	the above	e addres:	s.		

This completed form is required for all applications for Plan Commission review except subdivisions or land divisions, which should be filed using the Subdivision Application found on the City's web site.

2. This is an application for (check all that apply)

Paid #1700 Receipt # 0 3/885-000 2  So. Hamilton St. 1. Box 2985  dison, WI 53701-2985	y of Madison	OF MAR	FOR OFFICE USE ONLY:				
Date received by Parcel # 0.708 - 221 - 0.530 - 4  Aldermanic district PD Aldermanic district PD Special requirements Parcel # 0.708 - 221 - 0.530 - 4  Aldermanic district PD Special requirements Parcel # 0.708 - 221 - 0.530 - 4  Aldermanic district PD Special requirements Parcel # 0.708 - 221 - 0.530 - 4  Aldermanic district PD Special requirements Parcel # 0.708 - 221 - 0.530 - 4  Aldermanic district PD Special requirements Parcel # 0.708 - 221 - 0.530 - 4  Aldermanic district PD Special requirements Parcel # 0.708 - 221 - 0.530 - 4  Aldermanic district PD Special requirements Parcel # 0.708 - 221 - 0.530 - 4  Aldermanic district PD Special requirements Parcel # 0.708 - 221 - 0.530 - 4  Aldermanic district PD Special requirements Parcel # 0.708 - 221 - 0.530 - 4  Aldermanic district PD Special requirements Parcel # 0.708 - 221 - 0.530 - 4  Aldermanic district PD Special requirements Parcel # 0.708 - 221 - 0.530 - 4  Aldermanic district PD Special requirements Parcel # 0.708 - 221 - 0.530 - 4  Aldermanic district PD Special requirements Parcel # 0.708 - 221 - 0.530 - 4  Aldermanic district PD Special requirements Parcel # 0.708 - 221 - 0.530 - 4  Aldermanic district PD Special requirements Parcel # 0.708 - 221 - 0.530 - 4  Aldermanic district PD Special requirements Parcel # 0.708 - 221 - 0.530 - 4  Aldermanic district PD Special requirements Parcel # 0.708 - 221 - 0.530 - 4  Aldermanic district PD Special requirements Parcel # 0.708 - 221 - 0.530 - 4  Aldermanic district PD Special requirements Parcel # 0.708 - 221 - 0.530 - 4  Aldermanic district PD Special requirements Parcel # 0.708 - 221 - 0.530 - 4  Aldermanic district PD Special requirements Parcel # 0.708 - 221 - 0.530 - 4  Aldermanic district PD Special requirements Parcel # 0.708 - 221 - 0.530 - 221 - 0.530 - 221 - 0.530 - 221 - 0.530 - 221 - 0.530 - 221 - 0.530 - 221 - 0.530 - 221 - 0.530 - 221 - 0.530 - 221 - 0.530 - 221 - 0.530 - 221 - 0.530 - 221 - 0.530 - 221 - 0.530 - 221 - 0.530 - 221 - 0.530 - 221 - 0.530 - 221 - 0.530 - 221 - 0.530 - 221 - 0	nning Division		Paid #1700	Receipt # 0 3/885-000 Z			
Received by   Parcel #   O 708 - 221 - O 530 - 4			Date received	6/28/17			
Parcel #   D 708 - 221 - 0530 - V	adison, WI 53701-2985		Received by				
Land Use Applications must be filed with the ing Office at the above address.  s completed form is required for all plications for Plan Commission review except didvisions or land divisions, which should be dusing the Subdivision Application found on City's web site.  Review required by   UDC	707 200 4033	S CONSTH	Parcel #	0708-221-0530-4			
sing Office at the above address.  special requirements  special speci			Aldermanic district	9 - Skidmare			
Second place of the company of the c	Land Use Applications must be filed with the		Zoning district	PD			
Dications for Plan Commission review except divisions or land divisions, which should be dusing the Subdivision Application found on Common Council Other Reviewed By  Diject Information (550 Junction Road e: City Center phase 2  S is an application for (check all that apply)  Zoning Map Amendment (rezoning) from expired PD to renewed PD w/ text amendment Major Amendment to an Approved Planned Development-General Development Plan (PD-GDP) Zoning Major Amendment to an Approved Planned Development-Specific Implementation Plan (PD-SIP)  Review of Alteration to Planned Development (PD) (by Plan Commission)  Conditional Use or Major Alteration to an Approved Conditional Use Demolition Permit  Other requests  Dicant name Steve Shulfer Company Shulfer Architects, LLC et address 7780 Elmwood Ave. #208 City/State/Zip Middleton, WI 53562 ephone 608-836-7570 Email sshulfer@shulfearchitects.com			Special requirements	Dead restriction, WP-28			
Indivisions or land divisions, which should be dusing the Subdivision Application found on City's web site.    Common Council			Review required by				
Reviewed By    Specific Information   Specifi		••	□ UDC	□ PC			
Reviewed By  Junction Road  City Center phase 2  Is is an application for (check all that apply)  Zoning Map Amendment (rezoning) fromexpired PD	_	• •	☐ Common Counci	Other			
dress: 530 Junction Road e: City Center phase 2  s is an application for (check all that apply)  Zoning Map Amendment (rezoning) fromexpired PD to _renewed PD w/ text amendment Major Amendment to an Approved Planned Development-General Development Plan (PD-GDP) Zoning Major Amendment to an Approved Planned Development-Specific Implementation Plan (PD-SIP)  Review of Alteration to Planned Development (PD) (by Plan Commission)  Conditional Use or Major Alteration to an Approved Conditional Use Demolition Permit  Other requests  Olicant, Agent and Property Owner Information  Olicant name Steve Shulfer	City's web site.		Reviewed By				
dress: 530 Junction Road e: City Center phase 2  s is an application for (check all that apply)  Zoning Map Amendment (rezoning) fromexpired PD to _renewed PD w/ text amendment Major Amendment to an Approved Planned Development-General Development Plan (PD-GDP) Zoning Major Amendment to an Approved Planned Development-Specific Implementation Plan (PD-SIP)  Review of Alteration to Planned Development (PD) (by Plan Commission)  Conditional Use or Major Alteration to an Approved Conditional Use Demolition Permit  Other requests  Olicant, Agent and Property Owner Information  Olicant name Steve Shulfer							
dress: 530 Junction Road e: City Center phase 2  s is an application for (check all that apply)  Zoning Map Amendment (rezoning) fromexpired PD to _renewed PD w/ text amendment Major Amendment to an Approved Planned Development-General Development Plan (PD-GDP) Zoning Major Amendment to an Approved Planned Development-Specific Implementation Plan (PD-SIP)  Review of Alteration to Planned Development (PD) (by Plan Commission)  Conditional Use or Major Alteration to an Approved Conditional Use Demolition Permit  Other requests  Olicant, Agent and Property Owner Information  Olicant name Steve Shulfer	ject Information	n 1550 Junction activ	e addresi)				
Zoning Map Amendment (rezoning) fromexpired PD	dress: 53						
Zoning Map Amendment (rezoning) fromexpired PD	e: Ci	ty Center phase 2					
Zoning Map Amendment (rezoning) fromexpired PD							
Major Amendment to an Approved Planned Development-General Development Plan (PD-GDP) Zoning Major Amendment to an Approved Planned Development-Specific Implementation Plan (PD-SIP) Review of Alteration to Planned Development (PD) (by Plan Commission) Conditional Use or Major Alteration to an Approved Conditional Use Demolition Permit Other requests    Dicant, Agent and Property Owner Information	, .		•				
Major Amendment to an Approved Planned Development-Specific Implementation Plan (PD-SIP)  Review of Alteration to Planned Development (PD) (by Plan Commission)  Conditional Use or Major Alteration to an Approved Conditional Use  Demolition Permit  Other requests  Dicant, Agent and Property Owner Information  Dicant name Steve Shulfer Company Shulfer Architects, LLC  Detect address 7780 Elmwood Ave. #208 City/State/Zip Middleton, WI 53562  Email sshulfer@shulfearchitects.com							
Review of Alteration to Planned Development (PD) (by Plan Commission)  Conditional Use or Major Alteration to an Approved Conditional Use  Demolition Permit  Other requests  Dicant, Agent and Property Owner Information  Dicant name Steve Shulfer Company Shulfer Architects, LLC  Detect address 7780 Elmwood Ave. #208 City/State/Zip Middleton, WI 53562  Email sshulfer@shulfearchitects.com							
Conditional Use or Major Alteration to an Approved Conditional Use  Demolition Permit  Other requests  Dilicant, Agent and Property Owner Information  Dilicant name Steve Shulfer Company Shulfer Architects, LLC  eet address 7780 Elmwood Ave. #208 City/State/Zip Middleton, WI 53562  Ephone 608-836-7570 Email sshulfer@shulfearchitects.com		,	, ,	mentation Plan (PD-SIP)			
Demolition Permit Other requests  Dicant, Agent and Property Owner Information Dicant name Steve Shulfer Company Shulfer Architects, LLC Detect address 7780 Elmwood Ave. #208 City/State/Zip Middleton, WI 53562 Dephone 608-836-7570 Email sshulfer@shulfearchitects.com							
Other requests    Dicant, Agent and Property Owner Information   Steve Shulfer   Company   Shulfer Architects, LLC			Conditional Use				
blicant, Agent and Property Owner Information  blicant name Steve Shulfer Company Shulfer Architects, LLC  eet address 7780 Elmwood Ave. #208 City/State/Zip Middleton, WI 53562  ephone 608-836-7570 Email sshulfer@shulfearchitects.com							
policant name Steve Shulfer Company Shulfer Architects, LLC eet address 7780 Elmwood Ave. #208 City/State/Zip Middleton, WI 53562 ephone 608-836-7570 Email sshulfer@shulfearchitects.com		•					
eet address 7780 Elmwood Ave. #208 City/State/Zip Middleton, WI 53562  ephone 608-836-7570 Email sshulfer@shulfearchitects.com	olicant, Agent a	nd Property Owner Information					
ephone 608-836-7570 Email sshulfer@shulfearchitects.com	olicant name	Steve Shulfer	_CompanyShul:	fer Architects, LLC			
	eet address	7780 Elmwood Ave. #208	_City/State/ZipMio	ddleton, WI 53562			
ject contact person Ross Treichel Company Shulfer Architects, LLC	ephone	608-836-7570	_Email_sshulfer	r@shulfearchitects.com			
	ject contact per	son Ross Treichel	_Company _ Shuli	Eer Architects, LLC			

## 3. Applicant, Agent and Property Owner Information

Applicant name	Steve Shulfer	_Company _ Shulfer Architects, LLC		
Street address	7780 Elmwood Ave. #208	_City/State/Zip _Middleton, WI 53562		
Telephone	· ·	Email_sshulfer@shulfearchitects.com		
Project contact person Ross Treichel Company Shulfer Architects, LLC				
Street address	7780 Elmwood Ave. #208	City/State/Zip Middleton, WI 53562		
Telephone	608-836-7570	Email rtreichel@shulferarchitects.com		
Property owner (if not applicant) Lokre Companies / 5256 Elmore Avenue LLC et al				
Street address	PO BOx 215	City/State/Zip Plover, WI 54467		
Telephone	715-342-9200	Email_rolly@lokre.com		

Tant	inusa Annontera	on				
4. Pı	roject Descriptio	on				
Pr	Provide a brief description of the project and all proposed uses of the site:					
_I ā	Development as phase 2	of a new	5-story mixe	ed-use (res Center PD.	idential/re	cail) building
Sc	heduled start da	ite Octobe:	r, 2017 Plan	nned completion	date January	7, 2019
5. Re	equired Submitt	al Materials				
Re	efer to the Land	Use Application	Checklist for detaile	d submittal requi	rements.	·
	Filing fee	□Р	re-application notificat	ion	☐ Land Use Appli	cation Checklist (LND-C)
	Land Use Applica		icinity map		☐ Supplemental i	
	Letter of intent	□ S	urvey or existing condi	tions site plan	☐ Electronic Subr	•
	Legal description		evelopment plans	·		
or j and	*Electronic copies of all items submitted in hard copy are required. Individual PDF files of each item submitted should be compiled on a CD or flash drive, or submitted via email to pcapplications@cityofmadison.com. The email must include the project address, project name, and applicant name. Electronic submittals via file hosting services (such as Dropbox.com) are not allowed. Applicants who are unable to provide the materials electronically should contact the Planning Division at (608) 266-4635 for assistance.					
F0 sul	llowing the pre-a bmitted to the U[	pplication meeti DC Secretary. An	ng, a complete UDC A	pplication form ar as noted above. is	nd all other submitte required. Flectronic	required prior to submittal al requirements must be c submittals should be
6. Ap	plicant Declarat	ions				
図	encouraged to	on meeting with discuss the prosons and date.	staff. Prior to prepa pposed development	ration of this app and review proc	lication, the applic ess with Zoning an	ant is strongly d Planning Division staff.
	Planning staff	Jessica V	Taughn		Date	4/12/2017
	Zoning staff	Jacob Mos	skowitz			4/12/2017
	Demolition Lis				Date	
			ted (indicate in lette	r of intent		
				·		
ı	nearby neighb	orhood and bus	The zoning code requing in a siness associations in the hood association(s),	writing no later	than 30 days prior	strict alder and any to FILING this request. tes you sent the notices:
•			e; March 25,			
	Junction	Ridge Nei	ghborhood; Ma	rch 25, 20	17 via email	
	notification is re	r waive the pre- equired as part o	application notificati	on requirement a erials. A copy of th	altogether. Evidenc	may reduce the 30-day e of the pre-application s or any correspondence
he ar	oplicant attests t	that this form is	accurately complet	ed and all requir	ed materials are s	ubmitted:
	of applicant <u>S</u>				nship to property	Architect
uthor	izing signature o	of property own	er <i>J. M. M. J.</i>		Date	6-27-17
			-	2  '		N



June 28, 2017

City of Madison Department of Planning and Community Development 126 S. Hamilton St. P.O. Box 2985 Madison, WI 53701

Re: Proposed mixed use building

City Center – Phase 2 530 Junction Road Madison, Wisconsin

On behalf of property owner Lokre Companies, I am submitting this Land Use Application for a new Phase 2 building development to a previous PUD located at 530 Junction Road.

This project is seeking final approval of the GDP/SIP Planned Development district at "City Center Junction" (610 Junction Road), originally approved in 2002. We are now proposing the second phase of the commercial development west of Junction Road, and for which we are intending to submit documents for a combined General Development Plan (GDP) zoning text amendment, and Specific Implementation Plan, (SIP) as well as seeking final UDC approval and staff review.

# **Project Overview:**

The proposed project is a mixed-use retail/office and multi-family development, proposed on a vacant site south of the existing City Center Junction building (phase 1) and north of a recently approved residential development at 518-542 Junction Road (currently under construction).

# **Project Team:**

Owner / Developer: Lokre Companies Rolly Lokre PO Box 215 3062 Village Park Drive Plover, WI 54467 715-342-9200 rolly@lokre.com

Architect:
Shulfer Architects, LLC
Steve Shulfer
7780 Elmwood Ave., suite 208
Middleton, WI 53562
608-836-7570
sjshulfer@shulferarchitects.com

Civil Engineer / Surveyor / Landscape JSD Professional Services Kevin Yeska 161 Horizon Drive, Suite 101 Verona, WI 53593 608-848-5060 kevin.yeska@jsdinc.com

Structural Engineer:
MP Squared Structural Engineers, LLC
Mark Lindloff
583 D'Onofrio Drive, Suite 201
Madison, WI 53719
608-821-4770
mlindloff@mpsqrd.com



# **Project Data:**

Proposed Use: Mixed Use Development (residential & retail/office)

Project Name: City Center Junction (Phase 2)

Lot 10 56,886 sf Lot 9 64,627 sf

Total Lot size: 121,513 sf (lots 9 and 10)

Total New Bldg Area: 49,203 sf

Underground: 11,832 sf First Floor: 9,796 sf Second Floor: 11,150 sf Third Floor: 11,150 sf Fourth Floor: 10,451 sf Fifth Floor: 6,656 sf

Paving Coverage: 57,749 sf (lots 9 and 10)

New Building ftprnt: 11,830 sf Existg. Building ftprnt: 13,900 sf

Max Lot Coverage: 85% coverage (lots 9 and 10)

Proposed Coverage: 69% coverage (83,479 sf – lots 9 and 10)

Open Space Total: 21,370 sf +/- At Grade: 16,970 sf

Residential Patios: 120 sf per unit x 32 units = 3,840 sf

Rooftop Patio: 560 sf

Automobile Parking: 33 underground parking stalls currently proposed in new bldg. 2

33 underground parking stalls in existing building 1

156 existing surface parking to remain

Bicycle Parking shown: 43 total spaces

Bicycle Parking req'd: one per unit req'd plus 1 guest per 10 units

1 per 2,000 sf retail

Building Height: Total 5 stories, approximately 60' above grade

Floor 1 = retail/office

Floor 2-4 = residential apartments

Floor 5 = residential apartments, common clubhouse, rooftop patio

Apartment Totals: 33 Total Units, as follows:

2<sup>nd</sup> & 3<sup>rd</sup> Floors: [5] 2-bedrooms, [4] 1-bedrooms, [1] studio

4th Floor: [1] 2-bedrooms, [8] 1-bedrooms, [1] studio

5<sup>th</sup> Floor: [3] 2-bedrooms



# **Zoning District:**

The property is currently zoned PD, Planned Development

City Center Junction Development 610 Junction Road (proposed building will be 530 Junction Road)

A zoning text amendment for height (5 stories / 68 feet) and use (retail/office and residential) is requested with this application.

This application will include final request for approval of the GDP/SIP.

The original GDP was due to expire if the phase 2 was not constructed within 10 years (2012). As such, we need to re-establish this zoning, but in order to make the development feasible, are requesting the amendment to the original language.

# **Conditional Use (future):**

The building is be planned to accommodate outdoor seating / dining for at least one of the commercial tenants. Recognizing that this would require a conditional use permit, and identification of a specific tenant, this request will be placed at a later date when the exact need materializes.

# Site Design:

The site was previously developed with building 1 in 2008, and has all surface parking existing. This development will consist of siting the new building, connecting and expanding underground parking, and improving some select site engineering to complete the development.

Access to the site is gained via two existing curb-cuts from Junction Road. The primary entrance bisects the existing building and new building. The secondary drive entrance is a shared access (via existing cross-access easement agreement) between the residential development to the south, and the City Center development.

At the ground-level, all commercial spaces will be designed to accommodate pedestrian flow from the street side, as well as from the parking lot side. Residential access will be gained from the parking lot (west) side, into a common lobby area.

Outdoor patio seating is designed at the northeast corner of this new building, anticipating future tenant (possibly a coffee shop, or the like).

## **Exterior Building Design:**

The enclosed plans and renderings illustrate and call out all material selections. A combination of materials will be used including: clay brick masonry, cement-board siding, aluminum storefront glazing system (commercial spaces); fibrex windows (residential units) and a composite wood product (Prodema, or similar). These materials are selected due to their durability and the relatively low maintenance required.



# **Open Spaces:**

Each unit will have a recessed outdoor patio / balcony accessed directly from their unit. Additionally, a green-landscaped roof-top patio accessed from a common community room at the fifth floor will allow additional open / green space.

## **Amenities:**

In addition to the roof top patio described above, a community room with kitchen will be provided for shared resident use. A fitness room with generous array of fitness equipment will be placed adjacent to the community room.

Thank you for considering this Land Use Application and Urban Design Commission submission for final approval, I look forward to discussing this project more in the coming weeks.

Respectfully,

Steve Shulfer, AIA

SHULFER ARCHITECTS, LLC

# SPECIFIC IMPLEMENTATION PLAN ZONING TEXT

# PLAT OF SAUK JUNCTION Lots 3, 7, 8, 9, and part of 10 CITY OF MADISON, DANE COUNTY, WISCONSIN

## A. STATEMENT OF PURPOSE

This Planned Unit Development ("PUD") Specific Implementation Plan ("SIP") District is established to provide a mix of employment and office serving retail opportunities in an attractive commercial environment. The essential purpose of the district is to create an office development that is practical and economically feasible in an attractive, self-controlled environment and one that also offers a range of services to the office occupants, such as but not limited to food service, travel services, coffee shop, and the like. The PUD-SIP District is intended to control the development of the property with buildings and other improvements that enhance the appearance of the entire development and to provide an opportunity for a comprehensively planned and implemented multi-building office development.

## B. LEGAL DESCRIPTION

This Specific Implementation Plan ("SIP") zoning text is applicable to Lot 9 of the plat of Sauk Junction, City of Madison, Dane County, Wisconsin.

## C. GENERAL REGULATIONS Uses permitted in this SIP

District are subject to the following conditions:

- I. No use shall be so conducted as to cause the harmful discharge of any waste material into or upon the ground, into or within any sanitary or storm sewer system, into or within any water system or water, or into the atmosphere. All uses shall be conducted in such a manner so as to preclude any nuisance, hazard, or commonly recognized offensive conditions or characteristics, including creation or emission of dust, gas, smoke, noise, fumes, odors, vibrations, particulate matter, chemical compounds, electrical disturbance, humidity, heat or cold aside from normal and typical vehicular activity associated with the development.
- 2. No petroleum tanks, piping or pumps shall, be located within 600 feet, and no dry cleaning (except an exclusively pick-up and drop-off store is permitted), and no printing or photo lab establishments utilizing chemicals on site shall be located within 1000 feet of the City of Madison Water Utility well head located upon Outlot 3, Old Sauk Trails Park, City of Madison, Dane County, Wisconsin,
- 3. All business conducted in the SIP shall be conducted within completely enclosed buildings, except that the following may occur outside the buildings: outside dining at restaurants; special events (e.g. retail sale specials, farmers' market, special events such as musical events, or ancillary activities); off-street parking; off-street loading; and outside storage areas as regulated.
- 4. The building footprint coverage on any zoning lot shall not exceed 0.6, excluding parking ramps.
- 5. Parking of trucks as an accessory use, when used in the conduct of a permitted business listed hereinafter, shall be limited to vehicles of not over one and one-half (1 1/2) tons capacity.
- 6. All other activities and uses not permitted or expressly prohibited by this document shall be governed by the Madison City Ordinances.

15

- 7. This Specific Implementation Plan shall comply with the highway noise land use provisions of Chapter 16, Madison General Ordinances\_
- 8. This Specific Implementation Plan shall specify all required landscape buffers.
- 9. Minor adjustments may be made to the approved recorded plans. Alterations which are minor in scope, may be approved with the submittal of a minor alteration to the SIP form signed by the alderperson of the district, the director of the planning department and the developer/owner or other designated approval authority.

#### D. PERMITTED USES

## Permitted Uses on Lots 3 and 7 through 10 inclusive:

- A. Conference and trade centers.
- B. Educational and training centers and institutions.
- C. Financial institutions, including banks, savings banks, credit unions and loan agencies, and accessory drive through subject to the approval of the Planning Unit Director and the City Traffic Engineer.
- D. Health (exercise) clubs and facilities.
- E. Medical, dental and optical clinics, including accessory laboratories.
- F. Nursery schools and day care centers for children.
- G. Offices, business and professional, including headquarters facilities.
- H. Private clubs and lodges.
- I. Telecommunication centers.
- J. Travel bureaus and transportation ticket offices.
- K. AUTOMATIC TELLER MACHINE ("ATM") or similar credit/money exchange structures.
- 2. Intent. Commercial or retail service type businesses are only permitted on Lots 3 and 9. Lots 7, 8, and 10 will have no retail component. The intent of these service type businesses is to serve the office park's occupants such as but not limited to those uses herein Section D.3. as listed below. The intent being that these uses are permitted to serve the office occupants and it is not the intent of the SIP to permit freestanding, exclusively retail buildings. (Freestanding retail use only buildings shall be prohibited.) Such retail uses or tenants shall be limited in their hours of operations to being open no later than 9:00 p.m.
- 3. <u>Lots 3 and 9 Permitted Retail Uses.</u> Retail or commercial component (limited to 20,000 square feet throughout the development and 3,500 square feet per retail tenant and restricted to the first floor or below):
  - 1. Art, school and business supply stores.
  - 2. Art galleries.
  - 3. Barber shops, hair salon, beauty parlors.
  - 4. Bicycle sales, rental and repair stores.
  - 5. Books, magazines and stationery stores.
  - 6. Camera and photographic supply stores, including photo processing.
  - 7. Candy and ice cream stores.
  - 8. Card and gift shops.
  - 9. Drug stores.
  - 10. Dry cleaning and laundry establishments.
  - 11. Coffee or beverage shop or store.
  - Electronic stores, including the sale and service of computer, audio, radio, telecommunications and television - video equipment and accessories.
  - 13. Financial institutions, including banks, savings banks, credit unions and loan agencies.

- 14. Florist shops.
- 15. Food stores including smaller neighborhood grocery stores, meat and fish markets, bakeries, and delicatessens.
- 16. Hardware stores.
- 17. Hobby shops.
- 18. Jewelry and watch stores, including repair.
- 19. Leather goods and luggage stores.
- 20. Libraries, municipally owned and operated.
- Medical, dental, hearing, and optical clinics, including appliances and accessory laboratories.
- 23. Optical sales and accessory optical laboratory.
- 24. Paint and wallpaper stores.
- 25. Pet stores.
- Photography studios and accessory laboratory (subject to Section D.2. above).
- 27. Picture framing.
- 28. Post office, including private parcel business.
- Printing and publishing establishments, including photocopying, letter and newspaper press, stationery and business card, and other similar job printing services.
- 30. Record, compact disc and cassette stores.
- 31. Restaurants, including restaurant-taverns and brewpubs.
- 32. Shoe, hat and other leather goods repair stores.
- 33. Sporting goods store.
- 34. Tailor shops.
- 35. Tobacco shops.
- 36. Toy stores.
- 37. Travel bureaus and transportation ticket offices.
- 38. AUTOMATIC TELLER MACHINE ("ATM") or similar credit/money exchange structures.
- 39. Variety stores.
- 40. Veterinary clinics (outside kennels prohibited).
- Video rental and sale establishments (X rated or pornographic videos and materials prohibited).
- 42. Office related wearing apparel and shoe shops such as men's or women's professional clothing or attire.
- 43. Travel services.
- 44. Chiropractor.
- 45. Dentist's offices.
- 46. Real estate agent or broker or realtor's offices.
- 47. Doctor's offices.

## 4. Lot 9 additional Permitted Use. Mixed-use residential:

- 48. Dwelling units in mixed use building
- 49. Multi-family dwelling (>8 dwelling units)

## 5. Permitted Accessory Uses on Lots 3 and 7-10 inclusive:

- A. Automobile parking structures and lots.
- B. Buildings and grounds maintenance building if serving more than one zoning lot and architecturally compatible with the nearest principal building.
- C. Busshelters.
- D. Pedestrian linkage structures joining principal or accessory buildings.
- E. Signs as regulated in this SIP.
- F. Temporary buildings for construction purposes, for a period not to exceed the duration of such construction.
- G. Trash enclosures.
- H. Bicycle storage facilities or racks.
- I. Outdoor seating or eating facilities such as chairs and tables.

#### 5. Prohibited Uses on all lots:

A. Adult entertainment facilities, including adult bookstores, adult entertainment taverns, adult motion picture theatres and adult video stores.

#### E. LOT AREA AND WIDTH REQUIREMENTS

In. the SIP District, there shall be provided a lot area of not less than 25,000 sq. ft. and a width of not less than 100 feet, except the frontage on any cul-de-sac shall not be less than 50 feet.

#### F. FLOOR AREA RATIO

In the PUD District, the Floor Area Ratio shall not exceed 3.0, excluding parking ramps.

#### G. HEIGHT RESTRICTION

No building on Lot 7 shall be taller than 3 stories plus roof. No building on the southwest quarter of Lot 3 shall be taller than 3 stories plus roof. Up to 5 stories and 68 feet are permitted on Lot 9.

#### H. YARD REQUIREMENTS

In the SIP District, public street yards, side yards and back yards shall be not less as established in the Specific Implementation Plan plans.

# I. PARKING REQUIREMENTS

Off-street parking lots and loading berths, and access driveways shall be located, designed and improved so as to provide for safe and convenient access from adjoining streets, as well as safe and convenient circulation within the site. Access driveways and parking lots shall be separated from principal pedestrian walkways and recreational areas by pavement markings, curbs, planting areas, fences or other appropriate materials to ensure pedestrian safety.

## J. LANDSCAPE REQUIREMENTS

A landscape plan shall be prepared for each development parcel and shall be approved by the Architectural Review Board and submitted to the Department of Planning and Development unless otherwise approved in advance as part of the ST approval.

## K. STORAGE AREAS

All storage, except for licensed motor vehicles in operable condition, shall be within completely enclosed buildings or effectively screened with screening not less than six (6) feet nor more than eight (8) feet in height, and no storage shall exceed the height of such screening. All outside storage areas shall be designed and located to appear to be part of a principal building, or alternatively, not to be readily viewable, and shall be limited to not more than five percent (5%) of the total lot area.

## L. STREET GRAPHICS

1. All street graphics shall comply with the regulations of the Madison General Ordinances applicable to the 02 zoning district. Such regulations may be modified by regulations approved as part of the Specific Implementation Plan for the property.

- 2. No billboard or other general (non-tenant) advertising media such as signs, shades, awnings, searchlights, loudspeakers; amplifiers, or similar devices shall be permitted other than signs identifying the name, business and/or products of the occupants and/or those offering the premises for sale or lease. The size and location of all permitted signs must be approved in writing by the Review Board unless authorized by Council approval of the SiM plans, except temporary signs offering the premises for sale or lease.
- 3. Permitted signs and identifying markings on buildings or building sites shall only be of such size, design and color as is specifically approved by the Review Board in writing unless authorized by Council approval of the SIP: plans, except temporary signs offering the premises for sale or lease.
- 4. One (1) on-site temporary sign per lot for the purpose of describing a construction project or advertising the sale or lease or a site or building will be permitted, provided the sign is no larger than thirty-two (32) square feet (unless the review board grants a variance) and is not permitted to remain on the site beyond the completion of such construction or the period offered for sale or lease.

#### M. ILLUMINATION

Electrical reflectors, spotlights, floodlights and other sources of illumination may be used to illuminate buildings, landscaping, street graphics, and parking and loading areas on any site, but only if they are equipped with lenses or other devices which concentrate the illumination upon such buildings, landscaping, street graphics, and parking and loading areas. All lighting shall be reflected away from public streets and residential properties. The lighting for buildings, landscaping, and other purposes on Lot 7: and the southwest quarter of Lot 3 shall specifically minimize reflections on the residential properties to the south of said lots.

## N. ALTERATIONS AND REVISIONS

No alteration or revision of this Planned Unit Development shall be permitted unless approved by the City Plan Commission, however, the Zoning Administrator may issue permits for minor alterations or additions which are approved by the Director of Planning and Development and the district Alderperson and are compatible with the concept stated in the underlying General Development Plan approved by the City Plan Commission.

# 0. PEDESTRIAN / BIKE PROVISIONS

The GDP(SIP) is providing certain pedestrian-bicycle provisions as elements of the GDP(SIP). A public pod-bike path and overpass easement is provided on the southern edge of Lot 3. The SIP includes a private 15 ft wide reciprocal pod-bike easement for all lots of the Sauk Junction plat that joins to the public ped-bike path and overpass easement and Old Sank Road. This private reciprocal pod-bike easement is considered an element of the GDP(SIP) and requires the signature of the City Traffic Engineer, his assigns or successors.

#### P. MISCELLANEOUS PROVISIONS

- 1. Repair of Buildings. No building or structure upon any site shall be permitted to fall into disrepair and each building and structure shall at all times be kept in good condition and repair and adequately painted or otherwise finished. In the event of damage or destruction to any such building or structure, such building or structure may be repaired or reconstructed in accordance with previously approved plans and specifications without resubmission of such plans and specifications to the Review Board for its approval.
- 2. Right of Entry. During reasonable hours, the Review Board or its authorized representative, shall have right to enter upon the land and inspect the site or parcel and the improvements thereon embraced for the purpose of ascertaining whether the provisions of these

Declarations have been or are being complied with. Any and all such entry shall be deemed permissive. (This Right of Entry shall not apply to entering any buildings on the Premises, which shall be exempted.)

- 3. Temporary Buildings. No structure of a temporary character, trailer, tent or shack shall be constructed, placed or maintained upon the property except accessory to and during construction of a permanent building.
- 4. Attorney's Fees. In any legal or equitable proceeding for the enforcement or to restrain the violation of any provisions herein, the losing party or parties shall pay the attorney's fees of the prevailing party or parties in such amount as may be fixed by the Court in such proceedings. All remedies provided herein or at law or in equity shall be cumulative and not exclusive.

By,

Rolly Lokre Lokre Company

# **AUTHENTICATION or NOTARIZATION**

Signature authenticated this	day of,	

This Instrument originally Drafted By: Terrance Wall Amended by Steve Shulfer, Shulfer Architects (6/28/2017) ZONING CODE Sec. 28.098(5)(c)3.

3. Approval of the General Development Plan shall establish interim zoning authority for continuation and maintenance of existing uses, buildings and structures on the property until the specific implementation plan is approved.

- 4. If the approved General Development Plan is not recorded as approved within twelve (12) months of the date of approval by the Common Council, the approval shall be null and void and a new petition and approval process shall be required to obtain General Development Plan approval.
- 5. If the General Development Plan and Specific Implementation Plan are approved at the same time and not recorded as approved within twelve (12) months of the date of approval by the Common Council, the approval shall be null and void and a new petition and approval process shall be required to obtain approvals for each plan.
- 6. A General Development Plan for a phased development shall be constructed according to the phasing plan recorded with the approved plan. As part of its review of any subsequent Specific Implementation Plans, the Plan Commission shall consider adherence to the approved phasing plan for the overall development.
- 7. Any Planned Development not constructed in accordance to its approved phasing plan, and any phases not constructed within ten (10) years of the Common Council approval of the General Development Plan, shall require approval of a new General Development Plan by the Common Council following a recommendation by the Plan Commission. In considering extensions of approved General Development Plans for unconstructed comporients/phases, the Plan Commission shall consider changes in the surrounding area or neighborhood since approval of the General Development Plan that would render the project incompatible with current conditions.
- (d) <u>Specific Implementation Plan Requirements.</u> The following information shall be submitted to the Plan Commission, unless specific documents are waived by the Secretary of the Commission:
  - 1. An accurate map of the area covered by the Specific Implementation Plan including the relationship to the overall General Development Plan if developed in phases.
  - 2. The pattern of public and private roads, driveways, walkways and parking facilities; traffic projections and mitigation measures.
  - 3. Detailed lot layout and subdivision plat where required.
  - 4. The specific design and complete architectural character of the building or buildings included on the Specific Implementation Plan, other than single-family residences. In order to satisfy this requirement, detailed floor plans, exterior elevations and building materials are required.
  - 5. The utilities serving the project, including sanitary sewer and water mains.
  - 6. Grading plan and storm drainage system.
  - The location and treatment of open space areas and recreational or other special amenities.
  - 8. The location and description of any areas to be dedicated to the public.
  - 9. Landscape plan and plant list.
  - 10. Proof of financing capability.
  - 11. A construction schedule indicating the approximate dates when construction of the project can be expected to begin and be completed.



28 - 121 Rev. 12/15/15