

2018-2022 Park and Open Space Plan Update

Presentation to the Board of Park
Commissioners

City of Madison Park and Open Space Plan

- Guides the City of Madison, its residents, and other governments and agencies in park-related decision-making.
- Qualifies Madison for Federal and State aid funding.

Key Characteristics

- Evidence based
 - Public input, census & demographic data, GIS mapping and other datasets
- Subject to public review
- Updated every five years
 - Stays current with changing recreational trends, demographics, and park needs
- Plan development is guided by the Parks Long Range Planning Subcommittee

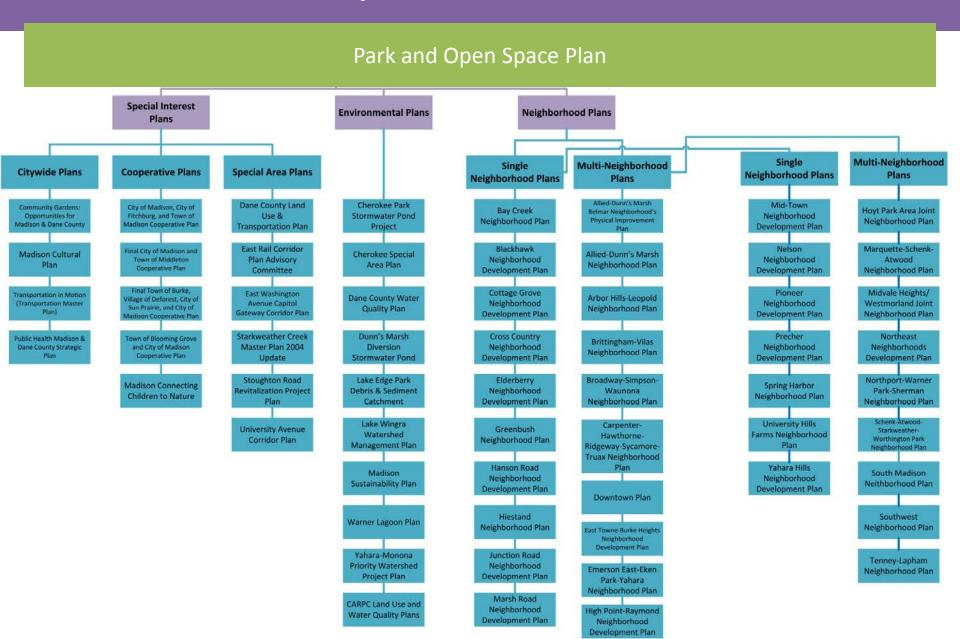
Collaboration and Relevant Major Planning Efforts

- Guided by staff members of the Racial Justice and Social Equity Initiative (RESJI)
- Collaboration with Imagine Madison, City of Madison Comprehensive Plan
- Collaboration with Dane County Park and Open Space Plan also being updated

How this Plan Compares to Other Plans?

- 10,000 foot level
- Identifies and listens to wide variety of community values
- Evaluates city-wide:
 - Recreation and open space demand
 - Demographics & trends
 - Funding & operations
- Prioritizes and recommends large system wide goals

How this Plan Compares to Other Plans?

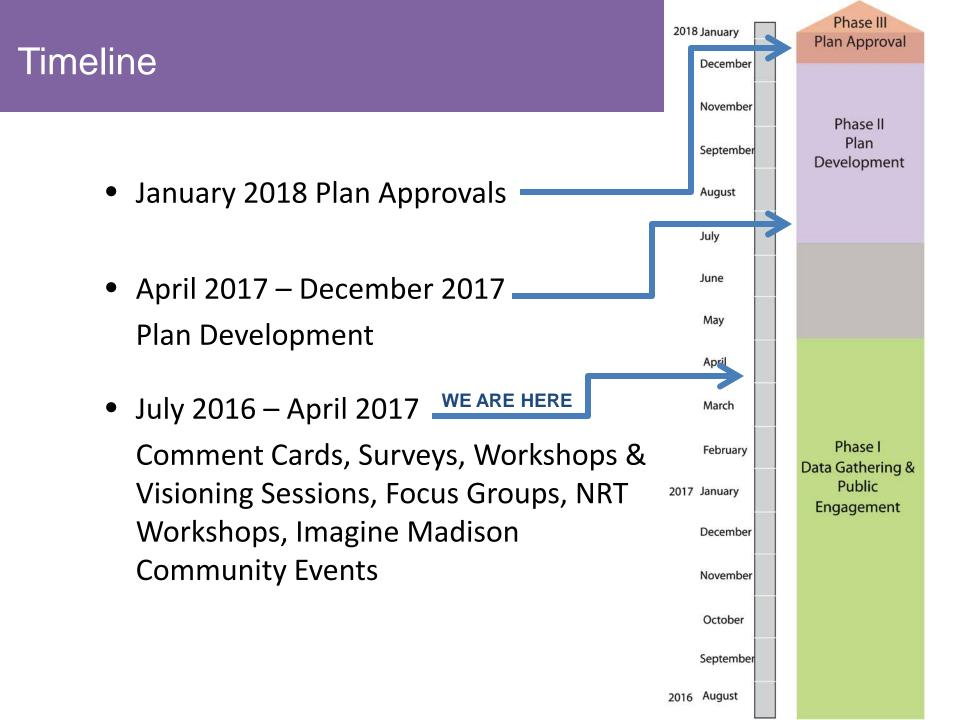


How this Plan is Different than the Last Plan?

- Resiliency
- Health
- Equity
- Sustainability



Phase I Update



Phase I Timeline

2018 January

December

November

September

August

July

June

May

April

March

February

2017 January

December

November

October

September

2016 August

Phase III Plan Approval

Phase II Plan Development

Theme Specific Event #3: Connecting Kids to Nature

Theme Specific Event #2: Parks & Climate Chage

Theme Specific Event #1: Parks for the Future

Focus Group Discussion - Northside Senior Coalition

Focus Group Discussion - Meadowood Neighborhood Center

Focus Group Discussion - East Madison Community Center

Focus Group Discussion - Badger Rock Neighborhood Center

Focus Group Discussion - Kennedy Heights Community Center

Community Visioning Session #5

Focus Group Discussion - Madison Senior Center

Neighborhood Resource Team (NRT) Discussions Begin

Community Visioning Session #4

Community Visioning Session #3

Community Visioning Session #2

Community Visioning Session #1

Community Survey Issued

Imagine Madison Commuity Meeting #2

Imagine Madison Commuity Meeting #1

Recreation League Survey Issued

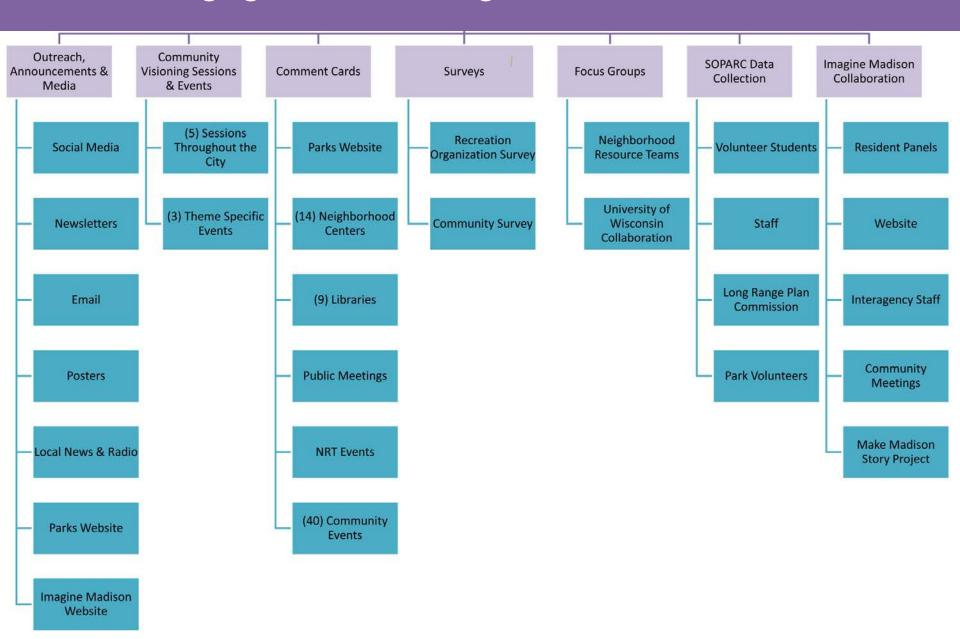
RecTrack Review of Facility Use

Comment Cards Distributed at Librairies and Neighborhood Centers

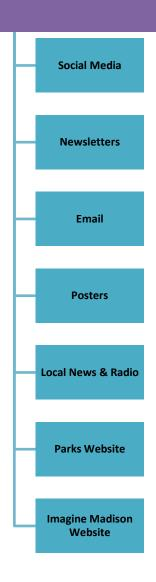
System for Observing Play and Recreation in Parks Begins

Phase I
Data Gathering &
Public
Engagement

Public Engagement Strategies



Outreach, Announcements and Media



- Social Media 8,300 followers
 - Twitter Imagine Madison
 - Twitter Madison Parks
 - Facebook Imagine Madison
 - Facebook Madison Parks
- Parks Newsletters 1,300 subscribers
 - Spring 2017
 - Winter 2016-2017
- Email 4,900 email addresses
 - Neighborhood Association Listserves
 - All city employees
 - All alders
 - BPC & Long Range Planning Subcommittee
 - Athletic Organizations
 - Community Centers and Organizations

Posters

- State Street Kiosks
- City of Madison Libraries
- Clerks Office
- Warner Park Recreation Center
- Local News & Radio
 - NBC 15 & 15.2
 - WORT FM
- Websites 7,300 views and subscribers
 - Madison Parks
 - Calendar
 - Homepage Highlight
 - Own webpage with Subscribe for Updates
 - City of Madison
 - Homepage Highlight
 - Calendar of Events

Outreach, Announcements and Media

Social Media

Newsletters

Email

Posters

Local News & Radio

Parks Website

Imagine Madison Website

City of Madison / Parks / Projects / 2018 - 2022 Park & Open Space Plan







2018 - 2022 Park & Open Space Plan

Last Updated: 02/07/2017



The Community Survey ☑ is now available! Please follow the link ☑ to participate in this city-wide survey.

The City of Madison Parks Division is excited to announce the dates and locations for Five Community Visioning Sessions! These meetings will provide valuable opportunities for community members to help define the community values, vision and goals that will guide the next phase of Madison's Park and Open Space Plan.

Please register for any or all of these free meetings at EVENTBRITE 2. Those who do not/are unable to register through Eventbrite are welcome to attend.

Sessions will begin with a half-hour informal open house from 5:30-6:00 PM and include highly interactive presentations, discussions and exercises from 6:00-8:00 PM.

Click here PDF to see the Community Visioning Session presentation.

. Community Visioning Session #1 Tuesday, January 31, 2017 E-20 0-00 DE

Project Details

A Area: Central, East, North, South, West

Project Status: Planning

Project Contact:

Sarah Lerner

(608) 261-4281

slerner@cityofmadison.com

Active F	roject L	j
----------	----------	---

Subscribe to Email List

Subscribe to the Park & Open Space Plan email list

Email: *

Subscribe

Community Visioning Sessions & Events

Five (5) Community Visioning Sessions

Three (3) Theme Specific Events

- Five (5) Community Visioning Sessions
- Three (3) Theme Specific Events



Five (5) Community Visioning Sessions

Three (3) Theme Specific Events

- January 31, 2017 North
 Warner Park Community Recreation Center
- February 6, 2017 East
 Whitehorse Middle School
- February 13, 2017 South
 The Village on Park
- March 1, 2017 West Alicia Ashman Library



 March 23, 2017 - Downtown Central Library

Five (5) Community Visioning Sessions

Three (3) Theme Specific Events Question #1: What is your age?

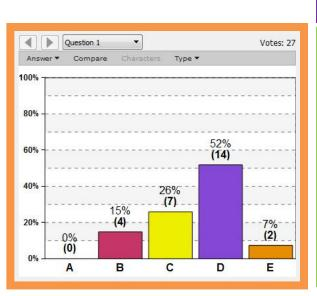
A: <18

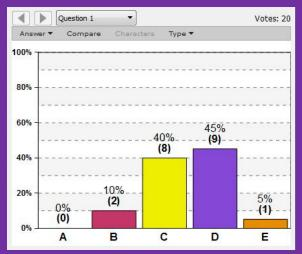
B: 18-34 (Millennial)

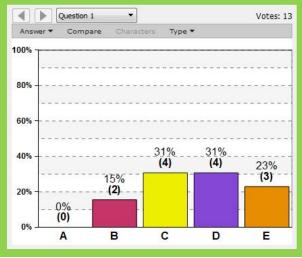
C: 35-50 (Gen-x)

D: 51-69 (Baby Boomer)

E: 70-87 (Greatest)







Five (5) Community Visioning Sessions

Three (3) Theme Specific Events Question #2: What is your race/ethnicity?

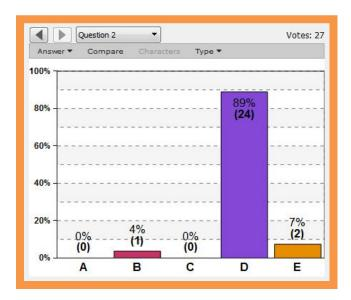
A: Asian

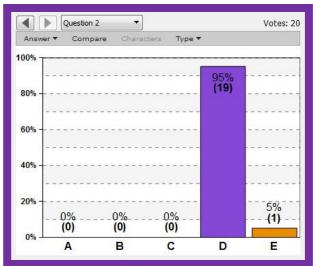
B: Black or African American

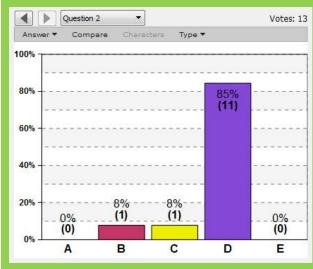
C: Hispanic or Latino

D: White

E: Other/Multiple Races









Question #5: What is your season?

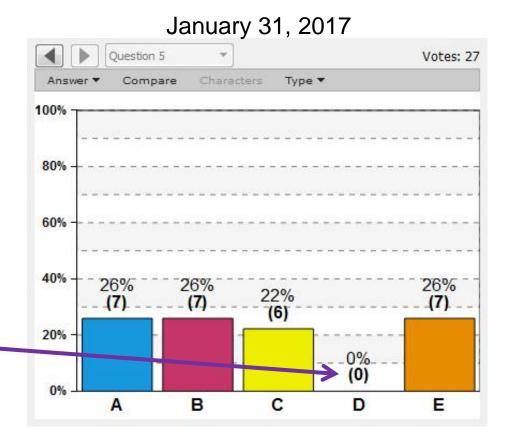
A: Spring

B: Summer

C: Fall

D: Winter

E: I love all seasons!



Theme Specific Events



Saturday, April 22, 2017

Hip Hop PARKitecture Workshop:

Urban Parks of the Future

(w/ Hip Hip Architect Michael Ford)

Badger Rock Neighborhood Center

- Thursday, May 18, 2017
 Madison Parks & Resiliency in the Era of Climate
 Change
 Union South
- <u>Sunday, June 4, 2017</u>
 <u>Discover Madison! Connecting Kids to Nature</u>
 Warner Park

Comment Cards



Comment Cards

Parks Website

Available in English, Spanish, Hmong and Images Only

(14) Neighborhood Centers Circle your top 5 favorite activities in parks

(9) Libraries

Public Meetings

NRT Events

(40) Community Events







































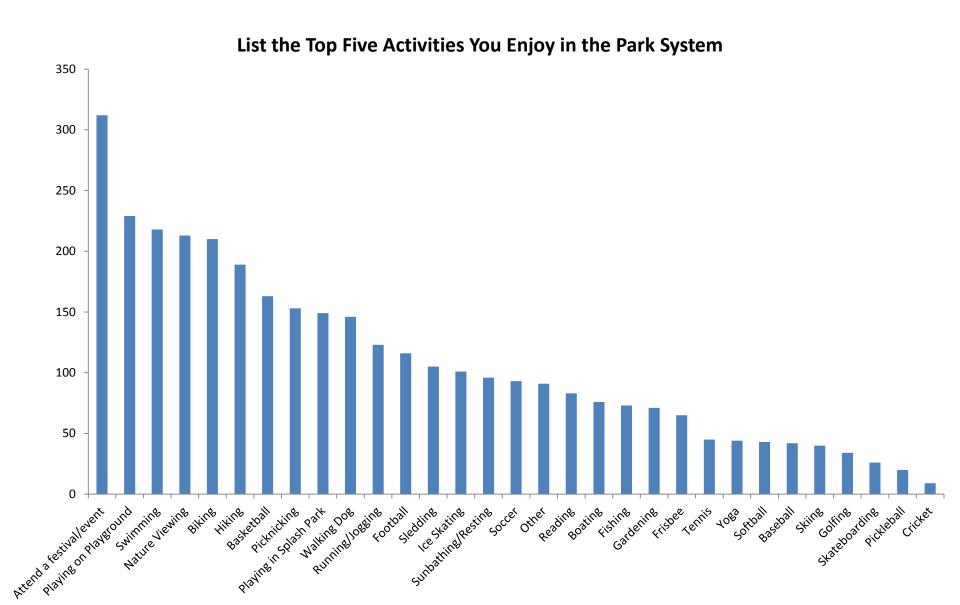


For updates on the Park and Open Space Plan use your QR reader on your smartphone to access the web or visit http://www.cityofmadison.com/parks/projects/2018-2022-park-open-space-plan

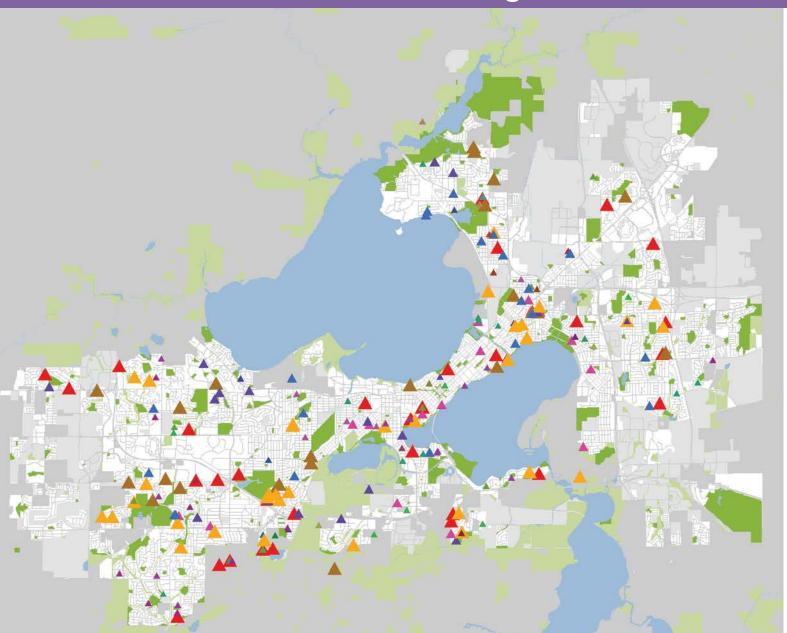
Additional guestions or comments? Email: parkandopenspaceplan@cityofmadison.com Phone: (608) 266-4711

Noun images provided by Noun Project. Artists include Edward Boatman (baseball, football, person relaxing, fish), Piotrek Chuchla (cyclist), Carlos Dias (boat), Michael Scott Fischer (woman running), Gabriele Fumero (basketball hoop), Erin Gillaspy (gardener), Claire Jones (ice skater), Le garage studio (tennis racket), Jamie Rothwell (soccerball), Dimiter Petrov (sledder), Luis Prado (stroller)

Comment Cards



Comment Cards - Geocoding



Comment Card Responses

Legend

Favorite Activity

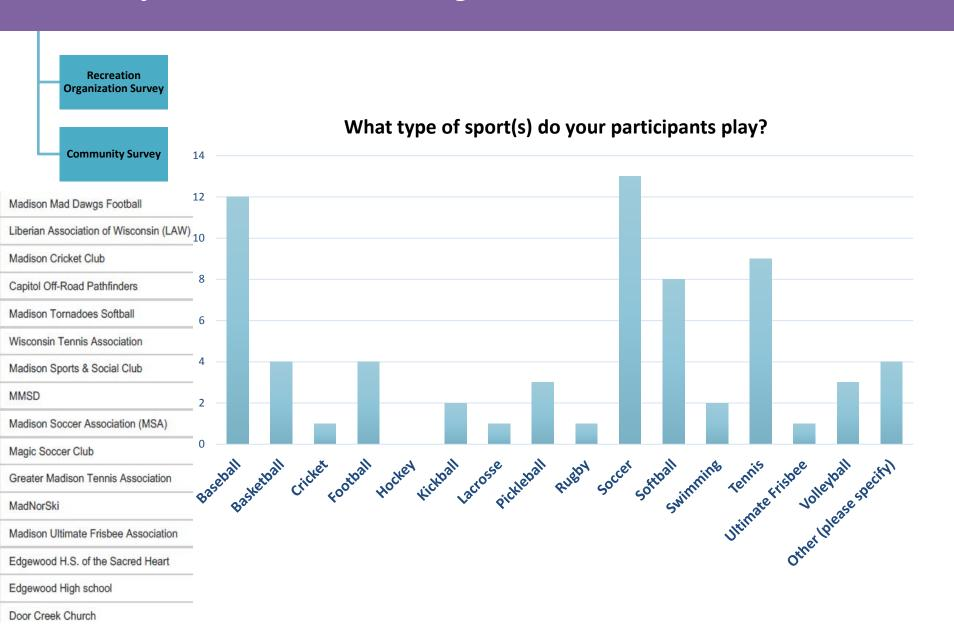
- Playing on a Playground (40)
- Attend a festival/event (37)
- A Hiking (25)
- A Biking (20)
- ▲ Nature Viewing (19)
- ▲ Walking Dog (22)
- ▲ Other (16)
- A Basketball (15)
- Playing in a splash park (12)
- ▲ Swimming (12)
- ▲ Running/Jogging (7)
- lce Skating (6)
- ▲ Gardening (4)
- Frisbee (2)
- ▲ Golfing (3)
- ▲ Baseball (2)
- Football (2)
- Pickleball (2)
- Sledding (2)
- Soccer (2)
- ▲ Yoga (1)
- . Tanaia (0)
- Tennis (2)
- Softball (1)
- ▲ Boating (1)
- Fishing (1)
- ▲ Skateboarding (1)
- ▲ Skiing (1)
- ▲ Sunbathing/Resting (1)

Surveys



- Recreation Organization Survey
 - Sent to over 130 organizations that reserve our facilities
- Community Survey
 - For all residents
 - Over 1,600 responses!

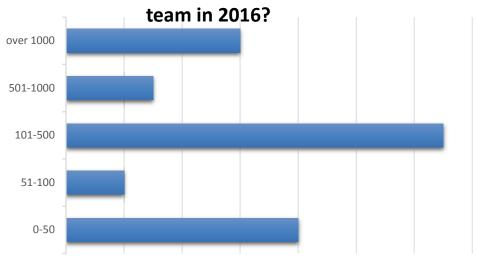
Surveys – Recreation Organization



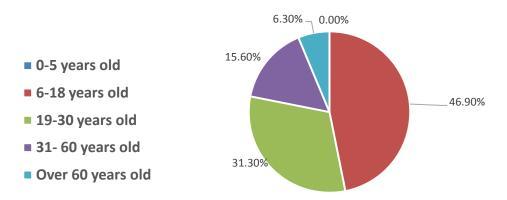
Surveys – Recreation Organization

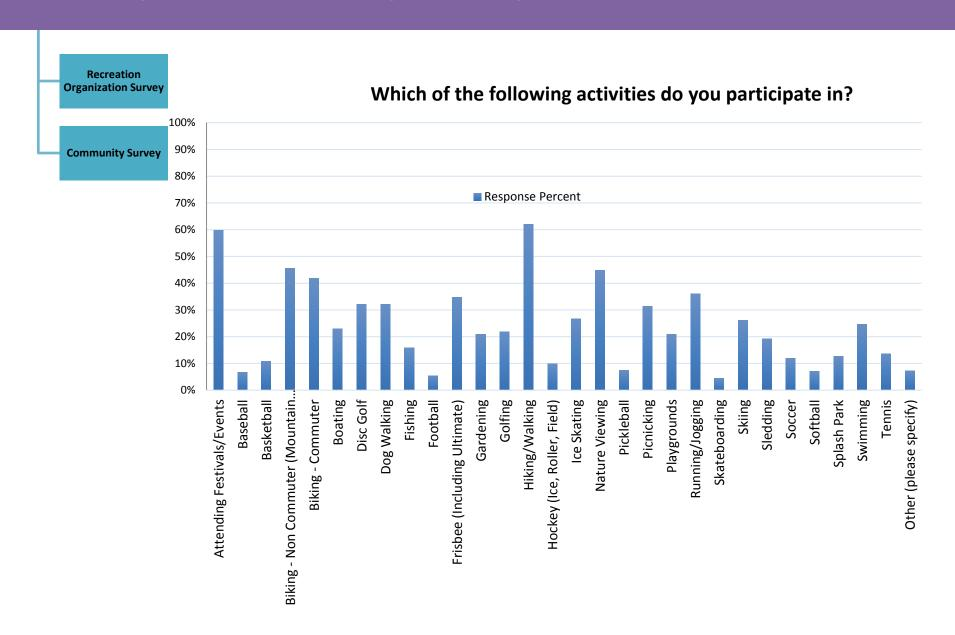


How many participants were part of your organization's

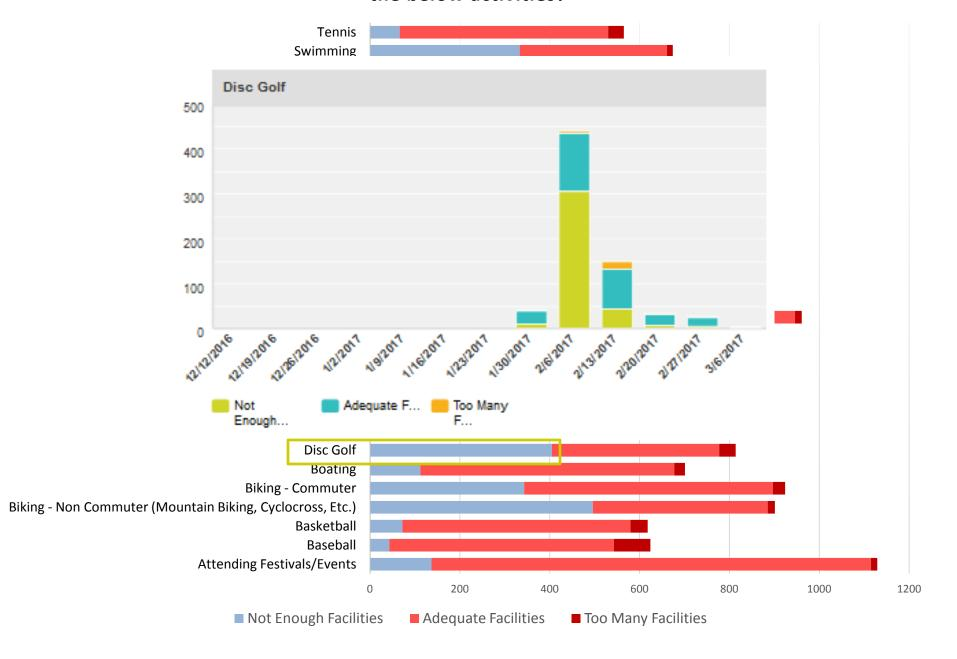


What is the age range of the majority of your participants

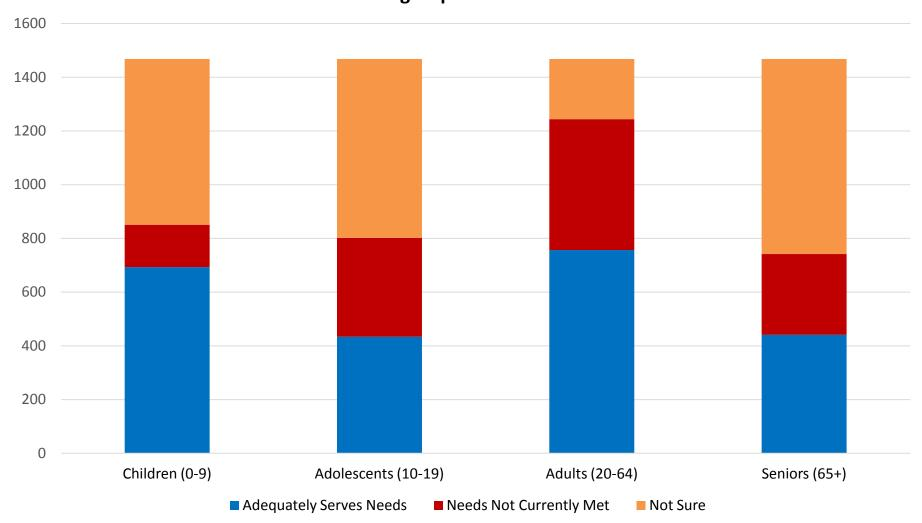




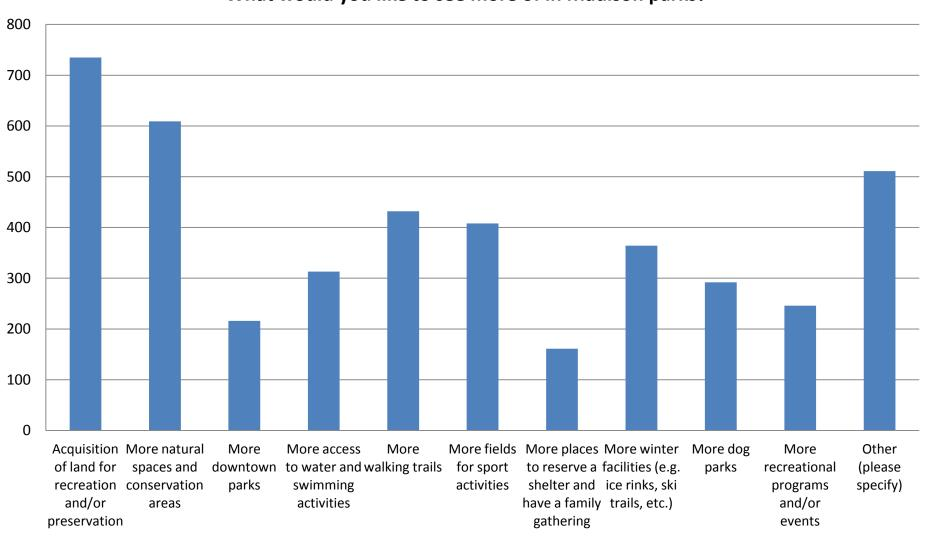
Do you feel that the City of Madison park system has sufficient facilities for the below activities?



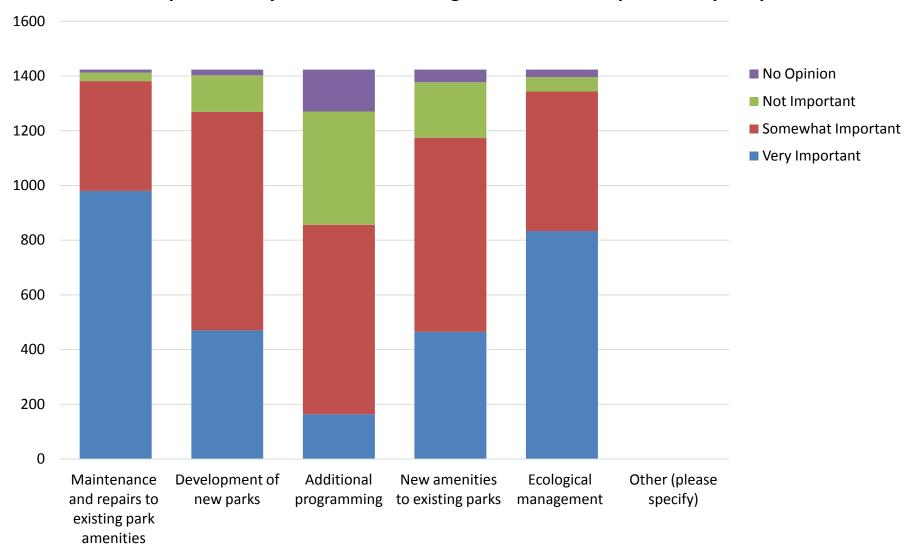
How do you feel Madison's existing park system meets the needs of the age groups below?



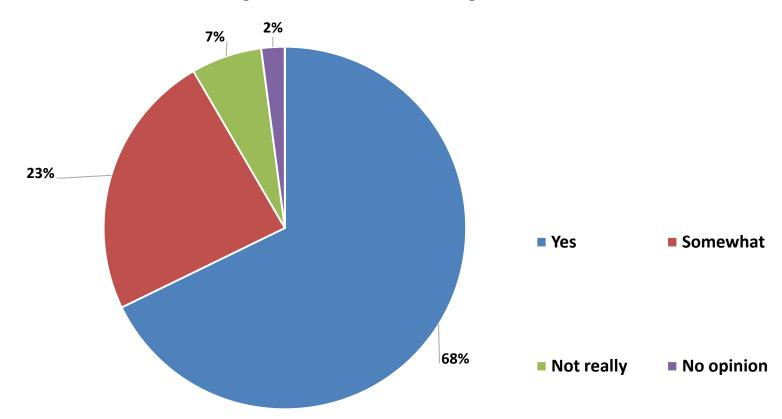
What would you like to see more of in Madison parks?



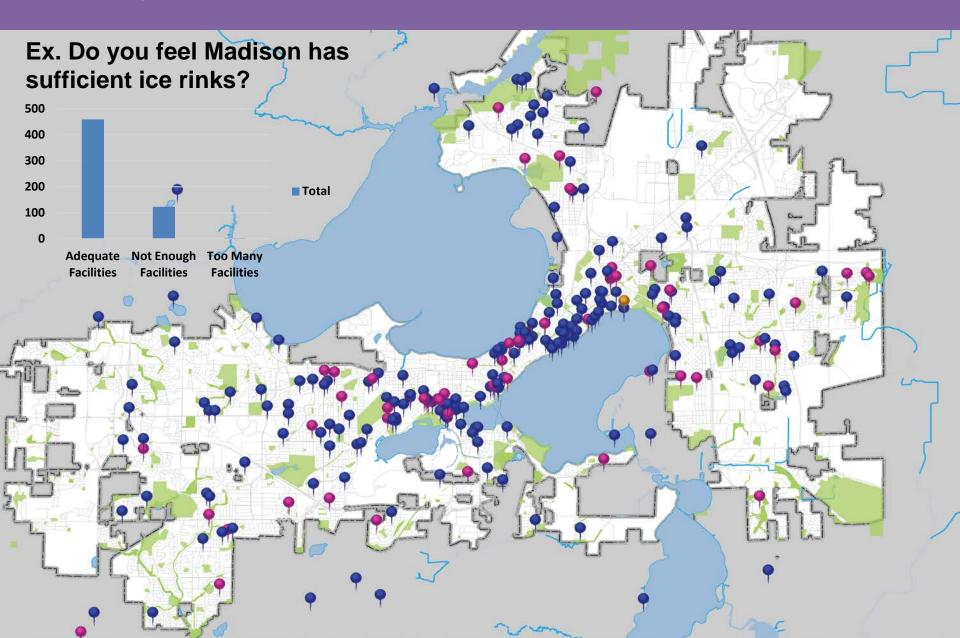
How important do you feel the following are to Madison's park and open spaces?



Do you feel parks should play a role in addressing issues such as habitat loss, climate change, and environmental degradation?



Surveys



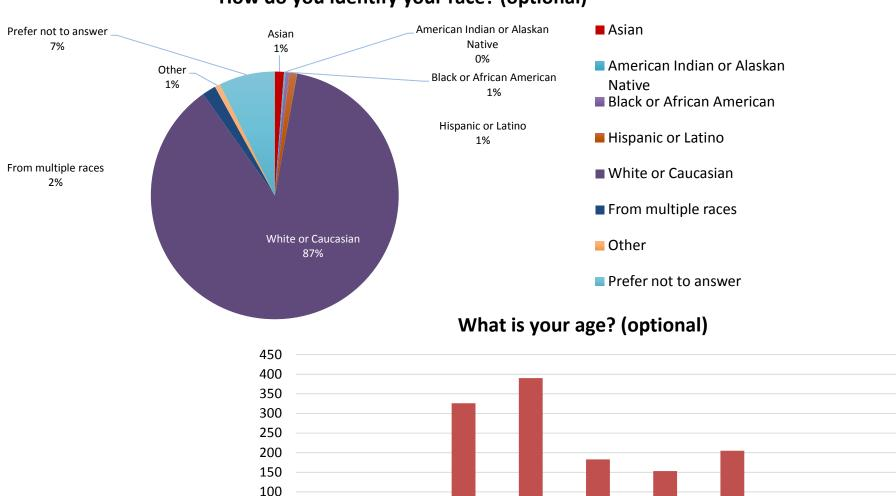
50

10 or

younger

10-19





20-29

30-39

40-49

50-59

60-69

Prefer not

to answer

older

Focus Groups




- Neighborhood Resource Teams
 - Park and Open Space Plan Worksheet
 - Allied Drive
 - Southside
 - Park Edge / Park Ridge
 - Hammersley/Theresa
 - Balsam/Russett
 - Brentwood/Woodland
 - Darbo/Worthington
 - Leopold/Arbor Hills
 - Owl Creek
- University of Wisconsin Department of Landscape Architecture
 - Northside Senior Coalition
 - East Madison Community Center
 - Kennedy Heights Community Center
 - Badger Rock Neighborhood Center
 - Meadowood Neighborhood Center
 - Madison Senior Center
 - Vera Court Community Center
 - Capitol Centre Court Apartments

SOPARC — System for Observing Play & Recreation in Communities (Active Living Research)



- Validated Direct
 Observational Tool for
 Assessing Park and
 Recreation Areas
- Records the date, time, location, age, gender, and activity of people in parks



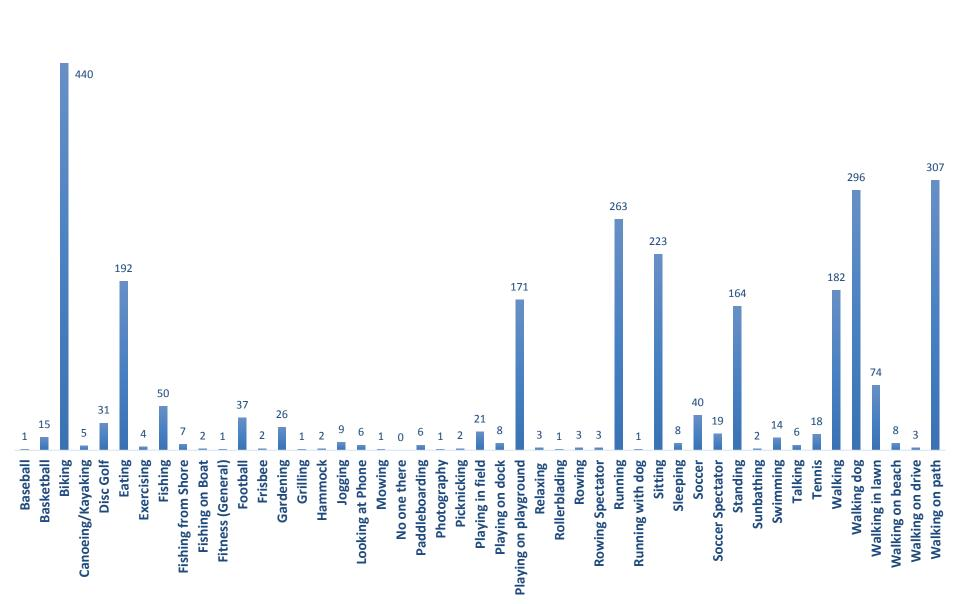
SOPARC — System for Observing Play & Recreation in Communities (Active Living Research)



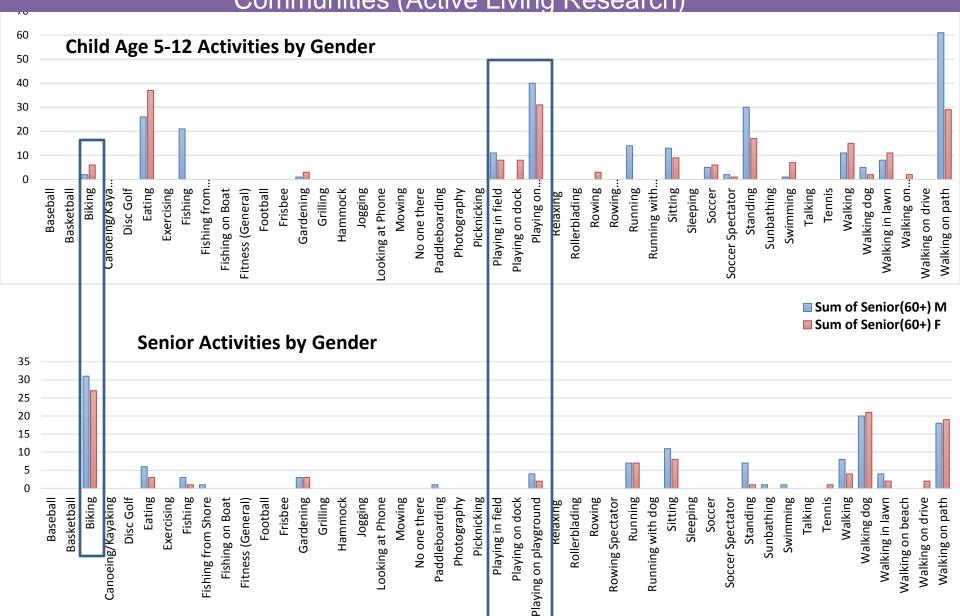
- 22 Parks selected to provide diversity regarding the type of park and demographics of the community
- > 630 Park Observations

Lake Luge							
Higher Percentage 17 and		Aldo Leopold	Elver	Turville Point Conservation			
Younger		Penn		Park			
Median Household Income <	Mayfair	Aldo Leopold	Brittingham	Turville Point Conservation			
50,000		Elver	Elver	Park			
		Penn	Hiestand				
		Reynolds	James Madison				
			Warner				
Median Household Income	BB Clarke	Acewood	Elver	Acewood Conservation			
50,000-80,000	Beach	Cherokee	James Madison	Park			
		Lake Edge	Warner				
Median Household Income >	Norman	Haen Family	Wingra	Owen Conservation Park			
80,000	Clayton Park	Junction Ridge	Vilas				
(Based on Planning District)		Wingra					
Higher Percentage of	BB Clarke	Acewood	Brittingham	Acewood Conservation			
Families in Poverty	Beach	Elver	Elver	Turville Point Conservation			
(Based on Planning District)		Haen Family	Hiestand	Park			
		Penn	James Madison				
		Reynolds	Warner				
Higher Percentage African		Aldo Leopold	Brittingham	Turville Point Conservation			
American		Penn	Elver	Park			
			Hiestand				
			Warner				

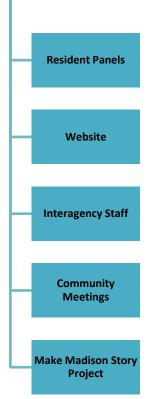
SOPARC — System for Observing Play & Recreation in Communities (Active Living Research)



SOPARC — System for Observing Play & Recreation in Communities (Active Living Research)



Imagine Madison



 Feedback Regarding Parks at Imagine Madison Engagement Events

- 18 Resident Panels: 23 summarized comments
- Boards, Commissions, Committees: 1
- Online Issues & Goals Survey: 52
- Community Meeting:13
- Planning Pop-In:1

Imagine Madison

Resident Panels

Website

Madison will have a park and open space system that preserves natural areas while offering recreational opportunities and gathering places.

Interagency Staff

Community Meetings

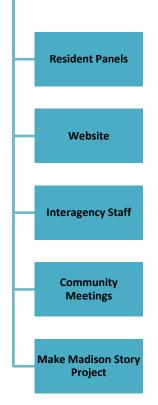
Make Madison Story Project

FEEDBACK SUMMARY:

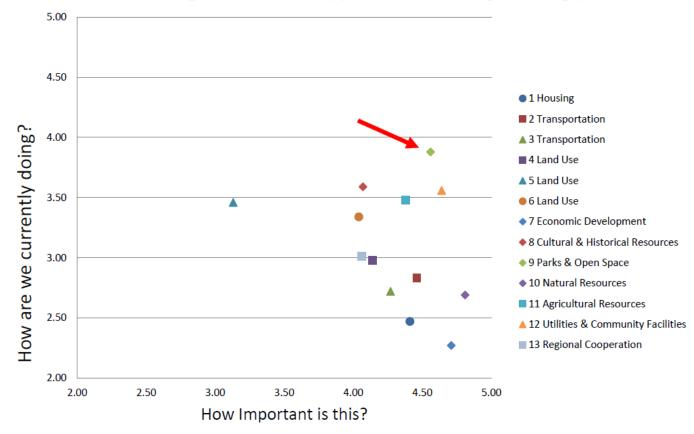
- •Many people love the parks
- •There are many parks but people want more activities, programming, and (more & better) facilities in them
- •There is too much lakeshore development; we should work to provide more public access to the lakes



Imagine Madison



Madison will have a park and open space system that preserves natural areas while offering recreational opportunities and gathering places.







Engagement Summary To Date

23,300+ engagaged in Phase I



Email Updates **4,888 participants**



Focus Group Discussions ~250 participants



Website Subscribers & POSP Website Views **7,337 participants**



Comment Cards
900 participants



Community Visioning Sessions

120 participants



Theme Specific Events ~130 participants



Surveys

1,608 participants



SOPARC 638 entries



NRT Discussions

150 participants



Social Media

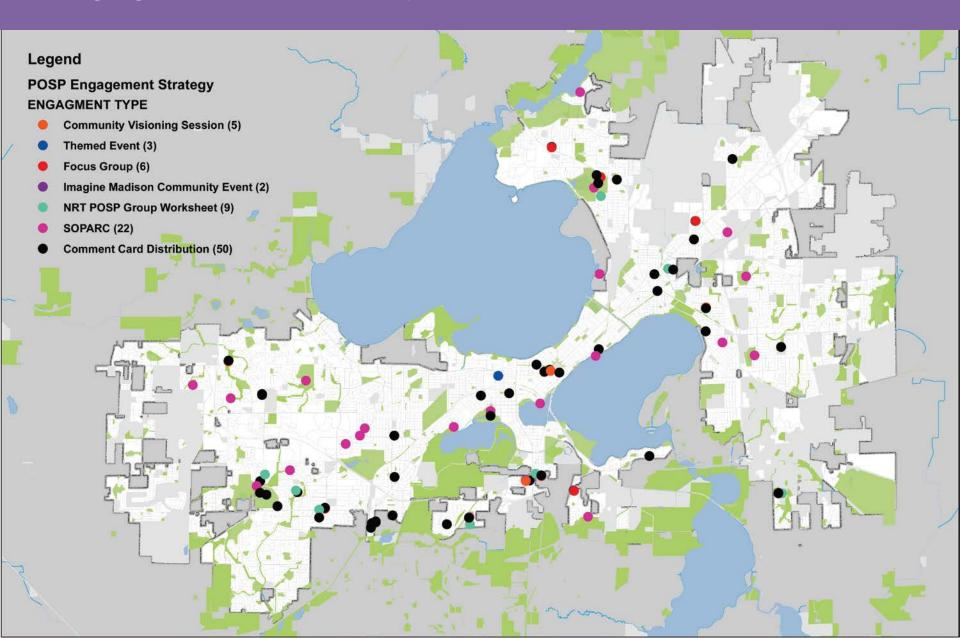
8,302 followers

Engagement Summary To Date

Comparative participation in Comprehensive Plans

City	Participants	Population	%	Madison Equivalency
Austin	17,843	887,061	2%	4,890
Nashville	17,384	634,512	2.7%	6,661
Portland	17,000	612,206	2.8%	6,751
Oklahoma City	20,000	610,672	3.3%	7,962

Engagement Summary to Date



Next Steps

2018 January

December

November

September

August

July

June

May

April

March

February

2017 January

December

November

October

September

2016 August

Phase III Plan Approval

Phase II Plan Development

Theme Specific Event #3: Connecting Kids to Nature

Theme Specific Event #2: Parks & Climate Chage

Theme Specific Event #1: Parks for the Future

Focus Group Discussion - Northside Senior Coalition

Focus Group Discussion - Meadowood Neighborhood Center

Focus Group Discussion - East Madison Community Center

Focus Group Discussion - Badger Rock Neighborhood Center

Focus Group Discussion - Kennedy Heights Community Center

Community Visioning Session #5

Focus Group Discussion - Madison Senior Center

Neighborhood Resource Team (NRT) Discussions Begin

Community Visioning Session #4

Community Visioning Session #3

Community Visioning Session #2

Community Visioning Session #1

Community Survey Issued

Imagine Madison Commuity Meeting #2

Imagine Madison Commuity Meeting #1

Recreation League Survey Issued

RecTrack Review of Facility Use

Comment Cards Distributed at Librairies and Neighborhood Centers

System for Observing Play and Recreation in Parks Begins

Phase I
Data Gathering &
Public
Engagement

Next Steps – Plan Development and Approvals

- Parks Long Range Planning Subcommittee Guides Plan Development
 - Recommends approval of Plan to the Board of Parks Commissioners
- Board of Park Commissioners, refers to Common Council, which refers to:
 - BPW
 - Plan Commission
 - Board of Park Commissioners
- Final Adoption at Council to be adopted in 2018

Questions?

