


# **CERTIFIED SURVEY MAP NO.**OF LOTS 1, 2, 3, 4, 5, 6, 13, 14, 15, 16, 17, AND 18 OF BLOCK 14

CONSOLIDATION AND REDIVISION OF LOTS 1, 2, 3, 4, 5, 6, 13, 14, 15, 16, 17, AND 18 OF BLOCK 145, LOTS 1, 2, 3, 4, 5, 6, 7, 8, AND 9, PARTS OF LOTS 10, 11, 12, 13, 14, 15, 16, 17, AND 18 OF BLOCK 146, OF PRITCHETTE PLAT OF MADISON - ALSO KNOWN AS, PLAT OF MADISON THE CAPITAL OF WISCONSIN, RECORDED OCTOBER 10, 1839 IN VOLUME A, PAGE 3 BOOK OF PLATS, AND PART OF VACATED RAILROAD STREET RECORDED AS DOCUMENT NO. 2071015, ALL BEING A PART OF GOVERNMENT LOT 5, LOCATED IN THE NORTHWEST QUARTER OF THE SOUTHEAST QUARTER OF SECTION 13, TOWN 7 NORTH, RANGE 9 EAST, CITY OF MADISON, DANE COUNTY, WISCONSIN



CONSOLIDATION AND REDIVISION OF LOTS 1, 2, 3, 4, 5, 6, 13, 14, 15, 16, 17, AND 18 OF BLOCK 145, LOTS 1, 2, 3, 4, 5, 6, 7, 8, AND 9, PARTS OF LOTS 10, 11, 12, 13, 14, 15, 16, 17, AND 18 OF BLOCK 146, OF PRITCHETTE PLAT OF MADISON - ALSO KNOWN AS, PLAT OF MADISON THE CAPITAL OF WISCONSIN, RECORDED OCTOBER 10, 1839 IN VOLUME A, PAGE 3 BOOK OF PLATS, AND PART OF VACATED RAILROAD STREET RECORDED AS DOCUMENT NO. 2071015, ALL BEING A PART OF GOVERNMENT LOT 5, LOCATED IN THE NORTHWEST QUARTER OF THE SOUTHEAST QUARTER OF SECTION 13, TOWN 7 NORTH, RANGE 9 EAST, CITY OF MADISON, DANE COUNTY, WISCONSIN

#### NOTES RELATED TO CREATION OF 12' PUBLIC EASEMENT FOR DRAINAGE PURPOSES

- A. ALL LOTS WITHIN THIS CERTIFIED SURVEY ARE SUBJECT TO PUBLIC EASEMENTS FOR DRAINAGE PURPOSES WHICH SHALL BE A MINIMUM OF 6-FEET IN WIDTH MEASURED FROM THE PROPERTY LINE TO THE INTERIOR OF EACH LOT EXCEPT THAT THE EASEMENTS SHALL BE 12-FEET IN WIDTH ON THE PERIMETER OF THE CERTIFIED SURVEY. FOR PURPOSES OF TWO (2) OR MORE LOTS COMBINED FOR A SINGLE DEVELOPMENT SITE, OR WHERE TWO (2) OR MORE LOTS HAVE A SHARED DRIVEWAY AGREEMENT, THE PUBLIC EASEMENT FOR DRAINAGE PURPOSES SHALL BE A MINIMUM OF SIX (6) FEET IN WIDTH AND SHALL BE MEASURED ONLY FROM THE EXTERIOR PROPERTY LINES OF THE COMBINED LOTS THAT CREATE A SINGLE DEVELOPMENT SITE, OR HAVE A SHARED DRIVEWAY AGREEMENT, EXCEPT THAT THE EASEMENT SHALL BE TWELVE (12) FEET IN WIDTH ALONG THE PERIMETER OF THE CERTIFIED SURVEY. EASEMENTS SHALL NOT BE REQUIRED ON PROPERTY LINES SHARED WITH GREENWAYS OR PUBLIC STREETS. NO BUILDINGS, DRIVEWAYS, OR RETAINING WALLS SHALL BE PLACED IN ANY EASEMENT FOR DRAINAGE PURPOSES. FENCES MAY BE PLACED IN THE EASEMENT ONLY IF THEY DO NOT IMPEDE THE ANTICIPATED FLOW OF WATER.
- B. NOTE: IN THE EVENT OF A CITY OF MADISON PLAN COMMISSION AND/OR COMMON COUNCIL APPROVED REDIVISION OF A PREVIOUSLY SUBDIVIDED PROPERTY, THE UNDERLYING PUBLIC EASEMENTS FOR DRAINAGE PURPOSES ARE RELEASED AND REPLACED BY THOSE REQUIRED AND CREATED BY THE CURRENT APPROVED SUBDIVISION.
- C. ALL LOTS CREATED BY THIS CERTIFIED SURVEY MAP ARE INDIVIDUALLY RESPONSIBLE FOR COMPLIANCE WITH CHAPTER 37 OF THE MADISON GENERAL ORDINANCES IN REGARD TO STORM WATER MANAGEMENT AT THE TIME THEY DEVELOP.

#### SECTION LINE DETAIL

11: 07am

2017 -

20,

Feb

Plotted:

Jule

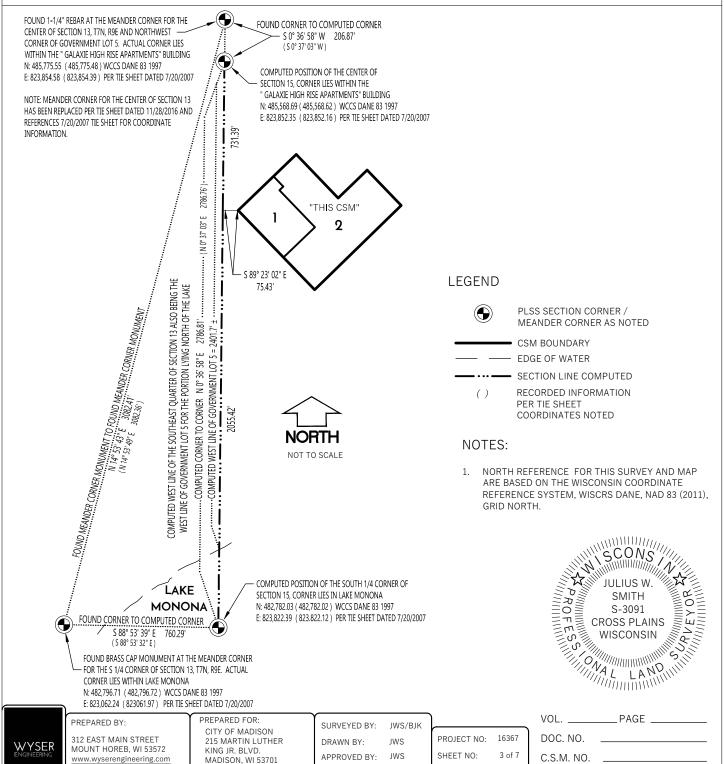
User:

CSM 3 OF 7

Layout:

W:\2016\160367\_MG&E - 211 S Livingston\dwg\160367\_211 LIVIGINSTON CSM.dwg

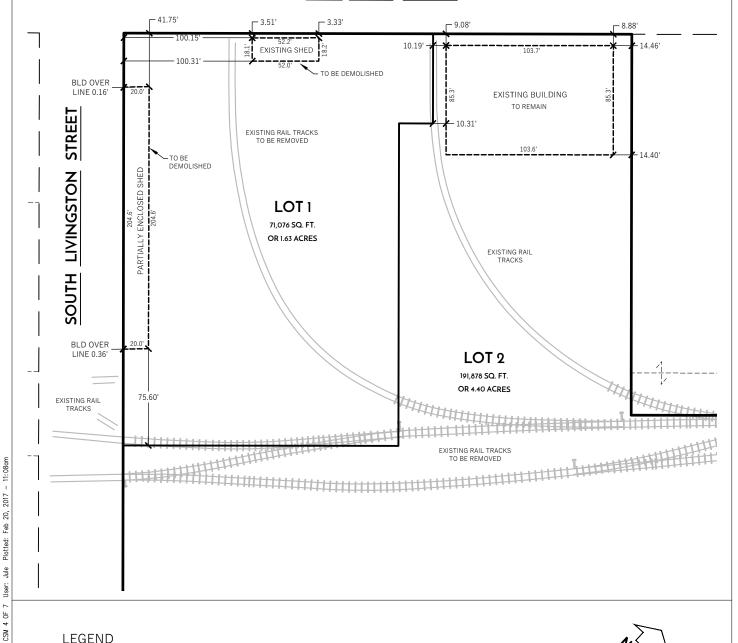
Ë.



CONSOLIDATION AND REDIVISION OF LOTS 1, 2, 3, 4, 5, 6, 13, 14, 15, 16, 17, AND 18 OF BLOCK 145, LOTS 1, 2, 3, 4, 5, 6, 7, 8, AND 9, PARTS OF LOTS 10, 11, 12, 13, 14, 15, 16, 17, AND 18 OF BLOCK 146, OF PRITCHETTE PLAT OF MADISON - ALSO KNOWN AS, PLAT OF MADISON THE CAPITAL OF WISCONSIN, RECORDED OCTOBER 10, 1839 IN VOLUME A, PAGE 3 BOOK OF PLATS, AND PART OF VACATED RAILROAD STREET RECORDED AS DOCUMENT NO. 2071015, ALL BEING A PART OF GOVERNMENT LOT 5, LOCATED IN THE NORTHWEST QUARTER OF THE SOUTHEAST QUARTER OF SECTION 13, TOWN 7 NORTH, RANGE 9 EAST, CITY OF MADISON, DANE COUNTY, WISCONSIN

EXISTING BUILDING DETAIL

# EAST MAIN STREET

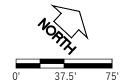




Layout: (

File: W:\2016\160367\_MG&E - 211 S Livingston\dwg\160367\_211 LIVIGINSTON CSM.dwg

**CSM BOUNDARY** RIGHT-OF-WAY LINE ---- PLATTED LINE - - EXISTING BUIDING







PREPARED BY:

312 EAST MAIN STREET MOUNT HOREB, WI 53572 www.wyserengineering.com PREPARED FOR: CITY OF MADISON 215 MARTIN LUTHER KING JR. BLVD. MADISON, WI 53701

SURVEYED BY: JWS/BJK DRAWN BY: JWS APPROVED BY: IWS

PROJECT NO: 16367 SHEET NO: 4 of 7

VOL. \_ DOC. NO. C.S.M. NO.

# CERTIFIED SURVEY MAP NO.

CONSOLIDATION AND REDIVISION OF LOTS 1, 2, 3, 4, 5, 6, 13, 14, 15, 16, 17, AND 18 OF BLOCK 145, LOTS 1, 2, 3, 4, 5, 6, 7, 8, AND 9, PARTS OF LOTS 10, 11, 12, 13, 14, 15, 16, 17, AND 18 OF BLOCK 146, OF PRITCHETTE PLAT OF MADISON - ALSO KNOWN AS, PLAT OF MADISON THE CAPITAL OF WISCONSIN, RECORDED OCTOBER 10, 1839 IN VOLUME A, PAGE 3 BOOK OF PLATS, AND PART OF VACATED RAILROAD STREET RECORDED AS DOCUMENT NO. 2071015, ALL BEING A PART OF GOVERNMENT LOT 5, LOCATED IN THE NORTHWEST QUARTER OF THE SOUTHEAST QUARTER OF SECTION 13, TOWN 7 NORTH, RANGE 9 EAST, CITY OF MADISON, DANE COUNTY, WISCONSIN

#### OTHER MATTERS OF TITLE NON-TRACEARLE ON SURVEY THAT AFFECT THIS PARCEL

INDENTURE OF MORTGAGE AND DEED OF TRUST EXECUTED BY MADISON GAS AND ELECTRIC COMPANY TO US BANK NATIONAL ASSOCIATION FORMERLY KNOWN AS FIRST WISCONSIN TRUST COMPANY, AS TRUSTEE SECURING FIRST MORTGAGE BONDS RECORDED FEBRUARY 9, 1946, IN VOLUME 583 OF MORTGAGES, PAGE 1, AS DOCUMENT NO. 718486.

FIRST SUPPLEMENTAL INDENTURE RECORDED FEBRUARY 9, 1946, IN VOLUME 583 OF MORTGAGES, PAGE 197, AS DOCUMENT NO, 718487

SECOND SUPPLEMENTAL INDENTURE RECORDED NOVEMBER 17, 1949, IN VOLUME 667 OF MORTGAGES, PAGE 479, AS DOCUMENT NO. 789266.

THIRD SUPPLEMENTAL INDENTURE RECORDED OCTOBER 15, 1958, IN VOLUME 904 OF MORTGAGES, PAGE 1, AS DOCUMENT NO. 967499.

FOURTH SUPPLEMENTAL INDENTURE RECORDED MAY 3, 1961, IN VOLUME 975 OF MORTGAGES, PAGE 1, AS DOCUMENT NO. 1023852.

FIFTH SUPPLEMENTAL INDENTURE RECORDED JULY 1, 1966, IN VOLUME 1154 OF MORTGAGES, PAGE 1, AS DOCUMENT NO. 1164476.

SIXTH SUPPLEMENTAL INDENTURE RECORDED JULY 3, 1969, IN VOLUME 118 OF RECORDS, PAGE 1, AS DOCUMENT NO. 1245047.

SEVENTH SUPPLEMENTAL INDENTURE RECORDED JANUARY 15, 1971, IN VOLUME 223 OF RECORDS, PAGE 213, AS DOCUMENT NO. 1281196.

EIGHTH SUPPLEMENTAL INDENTURE RECORDED MAY 3, 1974, IN VOLUME 509 OF RECORDS, PAGE 797, AS DOCUMENT NO. 1396306.

NINTH SUPPLEMENTAL INDENTURE RECORDED NOVEMBER 17, 1975, IN VOLUME 630 OF RECORDS, PAGE 613, AS DOCUMENT NO. 1449854.

TENTH SUPPLEMENTAL INDENTURE RECORDED NOVEMBER 16, 1976, IN VOLUME 747 OF RECORDS, PAGE 398, AS DOCUMENT NO. 1495584.

ELEVENTH SUPPLEMENTAL INDENTURE RECORDED DECEMBER 20, 1982, IN VOLUME 4073 OF RECORDS, PAGE 45, AS DOCUMENT NO. 1762190.

TWELFTH SUPPLEMENTAL INDENTURE RECORDED NOVEMBER 18, 1986, IN VOLUME 9104 OF RECORDS, PAGE 22, AS DOCUMENT NO. 1978564.

THIRTEENTH SUPPLEMENTAL INDENTURE RECORDED OCTOBER 14, 1988. IN VOLUME 120075 OF RECORDS, PAGE 21, AS DOCUMENT NO. 2109068.

FOURTEENTH SUPPLEMENTAL INDENTURE RECORDED APRIL 20, 1992, IN VOLUME 18599 OF RECORDS, PAGE 56, AS DOCUMENT NO. 2344640.

FIFTEENTH SUPPLEMENTAL INDENTURE RECORDED APRIL 27, 1992. IN VOLUME 18670 OF RECORDS, PAGE 36, AS DOCUMENT NO. 2346772.

SIXTEENTH SUPPLEMENTAL INDENTURE RECORDED OCTOBER 23, 1992, IN VOLUME 20631 OF RECORDS, PAGE 39, AS DOCUMENT NO. 2405629.

SEVENTEENTH SUPPLEMENTAL INDENTURE RECORDED FEBRUARY 23, 1993, IN VOLUME 21811 OF RECORDS, PAGE 70, AS DOCUMENT NO. 2441501.

PARTIAL RELEASE RECORDED AS DOCUMENT NO. 3282852.

### LEGAL DESCRIPTION

AS FURNISHED BY FIRST AMERICAN TITLE COMPANY COMMITMENT NO. NCS-829302-MAD

PARCEL THREE OF SPECIAL WARRANTY DEED NUMBER 717275 RECORDED ON AUGUST 26, 1965 IN VOLUME 805, PAGES 287-289, AS DOCUMENT NO. 1140482 ALL THAT PART OF BLOCK ONE HUNDRED FORTY-SIX (146) OF THE ORIGINAL PLAT OF THE CITY OF MADISON, WISCONSIN IN THE SOUTH HALF OF SECTION THIRTEEN (13), TOWNSHIP SEVEN (7) NORTH, RANGE NINE (9) EAST, MORE FULLY DESCRIBED AS FOLLOWS:


BEGINNING AT THE WESTERLY CORNER OF SAID BLOCK ONE HUNDRED FORTY-SIX (146); THENCE ALONG THE SOUTHEASTERLY SIDE OF RAILROAD STREET AT AN ASSUMED BEARING OF NORTH FORTY-FIVE DEGREES, ZERO ZERO MINUTES (45° 00') EAST, FIVE HUNDRED NINETY—FIVE AND EIGHT-TENTHS (595.8) FEET; THENCE SOUTH FORTY—FOUR DEGREES, FIFTY—NINE MINUTES (44° 59') EAST ALONG THE SOUTHWESTERLY SIDE OF SOUTH PATTERSON STREET, ONE HUNDRED NINETY-FOUR AND NINE-TENTHS (194.9) FEET TO A POINT FORTY—FOUR (44) FEET NORTHWESTERLY OF, AS MEASURED AT RIGHT ANGLES FROM, THE CENTER LINE OF THE SOUTH-BOUND OR MOST SOUTHEASTERLY MAIN TRACK OF TWO MAIN TRACKS OF THE CHICAGO AND NORTH WESTERN RAILWAY COMPANY AS NOW LOCATED AND ESTABLISHED; THENCE SOUTH FORTY—FOUR DEGREES, FORTY MINUTES (44° 40') WEST AND PARALLEL TO SAID TRACK, FIVE HUNDRED NINETY-SIX AND ZERO—TENTHS (596.0) FEET; THENCE NORTH FORTY—FOUR DEGREES, FIFTY—FIVE MINUTES (44° 55') WEST, ALONG THE NORTHEASTERLY SIDE OF SOUTH LIVINGSTON STREET, ONE HUNDRED NINETY-EIGHT AND FOUR-TENTHS (198.4) FEET TO THE POINT OF BEGINNING.

ALSO, LOTS ONE (1), TWO (2), THREE (3), FOUR (4), FIVE (5), SIX (6), THIRTEEN (13), FOURTEEN (14), FIFTEEN (15), SIXTEEN (16), SEVENTEEN (17) AND EIGHTEEN (18), BLOCK ONE HUNDRED FORTY-FIVE (145), ORIGINAL PLAT OF THE CITY OF MADISON, IN THE CITY OF MADISON, DANE COUNTY, WISCONSIN.

ALSO, PARCEL 3 IN DEED NO. 86560 RECORDED MAY 2, 1991 IN VOLUME 15808, PAGES 24-26 AS DOCUMENT NO. 225963 PART OF BLOCK 146, ORIGINAL PLAT OF THE CITY OF MADISON, DANE COUNTY, WISCONSIN, TO WIT:
COMMENCING AT THE SOUTH CORNER OF SAID BLOCK 146, AT THE INTERSECTION OF THE NORTHEASTERLY LINE OF SOUTH LIVINGSTON STREET AND THE

NORTHWESTERLY LINE OF EAST WILSON STREET; THENCE NORTH 44°52' 37" WEST, ALONG THE NORTHEASTERLY LINE OF SOUTH LIVINGSTON STREET, 57.63 FEET TO THE POINT OF BEGINNING; THENCE CONTINUING NORTH 44°52'37" WEST, ALONG THE NORTHEASTERLY LINE OF SOUTH LIVINGSTON STREET, 14.00 FEET; THENCE NORTH 44°40' 31" EAST, 594.62 FEET TO A POINT ON THE SOUTHWESTERLY LINE OF SOUTH PATERSON STREET; THENCE SOUTH 44°58'18" EAST ALONG THE SOUTHWESTERLY LINE OF SOUTH PATERSON STREET, 14.00 FEET; THENCE SOUTH 44°40' 31" WEST, 594.65 FEET TO THE POINT OF BEGINNING.

ALSO, THAT PART OF VACATED RAILROAD STREET BETWEEN S. PATTERSON STREET AND S. LIVINGSTON STREET, EXCEPT THE NORTH THIRTY-THREE (33) FEET OF VACATED RAILROAD STREET LYING ADJACENT TO CERTIFIED SURVEY MAP NO. 13986.



**WYSER** 

PREPARED BY:

312 EAST MAIN STREET MOUNT HOREB, WI 53572 www.wyserengineering.com PREPARED FOR: CITY OF MADISC 215 MARTIN LUTHER KING JR. BLVD MADISON, WI 53701

SURVEYED BY: JWS/BJK DRAWN BY: JWS APPROVED BY: IWS

VOL. PAGE \_ DOC. NO. C.S.M. NO.

# CERTIFIED SURVEY MAP NO.

CONSOLIDATION AND REDIVISION OF LOTS 1, 2, 3, 4, 5, 6, 13, 14, 15, 16, 17, AND 18 OF BLOCK 145, LOTS 1, 2, 3, 4, 5, 6, 7, 8, AND 9, PARTS OF LOTS 10, 11, 12, 13, 14, 15, 16, 17, AND 18 OF BLOCK 146, OF PRITCHETTE PLAT OF MADISON - ALSO KNOWN AS, PLAT OF MADISON THE CAPITAL OF WISCONSIN, RECORDED OCTOBER 10, 1839 IN VOLUME A, PAGE 3 BOOK OF PLATS, AND PART OF VACATED RAILROAD STREET RECORDED AS DOCUMENT NO. 2071015, ALL BEING A PART OF GOVERNMENT LOT 5, LOCATED IN THE NORTHWEST QUARTER OF THE SOUTHEAST QUARTER OF SECTION 13, TOWN 7 NORTH, RANGE 9 EAST, CITY OF MADISON, DANE COUNTY, WISCONSIN

#### LEGAL DESCRIPTION

AS SURVEYED FOR THIS CSM

CONSOLIDATION AND REDIVISION OF LOTS 1, 2, 3, 4, 5, 6, 13, 14, 15, 16, 17, AND 18 OF BLOCK 145, LOTS 1, 2, 3, 4, 5, 6, 7, 8, AND 9, PARTS OF LOTS 10, 11, 12, 13, 14, 15, 16, 17, AND 18 OF BLOCK 146, OF PRITCHETTE PLAT OF MADISON - ALSO KNOWN AS, PLAT OF MADISON THE CAPITAL OF WISCONSIN, RECORDED OCTOBER 10, 1839 IN VOLUME A, PAGE 3 BOOK OF PLATS, SAID PORTION OF BLOCK 146 FURTHER DESCRIBED AS THE LANDS CONVEYED AS PARCEL 3 OF DEED NO. 86560, RECORDED MAY 2, 1991 IN VOLUME 15808, PAGES 24-26 AS DOCUMENT NO. 2259630 AND PARCEL THREE OF SPECIAL WARRANTY DEED NUMBER 717275 RECORDED ON AUGUST 26, 1965 IN VOLUME 805, PAGES 287-289, AS DOCUMENT NO. 1140482, ALSO INCLUDING PART OF VACATED RAILROAD STREET RECORDED AS DOCUMENT NO. 2071015, ALL BEING A PART OF GOVERNMENT LOT 5, LOCATED IN THE THEORETICAL NORTHWEST QUARTER OF THE SOUTHEAST QUARTER OF SECTION 13, TOWN 7 NORTH, RANGE 9 EAST, CITY OF MADISON, DANE COUNTY, WISCONSIN

DESCRIBED MORE PARTICULARLY AS FOLLOWS:

COMMENCING AT THE MEANDER CORNER FOR THE SOUTH QUARTER CORNER OF SECTION 13, AFORESAID; THENCE SOUTH 88 DEGREES 53 MINUTES 39 SECONDS EAST ALONG THE SOUTH LINE OF THE SOUTHWEST QUARTER OF SAID SECTION 13, A DISTANCE OF 760.29 FEET TO THE COMPUTED LOCATION OF THE SOUTH QUARTER CORNER OF SAID SECTION 13 LOCATED IN LAKE MONONA; THENCE THENCE ALONG THE WEST LINE OF THE SOUTHEAST QUARTER SAID SECTION 13 AND CONTINUING ALONG THE WEST LINE OF AFORESAID GOVERNMENT LOT 5 NORTH 00 DEGREES 36 MINUTES 58 SECONDS EAST, 2055.42 FEET; THENCE SOUTH 89 DEGREES 23 MINUTES 02 SECONDS EAST TO THE WEST CORNER OF AFORESAID BLOCK 145 OF PRICHETTE PLAT OF MADISON ALSO BEING THE POINT OF BEGINNING:


THENCE ALONG THE NORTHWESTERLY LINE OF SAID BLOCK 145 ALSO BEING THE SOUTHEASTERLY RIGHT-OF-WAY OF EAST MAIN STREET NORTH 46 DEGREES 07 MINUTES 48 SECONDS EAST, 396.82 FEET TO THE NORTHEASTERLY LINE OF LOT 6 OF SAID BLOCK 145 ALSO BEING THE SOUTHWESTERLY LINE OF CERTIFIED SURVEY MAP NUMBER 13986 (CSM 13986); THENCE ALONG SAID NORTHEASTERLY LINE OF LOT 6 AND CONTINUING ALONG LOT 13 SOUTH 43 DEGREES 53 MINUTES 10 SECONDS EAST, 264.49 FEET TO SOUTH CORNER OF SAID CSM 13986 AND THE PREVIOUS NORTHWESTERLY RIGHT-OF-WAY LINE OF RAILROAD STREET NOW VACATED; THENCE SOUTH 43 DEGREES 55 MINUTES 50 SECONDS EAST, 33.00 FEET TO THE PREVIOUS CENTER LINE OF SAID VACATED RAILROAD STREET RIGHT-OF-WAY; THENCE ALONG SAID CENTER LINE RAILROAD STREET NORTH 46 DEGREES 07 MINUTES 58 SECONDS EAST, 198.49 FEET TO THE SOUTHWESTERLY RIGHT-OF-WAY OF SOUTH PATERSON STREET; THENCE ALONG THE SAID RIGHT-OF-WAY OF SOUTH PATERSON STREET SOUTH 43 DEGREES 53 MINUTES 59 SECONDS EAST, 241.52 FEET TO THE NORTHWESTERLY LINE OF THE WISCONSIN DEPARTMENT OF TRANSPORTATION OWNED RIGHT-OF-WAY CURRENTLY LEASED BY WISCONSIN AND SOUTHERN RAILROAD ALSO BEING THE EASTERLY CORNER OF THE AFORESAID LANDS DESCRIBED AS PARCEL 3 OF DEED NO. 86560, RECORDED MAY 2, 1991 IN VOLUME 15808, PAGES 24-26 AS DOCUMENT NO. 2259630; THENCE ALONG THE SAID NORTHWESTERLY LINE OF WISCONSIN DEPARTMENT OF TRANSPORTATION RIGHT-OF-WAY SOUTH 45 DEGREES 46 MINUTES 05 SECONDS WEST, 595.34 FEET OORTH AS DESCRIBED AS PARCEL 3, DOCUMENT NO. 2259630; THENCE ALONG SAID RIGHT-OF-WAY LINE OF SOUTH LIVINGSTON STREET ALSO BEING THE SOUTH CORNER OF THE SAID LANDS DESCRIBED AS PARCEL 3, DOCUMENT NO. 2259630; THENCE ALONG SAID RIGHT-OF-WAY LINE OF SOUTH LIVINGSTON STREET ALSO BEING THE SOUTH CORNER OF THE SAID LANDS DESCRIBED AS PARCEL 3, DOCUMENT NO. 2259630; THENCE ALONG SAID RIGHT-OF-WAY LINE OF SOUTH LIVINGSTON STREET NORTH 43 DEGREES 53 MINUTES 37 SECONDS WEST, 542.79 FEET BACK TO THE POINT OF BEGINNING

SAID PARCEL CONTAINS 262,954 SQUARE FEET OR 6.04 ACRES.

# SURVEYOR'S CERTIFICATE

I, JULIUS W. SMITH, WISCONSIN PROFESSIONAL LAND SURVEYOR S-3091, DO HEREBY CERTIFY THAT BY DIRECTION OF THE CITY OF MADISON, I HAVE SURVEYED, DIVIDED, AND MAPPED THE LANDS DESCRIBED HEREON AND THAT THE MAP IS A CORRECT REPRESENTATION IN ACCORDANCE WITH THE INFORMATION PROVIDED. I FURTHER CERTIFY THAT THIS CERTIFIED SURVEY MAP IS IN FULL COMPLIANCE WITH CHAPTER 236.34 OF THE WISCONSIN STATUTES AND THE SUBDIVISION REGULATIONS OF THE CITY OF MADISON AND DANE COUNTY, WISCONSIN.

JULIUS W. SMITH, S-3091	DATE
WISCONSIN PROFESSIONAL LAND SURVEYOR	



### **OWNER'S CERTIFICATE**

MADISON GAS AND ELECTRIC COMPANY DULY ORGANIZED AND EXISTING UNDER AND BY VIRTUE OF THE LAWS OF THE STATE OF WISCONSIN AS OWNER, DOES HEREBY CERTIFY THAT SAID CORPORATION CAUSED THE LANDS DESCRIBED HEREON TO BE SURVEYED, DIVIDED MAPPED AND DEDICATED AS SHOWN. MADISON GAS AND ELECTRIC COMPANY DOES ALSO CERTIFY THAT THIS CERTIFIED SURVEY MAP IS REQUIRED BY S. 236.34 OF THE WISCONSIN STATE STATUES TO BE SUBMITTED TO THE CITY OF MADISON FOR APPROVAL.

IN WITNESS WHEREOF, TH	E SAID MADISON GAS AND ELE	CTRIC COMPANY HAS CAUSED THESE PRESENTS TO BE SIGNED B
	, ITS PRESIDENT,	
AND COUNTERSIGNED BY		, ITS SECRETARY OR CASHIER,
AT	_ WISCONSIN, AND ITS CORPOR	RATE SEAL TO BE HEREUNTO AFFIXED ON
THIS, DAY OF	, 2017.	
IN THE PRESENCE OF:		
MADISON GAS AND ELECT	RIC COMPANY PRESIDENT	
COLINTERSIGNED:		



PREPARED BY:

312 EAST MAIN STREET MOUNT HOREB, WI 53572 www.wyserengineering.com

SECRETARY OR CASHIER

PREPARED FOR: CITY OF MADISON 215 MARTIN LUTHER KING JR. BLVD. MADISON, WI 53701

SURVEYED BY: JWS/BJK
DRAWN BY: JWS
APPROVED BY: JWS

PROJECT NO: 16367
SHEET NO: 6 of 7

VOL. \_\_\_\_\_\_PAGE \_\_\_\_\_

DOC. NO. \_\_\_\_\_

C.S.M. NO. \_\_\_\_

JWS

SHEET NO:

7 of 7

DRAWN BY:

APPROVED BY: JWS

KING JR. BLVD. MADISON, WI 53701

KRISTI CHLEBOWSKI, REGISTER OF DEEDS

2017 20,

Feb Plotted:

Jule

User:

7 OF 7

CSM

Layout:

CSM.dwg

LIVIGINSTON

211 S Livingston/dwg\160367\_211

160367\_MG&E -

www.wyserengineering.com