



STRUCTURE#: R50EAFF68C PROJECT#: CRS174CDCA-2

DATE: 2/8/2017 | DRAWN BY: CSH





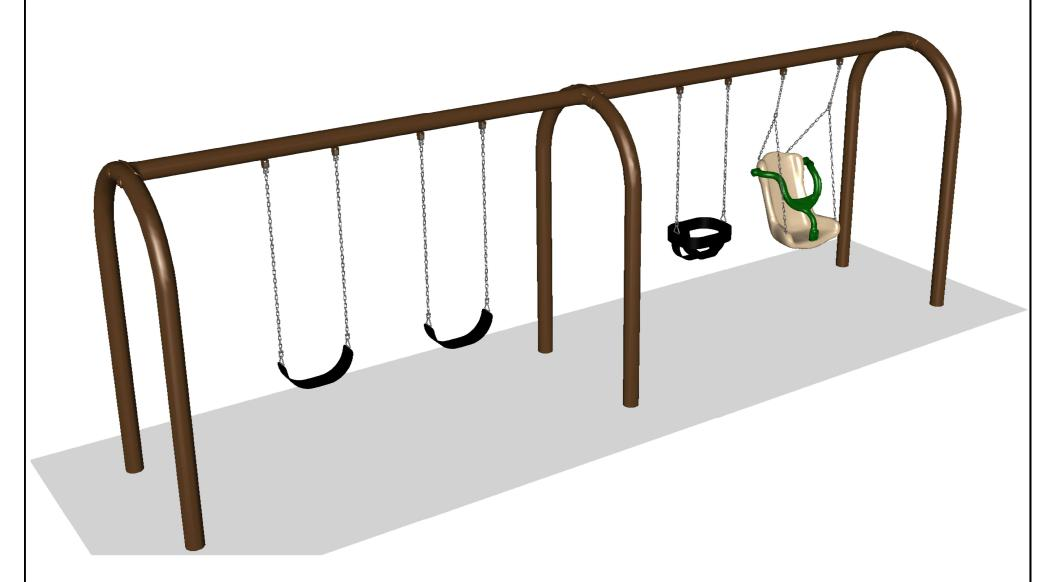


STRUCTURE#: R50EAFF68C PROJECT#: CRS174CDCA-2

DATE: 2/8/2017 | DRAWN BY: CSH







STRUCTURE#: FREPC2120+AB PROJECT#: CRS174CDCA-2

DATE: 2/8/2017 | DRAWN BY: CSH



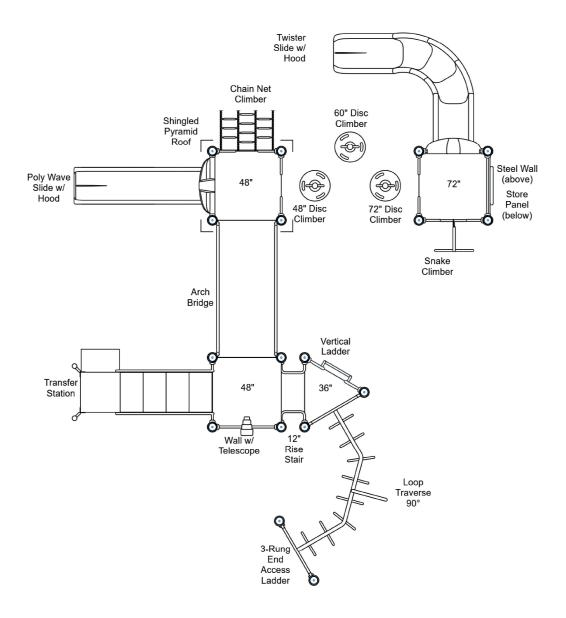
ELEVATED	ACCESSIBLE	RAMP ACCESSIBLE	GROUND	TYPES
7	5/4	0	1/2	1/2



GENERAL NOTES:

This conceptual plan is based on information provided prior to construction. Detailed site information, including the following, should be obtained, evaluated, and utilized in the final project design. Exact site dimensions, topography, existing utilities, soil conditions and drainage solutions.

WARNING: Accessible safety surfacing material is required beneath and around this equipment that has a critical height value (Fall Height) appropriate for the highest accessible part of this equipment. Refer to the CPSC'S Handbook For Public Playground Safety, Section 4: Surfacing.



MIN. USE ZONE: 35' x 42'

STRUCTURE#: R50EAFF68C PROJECT#: CRS174CDCA-2

DATE: 2/8/2017 | DRAWN BY: CSH

PLAYCRAFT REP:





SUNSET PARK TOP VIEW

ADA ACCESSIBILITY GUIDELINE - ADAAG CONFORMANCE

ELEVATED	ACCESSIBLE	RAMP ACCESSIBLE	GROUND	TYPES
0	0/0	0	4/0	1/0

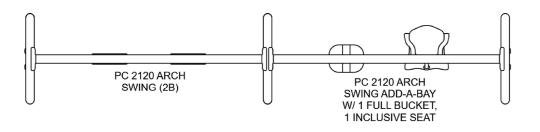


FOR KIDS AGES 5-12

GENERAL NOTES:

This conceptual plan is based on information provided prior to construction. Detailed site information, including the following, should be obtained, evaluated, and utilized in the final project design. Exact site dimensions, topography, existing utilities, soil conditions and drainage solutions.

WARNING: Accessible safety surfacing material is required beneath and around this equipment that has a critical height value (Fall Height) appropriate for the highest accessible part of this equipment. Refer to the CPSC'S Handbook For Public Playground Safety, Section 4: Surfacing.



STRUCTURE#: FREPC2120+AB PROJECT#: CRS174CDCA-2

DATE: 2/8/2017 | DRAWN BY: CSH MIN. USE ZONE: 36' x 30'

PLAYCRAFT REP:



