

**EXTENDING OUR HISTORY - EMBRACING OUR FUTURE** 

# **AGENDA**

Big Picture

More Detail

**Technical Specifications** 



- Schedule

- Process & Engagement

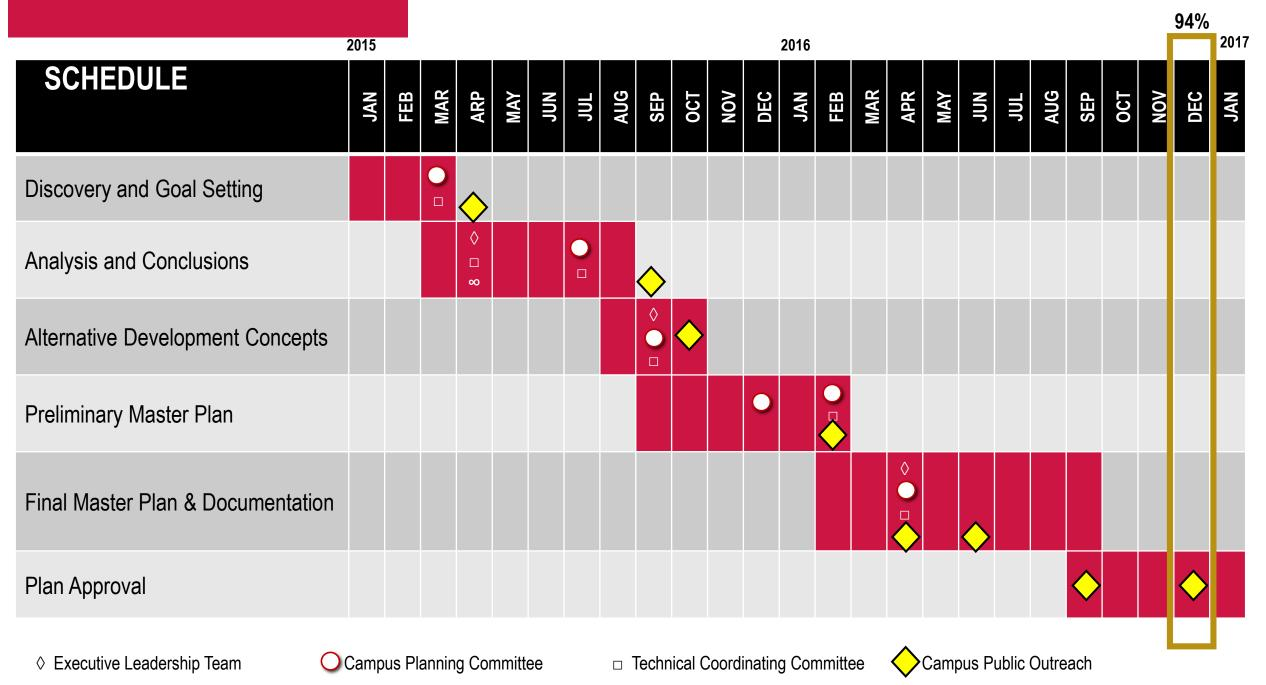
- Transportation Context

- Transportation Recommendations

- Draft Approval Schedule



# **SCHEDULE**





# **PROCESS & ENGAGEMENT**

# **ENGAGEMENT & OUTREACH SUMMARY**

- Executive Leadership Team
  - Natalie Erdman
- Campus Planning Committee Invited Guests
  - Katherine Cornwell
  - Heather Stouder, Matt Tucker, Tim Parks, John Strange, Chris Petykowski
- Technical Coordinating Committee
  - Administrative Work Group
  - Utilities Master Plan Work Group
  - Landscape Master Plan Work Group
  - Green Infrastructure & Stormwater Management Master Plan Work Group
  - Transportation Master Plan Work Group
    - David Dryer
    - David Trowbridge
    - Ben Zellers
    - Yang Tao (originally Scott Langer)
    - Kate Christopherson
    - Drew Beck

# **ENGAGEMENT & OUTREACH SUMMARY**

#### TRANSPORTATION FOCUSED MEETINGS

_	Technical Coordinating (	Committee-Transportation	April 28, 2015
---	--------------------------	--------------------------	----------------

City of Madison Traffic Engineering Stakeholder Meeting:
 April 29, 2015

Madison Area Transportation Planning Board Stakeholder Meeting:
 April 29, 2015

Technical Coordinating Committee-Transportation
 July 30, 2015

City of Madison Transportation Engineering Meeting:
 September 10, 2015

Technical Coordinating Committee-Transportation
 September 16, 2015

City of Madison PBMVC Presentation
 November 24, 2015

Technical Coordinating Committee-Transportation
 December 9, 2015

Technical Coordinating Committee-Transportation
 February 24, 2016

City of Madison Traffic Engineering Stakeholder Meeting:
 March 16, 2016

City of Madison Mayor Meeting #1
 March 31, 2016

Downtown Madison Inc. (DMI) Parking & Transportation Committee

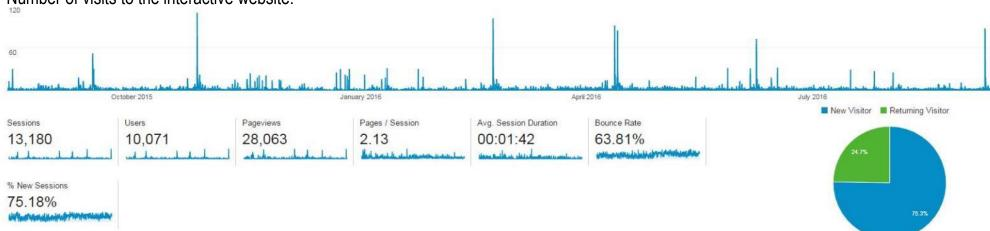
City of Madison Mayor Meeting #2
 August 31, 2016

City of Madison LRTPC & TPC Presentation
 December 14, 2016

July 8, 2016

# **ENGAGEMENT & OUTREACH SUMMARY**

- Number of meetings: +250
- Number of monthly newsletters: 18
- Over **10,000** individual website users and over **28,000** page views
- Number of meetings to various groups:
  - Campus Organizations, Departments, and/or Divisions:122
  - Neighborhood Associations: 20
  - City of Madison/Community Organizations: 23
  - Open Houses: 12
  - Project Teams (Consultants and FP&M): 75
  - Number of visits to the interactive website:





QR code for the location of the Executive Summary document

## 2015 CAMPUS MASTER PLAN UPDATE

# WISCONSIN UNIVERSITY OF WISCONSIN-MADISON

## "Extending Our History & Embracing Our Future"

#### Focus Areas:

- 1. Develop our first ever comprehensive Landscape Master Plan.
- 2. Develop and expand our Stormwater Management/Green Infrastructure Plan.
- 3. Update the 2005 Campus Master Plan for building capacity on the main campus.
- 4. Update the 2005 Utilities Master Plan.
- 5. Update the 2005 Long Range Transportation Plan.

#### Goals:

- 1. Support the university's mission in accordance with the Wisconsin Idea and our land grant heritage.
- 2. Sustainably manage our physical, financial and cultural resources for future generations.
- Preserve and celebrate our natural lakeside setting and historic resources.
- 4. Make travel on campus easy for all users.
- 5. Revitalize, expand and connect our memorable outdoor spaces.
- 6. Be good neighbors in maintaining a high quality of life for everyone.



# TRANSPORTATION CONTEXT

### **LEGEND**



#### BICYCLE IMPROVEMENTS

- 1. Campus Dr. Path
- 2. Extension of Southwest Path ("Missing Link")
- 3. Bicycle Lanes on Walnut St. south of Observatory Drive
- 4. Bicycle Lanes, Traffic Calming on Highland Ave.
- 5. Bicycle Lanes on Observatory Dr.
- 6. Bicycle Lanes on University Bay Dr.
- 7. Bicycle Lanes on Randall Ave.
- 8. Bicycle Signal Added

#### PEDESTRIAN IMPROVEMENTS

- East Campus Mall
- 2. Signal and Crosswalk on University Ave. at MSC/WID
- 3. Signal and Crosswalk on University Ave. at East Campus Mall
- 4. Signal and Crosswalk on Johnson St. at Orchard St.
- Traffic Calming and Streetscape Improvements on University Ave. and Johnson St.
- 6. Pedestrian Priority Streetscape on Observatory Dr.
- 7. Sidewalk on east side of Highland Ave. between Campus Dr. and Observatory Dr.



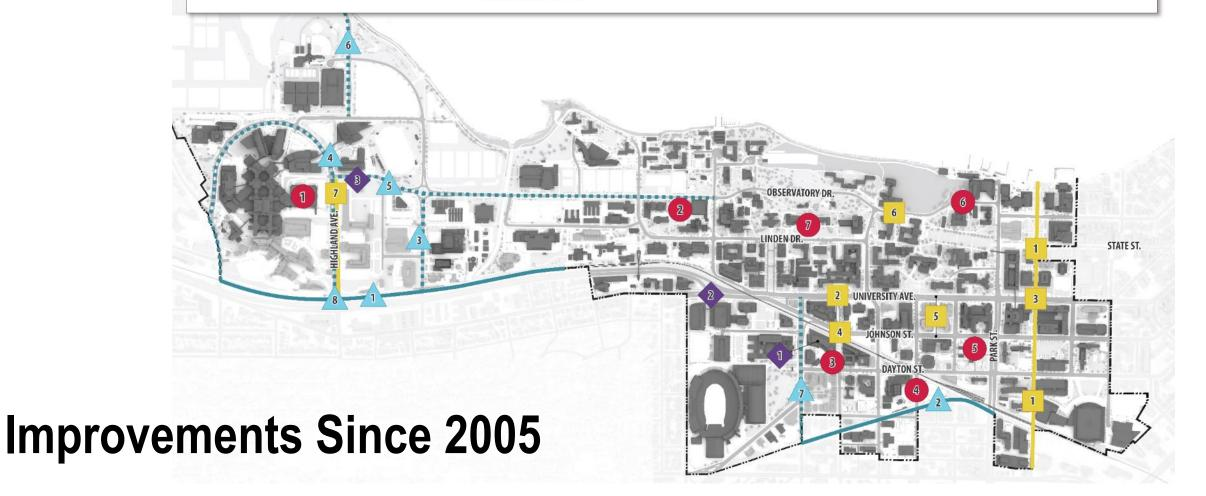
#### **ROADWAY IMPROVEMENTS**

- Vacation of Johnson St.
  (Randall Ave. to Campus Dr.)
- Reconfiguration of Intersection of University Ave. and Campus Dr.
- 3. Extension of Observatory Dr.

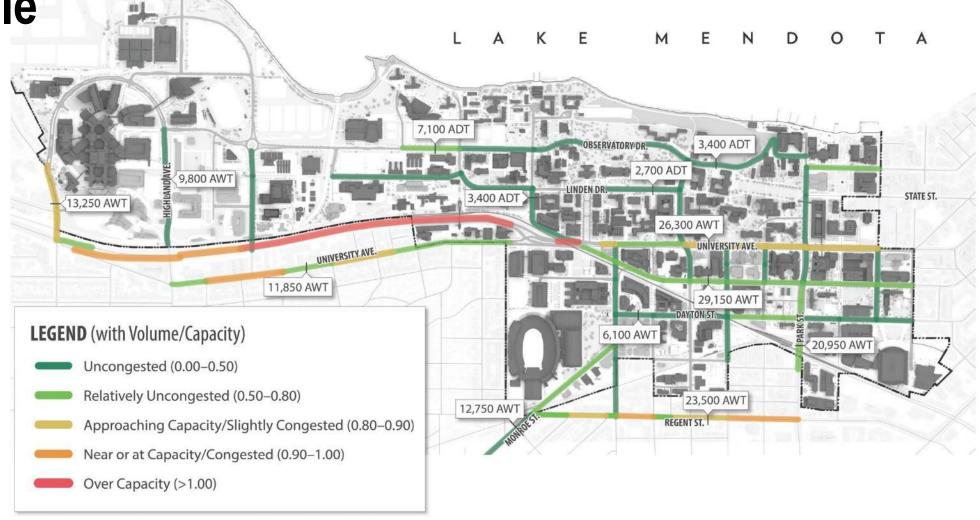


#### PARKING IMPROVEMENTS

- 1. CSC Visitor Ramp (Lot 75) Expansion
- 2. Steenbock Ramp (Lot 36) Expansion
- 3. Union South Ramp (Lot 80)
- 4. Two Surface Parking Lots Added (Lots 33 and 45)
- 5. Surface Parking Lot Added (Lot 61)
- 6. Parking Added Under School of Education Green Roof (Lot 10)
- 7. Parking Added Under the School of Human Ecology (Lot 27)

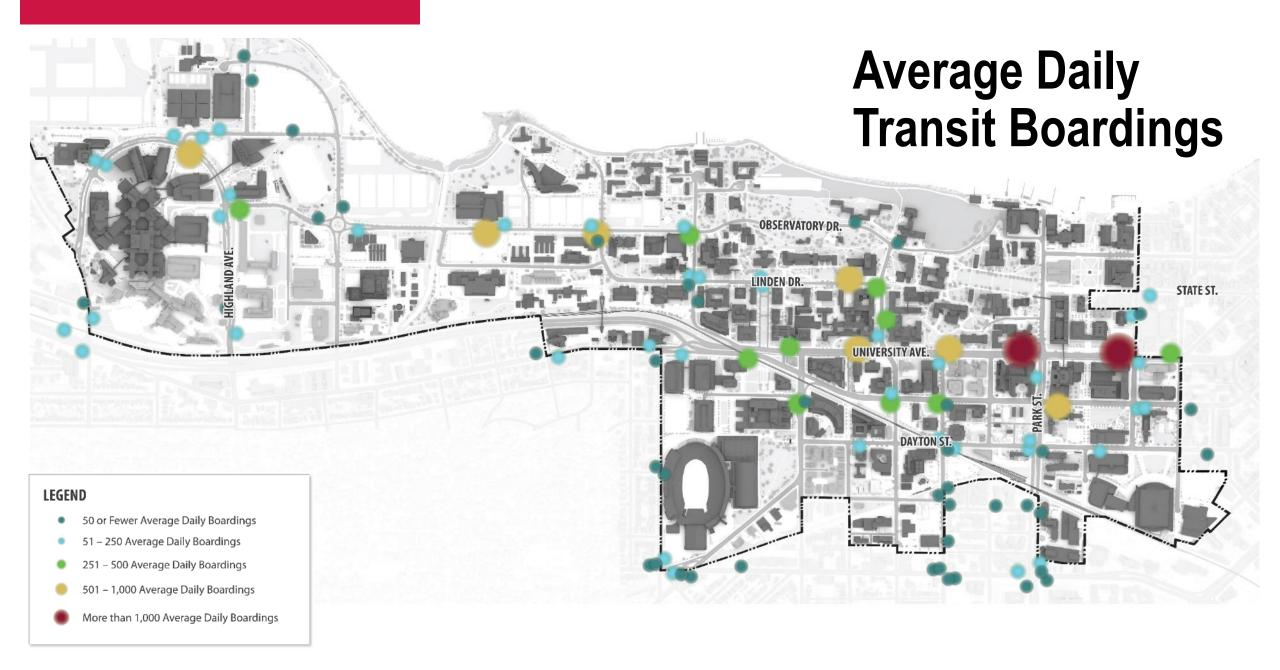


Motor Vehicle Traffic and Congestion



ADT and AWT. Based on campus counts and 2015 City of Madison traffic data.

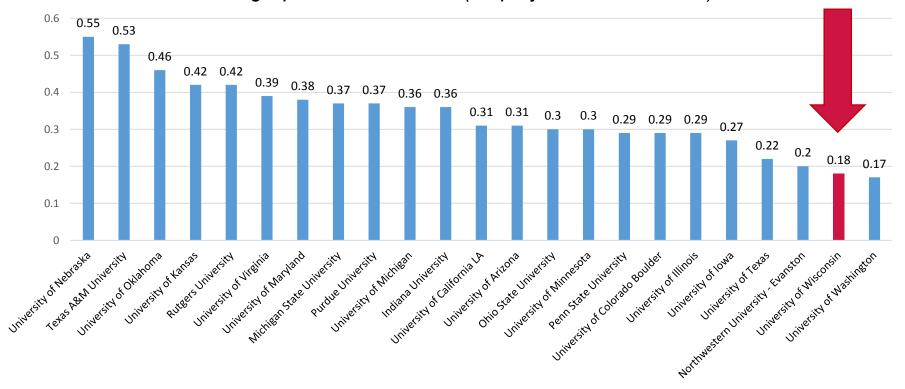
Figure 2-3 Motor Vehicle Traffic and Congestion on Campus



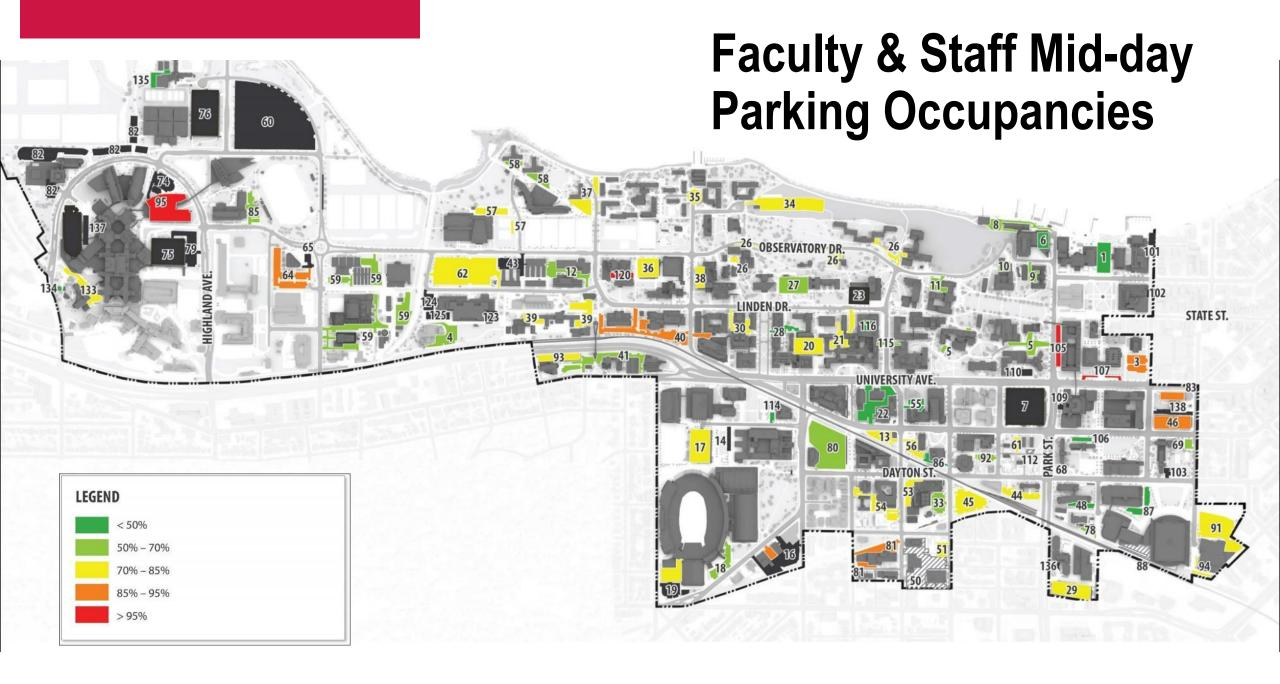
## MINIMAL PARKING TO MEET NEEDS

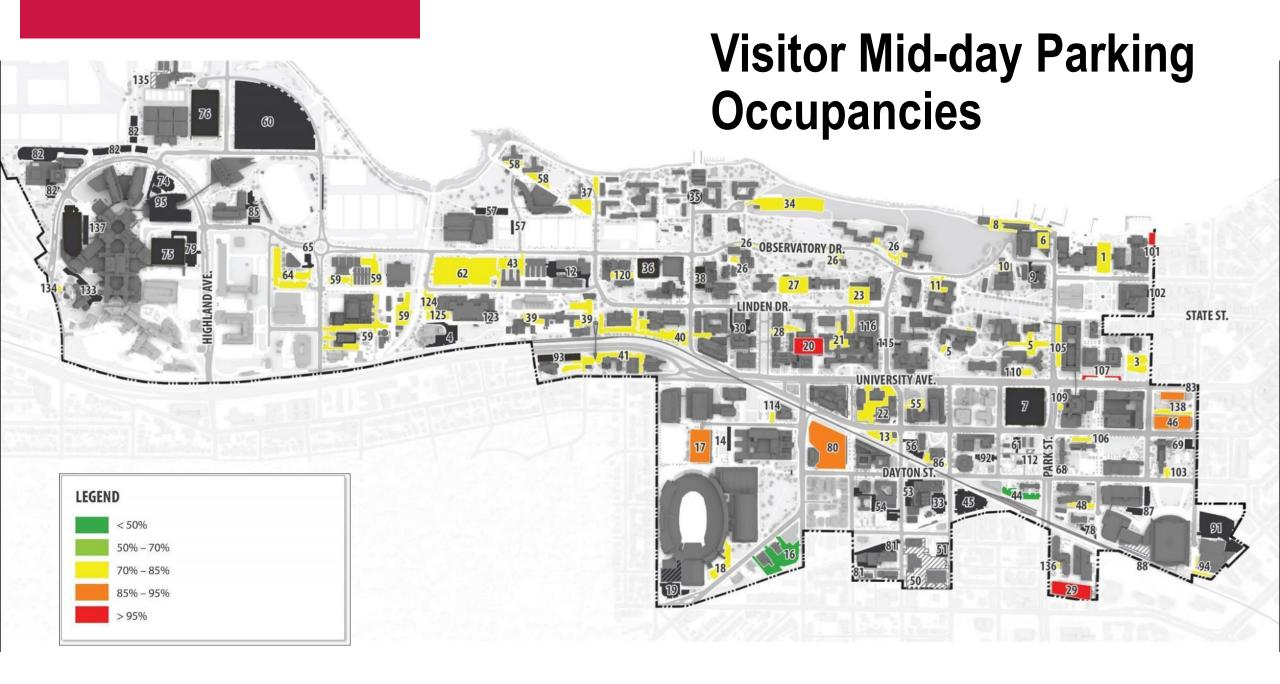
## **Selected Big Ten and Peer Universities**

Parking Spaces Per Person (employees and students)











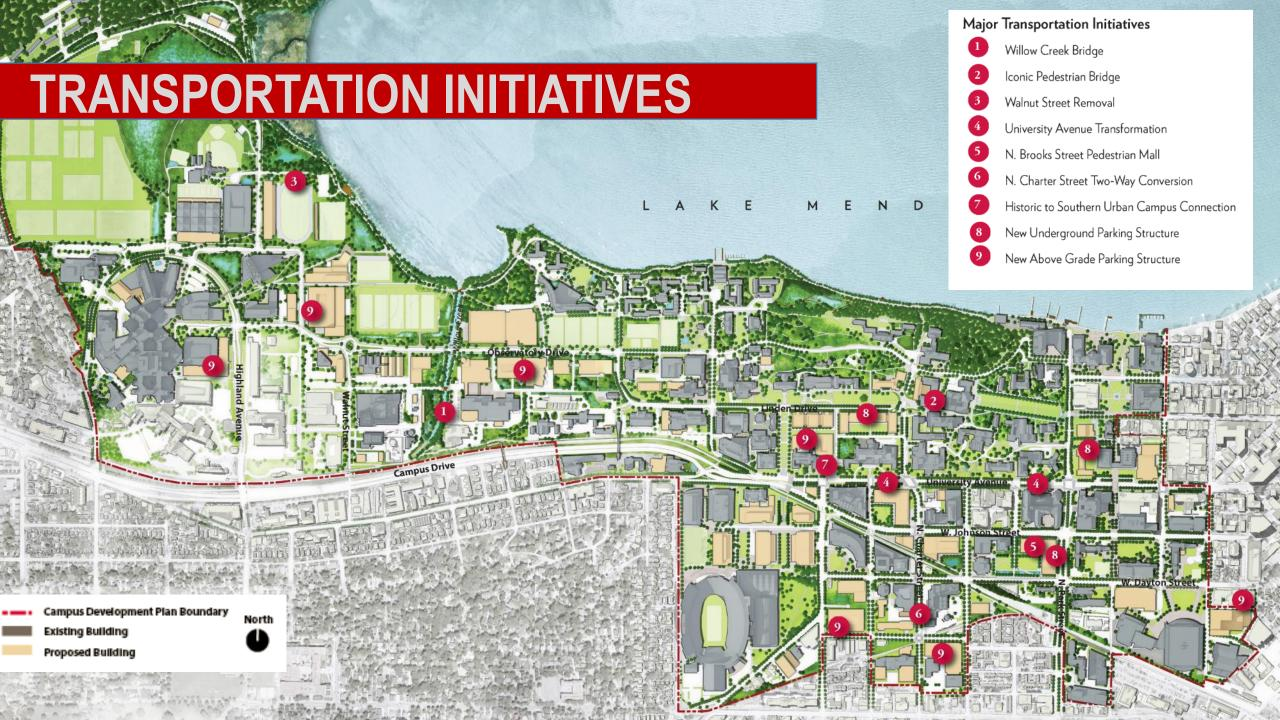
# TRANSPORTATION RECOMMENDATIONS

# **Transportation Recommendations**

- Leader in the nation for those coming to campus via transit, walking, biking
- Better connect existing regional and campus bike paths
- New pedestrian connections, especially around
  N. Charter Street and Linden Drive
- Critical intersection improvements along University, N. Park St., and N. Charter St.
- Conversion of major existing surface parking lots to above or below ground parking structures to free up land for building & open space development
- Opportunities for new visitor parking (~2,000)

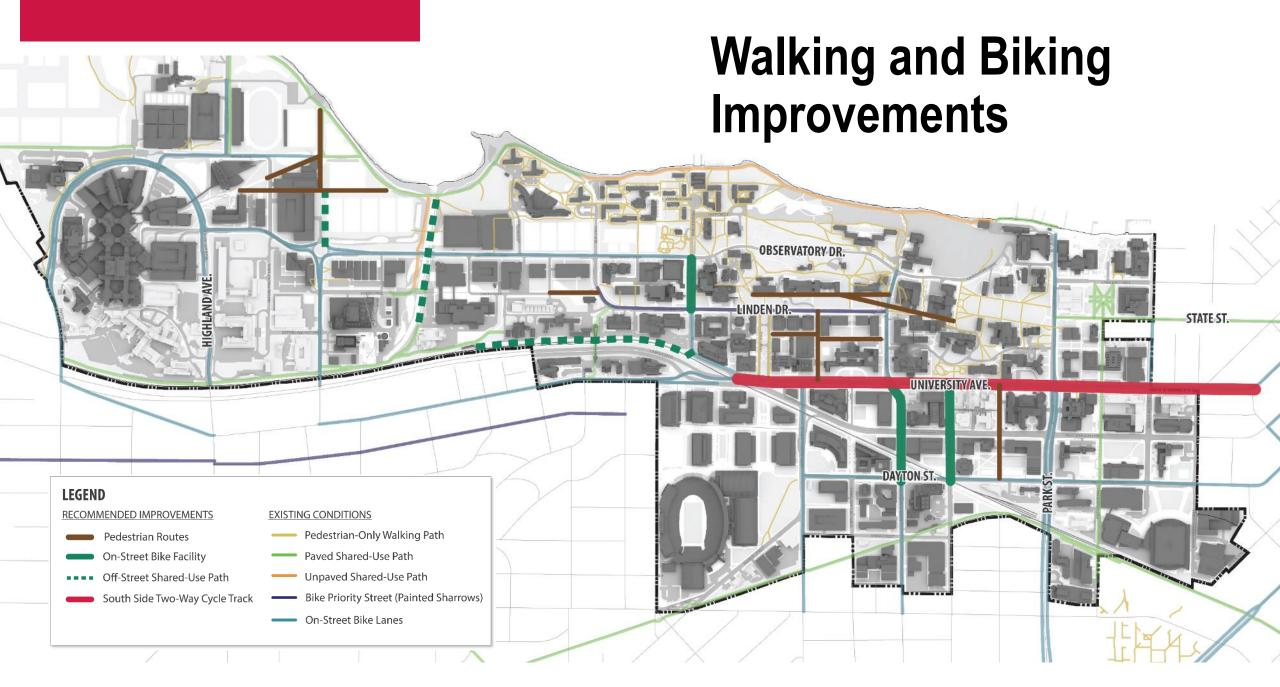
# **Transit Operations**

- Prioritize adding limited stop and/or express service from area park-and-rides to east, central, and west campus.
- Revert back to split Route 80 series circulator and connector structure.
- Add articulated buses to add capacity and navigate bi-directional travel on Observatory Drive.
- Develop intercity bus operations center at redeveloped Lake Street ramp to remove queueing regional buses from University Avenue at East Campus Mall



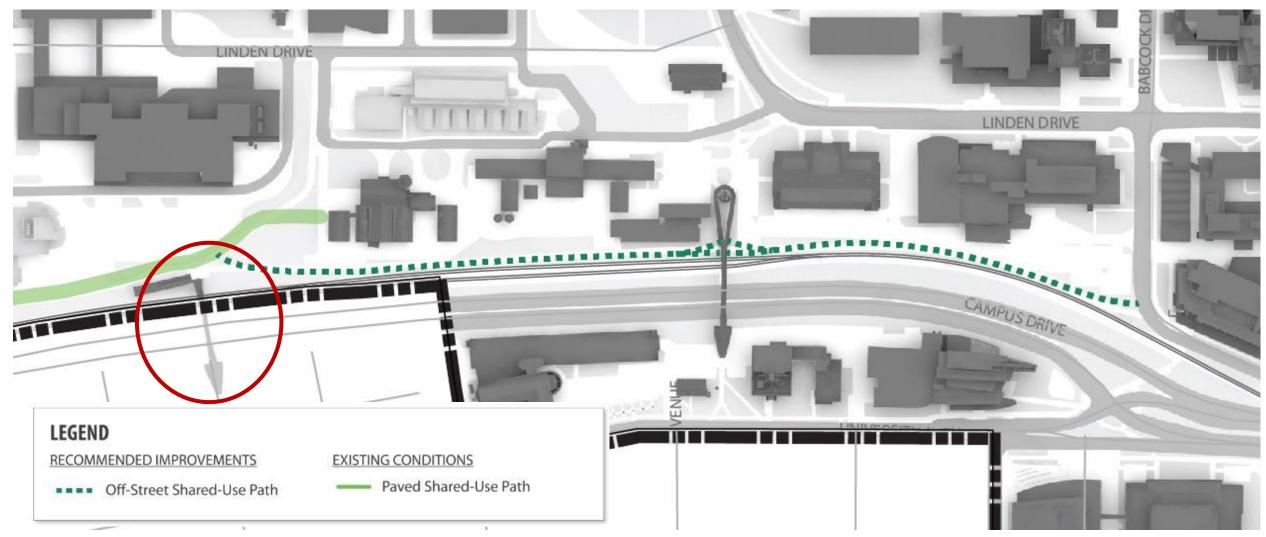
# RECOMMENDED ROAD ADDITIONS AND VACATIONS





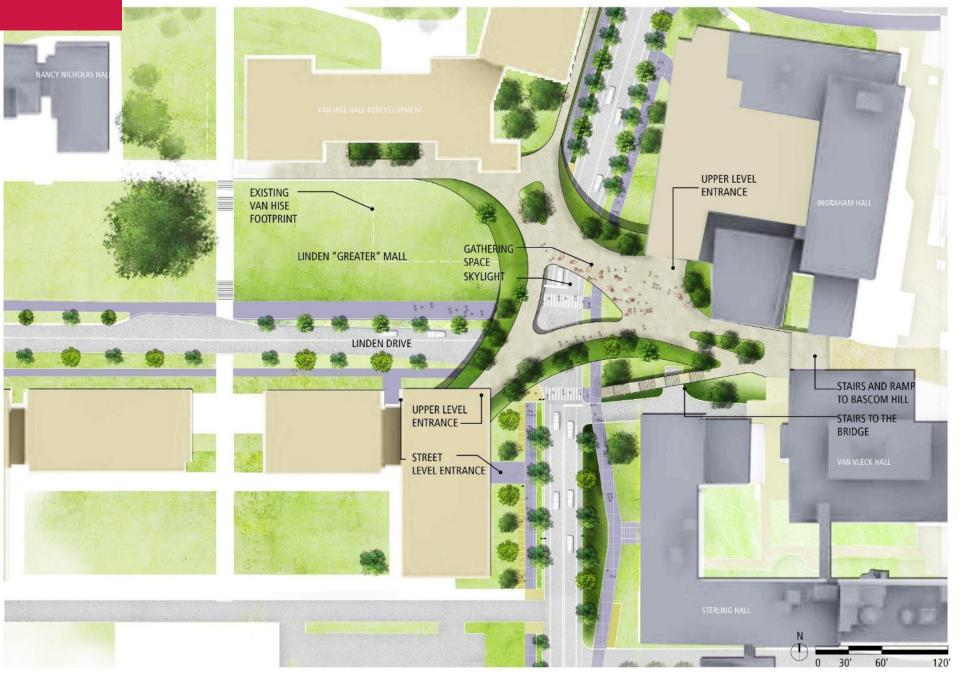
## **CONVENIENT BICYCLE/PEDESTRIAN FACILITIES**

**Campus Drive Path Connection to Babcock Drive and Chamberlain Ave Bridge** 



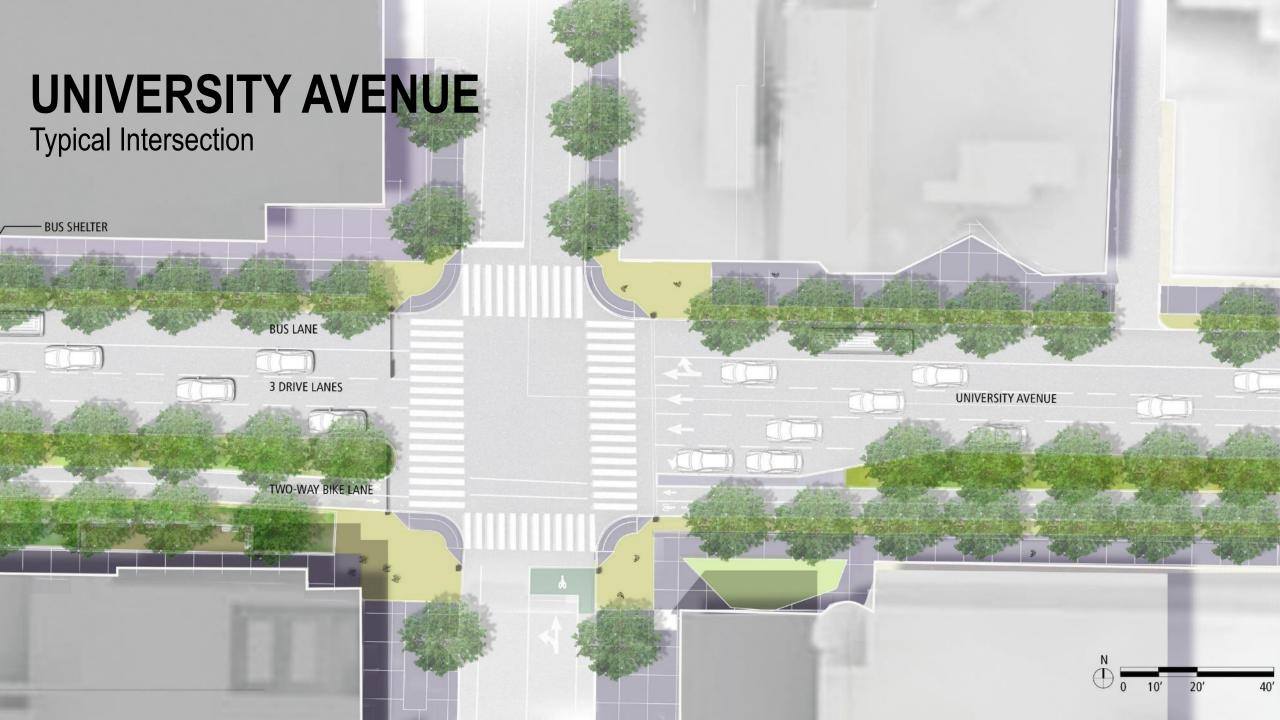
# CHARTER & LINDEN

- Most challenging intersection
- Iconic land bridge
- Open design
- Improve circulation
- Create destination



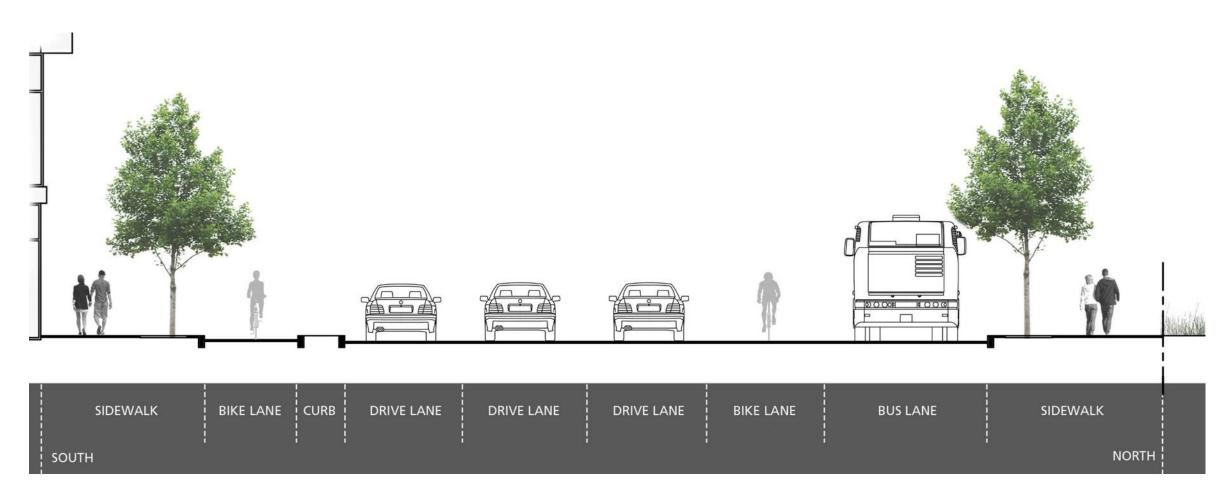






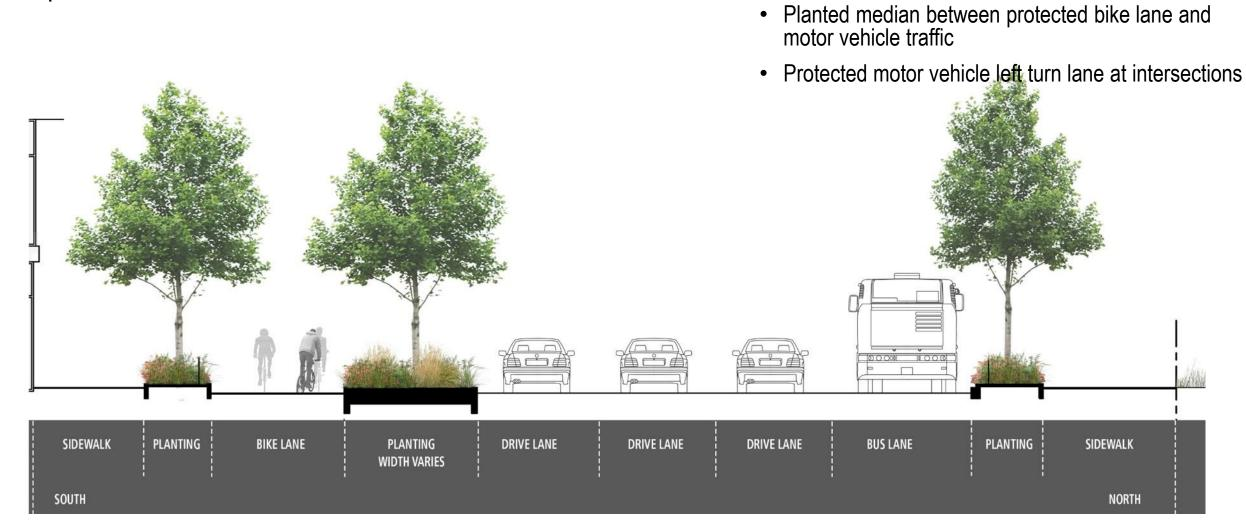
# **UNIVERSITY AVENUE**

**Existing Section** 



# **UNIVERSITY AVENUE**

**Proposed Section** 



• Enhance the appearance and function

Transit

Two-way protected bike lane on the south side

North side transit lane reserved for future Bus Rapid

# WELCOME VISITORS TO CAMPUS

### **UNIVERSITY AVENUE**

Henry Mall Intersection







## MINIMAL PARKING TO MEET NEEDS

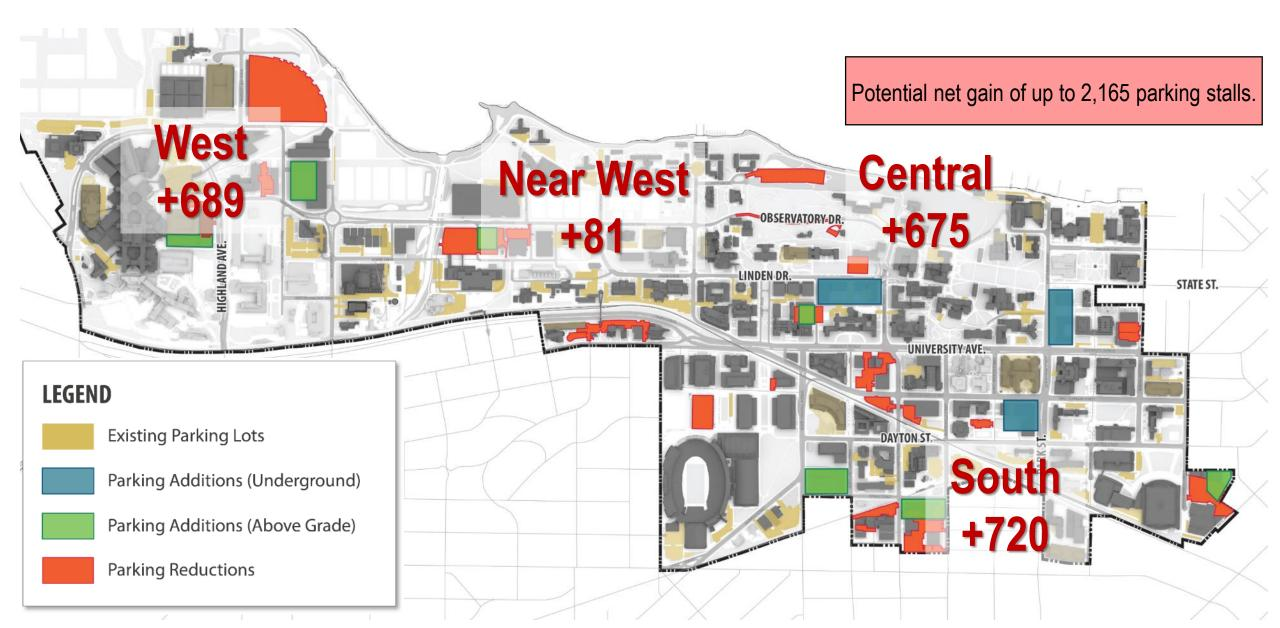
## **Parking Recommendations**

- Maintain TDM leadership by continuing to limit parking for faculty and staff (0.34 spaces per employee)
  - West Campus best opportunity to provide enhanced express transit service
- Provide **enough parking** to support the University's academic, research, and outreach missions
  - Forecasted deficit of 18 spaces
- Provide visitor/swing space to give flexibility, and allow for parking phasing and construction
  - Add ~2,000 spaces over the next 20-40 years



# **Proposed Parking Facilities**





# PROPOSED FINISHING SCHEDULE - D R A F T

- UW Submit Materials to CoM Planning Leadership
- CoM Planning Leadership (In Review for Anticipated Direction)
- Neighborhood Presentation Open House
- Board of Public Works
- LRTPC and Transit & Parking Commission
- City of Madison Planning & Zoning Part II
- Submit to City Plan Commission (all draft documents)
- Board of Public Works
- UDC #1 (Informational-Approach)
- Ped/Bicycle/Motor Vehicle Commission
- Joint Southeast Campus Area Committee Recommendation
- Joint West Campus Area Committee Recommendation
- UDC #2 (Recommendation)
- City of Madison Plan Commission
- City of Madison Common Council (Final approval)
- Board of Regents Meeting

September 29, 2016

October 28, 2016

December 12, 2016

December 2016

December 14, 2016

December 16, 2016

December 2016

January 2017

January 2017

January 2017

February 2017

February 2017

February 2017

February 2017

February 2017

February 2017

# FOR MORE INFORMATION

www.masterplan.wisc.edu



## Questions:

Gary Brown, PLA, FASLA Director, Campus Planning & Landscape Architecture

gary.brown@wisc.edu

