City of Madison Comprehensive Plan Update

Sustainable Madison Committee October 17, 2016



Comprehensive Plan Elements



The planning topics above are required by Wisconsin state statute. Madison's Comprehensive Plan update may include additional elements.

Guiding Lenses









PHASE 1: WHERE ARE WE HEADED?

Have we identified the relevant issues? What goals should we set to address these issues?

SPRING 2017

FALL 2016

PHASE 2: HOW WILL WE GET THERE?

How can we achieve the goals identified in Phase 1?

FALL 2017

PHASE 3: WHAT FIRST?

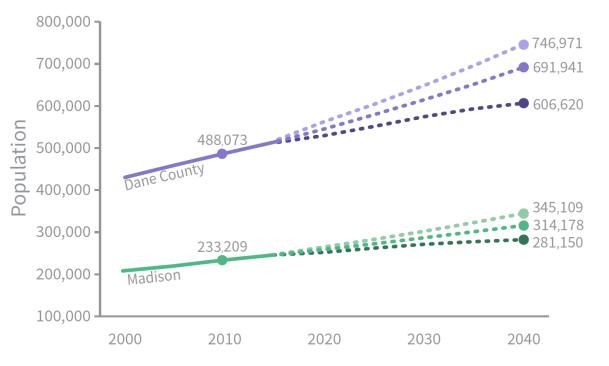
How should we prioritize these actions?

SPRING 2018

PHASE 4: PLAN REVIEW/APPROVAL

Review by City boards, committees, and commissions. Final approval by Common Council.

Population Trends and Projections for Madison and Dane County



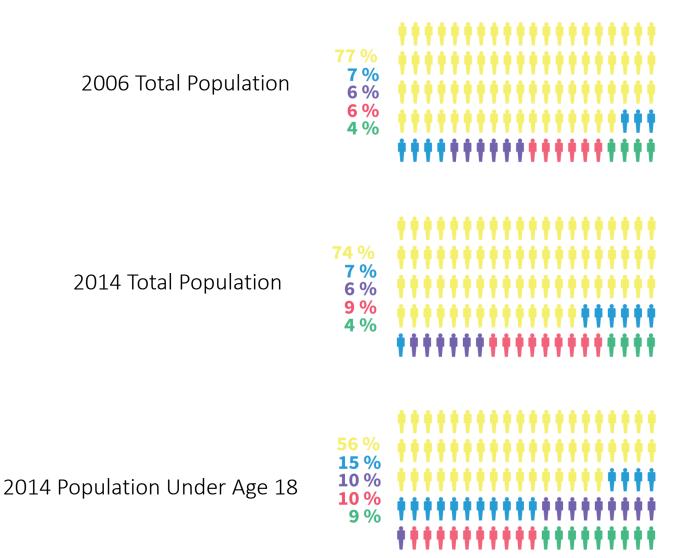
+ 70,000

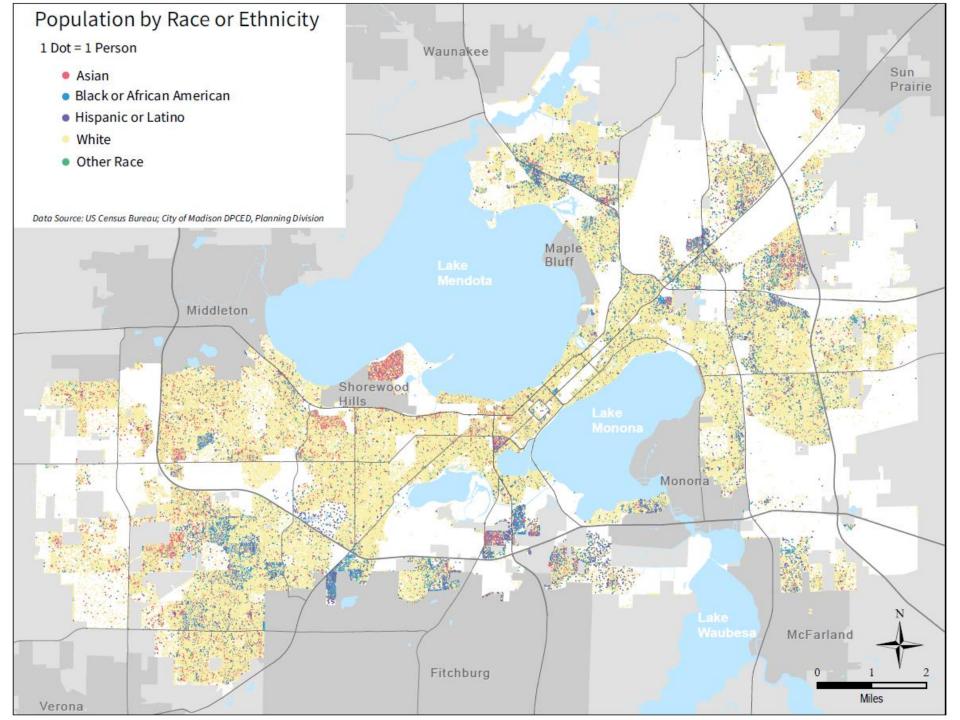
The number of new **residents** Madison is expected to add between 2015 - 2040

+ 40,000

The number of new **households** Madison is expected to add between 2015 - 2040

Demographics





Housing

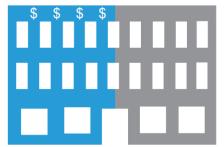
1 in 5 homeowners are cost-burdened spending more than 30% of their income on housing



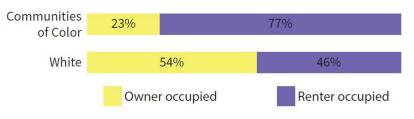
Rental Vacancy Rate



50% of renters are cost-burdened spending more than 30% of their income on housing



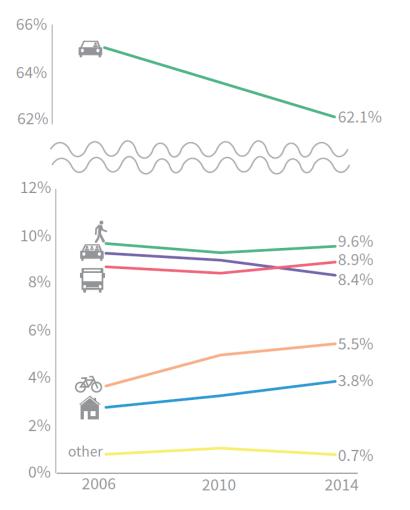
Housing Tenure



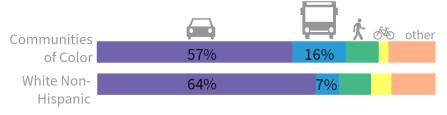


Transportation

City-Wide Commuting Trends

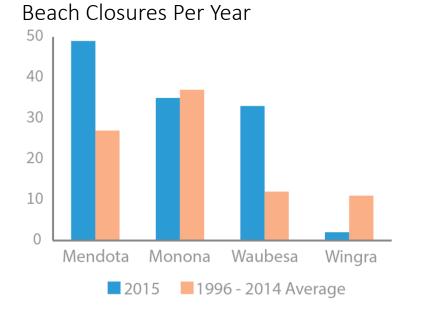


Madison's communities of color rely more on public transportation

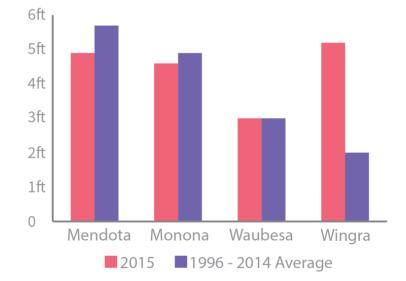




Natural Resources




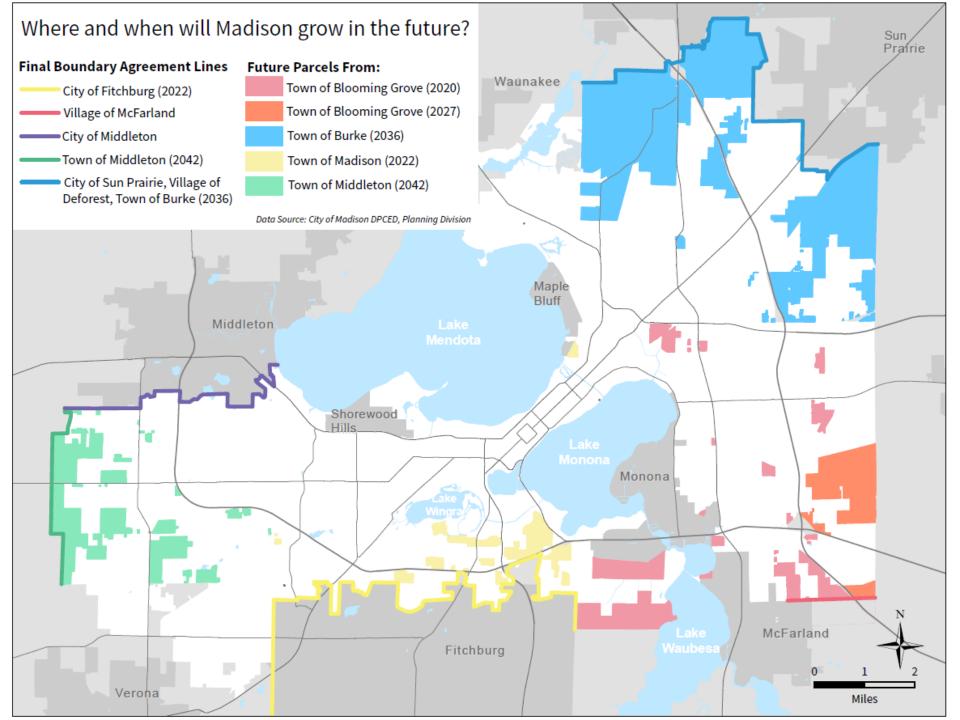
Water Clarity – Visibility Depth



Approximately **88%** of residential neighborhoods are within a quarter to half mile of a mini or neighborhood park. **95%** of residential neighborhoods are within the 2 mile service areas of community parks.







Where are we Headed? Issues & Goals

Have we identified the relevant issues? What goals should we set to address these issues? **Comprehensive Plan** Vision 2020 Synthesis of Dane County Comprehensive Plans Water Conservation & Sustainability Plan Sustainability Plan Parks & Open Space Plan (2012-2017) Downtown Plan Solid Waste Plan **BRT Corridor Study Transit Development Plan Cultural Plan Bicycle Transportation Plan Consolidated Plan** Our Madison Plan Connecting Children to Nature Intelligent Transportation Systems Plan Housing Strategy Roadmap to Equity Latino Call to Action Energy Work Plan Community Development Div. Funding Process Study A Greater Madison Vision Parks & Open Space Plan (2018-2022)* Water Utility Master Plan* A Greater Madison Vision* Outcome Budgeting / Strategic Management* 2050 Regional Transportation Plan* Madison in Motion* Connect Madison Economic Development Strategy*

Planning Division DCRPC CARPC Water Utility Sustainable Madison Committee Parks Division **Planning Division** Streets Division MPO MPO Planning Division MPO **Community Development Division Justified Anger Public Health** MPO Community Development Authority Race to Equity Latino Consortium for Action; United Way Sustainable Madison Committee Forward Community Investments CARPC Parks Division Water Utility CARPC Finance MPO **Planning Division Economic Development Division**

How will we get there? Strategies

What strategies should we use to achieve the goals identified?

Upcoming Community Meetings

Wednesday, December 7

Monday, December 5 Central Library

Village on Park 200 eterans Memoria Coliseum Duane H Bowman Park Villow Island at the Alliant Energy Center Madison Children's Museum Carver S Weimanst Alliant Energy Center Burr Oak Ln APITOL VIEW The Village Wisconsin State Capitol **Overture Center** Nygard St n Park Street for the Arts Madison Public Library Adison Mobile Magnolia Lr Home Park **Central Library** W Badger Rd W Badger Ro Medler Ln om Holen Dr.

For more information about the Comprehensive Plan update and how you can participate, stay tuned for the launch of Imagine Madison in November!