Natural Systems Health Impact Assessment

Prepared by: Ethan Andre, Abigail Cook, and Bridget Faust PHS 740: Health Impact Assessment of Global Environmental Change

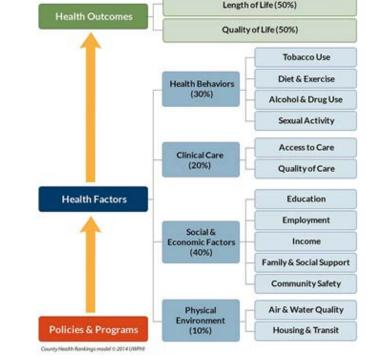
> Prepared for: Sustainable Madison Committee Monday, May 16, 2016



What problem are we addressing with this HIA?

The City of Madison, Wisconsin has invested significant amounts of time and energy into developing its sustainability goals and vision for the City's natural resources. The scope of the actions recommended in the Natural Systems portion of the Madison Sustainability Plan are very broad, prioritization these actions is needed in order to maximize the city's return on investment as well as the benefits afforded to residents.





Ott, K. (2003). "The Case for Strong Sustainability." In: Ott, K. & P. Thapa (eds.) (2003). *Greifswald's Environmental Ethics.* Greifswald: Steinbecker Verlag Ulrich Rose. <u>ISBN 3931483320</u>. Retrieved on: 2009-02-16.

Retrieved from: Madison Sustainability Plan

Retrieved from: <u>County Health Rankings and Roadmaps</u>

Criteria for HIA: Narrowing the Scope

Criteria used to Narrow the Scope of our HIA:

- 1. Clear connection between environmental and human health
- 2. Actionable
- 3. Data available
- 4. Published literature available

Actions Included in Our Impact Assessment:

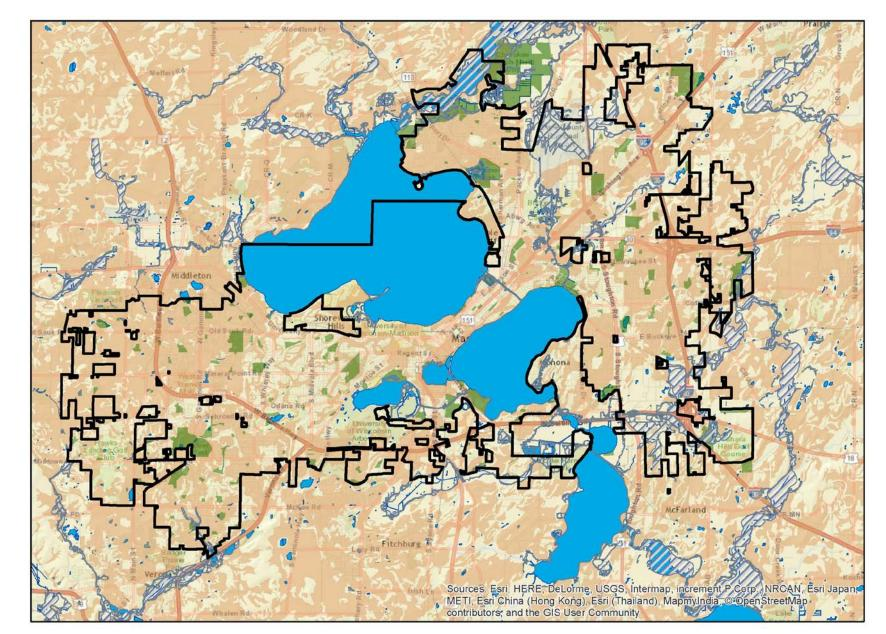
Action 3-3 "Encourage infiltration, where appropriate, through the use of pervious surfaces, the creation of rain gardens, bio-swales and other natural water purification methods."

Action 7-1 "Use linking parks, bike trail system, and stormwater management systems to expand trail recreation, physical activity, and nature study opportunities. Link all parks and open spaces to the maximum extent possible."

Action 7-11 "Promote usage of public rights-of-way (public land) and parks as edible landscapes, sculpture gardens, community gardens, prairie, etc."

Strategy: Geographic Information Systems (GIS) analysis in order to identify locations where health benefits could be maximized.

<u>Findings Action 3-3</u>: "Encourage infiltration, where appropriate, through the use of pervious surfaces, the creation of rain gardens, bio-swales & other natural water purification methods."





- Reduced risk of exposure to harmful algal blooms
- Reduced flood risk

Legend

• Fewer beach closures

<u>Findings Action 3-3:</u> "Encourage infiltration, where appropriate, through the use of pervious surfaces, the creation of rain gardens, bio-swales & other natural water purification methods."



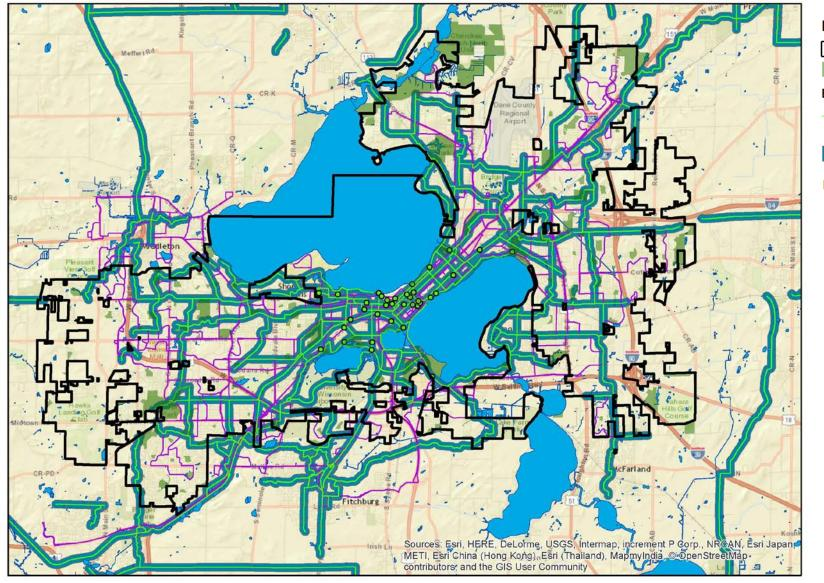


- Improved surface water quality
- Reduced risk of exposure to harmful algal blooms
- Reduced flood risk
- Fewer beach closures

<u>Findings Action 3-3</u>: "Encourage infiltration, where appropriate, through the use of pervious surfaces, the creation of rain gardens, bio-swales & other natural water purification methods."



<u>Findings Action 7-1</u>: "Use linking parks, bike trail system, and stormwater management systems to expand trail recreation, physical activity, and nature study opportunities. Link all parks and open spaces to the maximum extent possible."



Legend

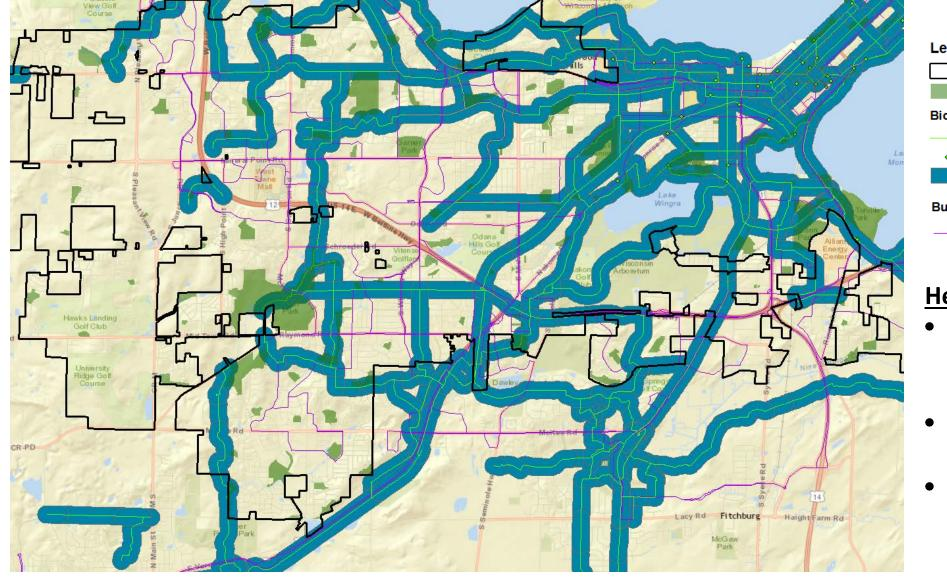


Bus

Existing Bus Routes

- Increased exercise
 - Physical health
 - Mental health
- Increased connectivity with nature
- Foster social/community involvement

Findings Action 7-1: "Use linking parks, bike trail system, and stormwater management systems to expand trail recreation, physical activity, and nature study opportunities. Link all parks and open spaces to the maximum extent possible."



Legend

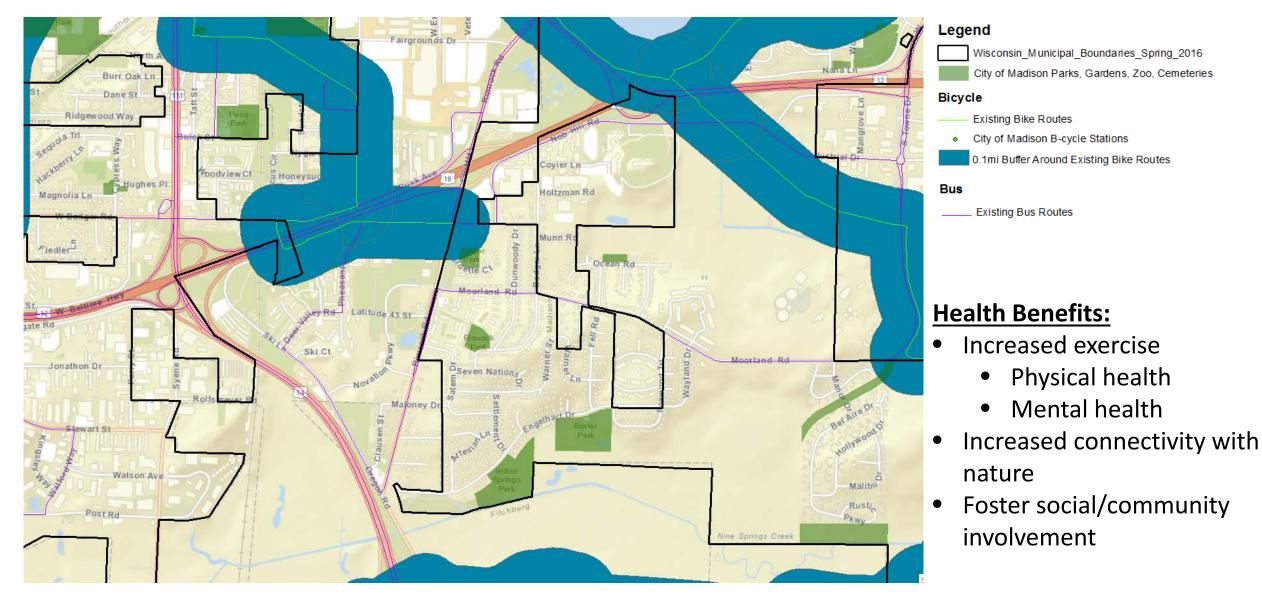


Health Benefits:

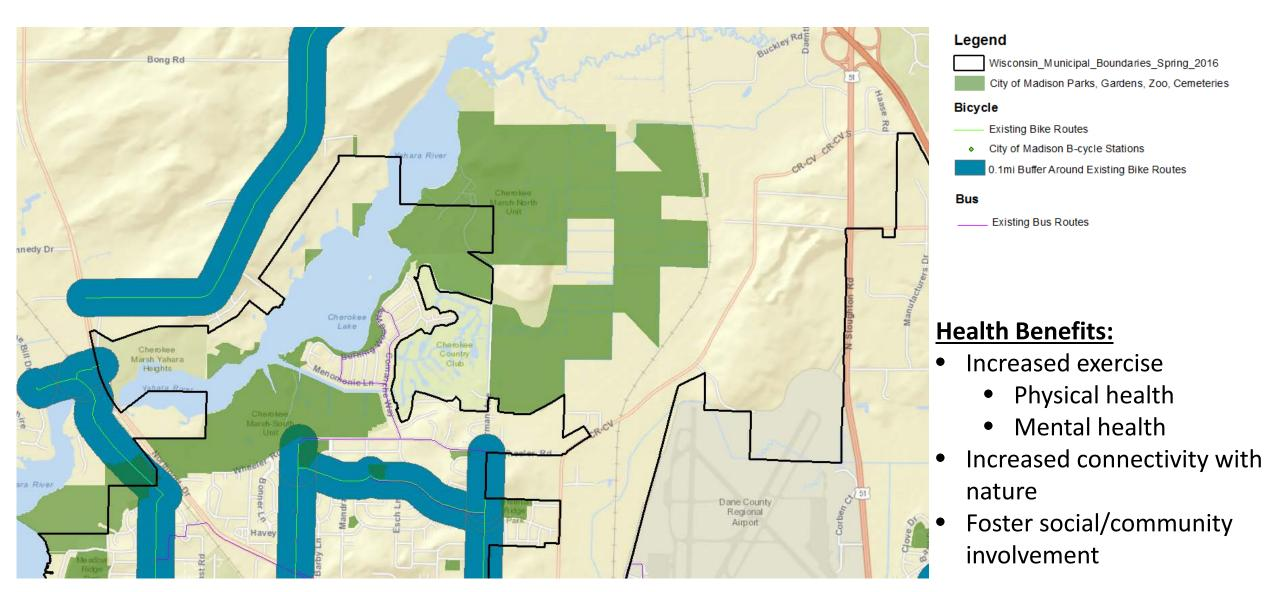
Existing Bus Routes

- Increased exercise
 - Physical health
 - Mental health
- Increased connectivity with nature
- Foster social/community involvement

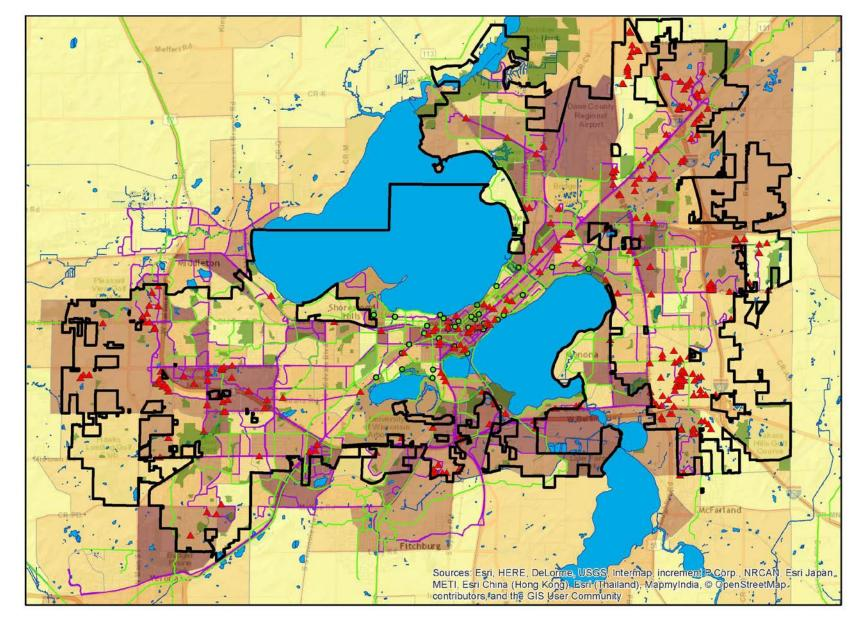
<u>Findings Action 7-1</u>: "Use linking parks, bike trail system, and stormwater management systems to expand trail recreation, physical activity, and nature study opportunities. Link all parks and open spaces to the maximum extent possible."



<u>Findings Action 7-1</u>: "Use linking parks, bike trail system, and stormwater management systems to expand trail recreation, physical activity, and nature study opportunities. Link all parks and open spaces to the maximum extent possible."



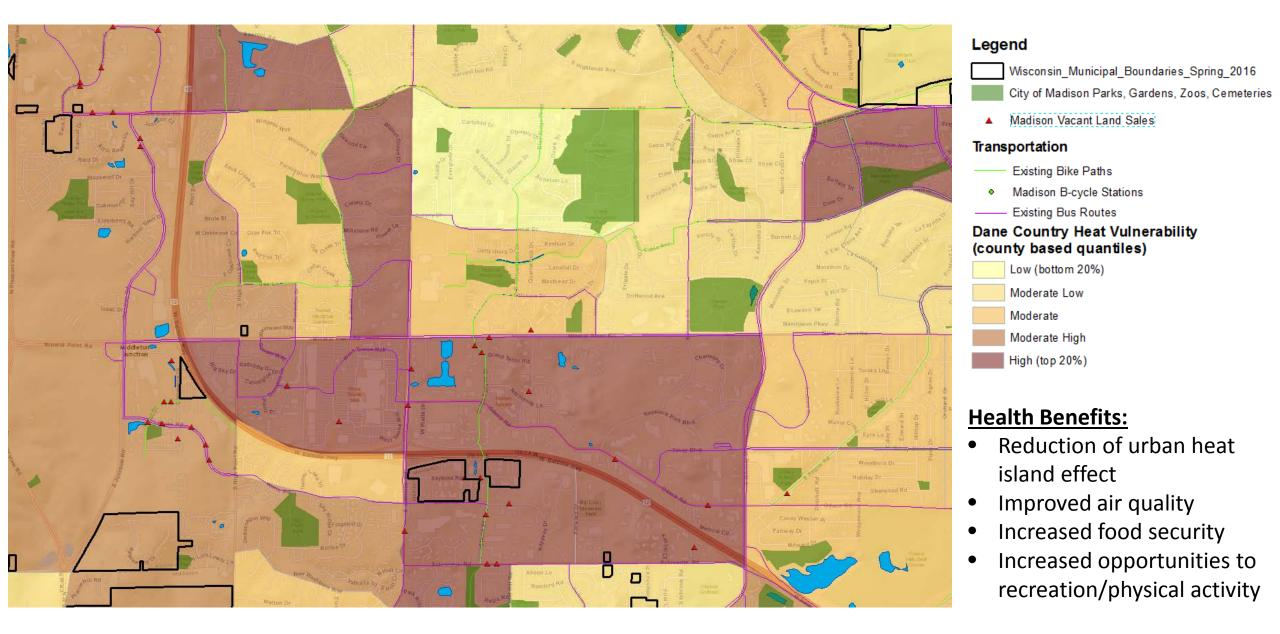
Findings Action 7-11: "Promote usage of public rights-of-way (public land) and parks as edible landscapes, sculpture gardens, community gardens, prairie, etc."



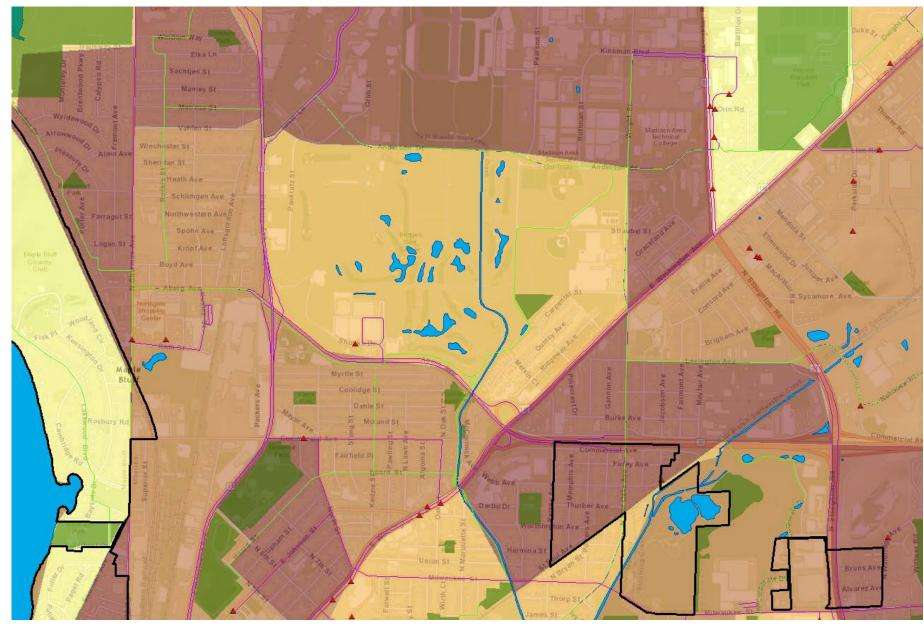
Legend Wisconsin_Municipal_Boundaries_Spring_2016 City of Madison Parks, Gardens, Zoos, Cemeteries Madison Vacant Land Sales Transportation Existing Bike Paths Madison B-cycle Stations Existing Bus Routes Dane Country Heat Vulnerability (county based quantiles) Low (bottom 20%) Moderate Moderate High High (top 20%)

- Reduction of urban heat island effect
- Improved air quality
- Increased food security
- Increased opportunities to recreation/physical activity

Findings Action 7-11: "Promote usage of public rights-of-way (public land) and parks as edible landscapes, sculpture gardens, community gardens, prairie, etc."



Findings Action 7-11: "Promote usage of public rights-of-way (public land) and parks as edible landscapes, sculpture gardens, community gardens, prairie, etc."



Legend


Wisconsin_Municipal_Boundaries_Spring_2016 City of Madison Parks, Gardens, Zoos, Cemeteries

Madison Vacant Land Sales

Transportation

- Existing Bike Paths
- Madison B-cycle Stations
- Existing Bus Routes

Dane Country Heat Vulnerability (county based quantiles)




- Reduction of urban heat island effect
- Improved air quality
- Increased food security
- Increased opportunities to recreation/physical activity

Recommendations:

1) Utilize the spatial assessment to identify vulnerable communities that would best benefit from the establishment and/or expansion of parks.

2) Utilize this assessment as a baseline in order to target future investments in parks, open spaces, trails, and green infrastructure.



Thank you!

Questions?