PROPERTY DETAILS: ADDRESS: 1801 EAST WASHINGTON AVENUE OWNER: CAMPBELL CAPITAL GROUP, LLC LEGAL DESCRIPTION:

Part of the southwest quarter of section six (6), and fractional lot two (2) of section seven (7) in township seven (7) north, range ten (10) east being a part of block two hundred seventy-five (275) of farwells replat and addition to the city of madison, bounded on the southwest by the yahara river, on the southeast by and addition to the city of madison, bounded on the southwest by the yahara river, on the southeast by east main street, on the northwest by east washington avenue and of the northeast by a line drawn from a point on the southeasterly side of east washington avenue four hundred fifteen and two tenths (415.2) feet southwesterly from the north corner of said block where the southerly side of the right-of-way of the chicago & northwestern railway company intersects said block, thence easterly along the southerly line of said right-of-way to a point where a line drawn parallel with south first street two hundred fifty-one (251) feet southwesterly therefrom intersects said southerly line of said right-of-way; thence southeasterly parallel with south first street to a point on the northwesterly line of east main street two hundred fifty-one (251) feet from the east corner of said block, excepting therefrom a strip of land fifty (50) feet in width off the southwest end of said block immediately adjoining the northeast bank of said river. excepting therefrom those lands in award of compensation recorded october 11, 2005 as document no. 4119468 corrected by those lands in award of compensation recorded october 11, 2005 as document no. 4119468 corrected by affidavit recorded september 12, 2006 as document no. 4233949.



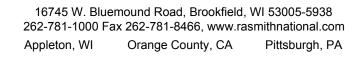
### OWNER/DEVELOPER:

CAMPBELL CAPITAL GROUP, LLC 5887 GLENRIDGE DRIVE NE SUITE 360 SANDY SPRINGS, GEORGIA 30328 PH.: 678.485.3672 (MOBILE) E-MAIL: Mcampbell1@icloud.com



### **R.A. Smith National**

Beyond Surveying and Engineering



### ARCHITECT:

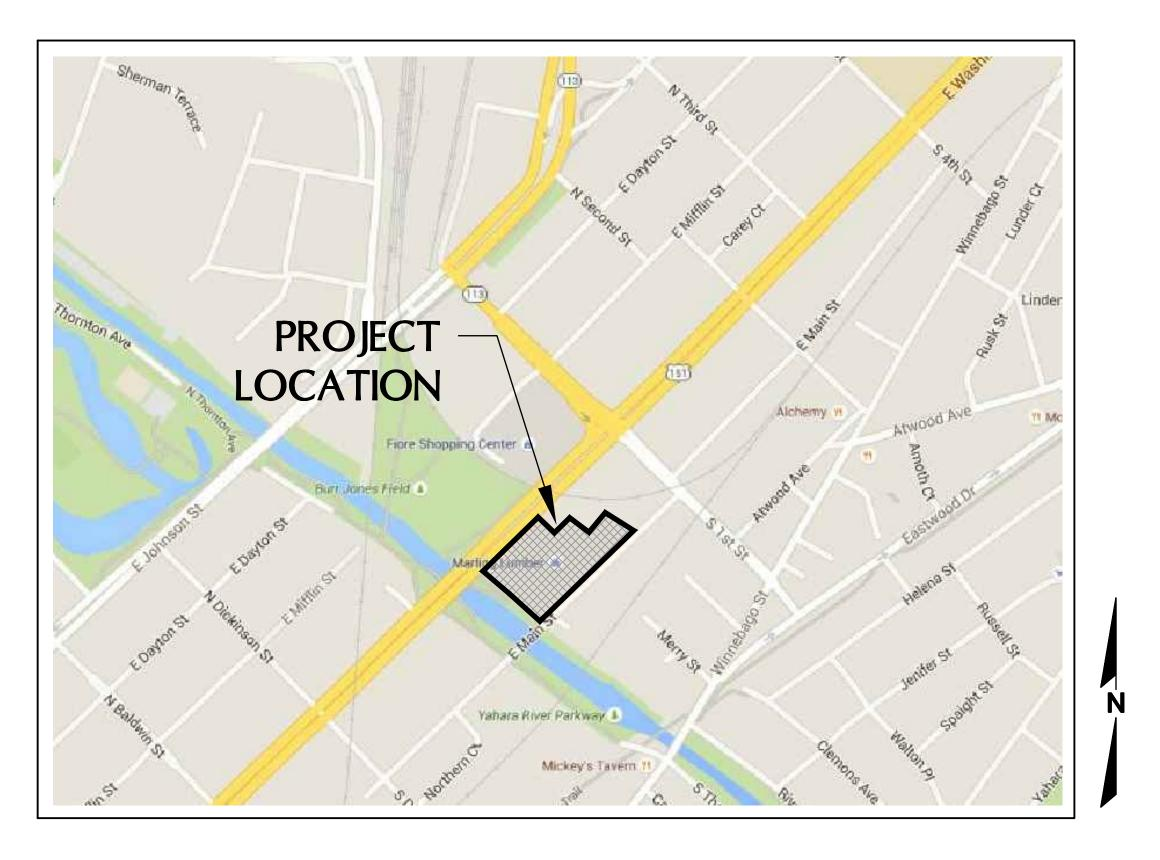
3736 WINTERFIELD ROAD SUITE 102 MIDLOTHIAN, VA 23113 PH.: 804-225-0215 E-MAIL: mpool@2pa.net



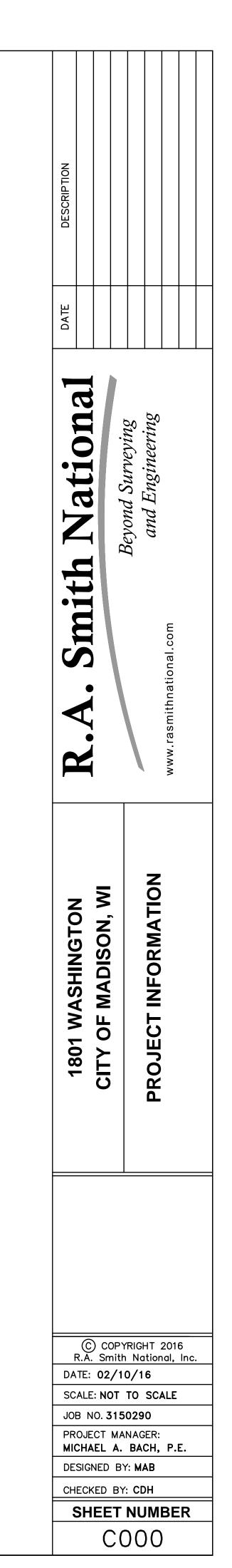
Milwaukee Area (414) 259-118 Hearing Impaired TDD (800) 542-2289 www.DiggersHotline.com

# 1801 WASHINGTON 1801 EAST WASHINGTON AVENUE CITY OF MADISON DANE COUNTY, WISCONSIN SITE DEVELOPMENT PLANS

### VICINITY MAP



POOLE & POOLE ARCHITECTURE



**PLAN INDEX** 

SHEET NO.

C000 C001 C100 C200 C300 C400 L100

DESCRIPTION

**PROJECT INFORMATION** ALTA SURVEY EROSION CONTROL & SITE DEMOLITION PLAN DIMENSIONED SITE PLAN GRADING PLAN UTILITY PLAN LANDSCAPE PLAN

MUNICIPAL REVIEW DOCUMENTS

## NOT FOR CONSTRUCTION

## PLAN DATE: FEBRUARY 10, 2016

/ISION	ISSUE DATE	ISSUED SHEETS	ISSUED FOR

# **ALTA/ACSM LAND TITLE SURVEY** WITH TOPOGRAPHIC DATA

Known as 1801 East Washington Avenue, in the City of Madison, Dane County Wisconsin.

That part of the Southwest quarter of Section Six (6), and fractional Lot Two (2) of Section Seven (7) in Township Seven (7) North, Range Ten (10) East being a part of Block Two Hundred Seventy-five (275) of Farwells Replat and Addition to the City of Madison, bounded on the southwest by the Yahara River, on the southeast by East Main Street, on the northwest by East Washington Avenue and of the northeast by a line drawn from a point on the southeasterly side of East Washington Avenue four hundred fifteen and two tenths (415.2) feet southwesterly from the north corner of said block where the southerly side of the right-of-way of the Chicago & Northwestern Railway Company intersects said block, thence easterly along the southerly line of said right-of-way to a point where a line drawn parallel with South First Street two hundred fifty-one (251) feet southwesterly therefrom intersects said southerly line of said right-of-way; thence southeasterly parallel with South First Street to a point on the northwesterly line of East Main Street two hundred fifty-one (251) feet from the east corner of said block, excepting therefrom a strip of land fifty (50) feet in width off the southwest end of said block immediately adjoining the northeast bank of said river. Excepting therefrom those lands in Award of Compensation recorded October 11, 2005 as Document No. 4119468 corrected by Affidavit recorded September 12, 2006 as Document No. 4233949.

Prepared for: Campbell Capital Group, LLC

Survey No.166475-BMJ

WASHIN

100-YEAR ANNUAL CHANCE FLOODPLAIN LINE PER FEMA MAP NO. 55025C0428G, ELEV.=848'

A. Basis of Bearings Bearings are based on the South line of East Washington Avenue, which is assumed to bear North 45°58'04" East.

#### Title Commitment

This survey was prepared based on First American Title Insurance Company title commitment number NCS-735670-MAD, effective date of June 24, 2015, which lists the following easements and/or restrictions from schedule B-II:

#### 1-3, 10. Visible evidence shown, if any.

#### 4-9. Not survey related.

11. Rights and easements, if any, in and to any and all railroad switches, sidetracks, spur tracks and rights of way located upon or appurtenant to the subject premises. Affects site by location - Spur tracks shown.

12. Model Ground Use Restriction Agreement recorded December 3, 1997 as Document No. 2911960. Affects site by location - General in nature, cannot be plotted.

13. Grant of Right-of-way to Madison Gas and Electric Company recorded November 8, 1995 as Document No. 2717361. Affects site by location - Shown.

#### C. Flood Note

According to flood insurance rate map of the City of Madison, community panel number 55025C0428G, effective date of January 2, 2009, this site falls in zone X (areas determined to be outside the 0.2% annual chance floodplain)

#### D. Elevations

Elevations refer to NGVD 1929 Datum.



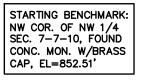
### MEASUREMENT

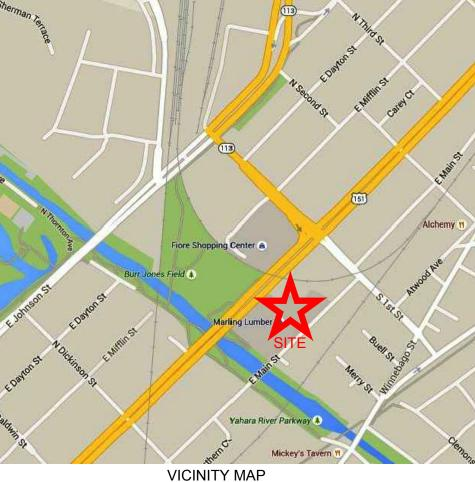
- OR SECTION OR 1/4 SECTION CORNER AS DÉSCRIBED
- 1" DIA. IRON PIPE FOUND (UNLESS OTHERWISE NOTED)
- O 1" DIA. IRON PIPE, 18" LONG-SET
- (UNLESS OTHERWISE NOTED) O BOLLARD SOIL BORING/MONITORING WELL FLAGPOLE MAILBOX
- ⊢ SIGN
- -- BILLBOARD
- △ AIR CONDITIONER □ CONTROL BOX ↓ TRAFFIC SIGNAL
- ¥ RAILROAD CROSSING SIGNAL
- C CABLE PEDESTAL Ø POWER POLE K GUY POLE
- **立 GUY WIRE** X LIGHT POLE
- SPOT/YARD/PEDESTAL LIGHT
- © ELECTRIC MANHOLE E ELECTRIC PEDESTAL
- Z ELECTRIC METER R ELECTRIC TRANSFORMER
- TELEPHONE MANHOLE
- TELEPHONE PEDESTAL O MARKED FIBER OPTIC
- GAS VALVE
- GAS METER GAS WARNING SIGN
- STORM MANHOLE ROUND INLET
- SQUARE INLET STORM SEWER END SECTION
- S SANITARY MANHOLE SANITARY CLEANOUT OR SEPTIC VENT
- SANITARY INTERCEPTOR MANHOLE MISCELLANEOUS MANHOLE
- S WATER VALVE WHYDRANT
- © WATER SERVICE CURB STOP Ø WATER MANHOLE
- WELL WATER SURFACE
- **WETLANDS FLAG** 🛎 MARSH
- CONIFEROUS TREE
- — w —WATERMAIN
- G MARKED GAS MAIN — ε – MARKED ELECTRIC -OHW-OVERHEAD WIRES — в – BUREAU ELEC. SERV — T –MARKED TELEPHONE - TV-MARKED CABLE TV LINE
- -FO-MARKED FIBER OPTIC INDICATES EXISTING CONTOUR ELEVATION 780 INDICATES EXISTING SPOT ELEVATION × 780.55

DIGGERS HOTLINE NO. 2015-29-10745

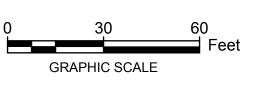
THE UNDERGROUND UTILITY INFORMATION AS SHOWN HEREON IS BASED, IN PART, UPON INFORMATION FURNISHED BY UTILITY COMPANIES AND THE LOCAL MUNICIPALITY. WHILE THIS INFOR-MATION IS BELIEVED TO BE RELIABLE, ITS ACCURACY AND COMPLETENESS CANNOT BE GUARANTEED NOR CERTIFIED TO.

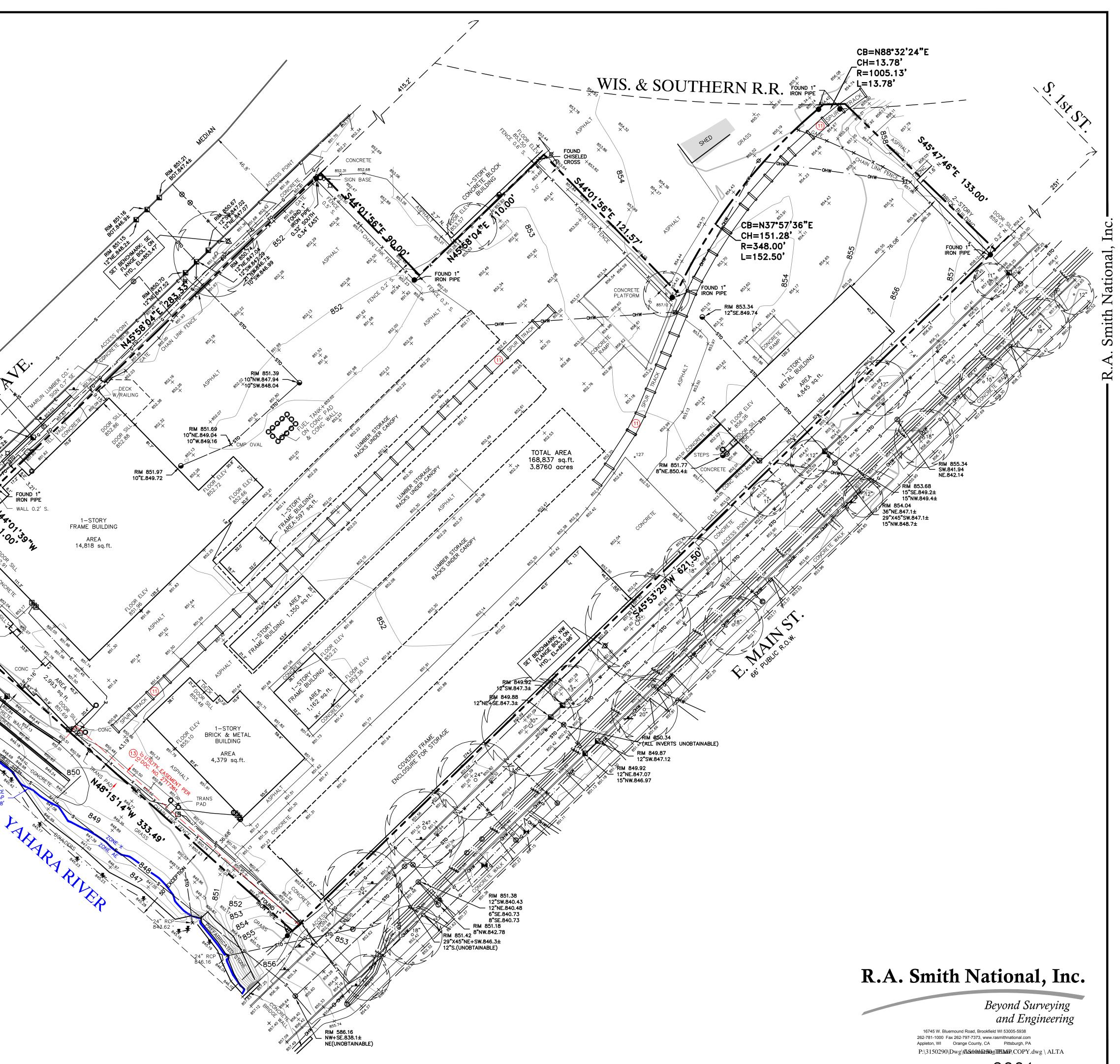
(P) INDICATES PIPE SIZES PER RECORD PLANS. OTHER PIPE SIZES ARE ESTIMATED. NO PIPE SIZES SHOULD BE RELIED UPON WITHOUT FURTHER VERIFICATION.



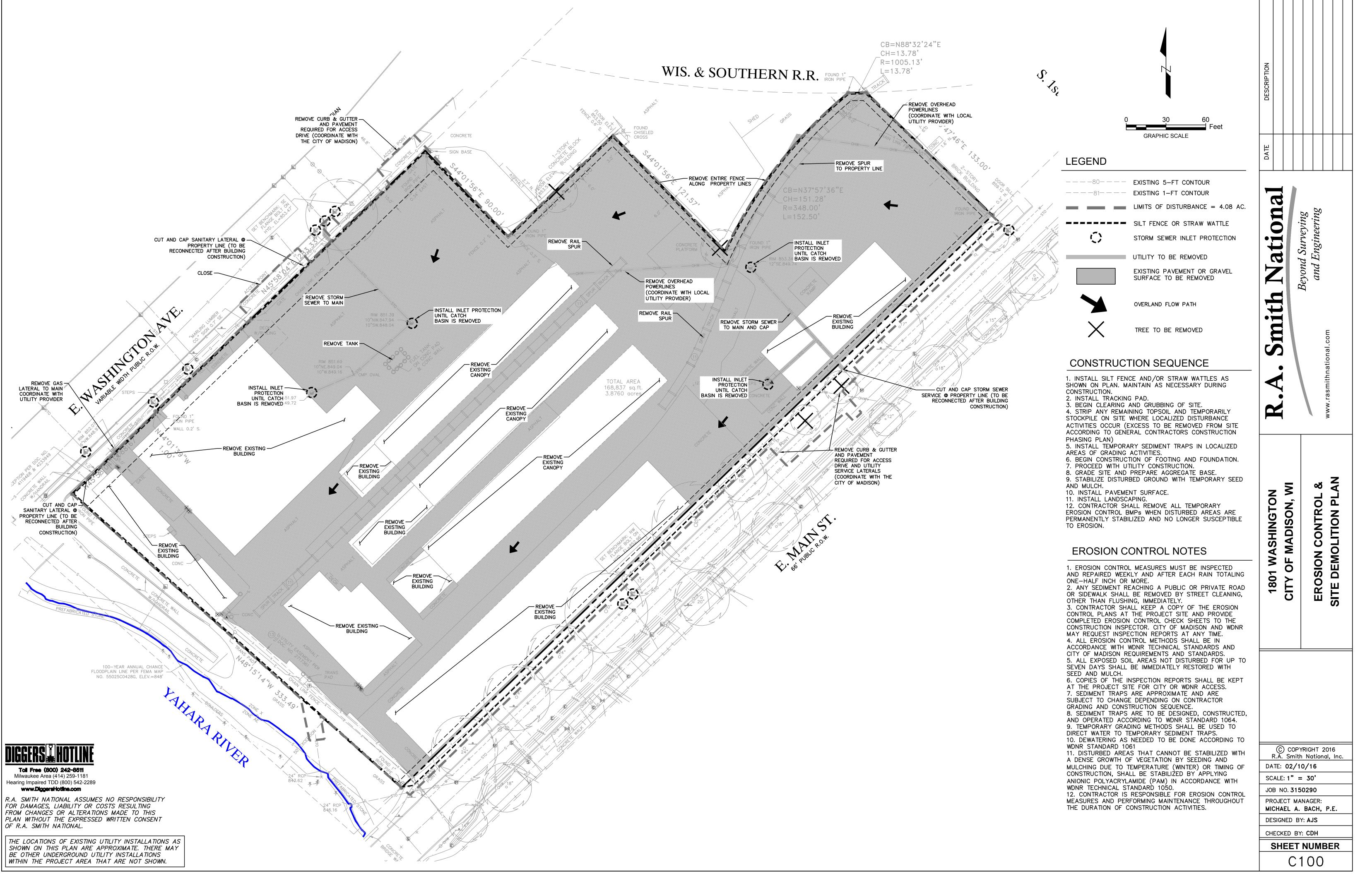


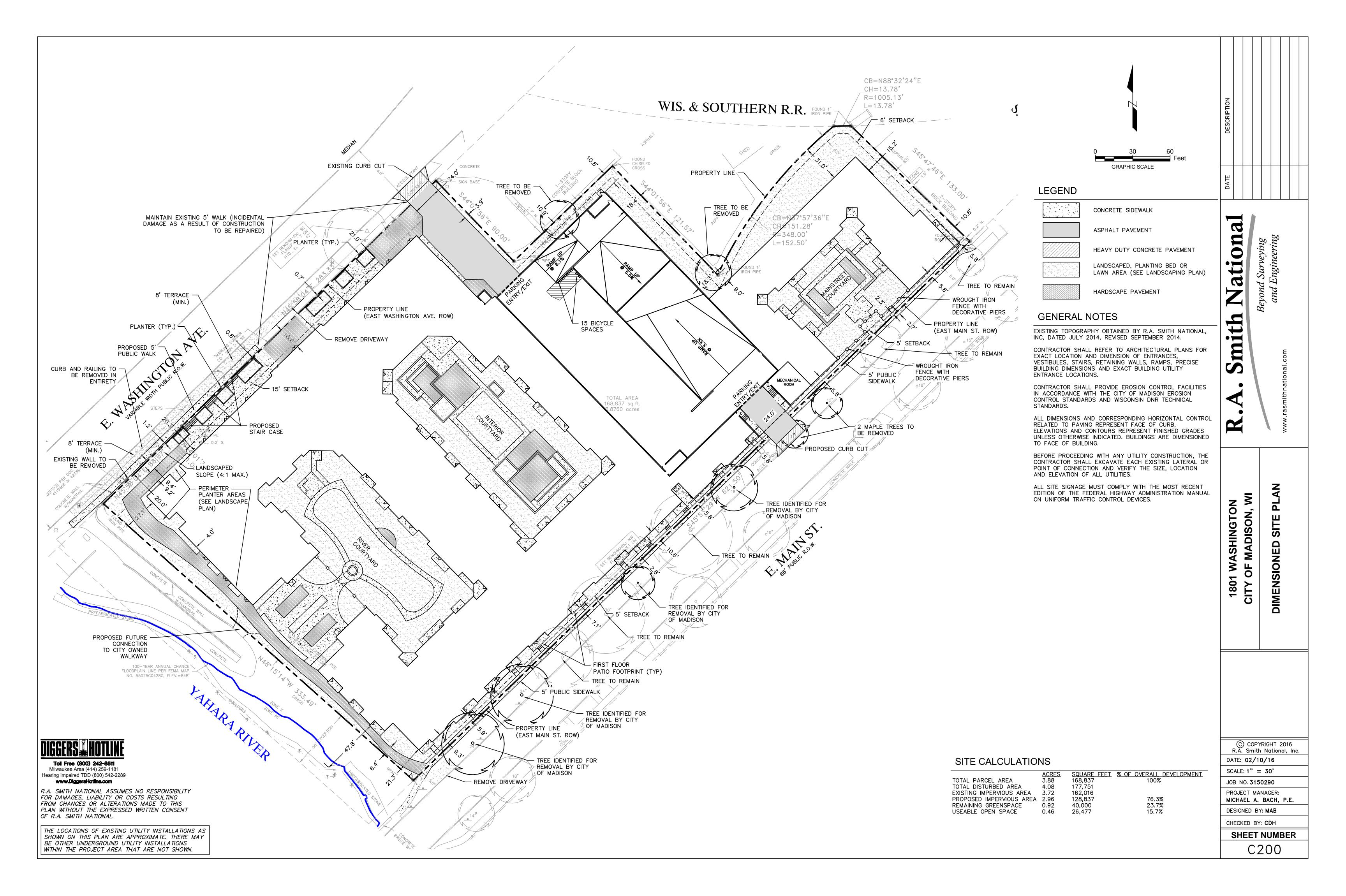
NOT TO SCALE

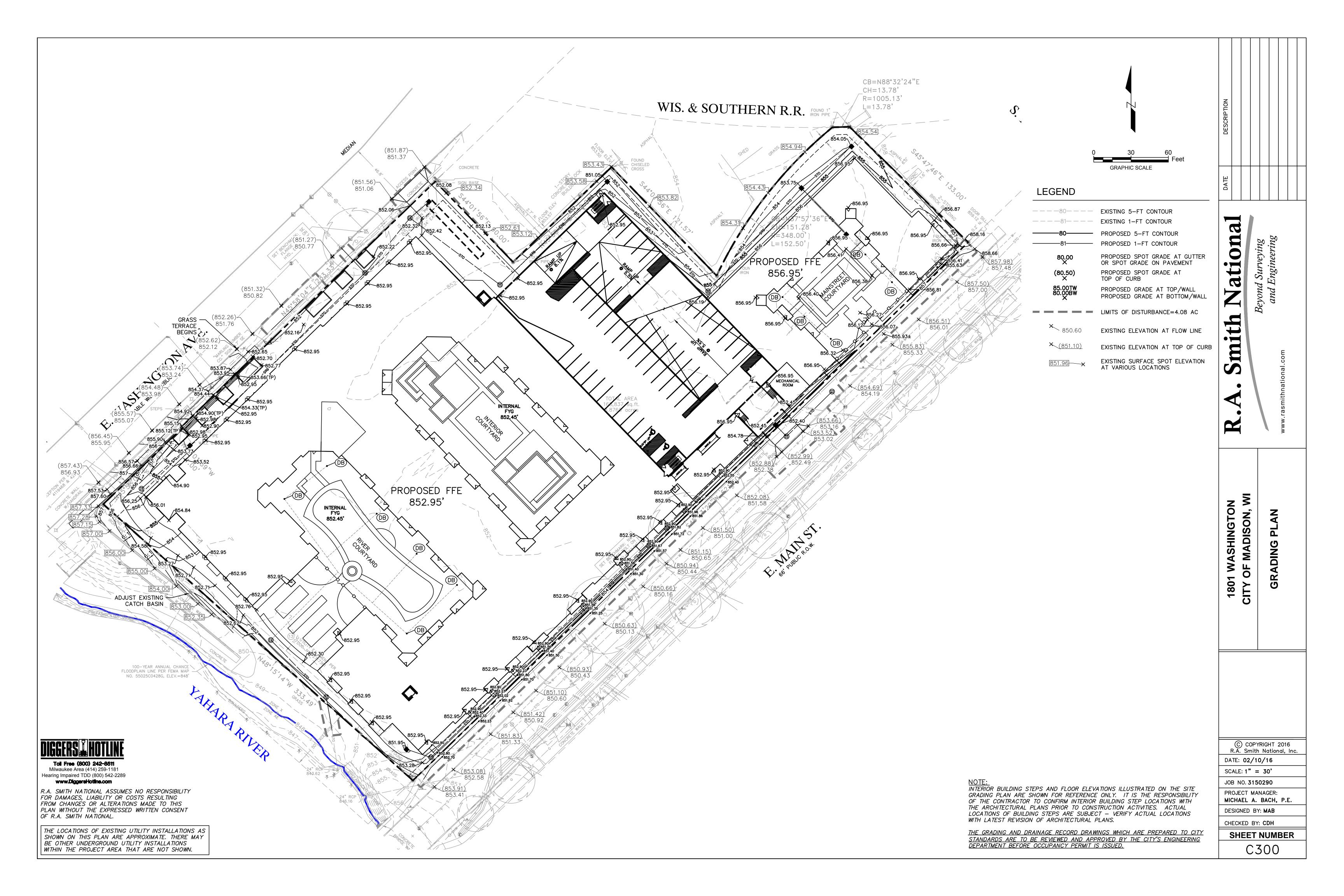


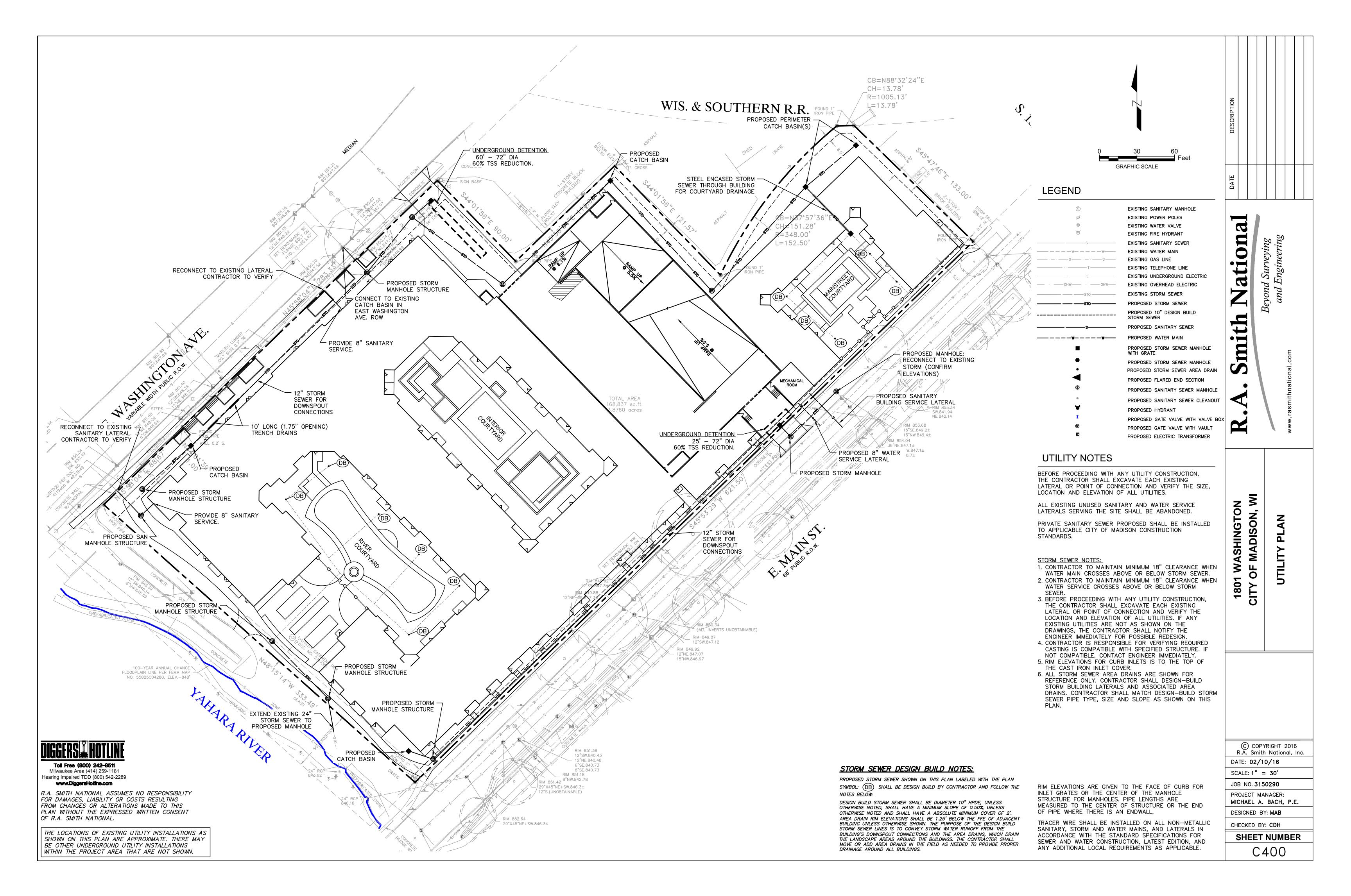


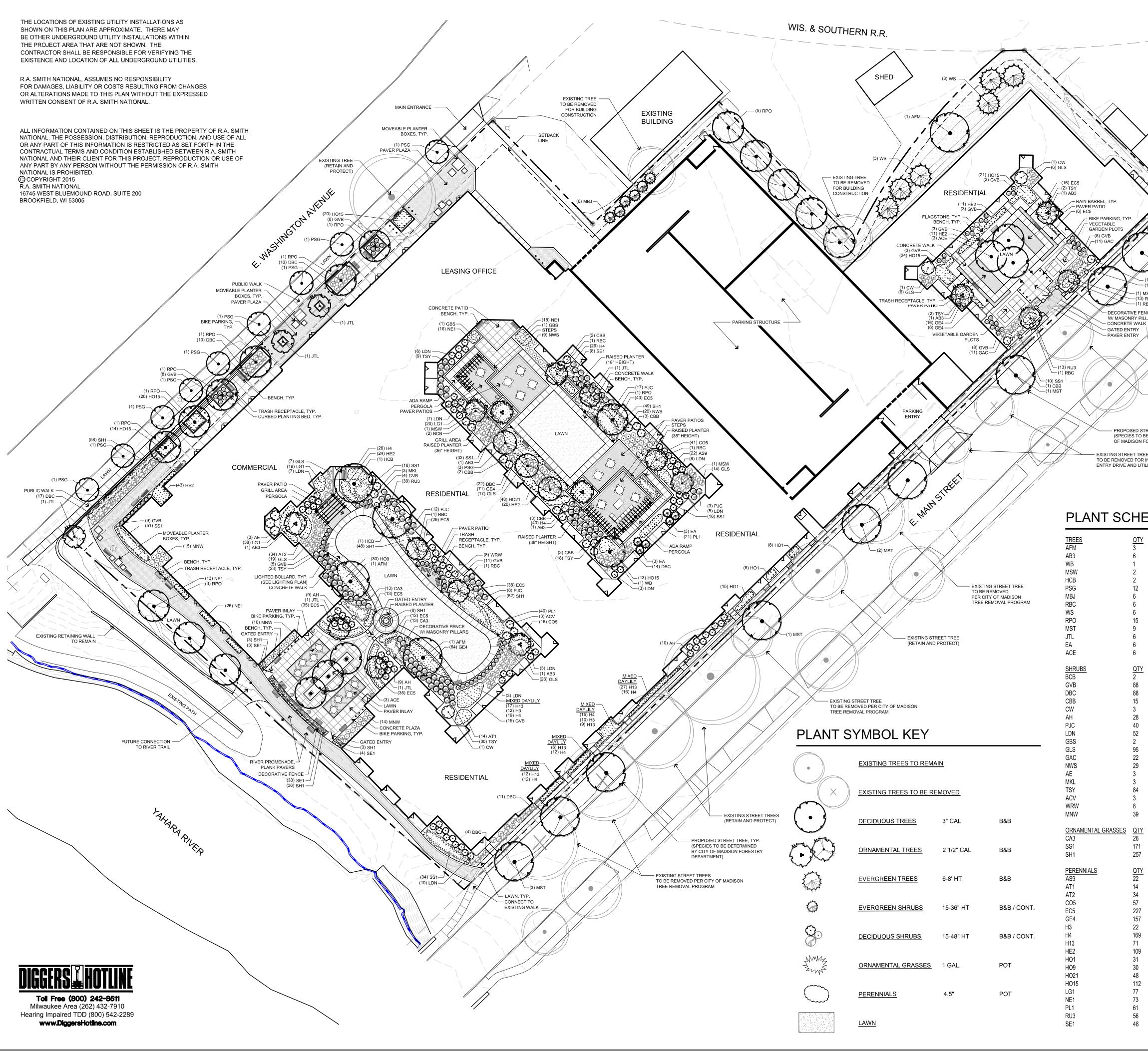
SHEET NUMBER COO1 SHEET 1 OF 1











EXISTING BUILDING	or and the second secon		NOF 0 15 3 GRAPHIC	N KARANAN KARANAN KARANAN KARANAN	DATE DESCRIPTION	
PUBLIC WALK PUBLIC WALK (1) MST (1) CBB (10) SS1 (1) MST (1) RBC (10) SS1 (1) RBC PENCE PILLARS ALK EXISTING STREET TREE (RETAIN AND PROTECT) O STREET TREE, TYP. TO BE DETERMINED BY CITY ON FORESTRY DEPARTMENT) TREE OR INSTALLATION OF UTILITY CONNECTIONS					<b>C.A. Smith National</b>	www.rasmithnational.com and Engineering
						M M
<b>TY</b> COMMON NAME Freeman Maple Autumn Brilliance Serviceberry Whitespire White Birch Musclewood Common Hackberry     Princeton Sentry Ginkgo 'Mountbatten' Juniper Red Baron Crab Apple White Spruce     Fegal Prince English Oak Main Street Terrace Trees Ivory Silk Japanese Tree Lilac Emerald Arborvitae 'Accolade' Elm     TY   COMMON NAME Black Chokeberry     Black Chokeberry     Green Velvet Boxwood     Compact Burning Bush Common Witch Hazel     Annabelle Smooth Hydrangea     Kallay Compact Pfitzer Juniper     Little Devil Dwarf Ninebark Globed Blue Spruce (On Standard Gro-Low Fragrant Sumac     Green Mound Alpine Currant     Nearly Wild Shrub Rose American Elderberry Miss Kim Lilac     Tauton Yew Alfredo Cranberrybush Viburnum	BOTANICAL NAME Acer freemanii 'Autumn Fantasy' Amelanchier x grandiflora 'Autumn Brilliance' Betula platyphylla 'Whitespire.' Carpinus caroliniana Celtis occidentalis Ginkgo biloba 'Princeton Sentry' Juniperus chinensis 'Mountbatten' Malus x 'Red Baron' Picea glauca Quercus robur 'Regal Prince' Species To Be Determined By City Syringa reticulata 'Ivory Silk' Thuja occidentalis 'Emerald' Ulmus x 'Morton Accolade' TM BOTANICAL NAME Aronia melanocarpa Buxus x 'Green Velvet' Diervilla sessilifolia 'Cool Splash' Euonymus alatus 'Compactus' Hamamelis virginiana Hydrangea arborescens 'Annabelle' Juniperus chinensis 'Kallays Compact' Physocarpus opulifolius 'Little Devil' TM Picea pungens 'Glauca Globosa' Rhus aromatica 'Gro-Low' Ribes alpinum 'Green Mound' Rosa shrub 'Nearly Wild' Sambucus canadensis Syringa patula 'Miss Kim' Taxus x media 'Tauntoni' Viburnum trilobum 'Alfredo'	3" CAL   E     7' HT   E     3" CAL   E     2 1/2" CAL   E     3" CAL   E     6' HT   E     2 1/2" CAL   E     3" CAL   E     6' HT   E     3" CAL   E     6' HT   E     3" CAL   E     3" T   C     6' HT   E     3' HT   C     3' HT   C     3' HT   C     36" SPD   E     15" HT   C     24" HT   C     3' HT   C	3&B Full, matching h   3&B Semi-sheared, i   3&B Full, matching h   3&B Full, matching h   3&B Full, matching h   3&B Full, matching h	atems neads neads neads fully branched to ground neads fully branched to ground neads neads neads fully branched to ground	1801 WASHINGTON CITY OF MADISON, WI	MW LANDSCAPE PLAN