



## **2015 Campus Master Plan Update**

City of Madison Plan Commission Analysis Summary Presentation

Gary A. Brown, PLA, FASLA
Director, Campus Planning & Landscape Architecture
UW-Madison Facilities Planning & Management

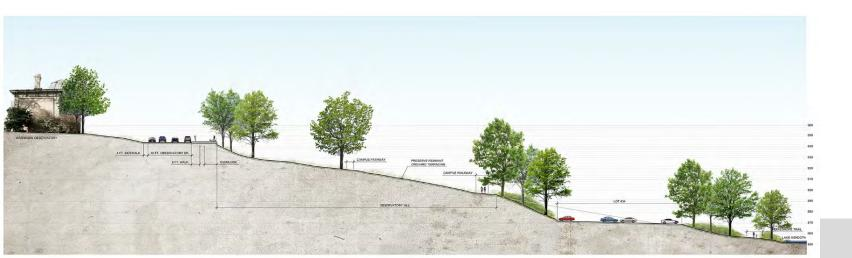
#### AGENDA



- 1. Scope & Schedule of the Master Plan
- 2. Planning Principles & Draft Goals
- 3. Background & Analysis Information
- 4. City Staff & Public Review Process
- 5. Formal Approval Intent & Process
- 6. Q&A







#### AGENDA

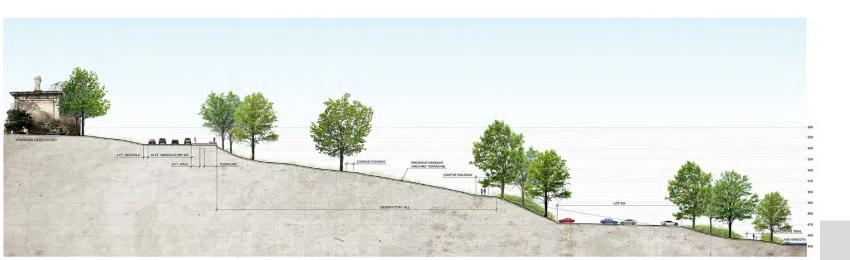


#### 1. Scope & Schedule of the Master Plan

- 2. Planning Principles & Draft Goals
- 3. Background & Analysis Information
- 4. City Staff & Public Review Process
- 5. Formal Approval Intent & Process
- 6. Q&A







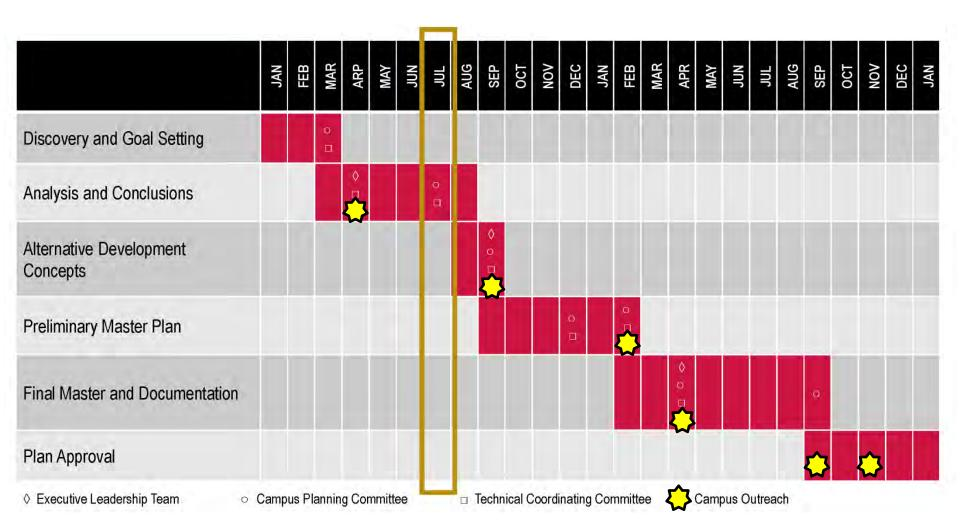
## Campus Master Plan Update - Scope





#### Overall Schedule - 30% complete





6 formal public reviews

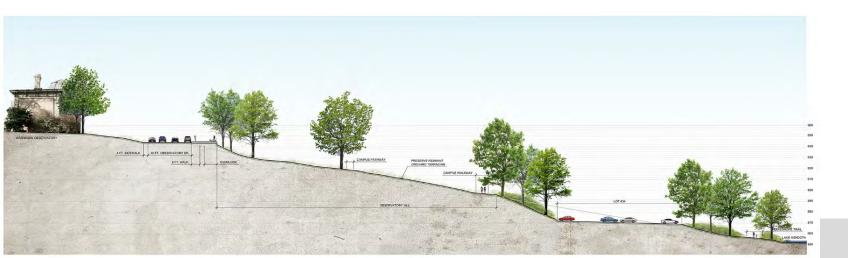
#### AGENDA



- 1. Scope & Schedule of the Master Plan
- 2. Planning Principles & Draft Goals
- 3. Background & Analysis Information
- 4. City Staff & Public Review Process
- 5. Formal Approval Intent & Process
- 6. Q&A







## **Planning Principles (2005)**



A Spectacular Setting

Experience of Place

Connections

**Edges and Boundaries** 

The Environmental Campus

Regional Community













## 2015 Campus Master Plan Update - Goals



- Support our academic mission.
- Protect and celebrate our spectacular lakeside setting.
- Strengthen and reinforce our authentic identity.
- Refine and unite our on-campus neighborhoods.
- 5. Revitalize our outdoor gathering spaces.

- 6. Employ the campus as a tool for health and wellness.
- Make it easier to travel to and move around campus.
- 8. Be responsive to our neighbors.
- Better manage our resources.
- 10. Reduce our impacts on land and water.



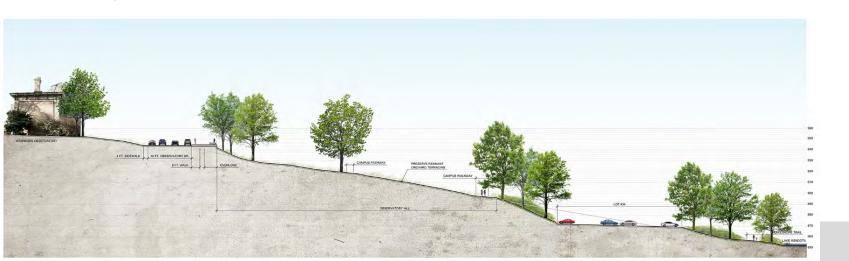
#### AGENDA



- 1. Scope & Schedule of the Master Plan
- 2. Planning Principles & Draft Goals
- 3. Background & Analysis Information
- 4. City Staff & Public Review Process
- 5. Formal Approval Intent & Process
- 6. Q&A

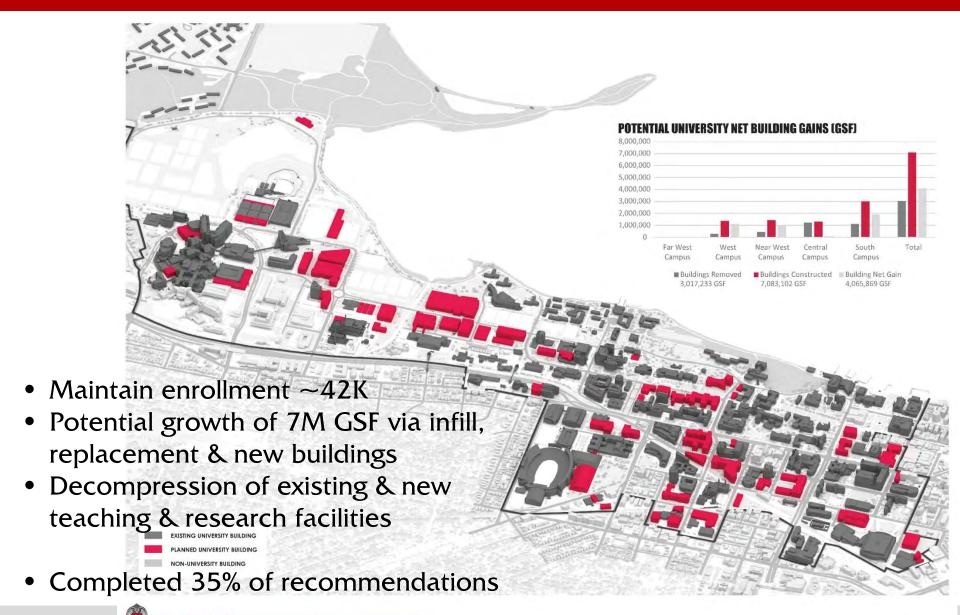


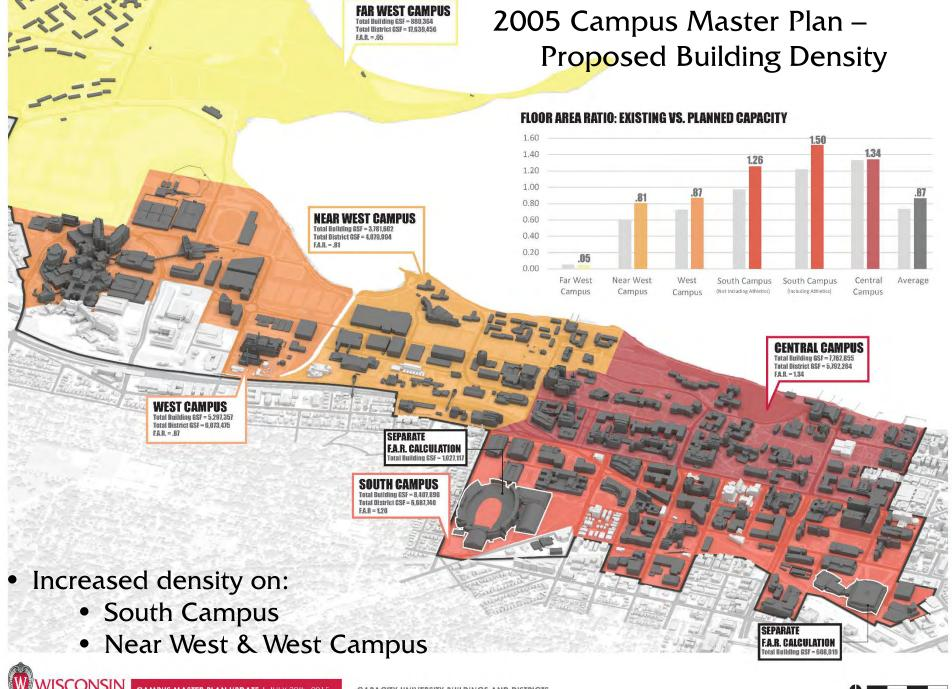


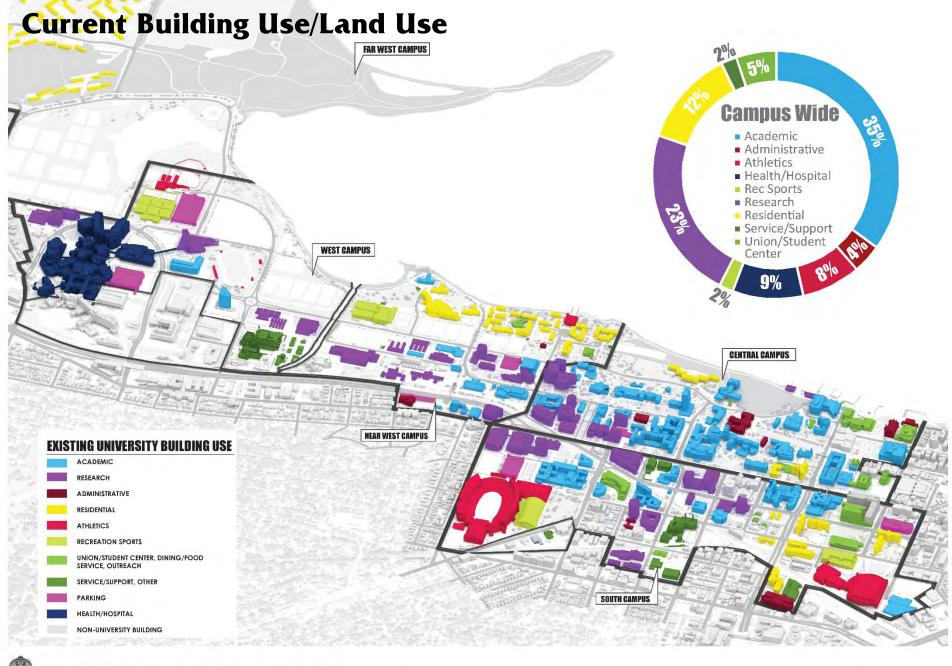


## 2005 Campus Master Plan, Recreating Ourselves In Place

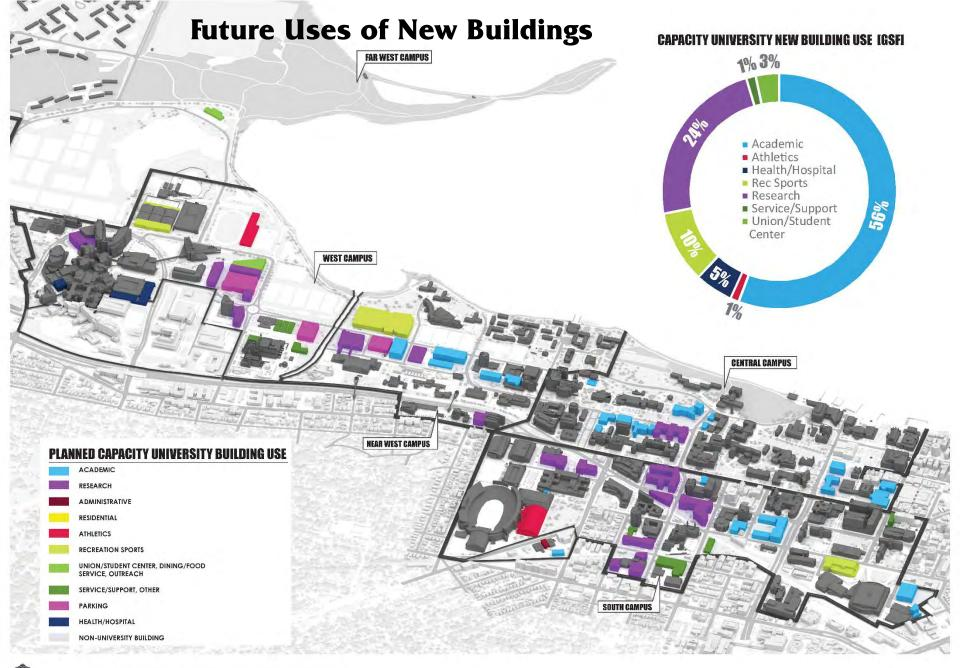




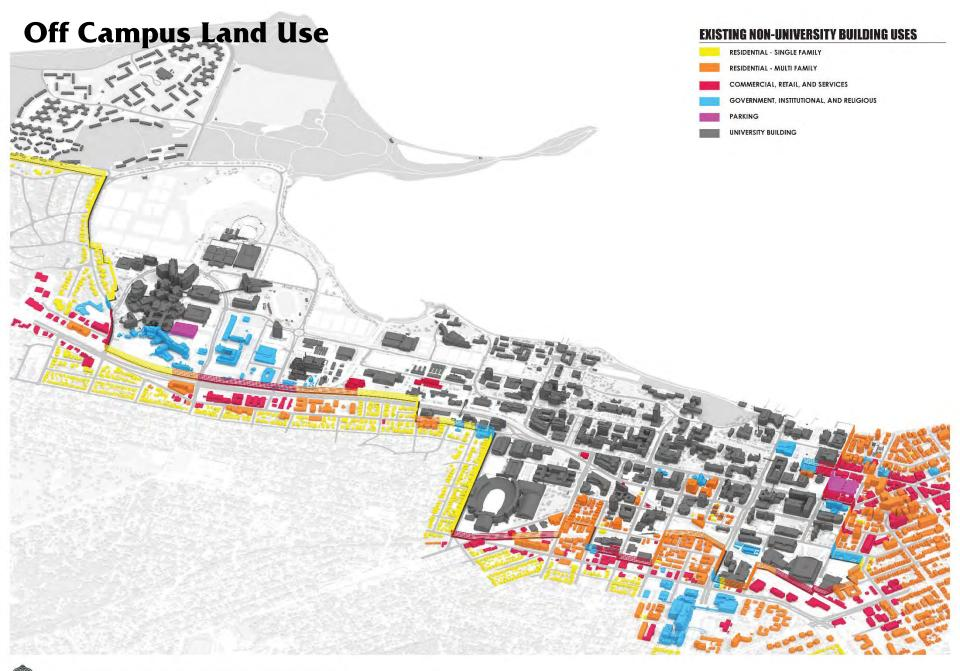




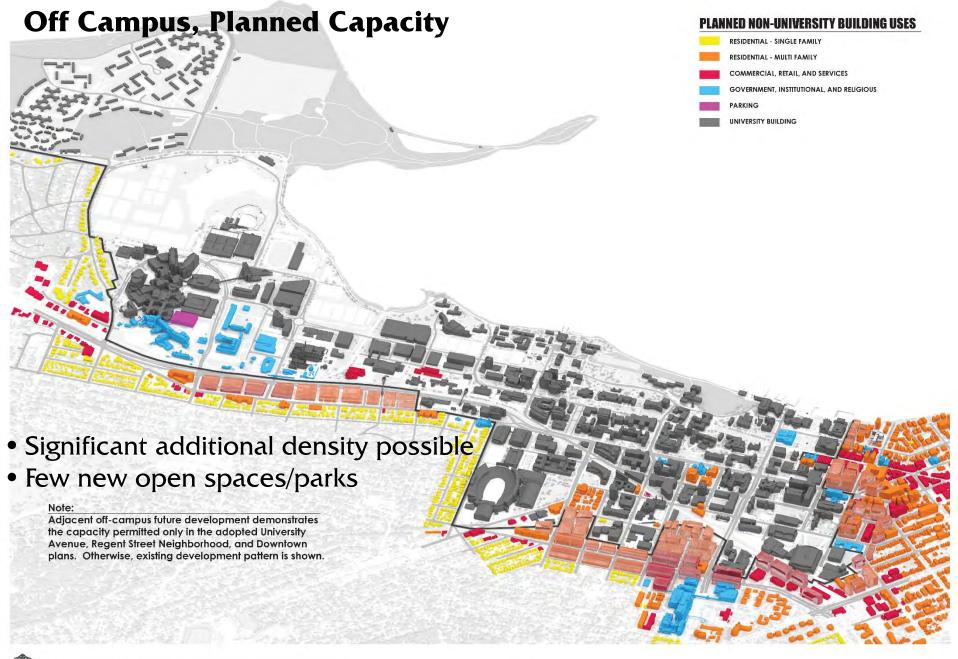














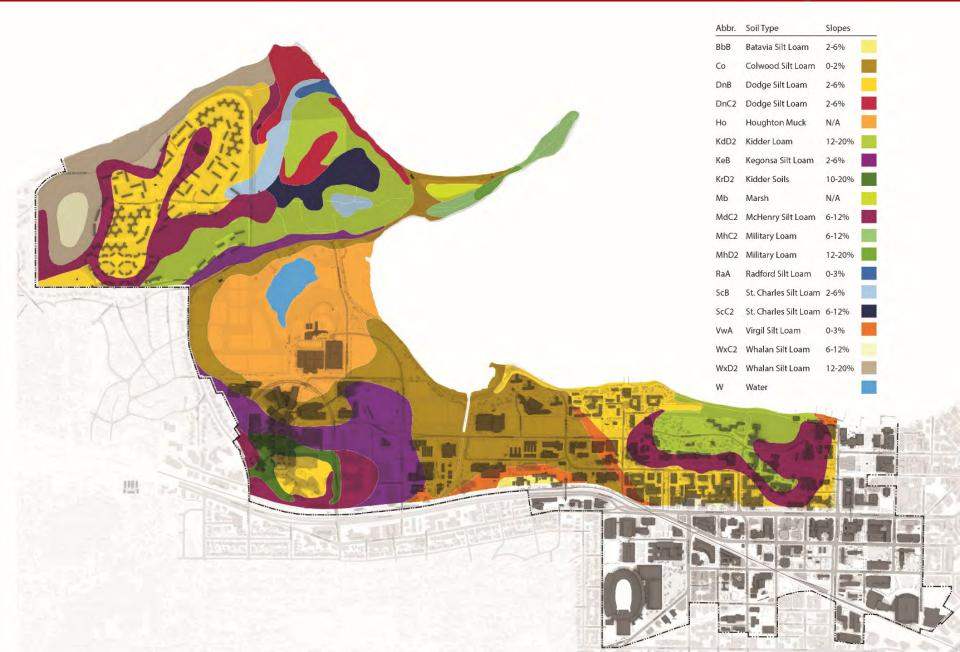
#### **Landscape Master Plan Goals - DRAFT**



- 1. Protect and enhance open spaces and create new gathering spaces.
- 2. Maintain lands in the Lakeshore Nature Preserve as natural areas that support our mission of teaching, research and outreach.
- 3. Protect and enhance known historical cultural landscapes, quadrangles and courtyards.
- 4. Establish open space design principles to guide growth on campus.
- 5. Provide a campus environment that supports physical, emotional, and psychological well being.
- 6. Enhance the campus as a living laboratory for teaching, learning and research.
- 7. Strength the campus connection to Lake Mendota.

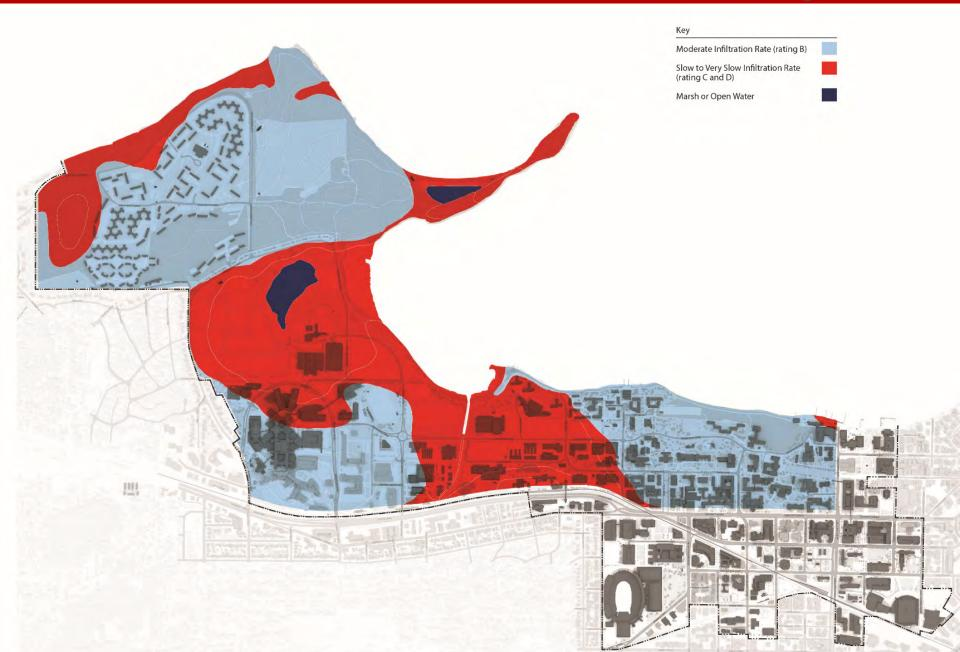
### **Campus Soils Types Analysis**





## **Infiltration Analysis**





# **Tree Canopy Analysis**





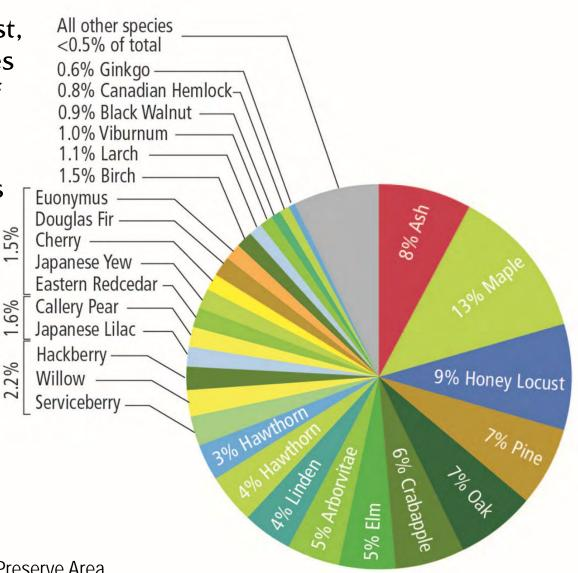
### **Tree Species Composition\***



 Ash, maple, honey locust, pine, oak and crabapples account for over 50% of trees on campus

Approx. 15% evergreens

74 documented tree species on campus

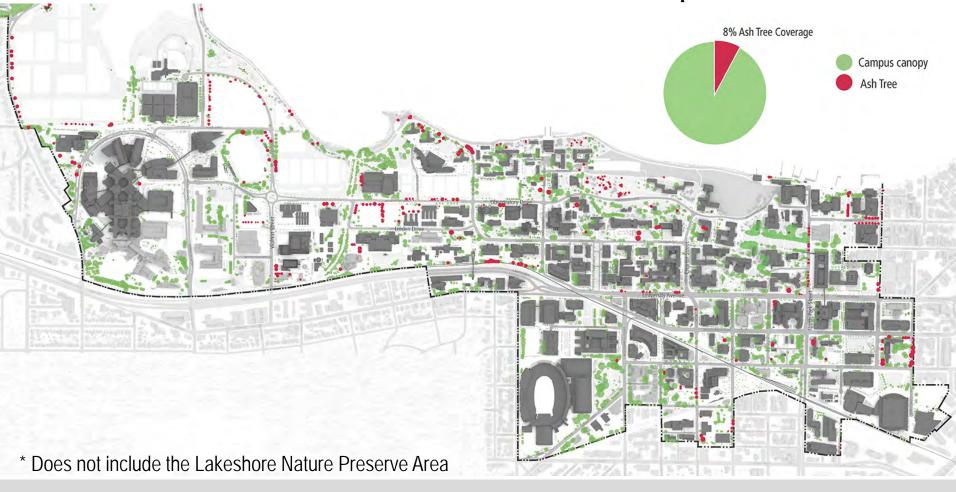


\* Does not include the Lakeshore Nature Preserve Area

#### **Projected Ash Tree Loss**

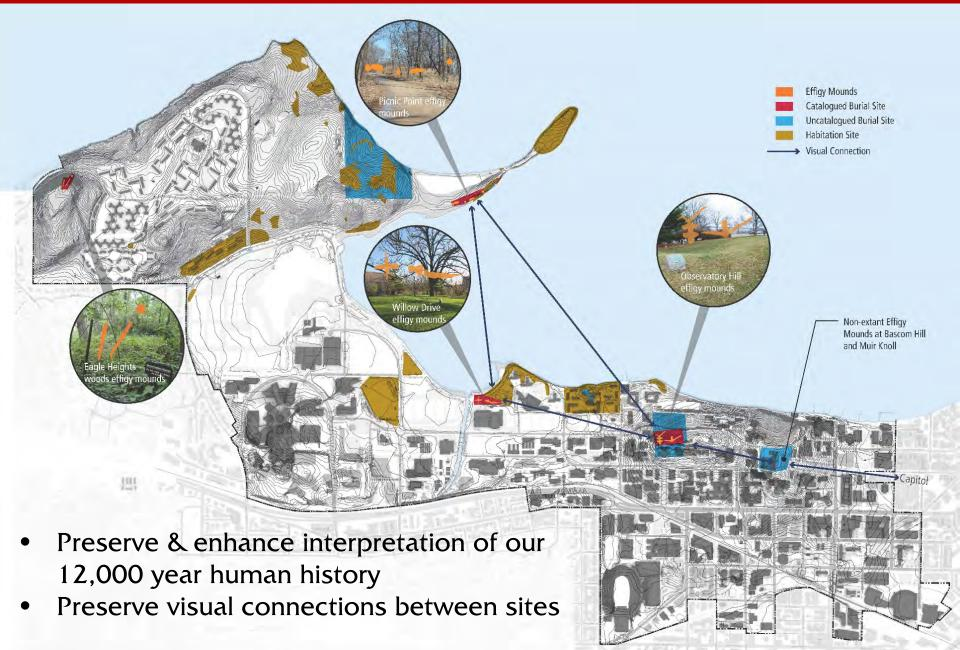


- Currently 8% ash on developed campus; down from over 13% in 2006
- Have removed 197 ash across campus with new projects or as they become hazard trees; still have 289 ash across campus\*



#### **Native American Habitation & Mound Sites**







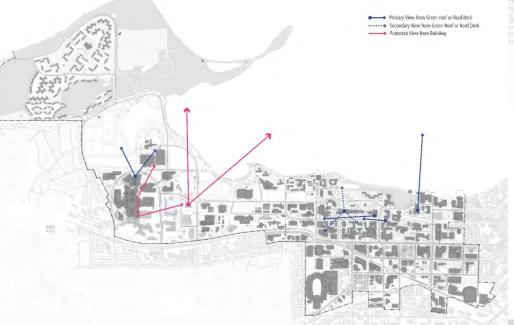
### **Campus Viewsheds Analysis**

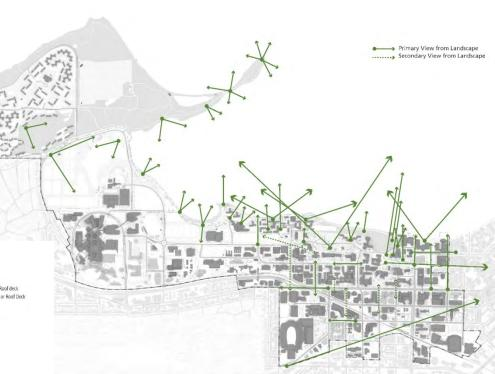


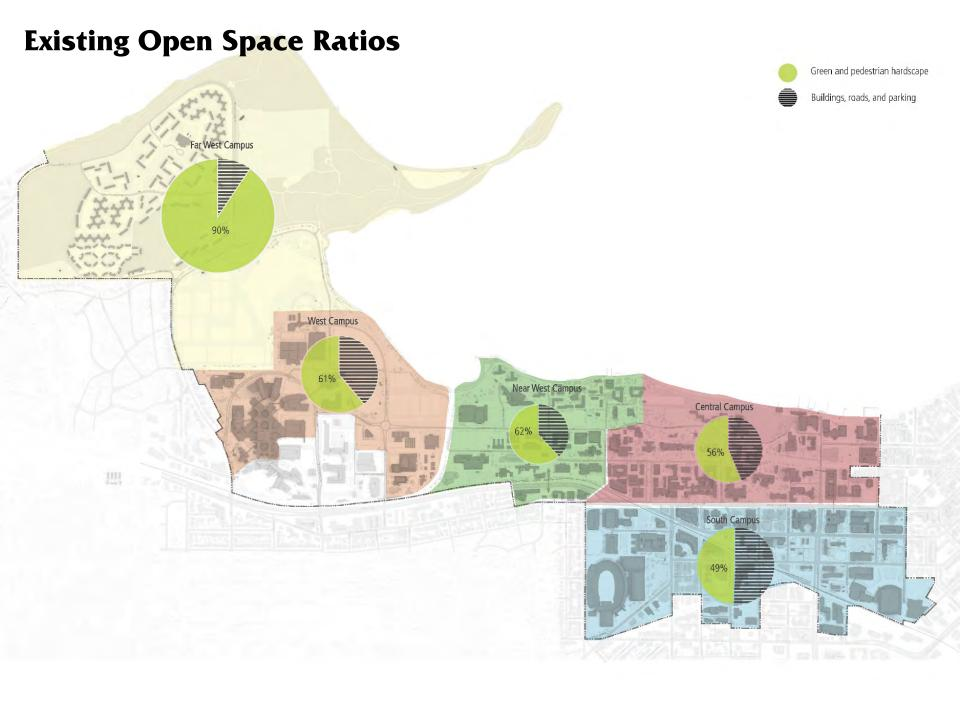
 Preserve and enhance views to Lake Mendota

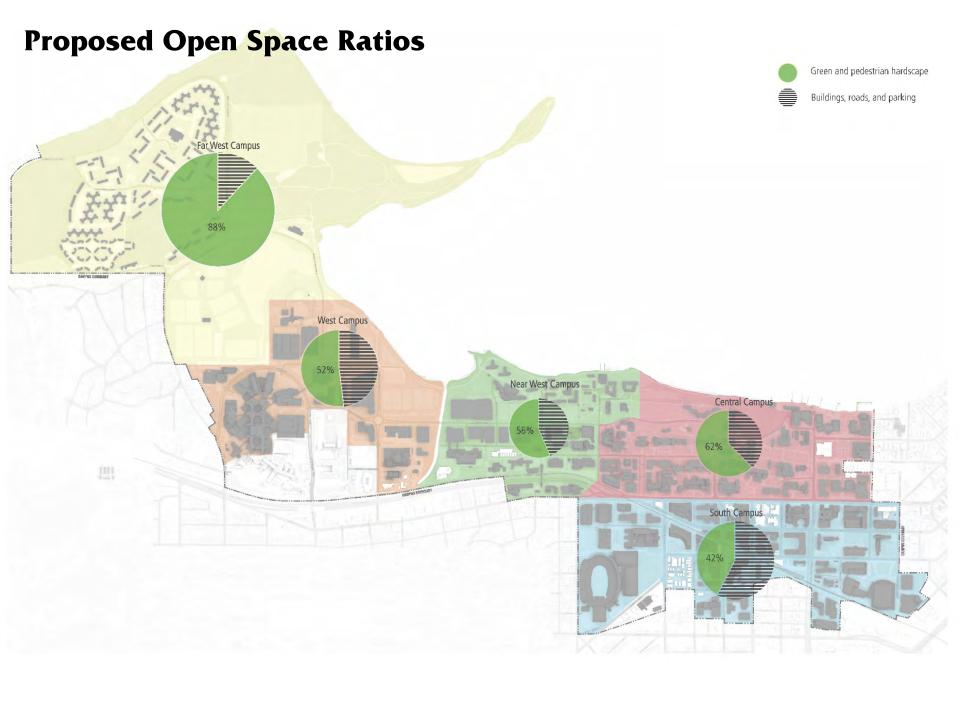
 Preserve and enhance the view to the Capitol building

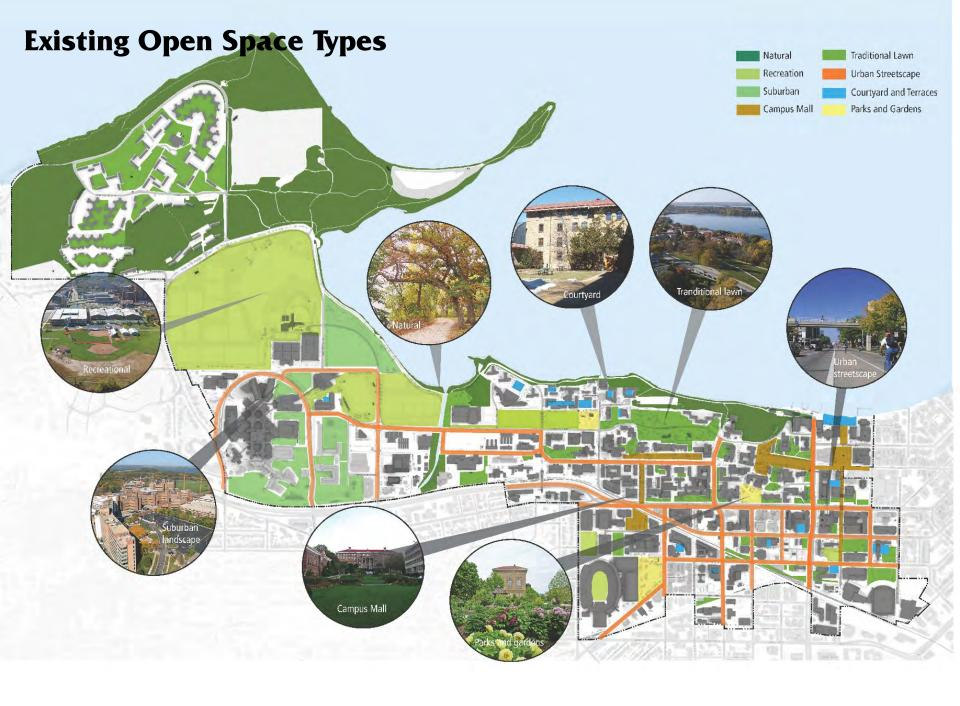
Preserve and enhance inner campus views





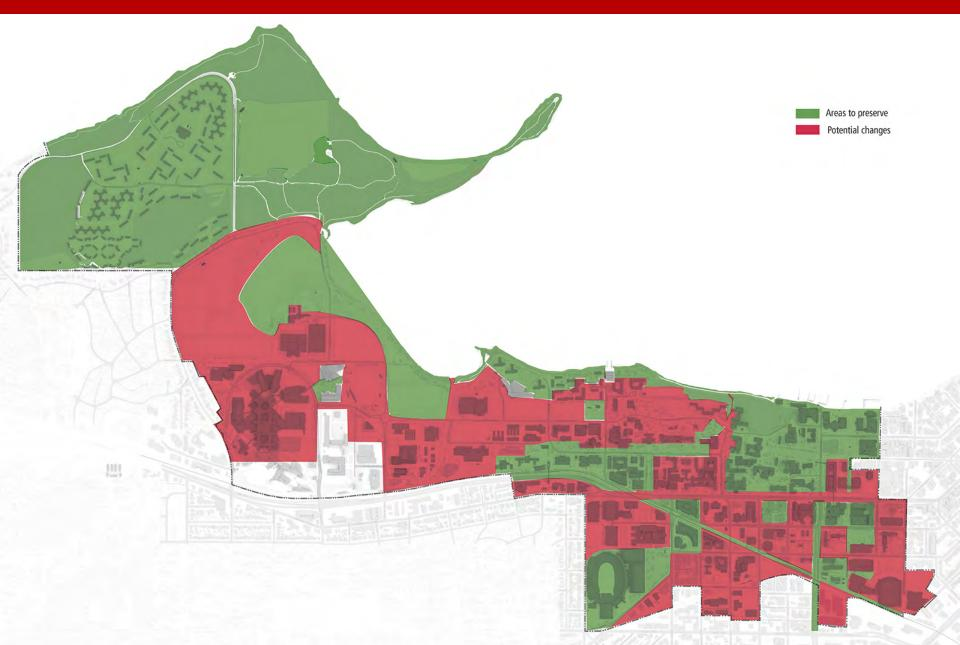






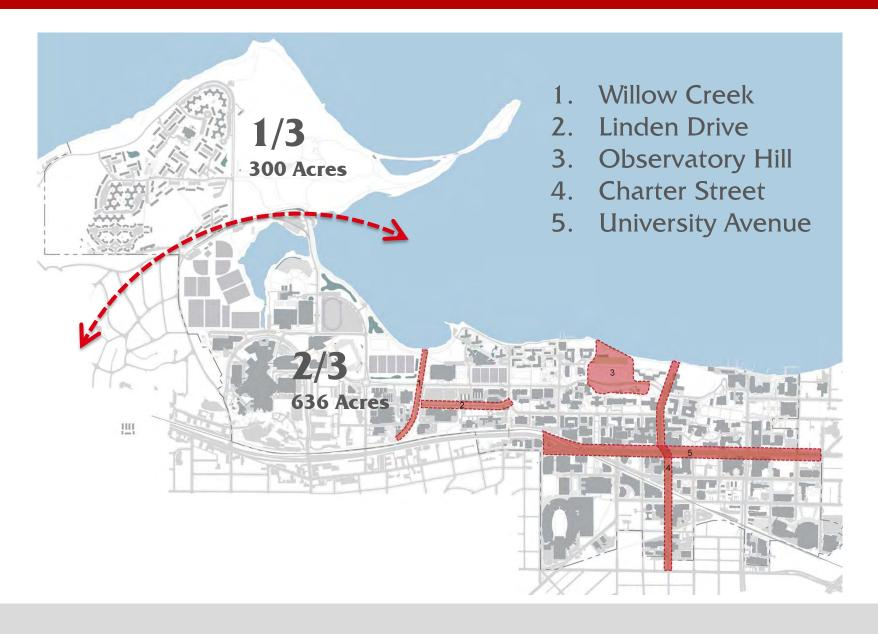
## **Landscape Areas – Preservation vs. Potential Change**





### **Landscape Focus Areas**





#### **Stormwater Management Goals**



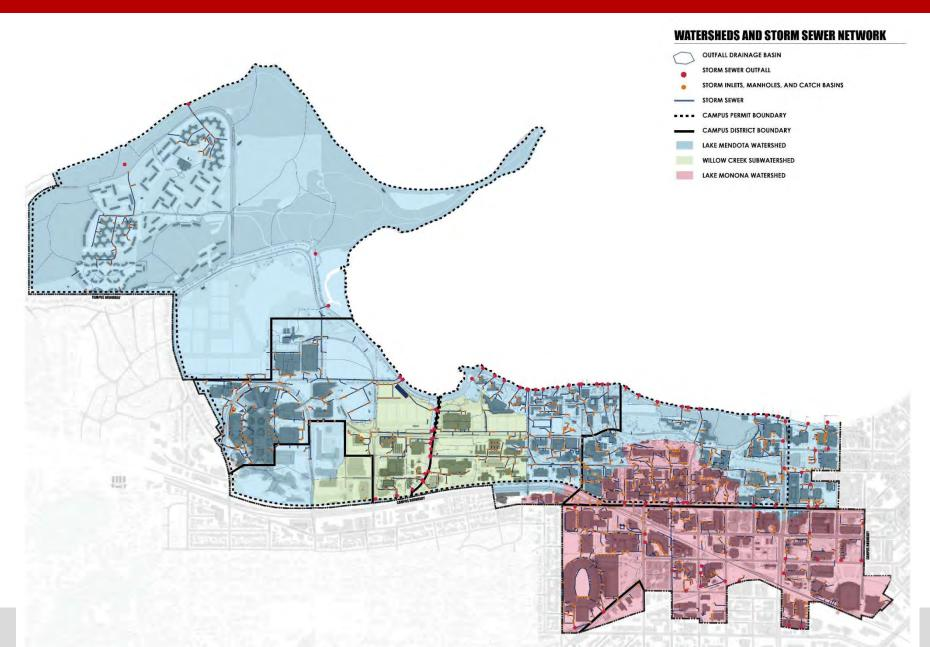
- 1. Become a recognized leader in green infrastructure among similar institutions, and within Dane County.
- 2. Work collaboratively with others in the region to achieve the ultimate goal of a healthy Yahara Lakes ecosystem.
- 3. Foster stewardship of the natural resources on and around the UW-Madison campus.
- 4. Increase pervious area on campus to 70% (currently at 63% pervious).





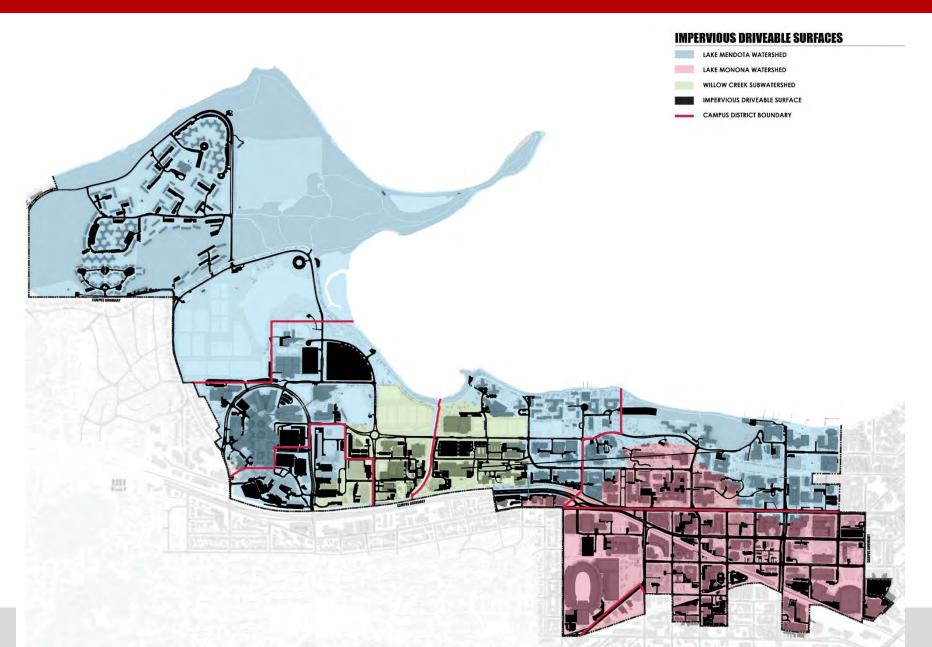
#### **Stormwater – Watersheds & Storm Sewers**





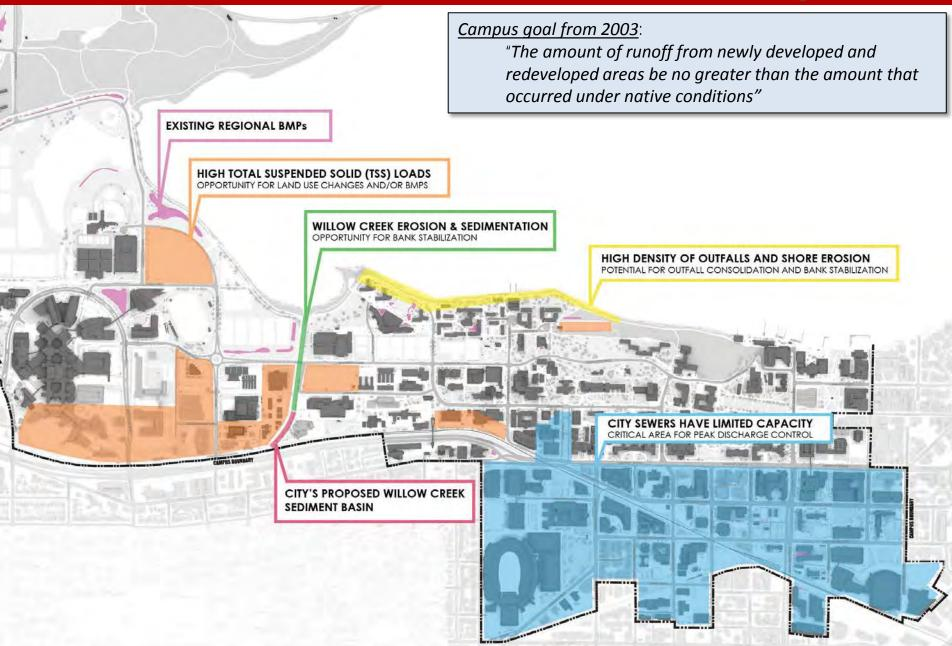
## **Stormwater – Impervious Areas**





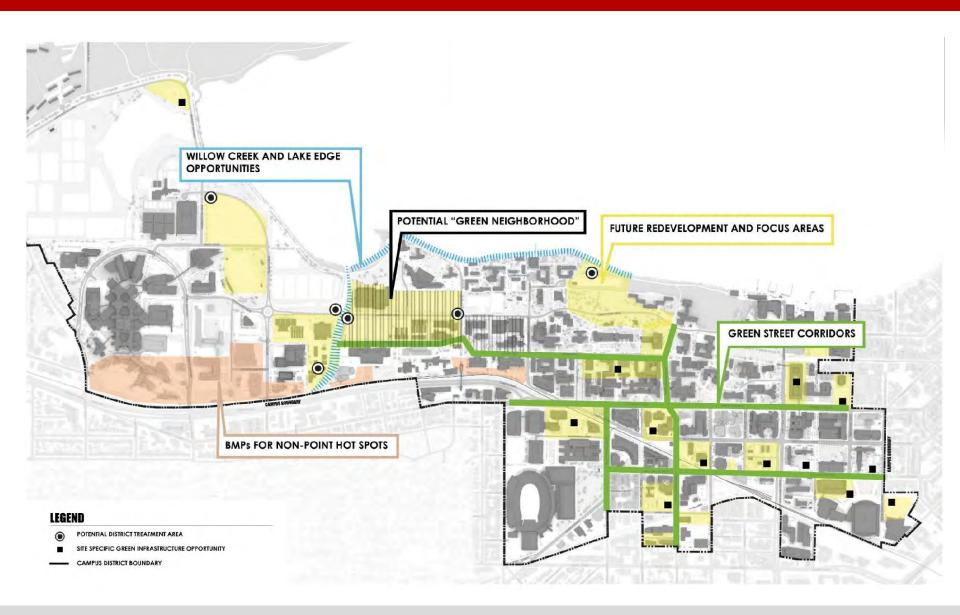
## Stormwater Management – Analysis, Existing BMP's





## **Green Infrastructure Opportunities**



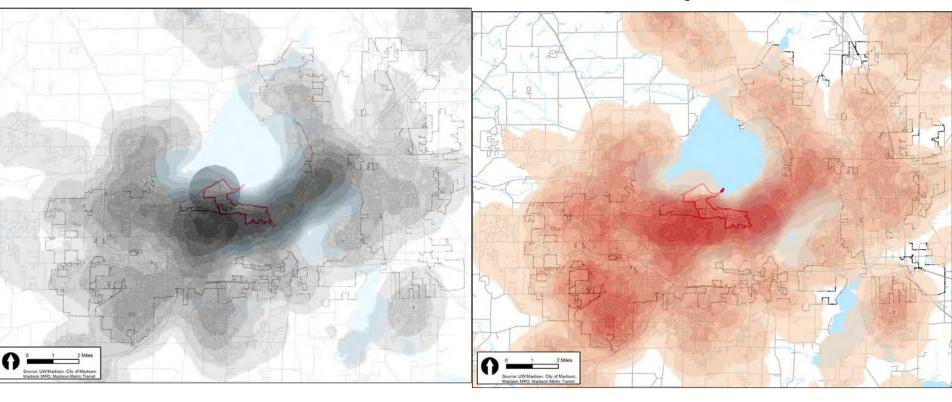


## **Trip Origination Maps**



### **UW Faculty & Staff**

## **UW Hospital Staff**



Approx. 21,700

Approx. 7,400

#### **Transportation Improvements Since 2005**



#### **LEGEND**



#### **BICYCLE IMPROVEMENTS**

- 1. Campus Dr. Path
- 2. Extension of Southwest Bike Path ("Missing Link")
- 3. Bicycle Lanes on Walnut St.
- 4. Bicycle Lanes, Traffic Calming on Highland Ave.
- 5. Bicycle Lanes on Observatory Dr. and University Bay Dr.
- 6. Bicycle Lanes on Randall Ave.
- 7. Bicycle Signal Added

#### PEDESTRIAN IMPROVEMENTS

- 1. East Campus Mall
- 3. Signal and Crosswalk on University Ave. at MSC/WID
- 4. Signal and Crosswalk on University Ave. at East Campus Mall
- 5. Signal and Crosswalk on Johnson St. at Orchard St.
- 6. Traffic Calming and Streetscape Improvements on Johnson St.



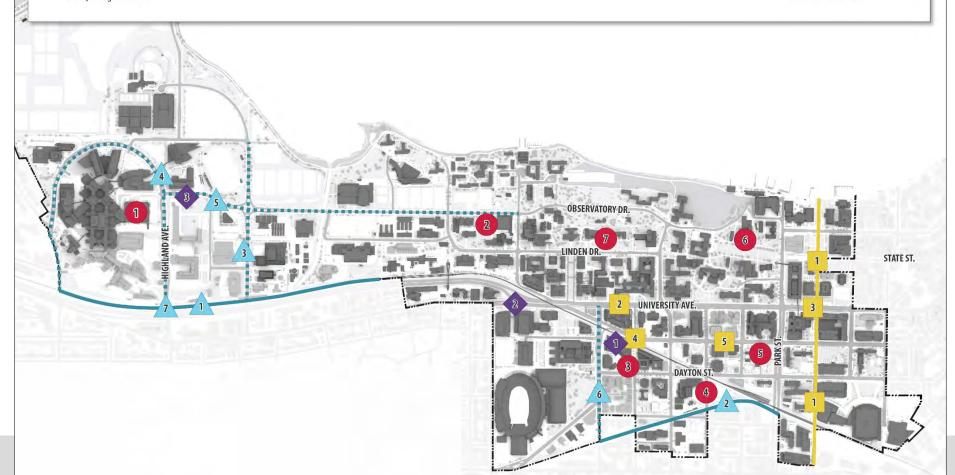
#### **ROADWAY IMPROVEMENTS**

- 1. Vacation of Johnson St. (Randall Ave. to Campus Dr.)
- 2. Reconfiguration of Intersection of University Ave. and Campus Dr.
- 3. Extension of Observatory Dr.
- 4. Ramp Improvements at Highland Ave.



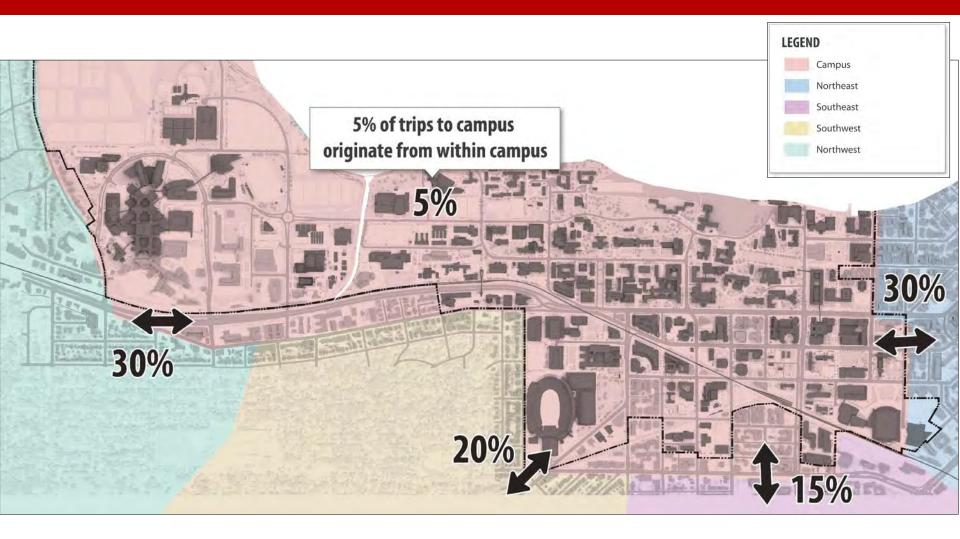
#### PARKING IMPROVEMENTS

- 1. CSC Visitor Ramp Expansion
- 2. Steenbock Ramp (Lot 36) Expansion
- 3. Union South Ramp
- 4. Two Surface Parking Lots Added
- 5. Surface Parking Lot Added
- 6. Parking Added Under School of Education Green Roof



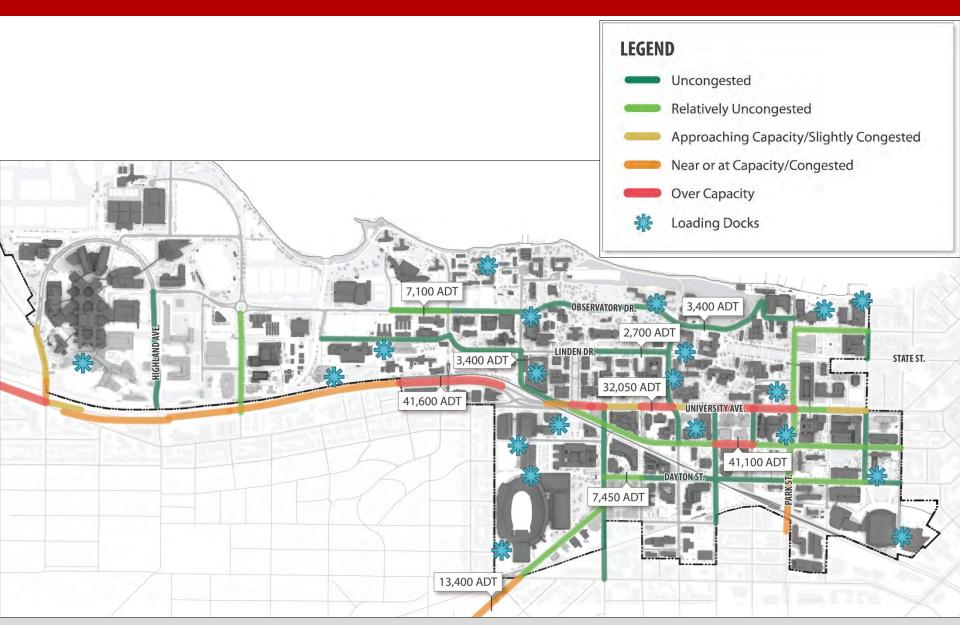
# **Travel to Campus: Trip Distribution**





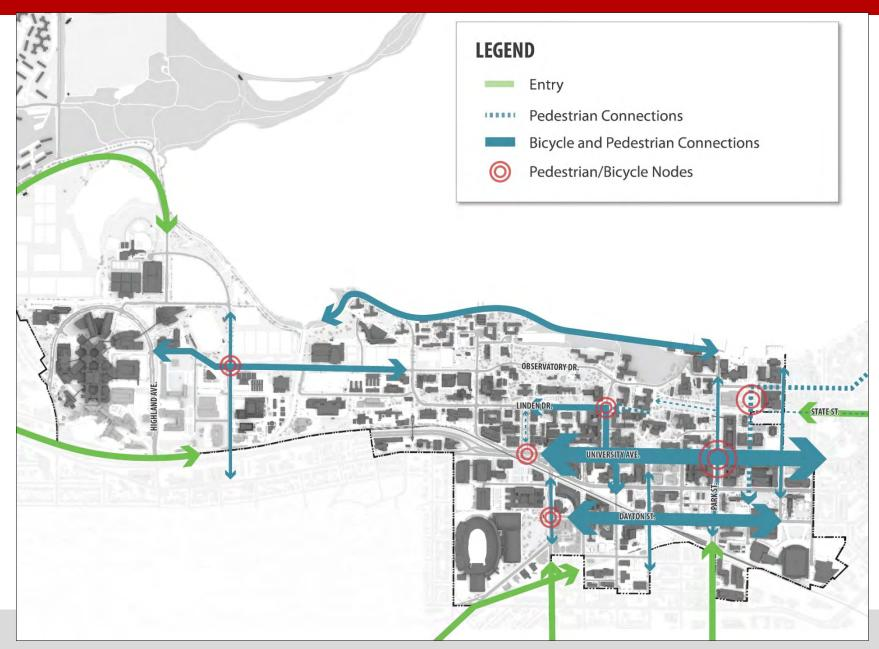
# **Vehicle Congestion on Local Streets**





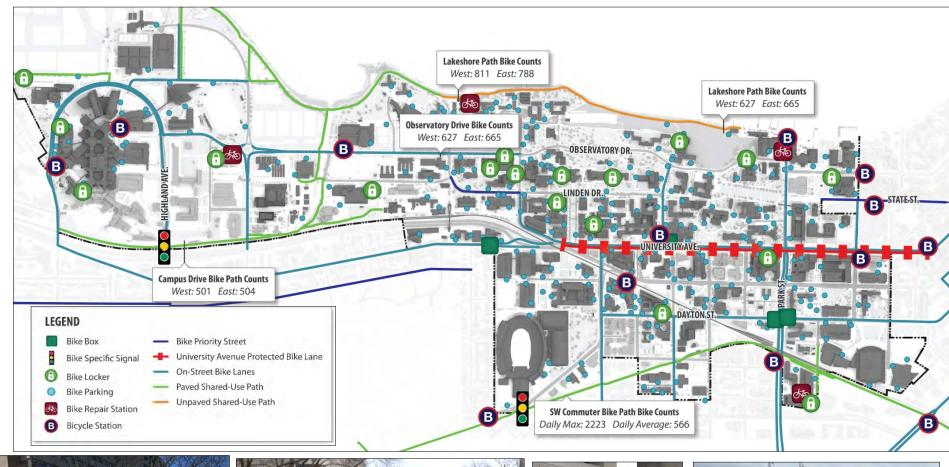
# **Non-motorized Connectivity**





# **Bicycle Network & Facilities**













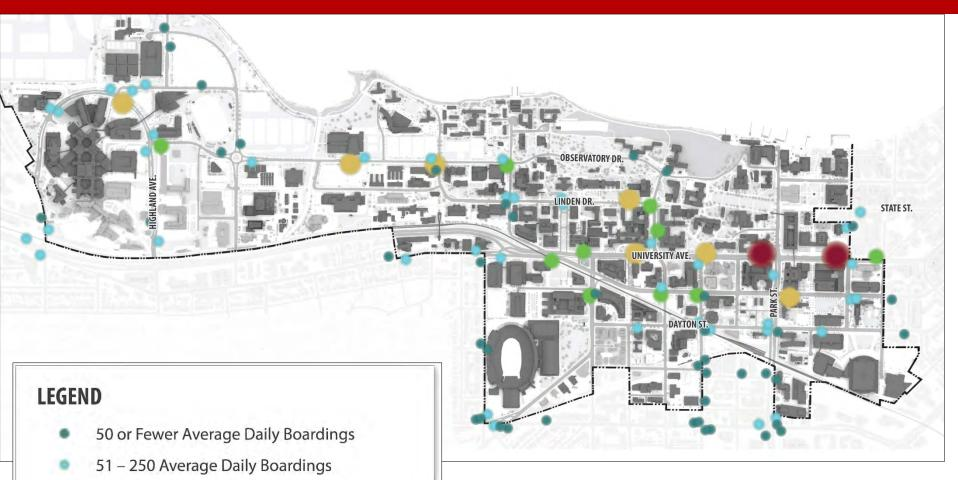
# **Transit Boardings**

251 – 500 Average Daily Boardings

501 – 1,000 Average Daily Boardings

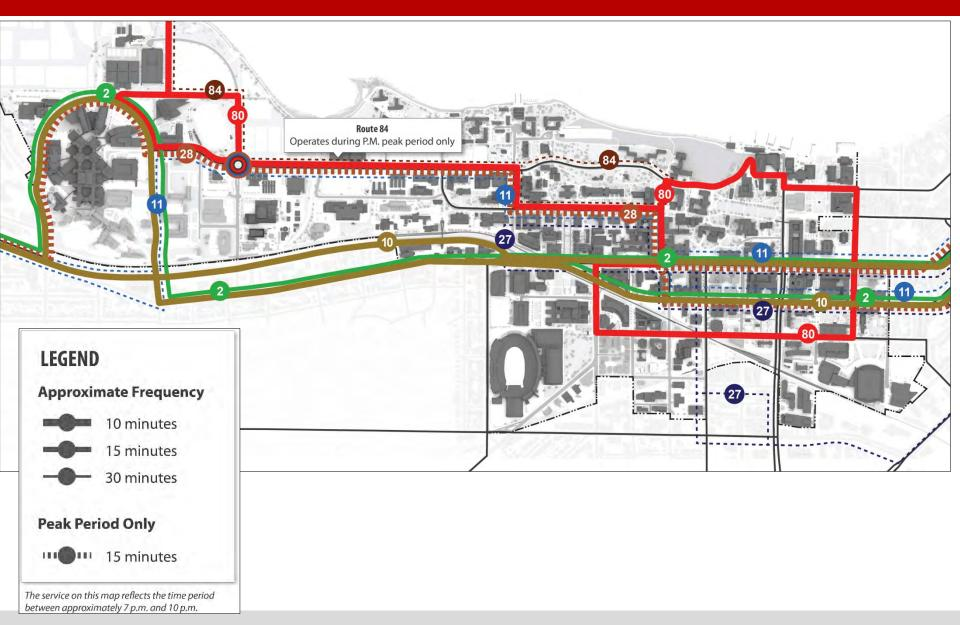
More than 1,000 Average Daily Boardings





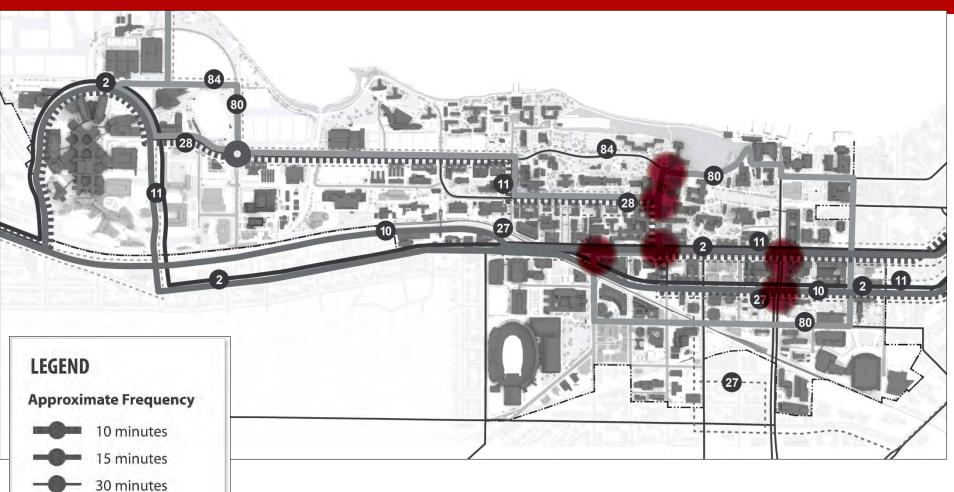
#### **Peak Transit Service**





# **Locations with Transit Delays**





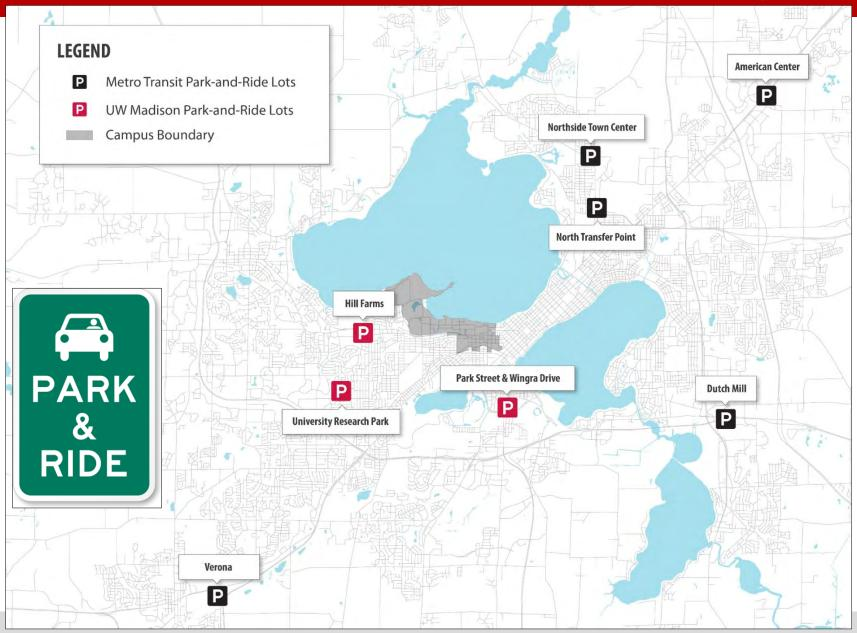
The service on this map reflects the time period between approximately 7 p.m. and 10 p.m.

15 minutes

**Peak Period Only** 

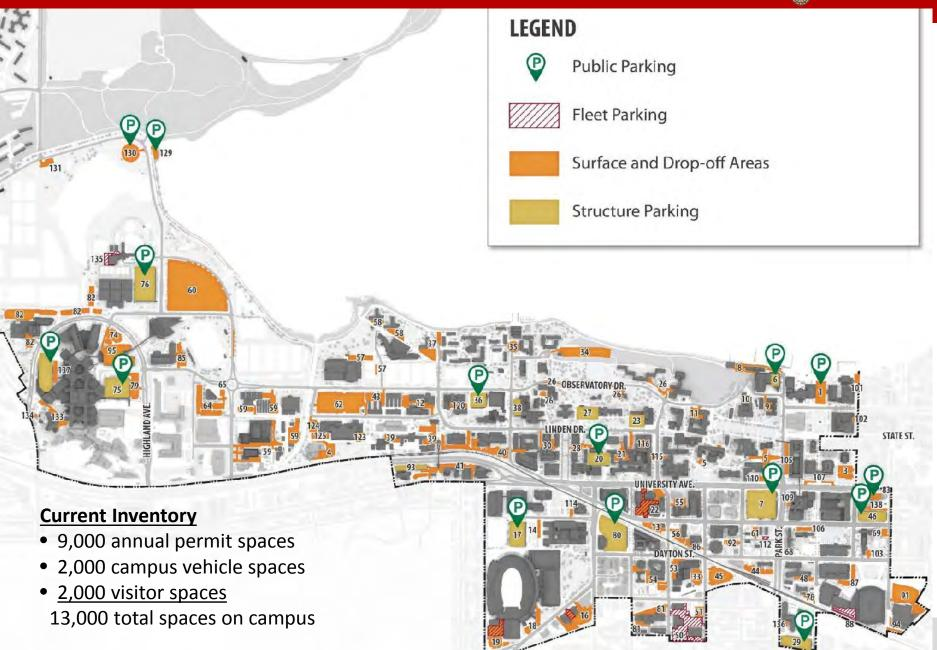
#### **Park and Ride Facilities**





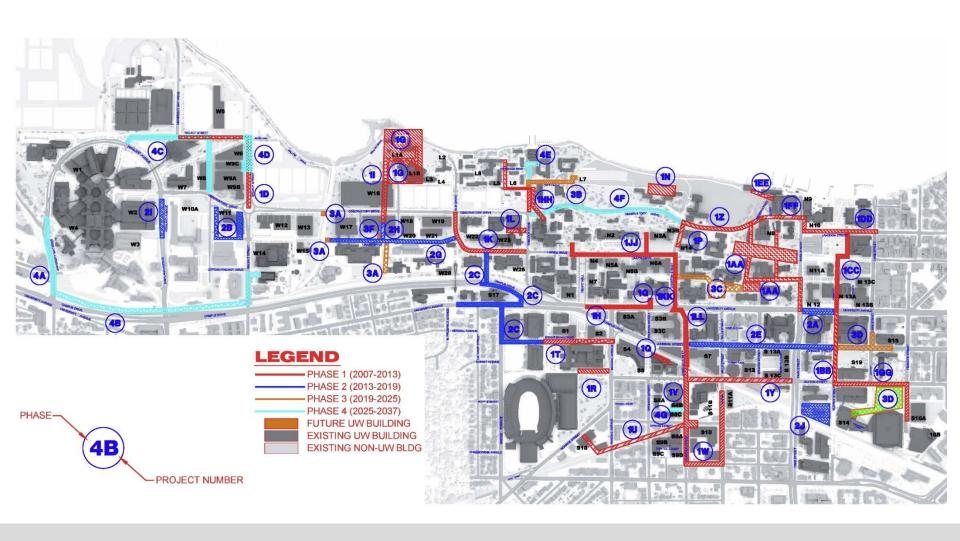
#### **Transportation Plan – Parking Supply**





#### **Utilities Master Plan**





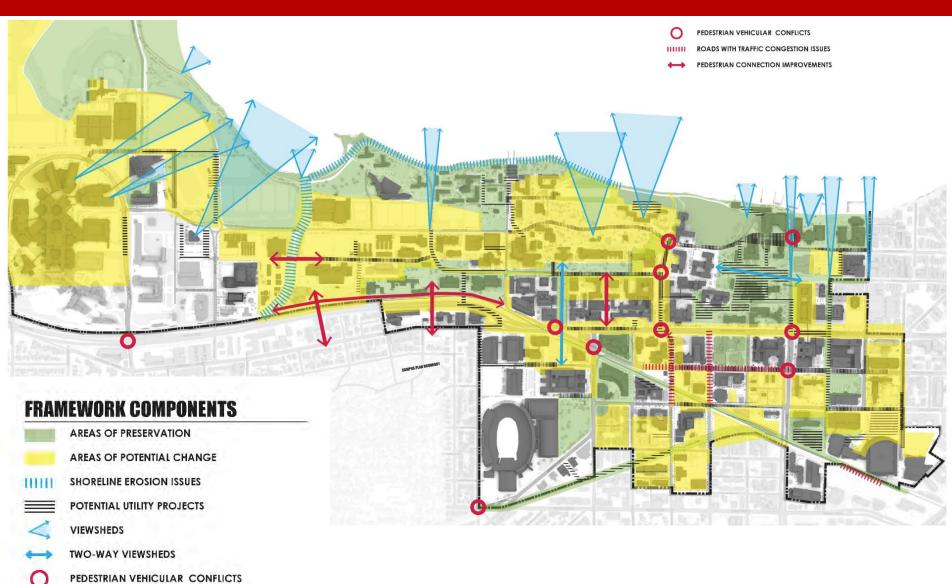
#### **Draft Framework Plan**

**ROADS WITH TRAFFIC CONGESTION ISSUES** 

PEDESTRIAN CONNECTION IMPROVEMENTS

пппп





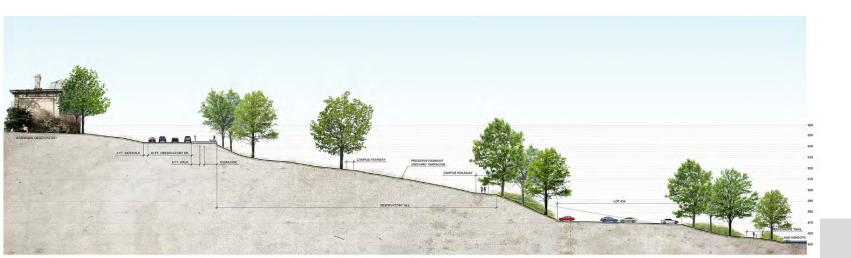
#### AGENDA



- 1. Scope & Schedule of the Master Plan
- 2. Planning Principles & Draft Goals
- 3. Background & Analysis Information
- 4. City Staff & Public Review Process
- 5. Formal Approval Intent & Process
- 6. Q&A







# **Campus Master Plan Schedule**

#### Neighborhoods/City Staff



•	Joint West Committee	Aug/Oct/Dec. 2014
		March/June/July/Aug 2015

•	Joint Southeast Committee	Sept 2014
		Jan/March/May/July/Oct 2015

•	City staff	coordination	to date
---	------------	--------------	---------

	y ottom coordinates to detect	
•	Joint Public Works	Sept. 2014, March/June 2015
•	Planning, Zoning & Engineering staff	Oct. 2014
•	Traffic & Stormwater Engineering staf	f April 2015
•	Planning staff	May/July 2015

•	Regent Neighborhood Assoc. (scope overview)	May 2015
•	Sunset Village (scope overview)	June 2015

Plan Commission overview scope & analysis
 Aug. 24, 2015

# **Campus Master Plan Schedule**



#### Proposed future meetings:

- Joint Southeast Campus Area Committee (monthly)
- Joint West Campus Area Committee (monthly)
- Joint Public Works (quarterly)
- City staff in Planning, Zoning & Engineering & Traffic Engineering
- Neighborhoods
  - Capitol Neighborhoods
  - Greenbush
  - Vilas
  - Regent
  - Dudgeon-Monroe
  - Sunset Village
  - Village of Shorewood Hills
- Plan Commission
  - Introduction (Aug. 2015)
  - Concept review (spring 2016)
  - Final approval (fall/winter 2016)

# **Campus Master Plan Schedule**



#### Proposed future meetings:

- Urban Design Commission (design guidelines & review board)
- Pedestrian, Bicycle & Motor Vehicle Commission
- Board of Public Works
- Transit & Parking Commission
- Others??

=======

Committees/commissions recommend action to Plan Commission.

Plan Commission recommends action to Common Council.

Common Council reviews & adopts.


#### AGENDA



- 1. Scope & Schedule of the Master Plan
- 2. Planning Principles & Draft Goals
- 3. Background & Analysis Information
- 4. City Staff & Public Review Process
- 5. Formal Approval Intent & Process
- 6. Q&A







# **Zoning Approval Intent**



- Open & transparent participatory planning process by all stakeholders
  - University faculty, staff, students & alumni
  - University leadership & shared governance committees
  - Neighbors, neighborhood associations and community residents
  - City of Madison staff
- Meet requirements of the Campus-Institutional Zoning District
- Approval by UDC of Campus Design Guidelines
- Approval by UDC of Design Review Board process & members
- Approval of the 2015 Campus Master Plan
  - Plan Commission
  - Common Council

#### Interactive Website: <u>www.masterplan.wisc.edu</u>





UNIVERSITY OF WISCONSIN - MADISON

#### 2015 Campus Master Plan Update

Facilities Planning & Management

About

Current Information

Community Input

2005 Campus Master Plan

Historic Campus Plans

FAQ's





Your voice is important and we want to hear from you! Join our campus community and provide feedback to plans, upload imagery, identify special locations on maps and see what others are thinking!

Welcome to the website of the 2015 Campus Master Plan Update for the University of Wisconsin-Madison.

Here you will find important information related to the process and how you can make your voice and ideas heard. This site will be continually updated throughout the process and is designed to answer questions about the Campus Master Plan Update and encourage community and campus participation through its two-year development.

The need for a Campus Master Plan is rooted in Wisconsin Statutes 13.48(1), which requires all institutions to develop a long range facilities plan. UW Board of Regents policies also include planning principles that require facilities be planned to be responsive to programs and the way they are delivered: that our physical environment is planned

#### **IMPORTANT NEWS & DATES**

Inside UW news article - 11/04/14

#### Public Informational Meetings:

Open House #1A - April 28, 2015

Cooper Hall ( School of Nursing) 701 Highland Ave Rm.1121 6-8 pm

Open House #1B - April 29, 2015

Mechanical Engineering 1513 University Ave Rm 1106 5-7 pm

Open House #2 -- Week of Sept. 14, 2015 Open House #3 -- Week of Jan. 25, 2016



# 2015 UW-Madison Campus Master Plan Update

masterplan.wisc.edu



September 15, 2015 7-9PM
Health Sciences Learning Center (HSLC) Rm 1325
750 Highland Avenue

#### Public Open House #2B

September 16, 2015 7-9PM Gordon Dining and Event Center Rm. Sonata 770 W. Dayton Street



UW-Madison Facilities Planning & Management 9th Floor WARF Building 610 Walnut Street 608-263-3000 www.fpm.wisc.edu



# **Comments & Questions**

