

## South Capitol District Planning Committee

- Overview for Plan Commission -









CITY O MADISON, W SOUTH CAPITOL TRANSIT ORIENTED DEVELOPMENT (TOD)
DISTRICT PLANNING STUDY

November 24, 2014





## Study Area Map







### - Intermodal Terminal Evaluation

- Lakeshore Path Improvements
- Lake Monona Bridge Connectivity
- Gateway Intersections along John Nolen
- Wilson Street Concepts



# Intermodal Terminal Evaluation







### Intermodal Terminal: Connectivity Plan



Madison Intermodal Transit Center Connectivity Plan Streetscape Enhancements



Residential Multi-family

Rail and Trail

Streetscape Enhancement

Enhanced Intersection

Trail Linkages



## Conceptual Development Plan





### Lake Monona Multi-Use Path



# Paths and Parks: Downtown Plan Images














### Lake Monona Connections

- Bridge Concept Alternatives

# Bridges – Conceptual Imagery







# Wide Plaza Bridge



## Wide Plaza Bridge



# Wide Plaza Bridge

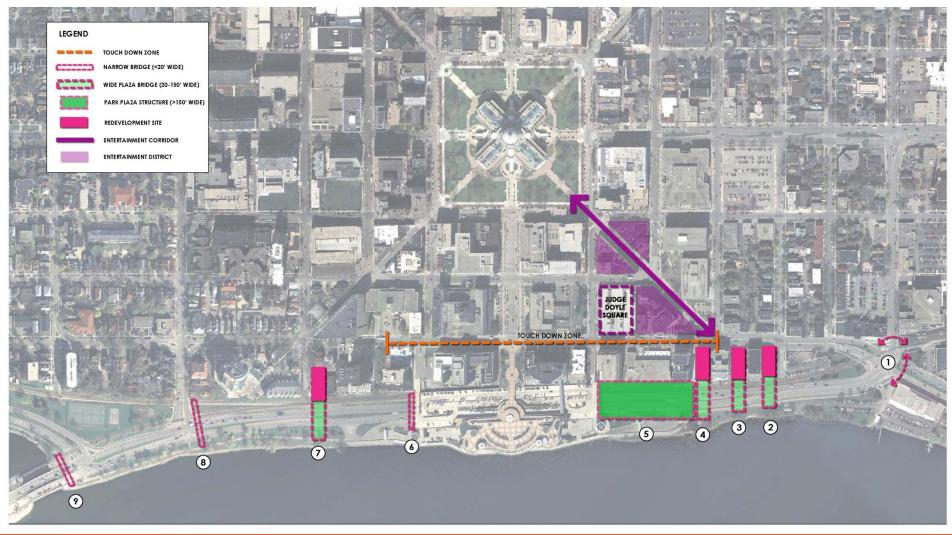








# **Bridge Concept Locations**



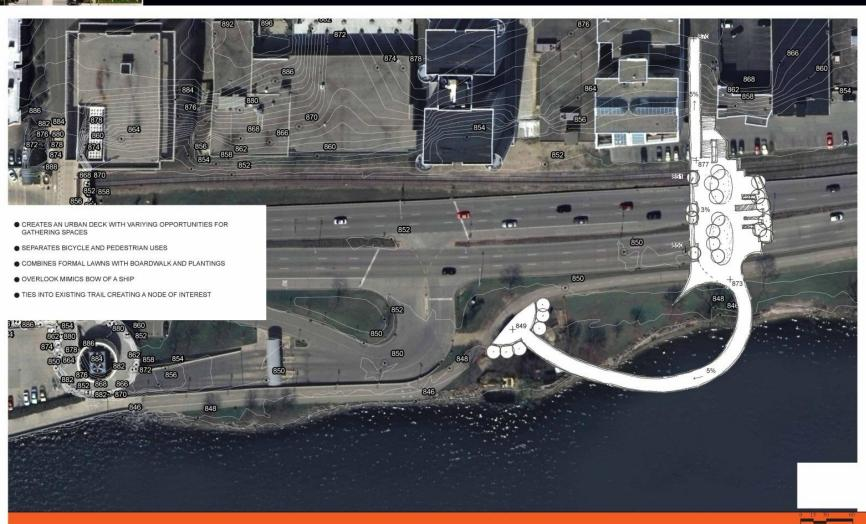


## **Bridge Location 3 Alternative 1**



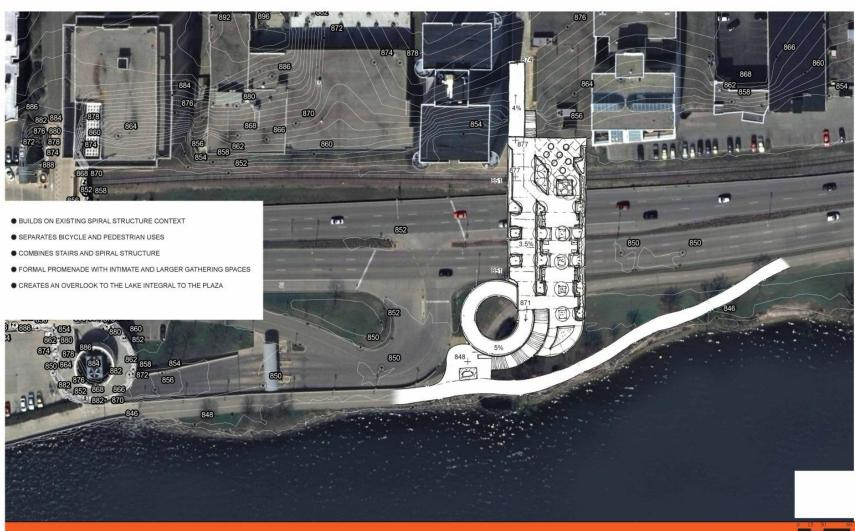


## Bridge Location 3 Alternative 2



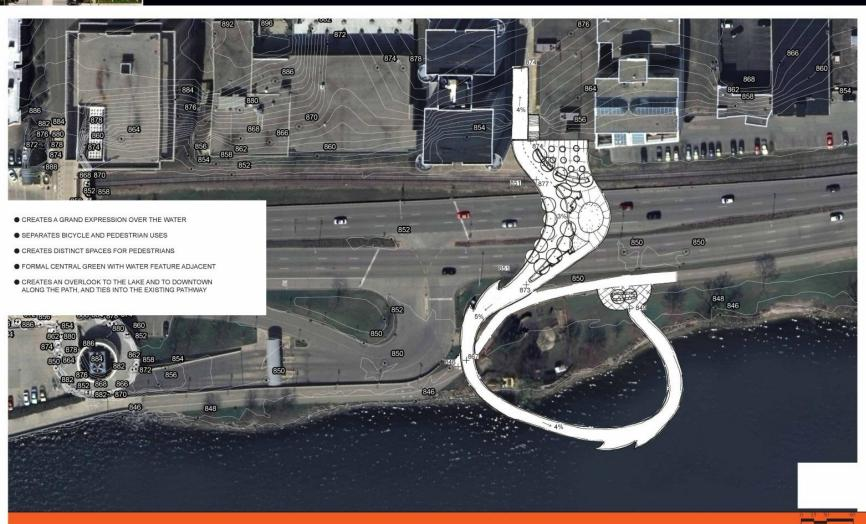


## Bridge Location 4 Alternative 1





## Bridge Location 4 Alternative 2





## Bridge Location 6 Alternative 2



# **Bridge Concepts**

# Bridge Concepts



# **Bridge Concepts**







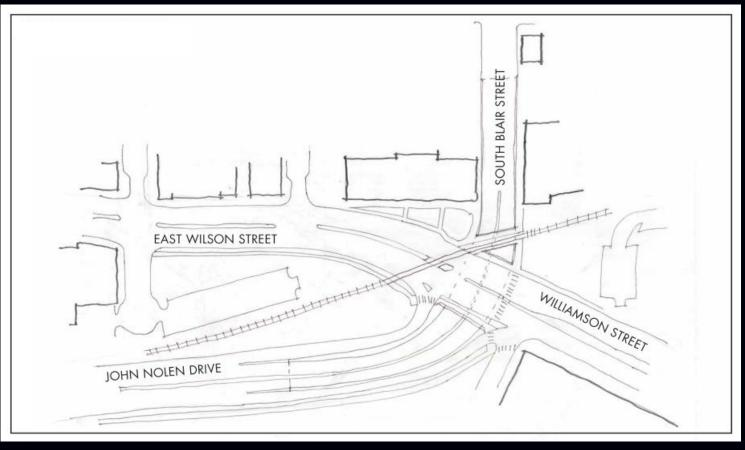


### East Gateway Concept Plans

- Williamson/Blair/Wilson/John Nolen Intersection



### JOHN NOLEN/BLAIR TUNNEL



- Separates through movements
- Reduced conflicts

- Loss of urban fabric
- Cost estimate, \$30 million
- Eliminates WB right, EB left, and SB right and left



# HOVENRING



Looking south



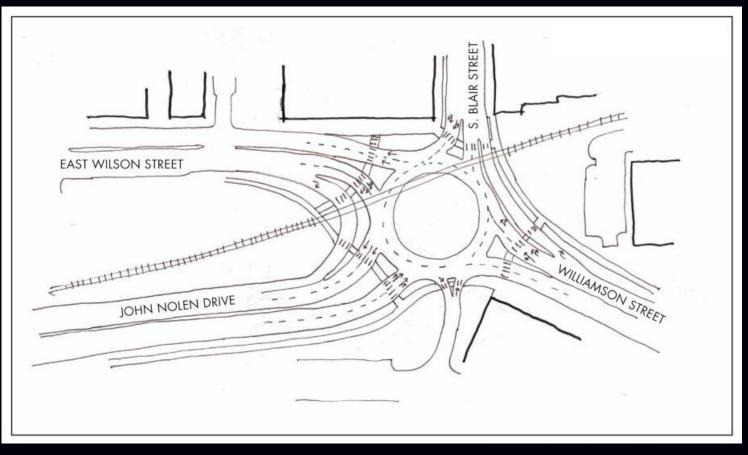
### ROUNDABOUT – HOVENRING



Looking north



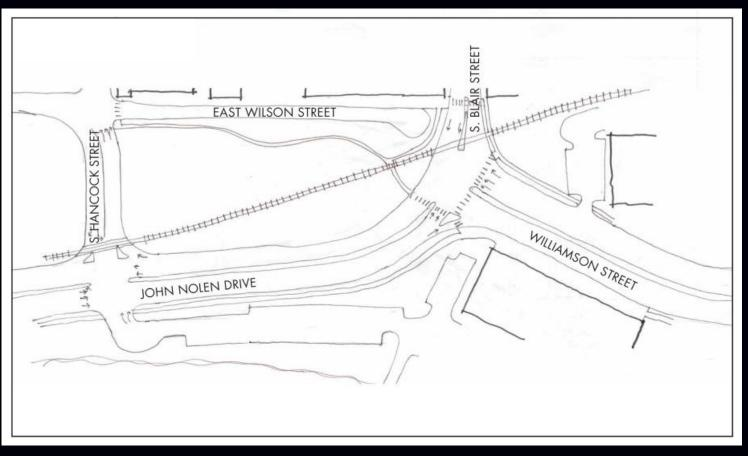
### ROUNDABOUT



- Improved access to Machinery Row
- Opportunity for a gateway element
- Bigger footprint
  - Acute angle crossing with railroad
  - Perceived "hostile pedestrian crossings"
  - Train would disrupt circulatory flow



### HANCOCK INTERSECTION



- More efficient signal operations
- Reduced conflicts
- Creates additional green space
- Improved access to Machinery Row

Additional rail crossing

# **East Gateway Concepts**



# **East Gateway Concepts**









#### Wilson Street Concepts

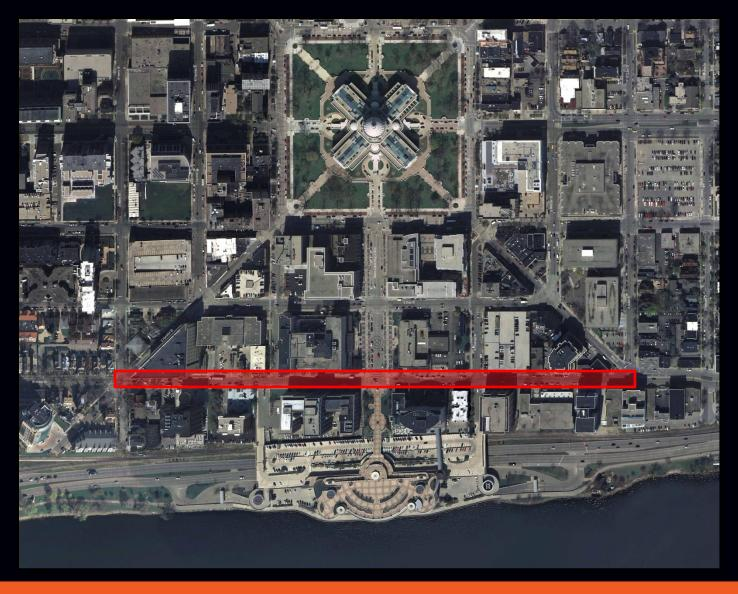


#### Wilson Street Issues

- Pedestrian safety
- Bicycle facilities both directions
- Placemaking, streetscape
- Connections to John Nolen Drive
- Redevelopment parcels
- On-street parking: business/residential (deliveries, etc.)
- One-way vs. two-way



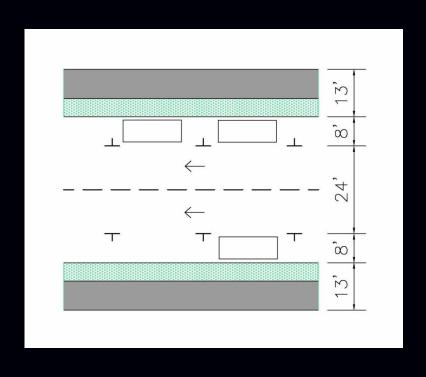
# King Street to Hamilton St





# Existing w/parking

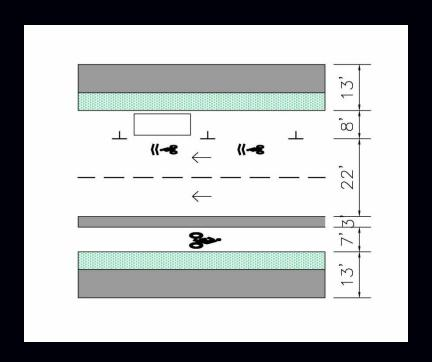
One-way





### Wilson Street: One-Way Concept

One-way



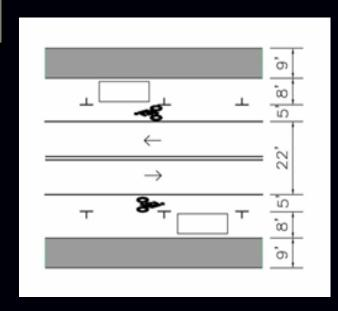
- Defined bike travel both directions
- Separated bike travel one direction
- Green space preserved
- Parking on one side

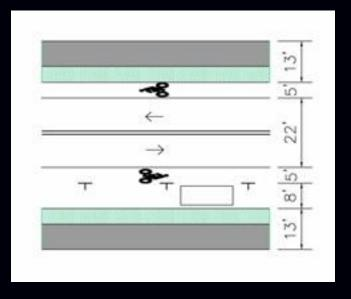
- Loss of parking
- Loading accommodations on one side



### Wilson Street: Two-Way Concepts

#### Two-way





- Defined bike travel both directions
- Green space preserved
- Parking on one side

- Loss of parking and/or green space
- Loading accommodations on one side

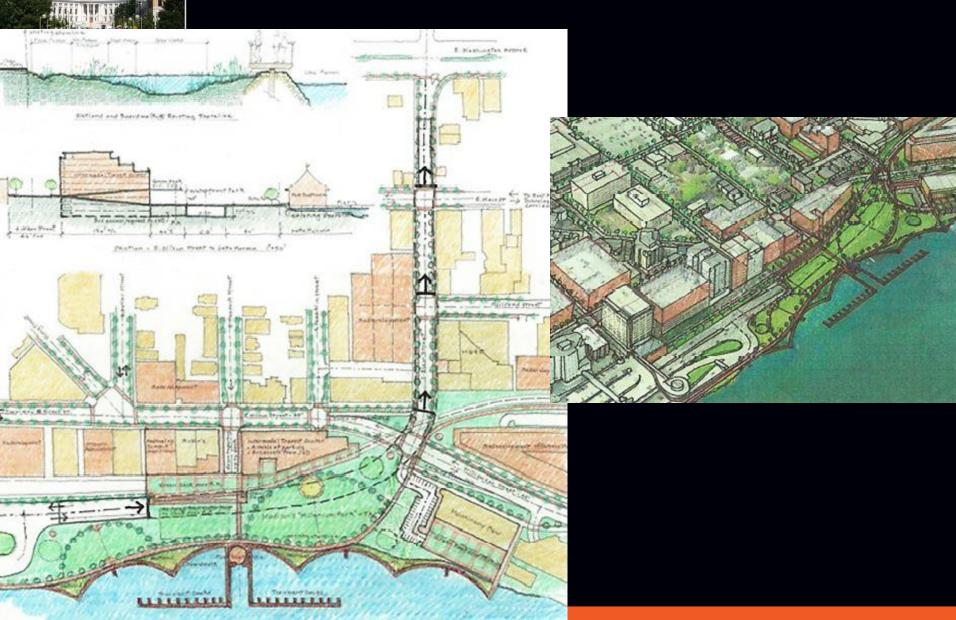


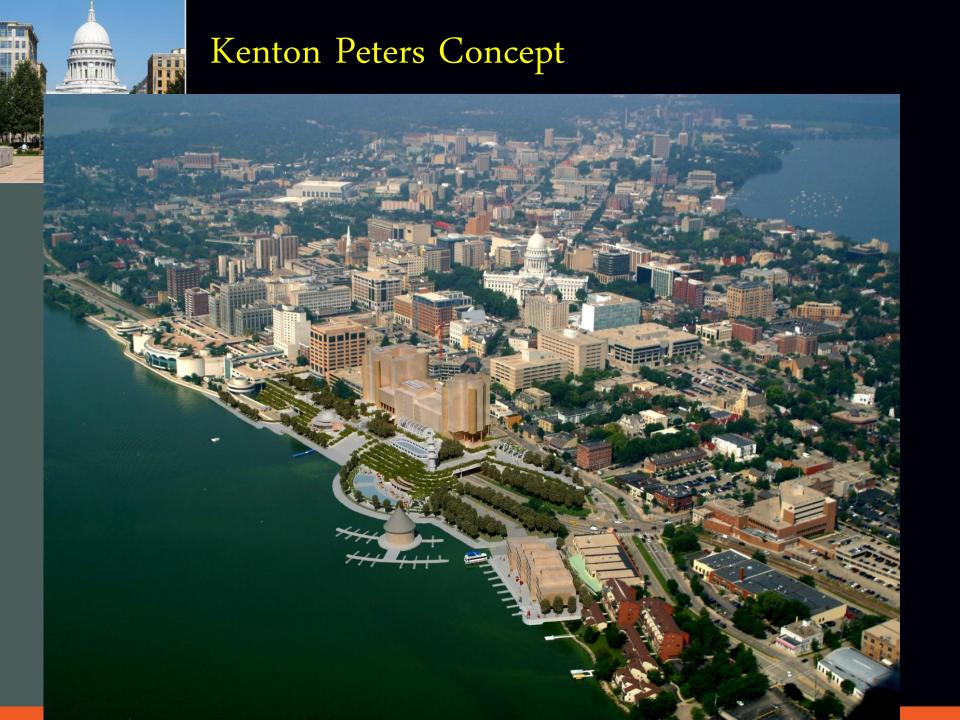
## Long Range Visions/Ideas

- SCTOD Public Process



#### Downtown Design Professionals Concept







#### Ken Saiki Concept



#### Ron Shutvet Concept





## South Capitol District Planning Committee

- Overview for Plan Commission -









SOUTH CAPITOL TRANSIT ORIENTED DEVELOPMENT (TOD)

DISTRICT PLANNING STUDY

November 24, 2014

