# Madison Landmarks Commission **APPLICATION**

Email: ascanlon@cityofmadison.com

City of Madison Planning Division

215 Martin Luther King Jr. Blvd. | Room LL.100 | P.O. Box 2985 | Madison, WI 53701-2985

Madison	215 Martin Luther King Jr. Bive	1. 1 100011 (22.22		
1. LOCATION	40 Jenifer Street/739 Willia	mson Street, Madison, WI	_ Aldermanic District:	6
Project Address		D	ate Submitted:7/21/2	014
2. <u>PROJECT</u>		williamson Street 12-uni کردر	t Apartment	
Project Title / Desc	ription:	739 Williamson Street 12-uni		
This is an application	on for: (check all that apply)			
□ Δlteratio	n / Addition to a Designate	ed Madison Landmark	_	
□ Alteratio	on / Addition to a building	adjacent to a Designated Mad	dison Landmark	
□ Alteratio	on / Addition to a building	in a Local Historic District (spe	ecify):	
	Mansion Hill	☐ Third Lake Ridge	☐ First Settlement	
	University Heights	☐ Marquette Bungalows		
П	nstruction in a Local Histor Mansion Hill University Heights	ic District (specify):  X Third Lake Ridge   Marquette Bungalows	□ First Settlement	
🗆 Demoli	tion			
□ Variano	e from the Landmarks Ord	inance		
		lan Commission, or other refe nit apartment and formal reco	erral Immendation to Plan Cor	nmission on t
3. APPLICAN	<u> </u>		a lit Auglitante	
Annliaant's Name	Stephen Mar-Pohl	Company: InSite	e Consulting Architects	Zip: 53703
Address: 115 t.	Main Street, Juite 200	City/State: Madiso		Lip
	21.204-0825	E-mail:steve@ik		
Property Owner	(if not applicant): Kenais	sance Property Group, LLC	on, Wisconsin	<b>Zip:</b> <u>53704</u>
Address:2132 Property Owner	Fordem Avenue, Suite 100	18 May		7.21.14
GENERAL SUBMITTA	AL REQUIREMENTS paper copies and electronic (.pd	f) files of the following: (Note the fi	iling deadline is 4:30 PM on the	e filing day)
■ Application			Questions? Please con	tact the
■ Brief narrative de	scription of the project duced to 11" x 17" or smaller pag	ges. Please include:	Historic Preservation Pl Amy Scanlon	anner:
<ul> <li>Scaled plan set re</li> <li>Site plan showing</li> </ul>	all property lines and structures	L. L. Westrato the project	Phone: 608.266.6552	

- Building elevations, plans and other drawings as needed to illustrate the project

 Photos of existing house/building - Contextual information (such as photos) of surrounding properties

Any other information that may be helpful in communicating the details of the project and how it complies with the Landmarks Ordinance, including the impacts on existing structures on the site or on nearby properties.

NOTICE REGARDING LOBBYING ORDINANCE: If you are seeking approval of a development that has over 40,000 square feet of non-residential space, or a residential development of over 10 dwelling units, or if you are seeking assistance from the City with a value of \$10,000 (including grants, loans, TIF or similar assistance), then you likely are subject to Madison's lobbying ordinance (Sec. 2.40, MGO). You are required to register and report your lobbying. Please consult the City Clerk's Office for more information. Failure to comply with the lobbying ordinance may result in fines.

Madison, WI 53703

Madison Landmarks Commission Application
c/o Ms. Amy Scanlon, Secretary of the Landmarks Commission
Department of Planning and Community & Economic Development
Madison Municipal Building
215 Martin Luther King, Jr. Blvd., Suite LL-100



INSITE CONSULTING ARCHITECTS

115 E. MAIN ST / STE 200 / MADISON / WI / 53703

RE: Submittal Material for 739 Williamson Street/740 Jenifer Street, Madison, Wisconsin, 53703

Phase II Land Division and New Construction 12-unit Apartment (Legistar ID Pending)

Dear City of Madison Landmarks Commission,

Please accept the enclosed Madison Landmarks Commission Application and supporting materials. It is our intent that upon review by the Commission and its acceptance that we be granted a Certificate of Appropriateness for the project currently being proposed for 739 Williamson Street/740 Jenifer Street, Madison, Wisconsin 53703. We look forward to being included on your agenda, for review and approval as action item, for your meeting dated August 4, 2014.

We are seeking a COA for 739 Williamson Street new construction 12-unit apartment project, this will be a multi-family building fronted on Williamson Street.

The second action item we are requesting be considered is a CSM/Land Division which will create two separate lots: the first being 740 Jenifer Street with the existing house renovated as previously submitted (COA granted), the second being a new 12-unit apartment facing Williamson Street (preliminary address is 739 Williamson Street). We are seeking a favorable recommendation from the Landmarks Commission to the Plan Commission on this issue.

Please feel free to contact us with any questions you may have.

Sincerely,

**InSite Consulting Architects** 

Stephen E. Mar-Pohl, AIA, NCARB President

I CHICAGO / IL I I STLOUIS / MO WY

Proposed New Apartments – 739 Williamson Street, Madison, Wisconsin

New Construction in Third Lake Ridge Historic District

Madison Municipal Code 19 – Landmarks Commission Checklist

# 1. Gross Volume (Sec.33.19.11.d.1)

- The gross volume is visually compatible with the historic context defined by the south (residential) portion of the 200' (radius) visually related area.
- The volume of the proposed apartment building is recessed above the historic contextual limit to reduce its impact on the street façade .

# 2. Height (Sec.33.19.11.d.2)

- Actual 42' 4-story set back 3' to 9'
- Apparent 29.8' 3-story
  - o set back at upper
  - o Jenifer Street façade
- Elevator tower "pushed back"
  - Literally and figuratively (approximately 5')

# 3. Rhythm Solids and Voids (Sec.33.19.11.f.2)

- 2 facades separated by the elevator tower
- Each "façade" was developed independently to celebrate the diversity and character of this historic district (residential side).

# 4. Materials (Sec.33.19.11.f.3)

• Materials will be selected from a palette of stone, wood, concrete and glass, consistent within the 200 'project radius "visually related area".

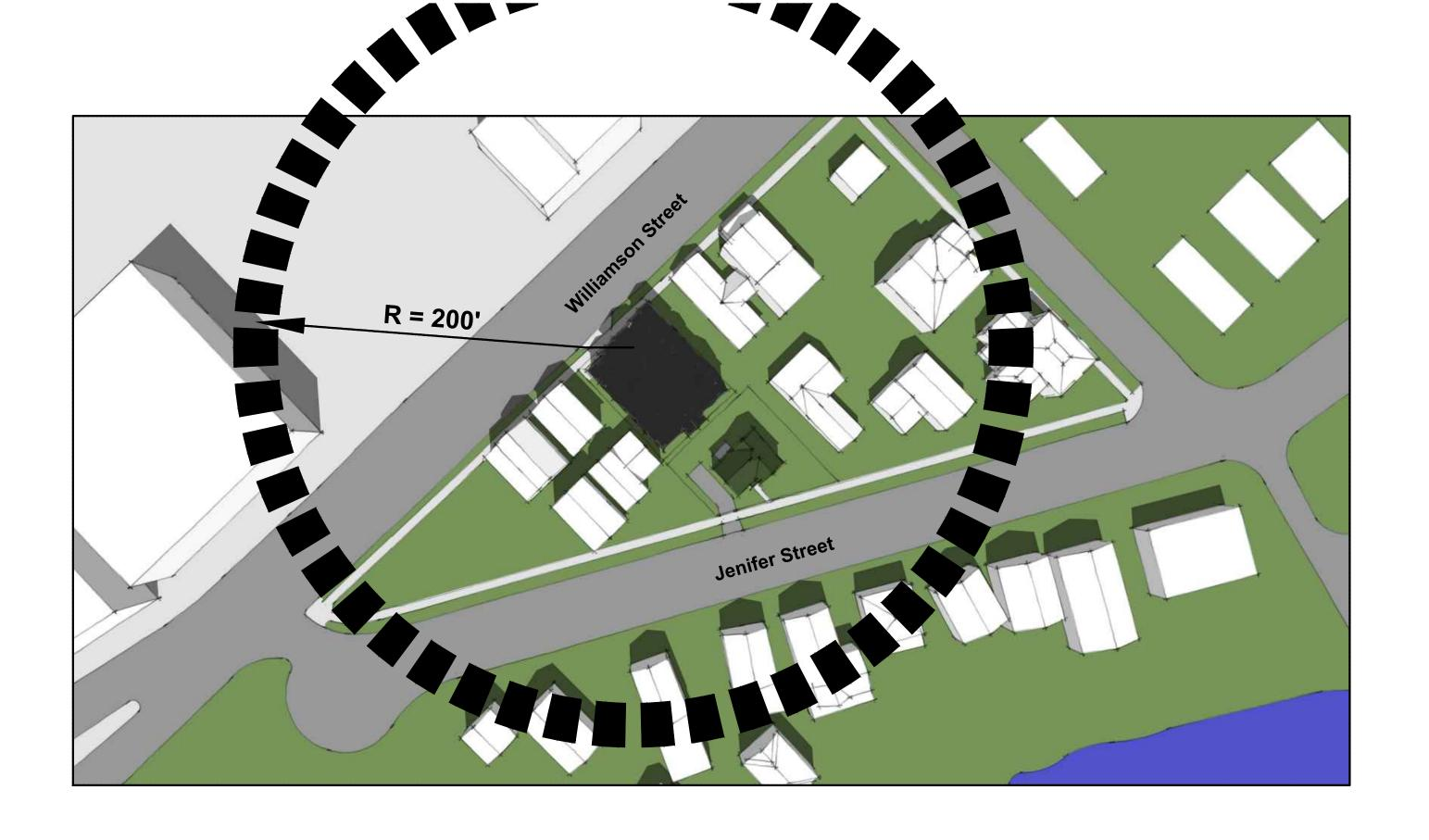
# 5. Roof (Sec.33.19.11.f.4)

• The rooflines of the proposed apartment building are consistent with the 200' radius "visually related area" and the residential context of the historic district in general.

INSITE CONSULTING ARCHITECTS

115 E. MAIN ST / STE 200 / MADISON / WI / 53703

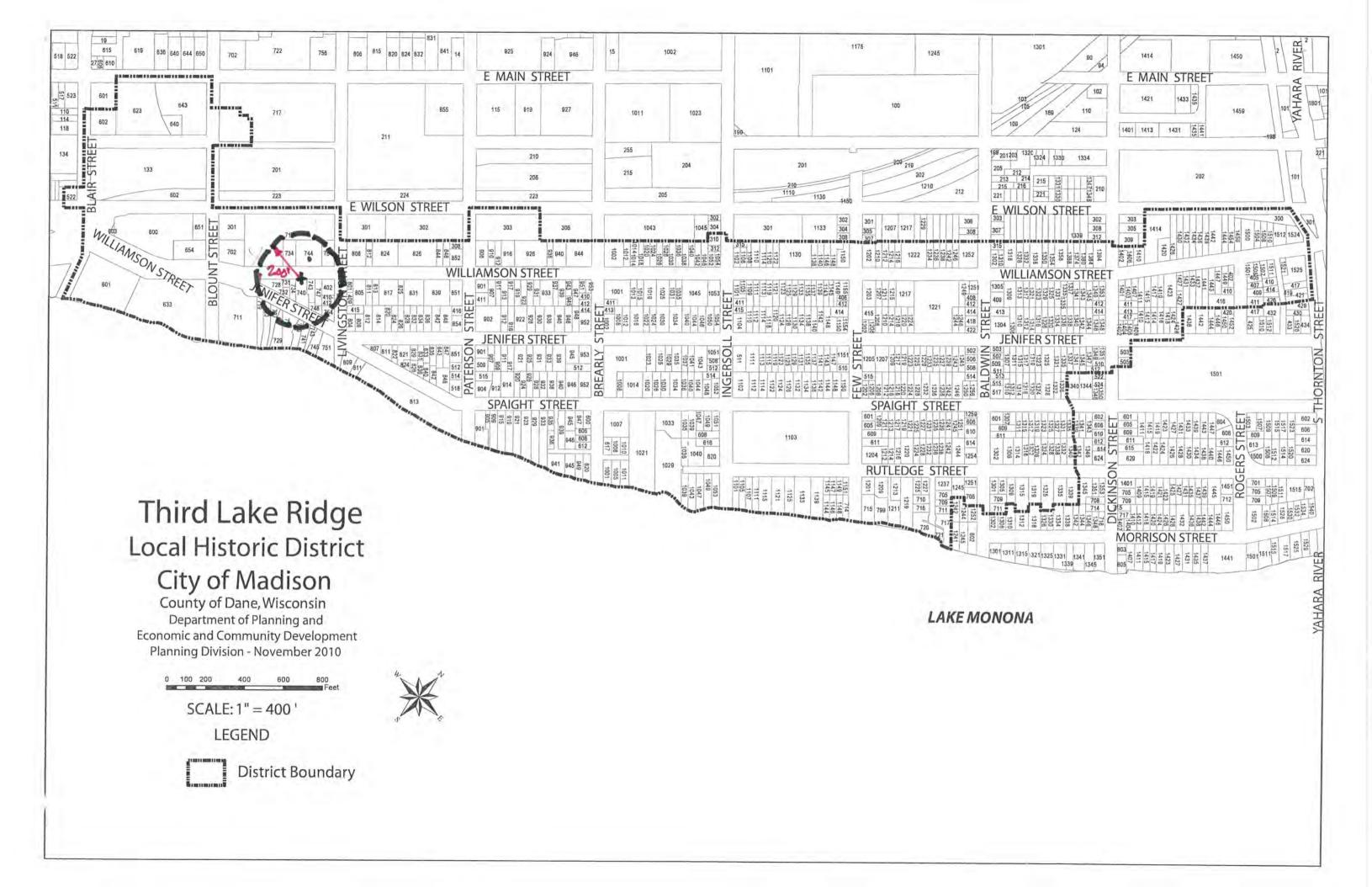
- 6. Rhythm Mass and Spaces (Sec.33.19.11.f.5)
  - The street façade presence of this proposed development is consistent with and complimentary to the adjoining South Williamson residential street scape.
- 7. <u>Directional</u> Expression (Sec.33.19.11.h.2)
  - The neighborhood (residential side) archetype of a horizontally organized first floor with dominant vertical elements above has been the guiding design principle of our proposed development.
- 8. Materials Patterns and Textures (Sec.33.19.11.h.3)
  - While the design utilizes a more contemporary material palette the materials are presented in a hand-made human scale. Traditional materials are used in concert with contemporary in a similar hand-made fashion.
- 9. <u>Landscape</u> (Sec.33.19.11.h.4)
  - Context appropriate plantings will be utilized.

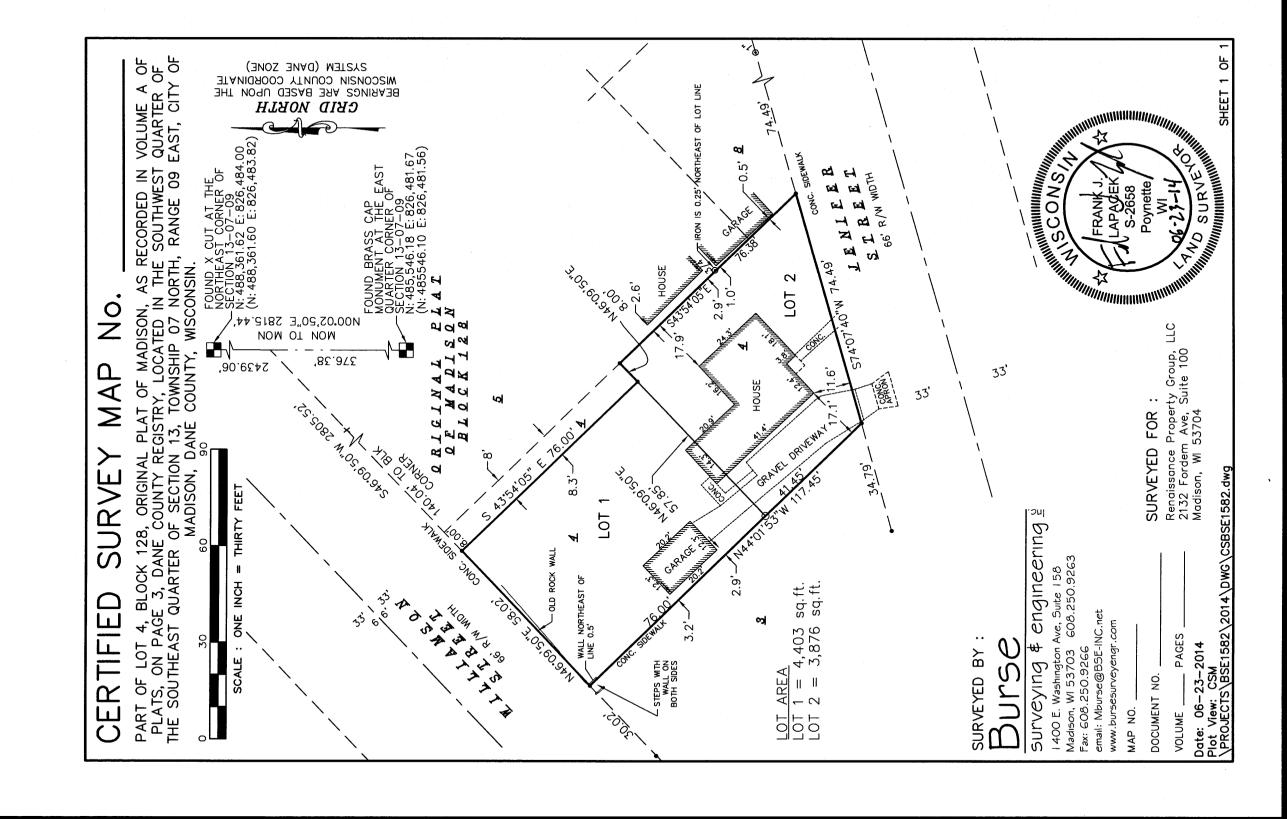












# ė Ž

Я R R VOLUME A QUARTER O EAST, CITY CIT T OF LOT 4, BLOCK 128, ORIGINAL PLAT OF MADISON, AS RECORDED IN ATS, ON PAGE 3, DANE COUNTY REGISTRY, LOCATED IN THE SOUTHWEST SOUTHEAST QUARTER OF SECTION 13, TOWNSHIP 07 NORTH, RANGE 09 MADISON, DANE COUNTY, WISCONSIN. PART OF LOT 4, E PLATS, ON PAGE 呈

# CITY OF MADISON PLAN COMMISSION CERTIFICATE

I for recording by the secretary of the City of Planning Commission. Approved Madison P

2014. day of Dated this

Commission. of Planning Secretary Cover, lœ Steven

- LEGEND SOLID IRON ROD FOUND SIZE NOTED
- IRON PIPE FOUND OUTSIDE DIAMETER NOTED

•

- "X" IN CONCRETE FOUND CHISELED
- SET MAG NAIL 0
- FOUND MAG NAIL
- 3/4" X 18" SOLID IRON RE-ROD SET, WT. 1.50 lbs./ft.

NEAREST ARE OF A ARE MEASURED TO THE OF A FOOT. BUILDINGS TO THE NEAREST TENTH DISTANCES / HUNDRETH C MEASURED 1 FOOT.

- 1. Date of Survey: 05-28-2014
- Surveyor has made no investigation or independent search for easements of record, encumbrances, restrictive
  covenants, ownership title evidence, or any other facts that an accurate and current title search may disclose. Surveyor
  was provided with a Title Commitment Number 2544046 dated May 8, 2014 from First American Title Insurance Company,
  which references the following:
  - matters shown on the recorded plat or certified Reservations for easements, building setback lines and other map of the subject property referred to in Schedule A herein. Ξ survey

# APPROVAL CITY OF MADISON COMMON COUNCIL

Resolved that this Certified Survey Map located in the City of Madison was hereby approved by Enactment Number \_\_\_\_\_\_, File I.D. Number \_\_\_\_\_, adopted on the \_\_\_\_ day of \_\_\_\_\_\_, 200\_, and that said Enactment further provided for the acceptance of those lands dedicated and rights conveyed by said Certified Survey Map to the City of Madison for public use. and that said Enactment further by said Certified Survey Map to

2014. day of Dated this

Maribeth Witzel—Behl, City Clerk City of Madison, Dane County, Wisconsin

# SURVEYOR'S CERTIFICATE:

I, Frank J. Lapacek, Registered Land Surveyor No. 2658, hereby certify that I have surveyed, divided, and mapped Part of Lot 4, Block 128, Original Plat of Madison, as recorded in Volume A of Plats, on page 3, Dane County Registry, located in the Southwest Quarter of the Southeast Quarter of Section 13, Township 07 North, Range 09 East, City of Madison, Dane County, Wisconsin, more fully described as follows: Commencing at the East Quarter corner of said Section 13, thence North 00 degrees 02 minutes 50 seconds East along the east line of the Northeast Quarter of said Section 13, 376.38 feet; thence South 46 degrees 09 minutes 50 seconds West, 2805.52 feet to the point of beginning; thence South 43 degrees 09 minutes 50 seconds East, Rolo feet; thence South 44 degrees 07 minutes 50 seconds East, 76.38 feet to the north right of way line of Jenific Street; thence South 74 degrees 07 minutes 50 seconds West 117.45 feet to the south right of way line, 74.49 feet; thence North 46 degrees 09 minutes 50 seconds East along said south right of way line, 58.02 feet to the Point of Beginning, under the direction of Michael Matty, owner of said land. I further certify that the map on sheet one (1) is a correct representation of the exterior boundaries of the land surveyed and the division of that land, and that I have fully complied with the provisions of Chapter 236.34 of the Statutes, and the Land Division Ordinance of the City of Madison in surveying, dividing, and mapping the same.

.onl surveying & engineering 1400 E. Washington Ave, Suite 158 Madison, WI 53703 608.250.9263 Mburse@BSE-INC.net , 2014. Date: 06–23–2014
Plot View: CSM
\rightarrow PROJECTS\BSE1582\2014\DWG\CSBSEY\S82\3Wg\reyengr.com urse Fax: 608.250.9266 SURVEYED BY 2658 No. JUNE Lapacek, day of **PAGES** 232 06-23-2014 DOCUMENT NO. Dated this MAP NO. Signed: VOLUME

FRANK J. FRANK J. LAPACEK S-2658 Poynette WI

N

PART OF LOT 4, BLOCK 128, ORIGINAL PLAT OF MADISON, AS RECORDED IN VOLUME A OF PLATS, ON PAGE 3, DANE COUNTY REGISTRY, LOCATED IN THE SOUTHWEST QUARTER OF THE SOUTHEAST QUARTER OF SECTION 13, TOWNSHIP 07 NORTH, RANGE 09 EAST, CITY OF MADISON, DANE COUNTY, WISCONSIN.

1.4
'-
٩ų
O
_
ш
$\overline{}$
М
മ
11
$\overline{}$
ч
- 1
(0
21
~~
щ
ш
7
4
~
<b>-</b> 1
$\mathbf{O}$

as owner, do hereby certify that I caused the land described on this Certified Survey Map to be	, mapped, and dedicated as represented on sheet 1. I also certify that this Certified Survey Map	
d on this Certi	certify that th	ction.
and described	et 1. I also	roval or obje
caused the I	inted on she	wing for app
ertify that I	ed as represe	d to the follo
do hereby o	and dedicate	s.236.34 to be submitted to the following for approval or objection.
atty, as owner,	vided, mapped,	by s.236.34 to
I, Michael M	surveyed, di	is required I

City of Madison
WITNESS the hand and seal of said owner, this day of, 2014.
Michael Matty
State of Wisconsin )
County of <u>Dane</u> )
Personally came before me this day of,, 2014, the above named Michael Matty, to me known to be the person who executed the foregoing instrument and acknowledged the same.
Notary Public:
My commission expires/is permanent:
CONSENT OF MORTGAGEE
The Park Bank, a banking association duly organized and existing under and by virtue of the State of Wisconsin, mortgagee of the above described land, does hereby consent to the surveying, dividing, mapping, and dedication of the land described on this Certified Survey Map, and does hereby consent to the above owner's certificate.
IN WITNESS WHEREOF, the said The Park Bank, has caused these presents to be signed byist
Authorized Representative
State of Wisconsin )
County of Dane )
before me t
the Toregoing Instrument as such officers as the deed of said banking association, by its authority.
Notary Public:
My commission expires/is permanent:

# SILLS SURVEYED BY

# engineering 1400 É. Washington Ave, Suite 158 Madison, WI 53703 608.250.9263 Fax: 608.250.9266 ₩; surveying

email: Mburse@BSE-INC.net www.bursesurveyengr.com MAP NO.

PAGES VOLUME

DOCUMENT NO.

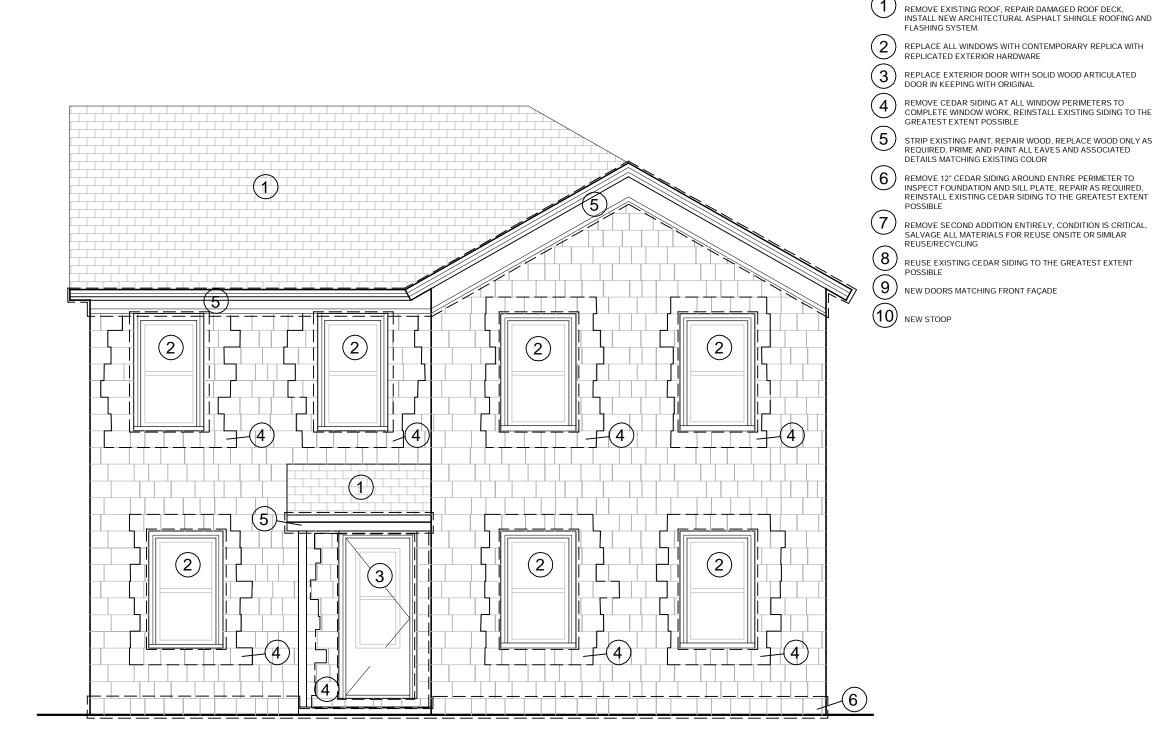
Date: 06-23-2014 Plot View: CSM \PROJECTS\BSE1582\2014\DWG\CSBSE1582.dwg

of the Register of Deeds at County, Wisconsin 20, for Record o'clock Š. Document Received Office .⊑

Deeds οť Register Р М

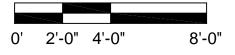






# **OVERALL SOUTH ELEVATION**

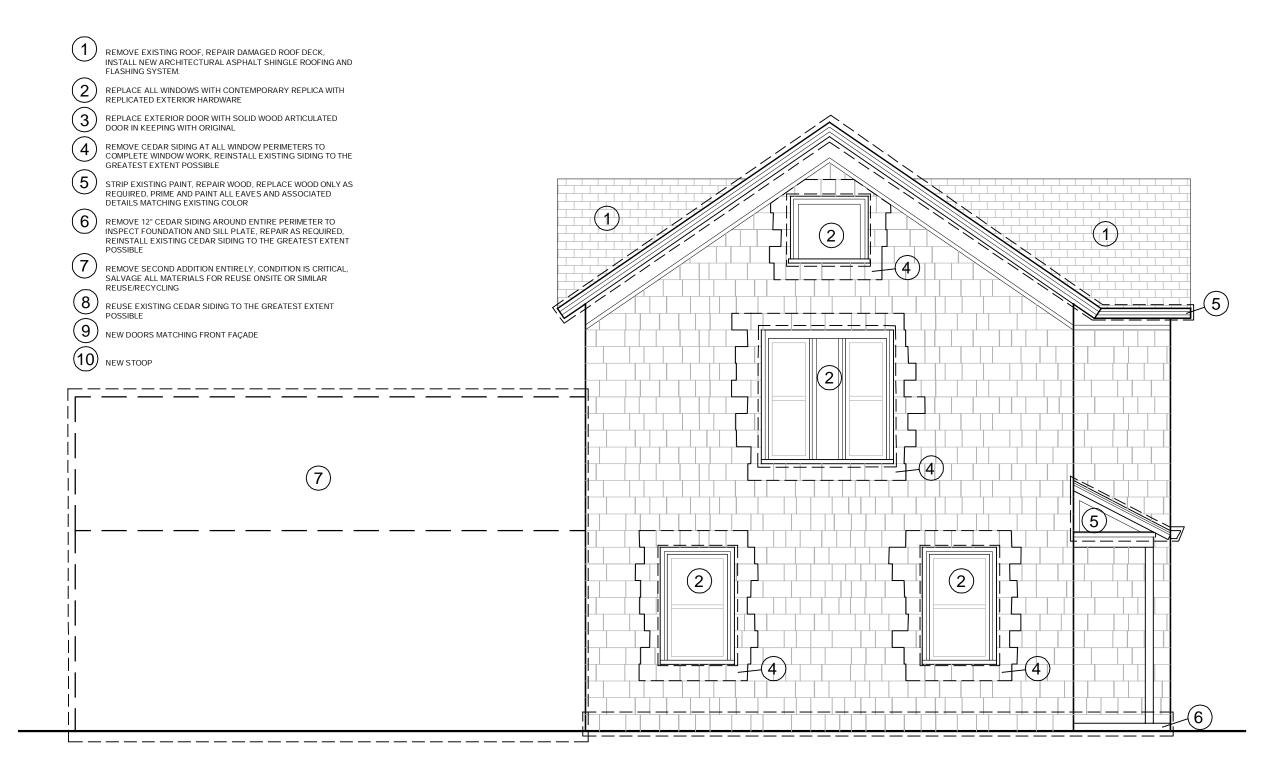
SCALE: 1/4" = 1'-0"





5/16/14







REMOVE EXISTING ROOF, REPAIR DAMAGED ROOF DECK, INSTALL NEW ARCHITECTURAL ASPHALT SHINGLE ROOFING AND FLASHING SYSTEM.

2 REPLACE ALL WINDOWS WITH CONTEMPORARY REPLICA WITH REPLICATED EXTERIOR HARDWARE

3 REPLACE EXTERIOR DOOR WITH SOLID WOOD ARTICULATED DOOR IN KEEPING WITH ORIGINAL

REMOVE CEDAR SIDING AT ALL WINDOW PERIMETERS TO COMPLETE WINDOW WORK, REINSTALL EXISTING SIDING TO THE GREATEST EXTENT POSSIBLE

5 STRIP EXISTING PAINT, REPAIR WOOD, REPLACE WOOD ONLY AS REQUIRED, PRIME AND PAINT ALL EAVES AND ASSOCIATED DETAILS MATCHING EXISTING COLOR

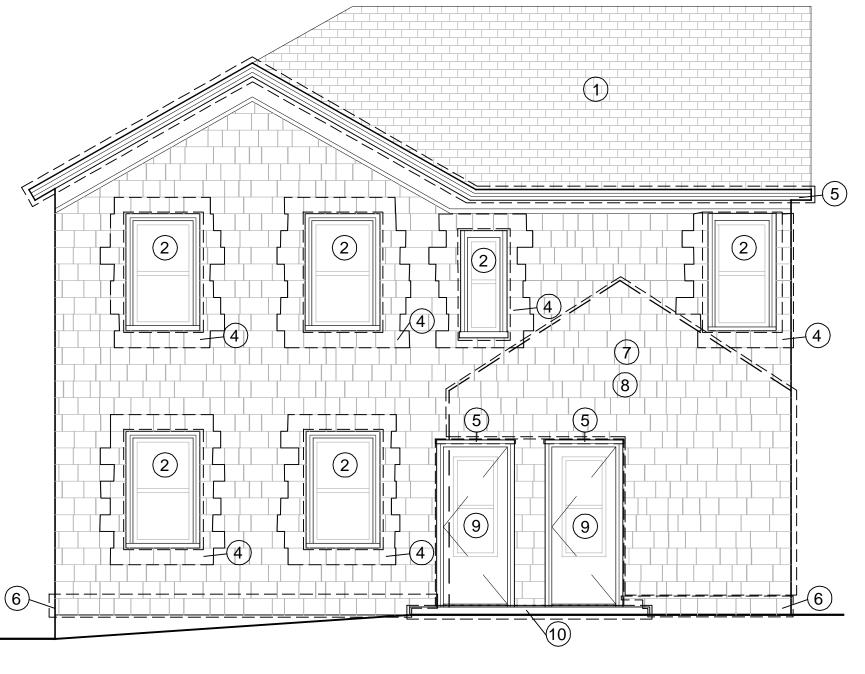
REMOVE 12" CEDAR SIDING AROUND ENTIRE PERIMETER TO INSPECT FOUNDATION AND SILL PLATE, REPAIR AS REQUIRED, REINSTALL EXISTING CEDAR SIDING TO THE GREATEST EXTENT POSSIBLE

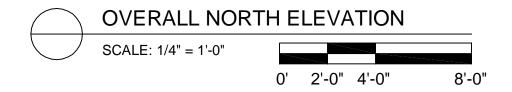
REMOVE SECOND ADDITION ENTIRELY, CONDITION IS CRITICAL, SALVAGE ALL MATERIALS FOR REUSE ONSITE OR SIMILAR REUSE/RECYCLING

8 REUSE EXISTING CEDAR SIDING TO THE GREATEST EXTENT

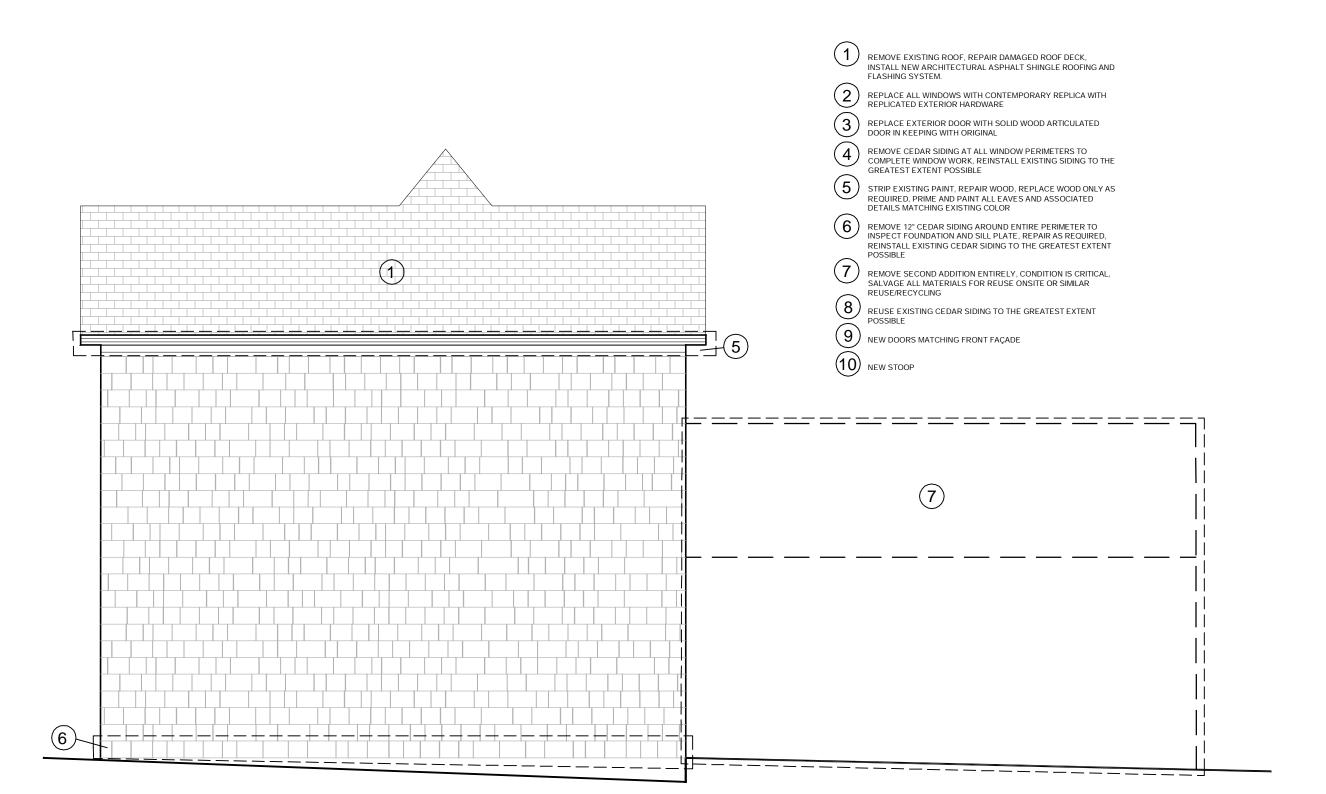
(9) NEW DOORS MATCHING FRONT FAÇADE

0) NEW STOOP









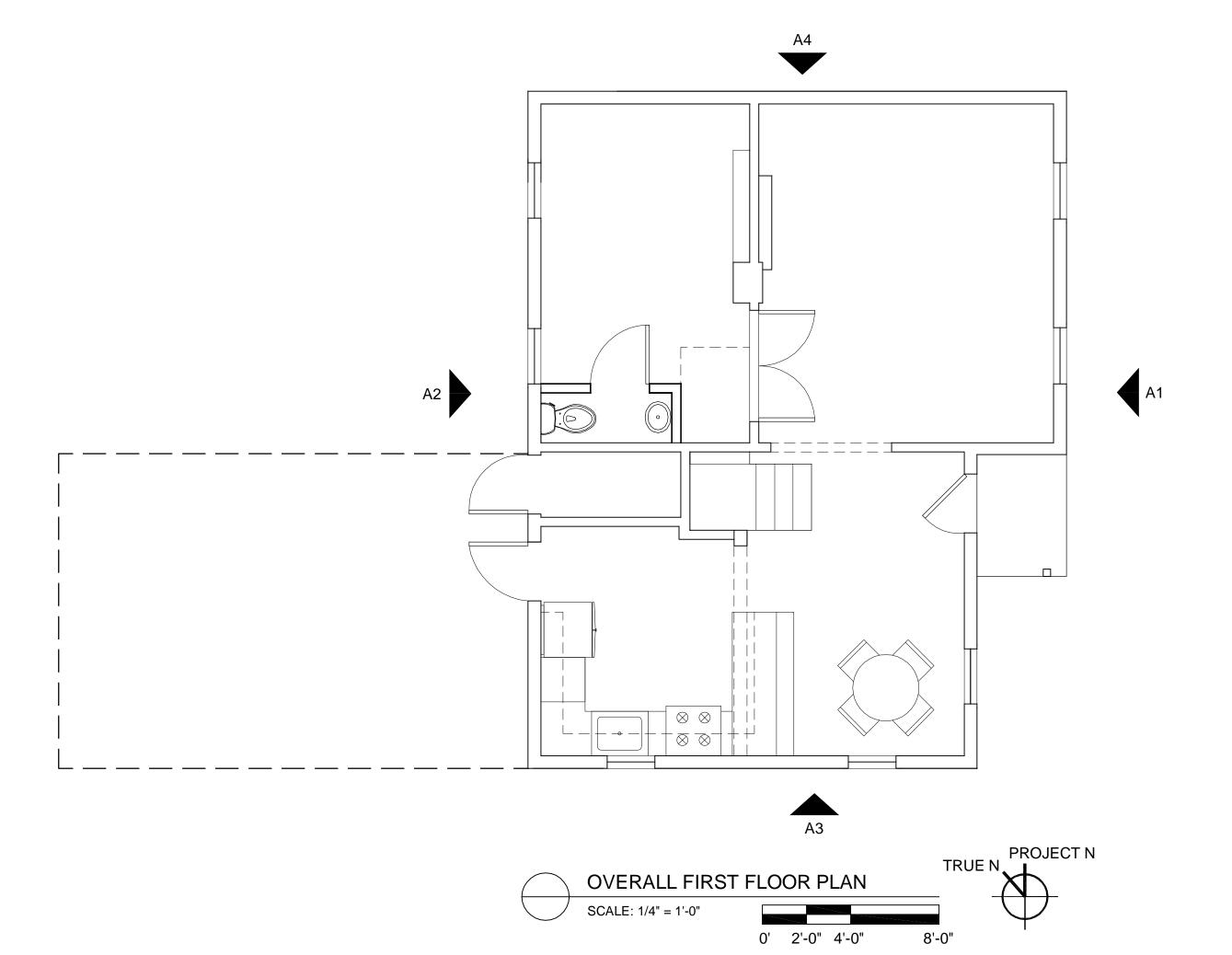


SCALE: 1/4" = 1'-0"

0' 2'-0" 4'-0"

8'-0"



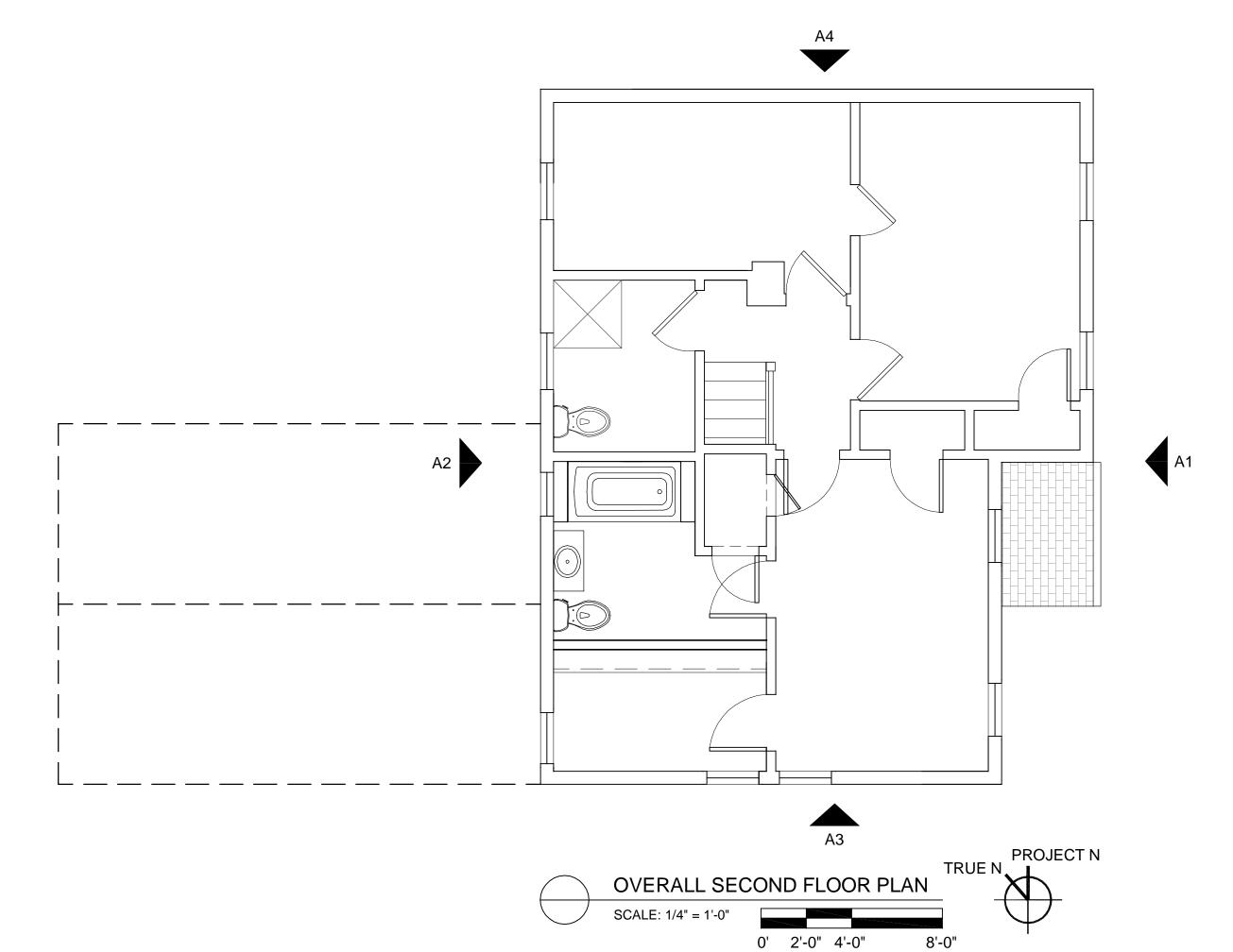




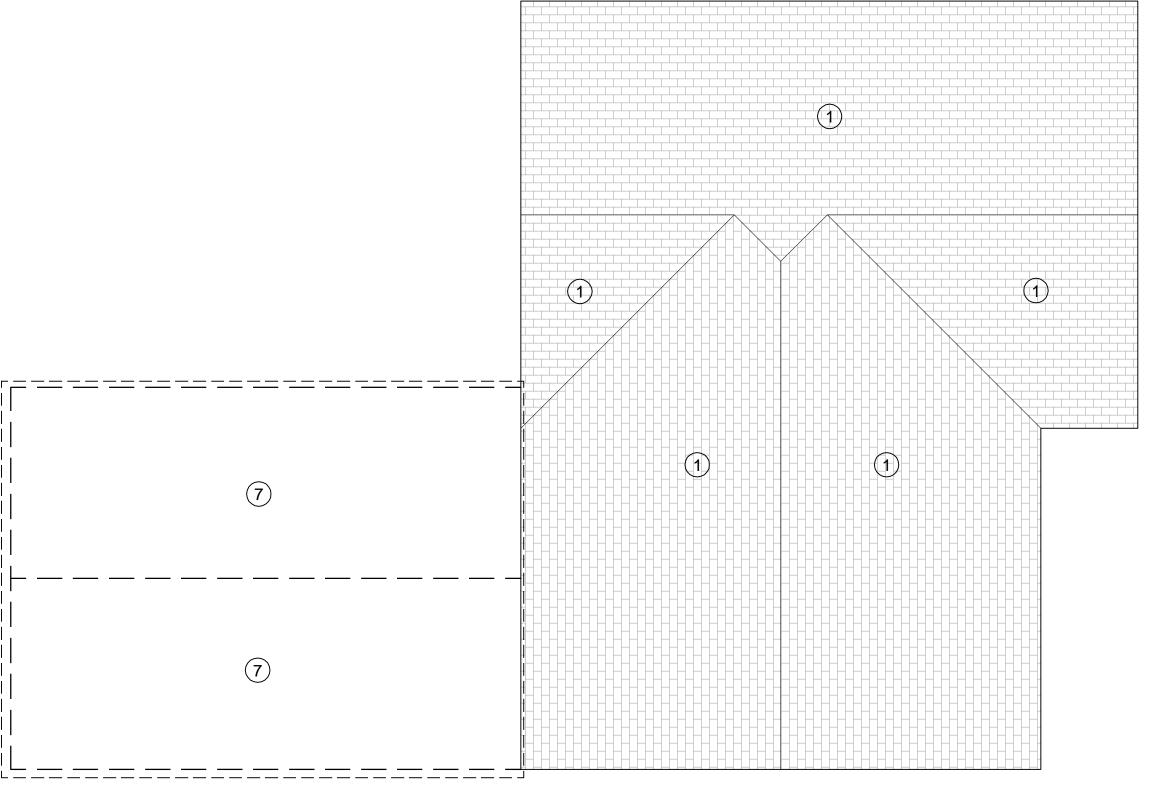
6/23/14







6/23/14



**OVERALL ROOF PLAN** 

0' 2'-0" 4'-0"

SCALE: 1/4" = 1'-0"



3 REPLACE EXTERIOR DOOR WITH SOLID WOOD ARTICULATED DOOR IN KEEPING WITH ORIGINAL

REMOVE CEDAR SIDING AT ALL WINDOW PERIMETERS TO COMPLETE WINDOW WORK, REINSTALL EXISTING SIDING TO THE GREATEST EXTENT POSSIBLE

STRIP EXISTING PAINT, REPAIR WOOD, REPLACE WOOD ONLY AS REQUIRED, PRIME AND PAINT ALL EAVES AND ASSOCIATED DETAILS MATCHING EXISTING COLOR

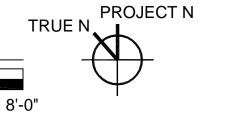
REMOVE 12" CEDAR SIDING AROUND ENTIRE PERIMETER TO INSPECT FOUNDATION AND SILL PLATE, REPAIR AS REQUIRED, REINSTALL EXISTING CEDAR SIDING TO THE GREATEST EXTENT POSSIBLE

REMOVE SECOND ADDITION ENTIRELY, CONDITION IS CRITICAL, SALVAGE ALL MATERIALS FOR REUSE ONSITE OR SIMILAR REUSE/RECYCLING

REUSE EXISTING CEDAR SIDING TO THE GREATEST EXTENT POSSIBLE

(9) NEW DOORS MATCHING FRONT FAÇADE

(10) NEW STOOP







**OVERALL EAST ELEVATION** 



OVERALL NORTH ELEVATION



**OVERALL SOUTH ELEVATION** 



**OVERALL WEST ELEVATION** 







**CLOSE-UP OF EXISTING ONE STORY ADDITION** 



**CLOSE-UP OF EXISTING ONE STORY ADDITION** 



**CLOSE-UP OF EXISTING ONE STORY ADDITION** 



CLOSE-UP OF EXISTING WINDOW







VOLUME



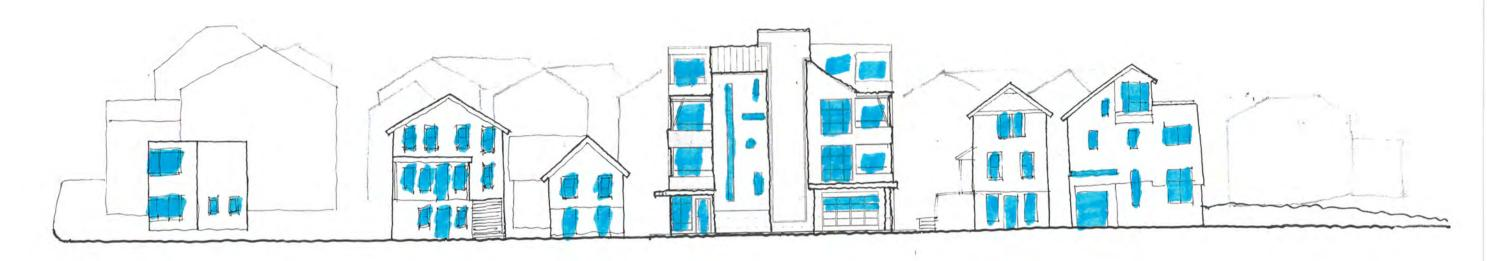




HEIGHT





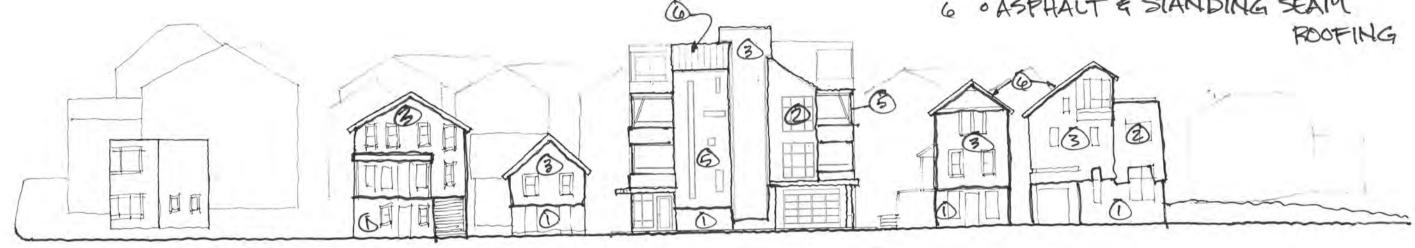


RHYTHM - SOLIDS AND VOIDS





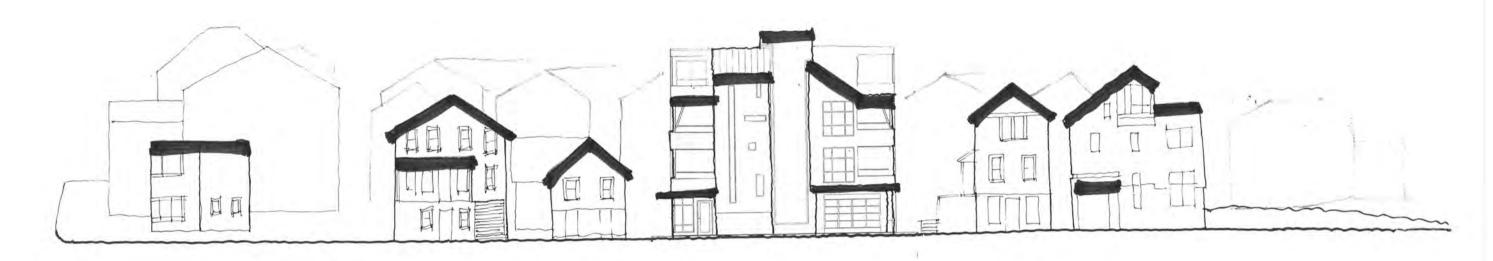
- · EXPOSED CONCRETE
- 2 · ALUMINUM GLAD. WOOD WIHDOWS
- 3 OF IBER CEMENT SIDING (\$ WOOD)
- OMETAL PAHEL SIDING
- · RECLAIMED WOOD
- 6 O ASPHALT & STANDING SEAM



WILLIAMSON ST. ELEVATION

MATERIALS

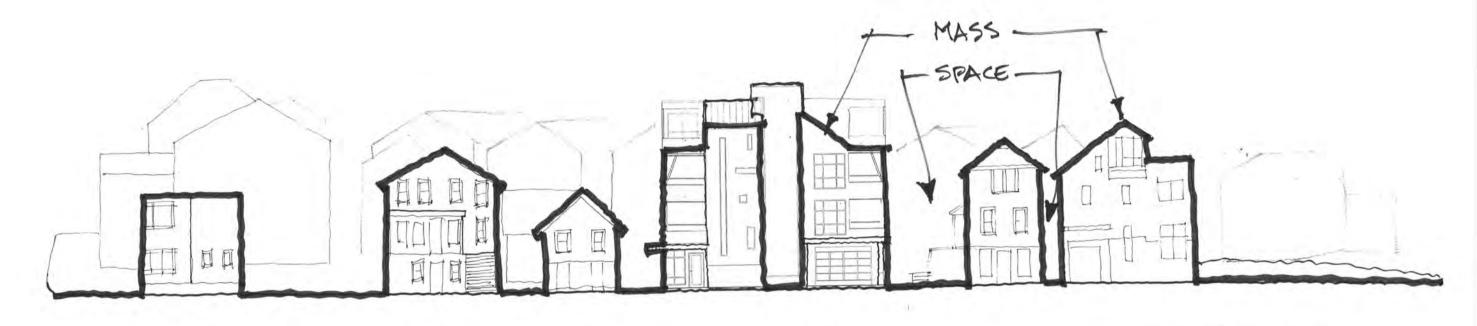




ROOF



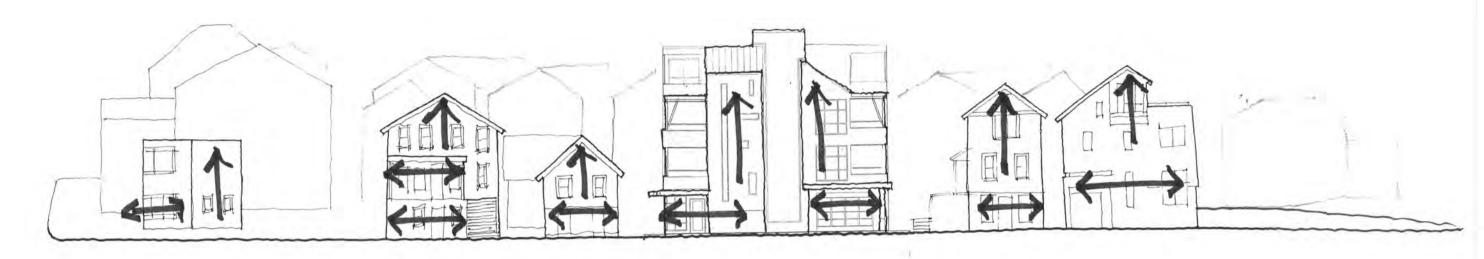




RHYTHM- MASSES AND SPACES







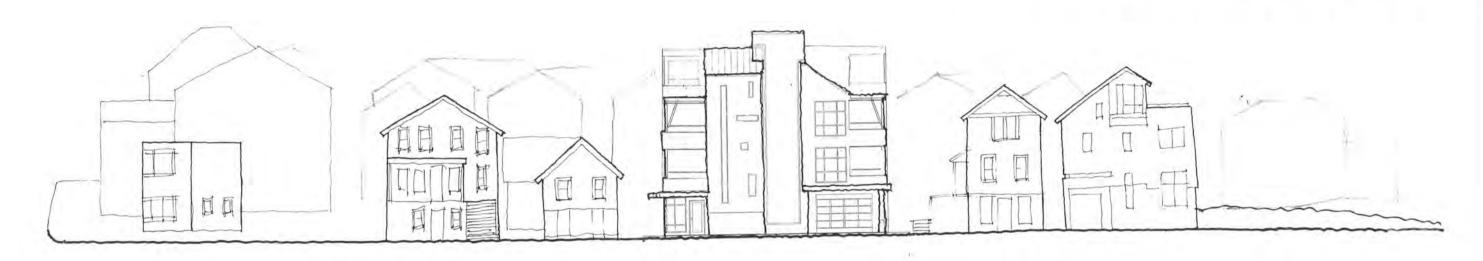
DIRECTIONAL EXPRESSIONS





# SIMILAR/COMPATIBLE -

- " SIDING IS LINEAR (3" & 6" HTS.) & PANELIZED
- · WINDOWS ARE PUNCHED OPENINGS & DISTRIBUTED
- O EDGE PROFILES (COPINGS/EAVES) ARE 6" to 12" HT.
- O EXPOSED CONCRETE AT BASE OF BUILDING

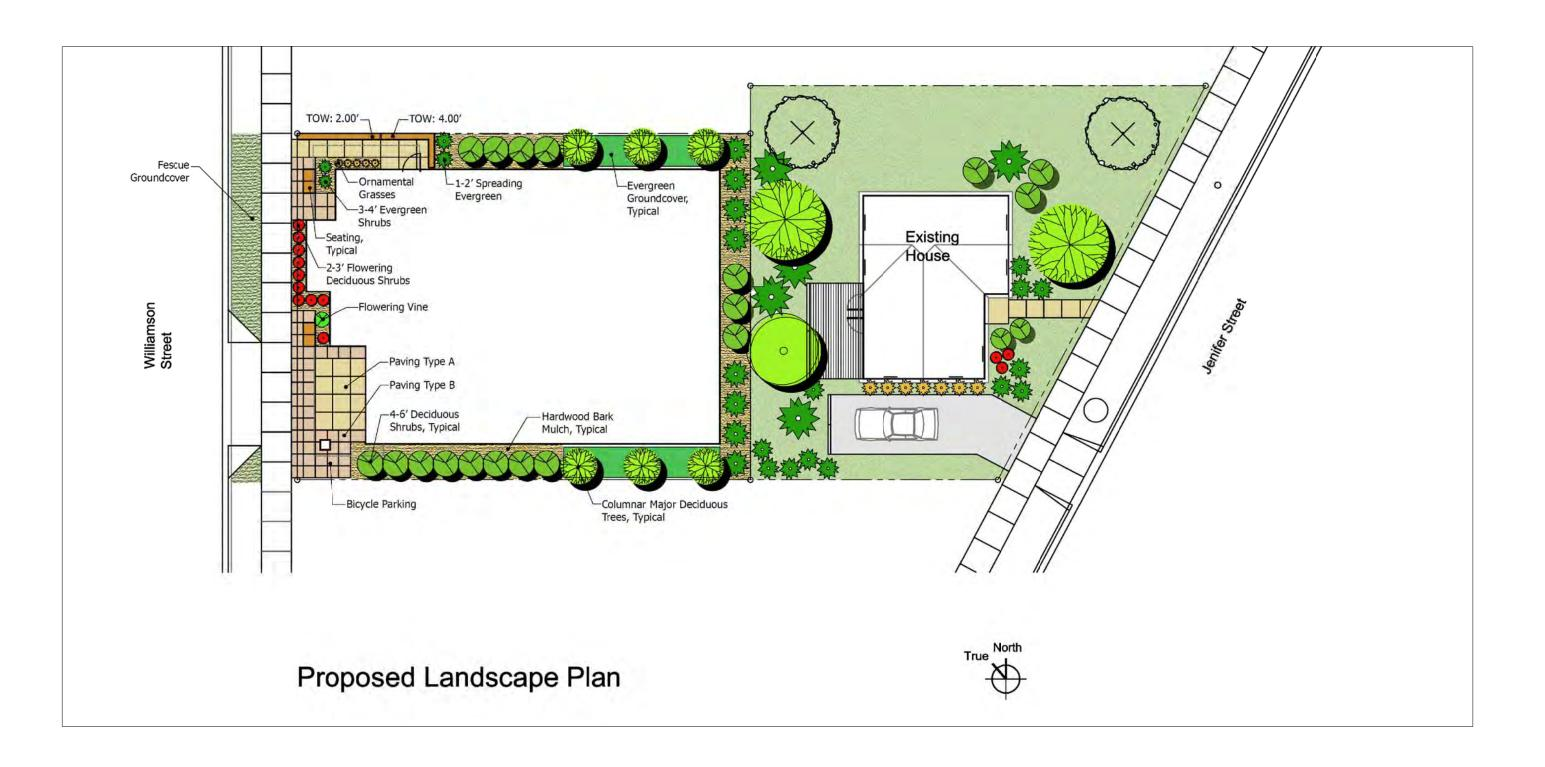


WILLIAMSON ST. ELEVATION

MATERIALS, PATTERNS AND TEXTURES

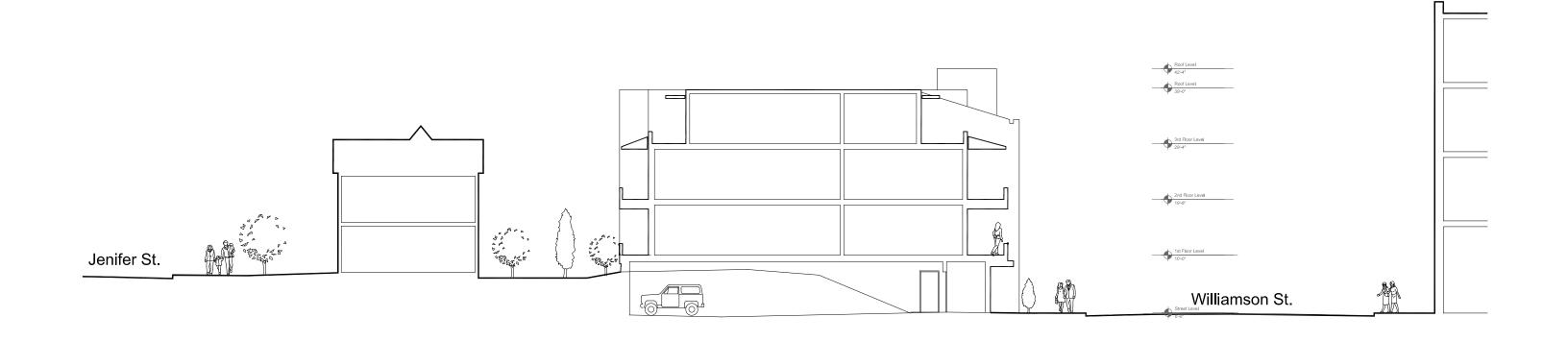












Site Section





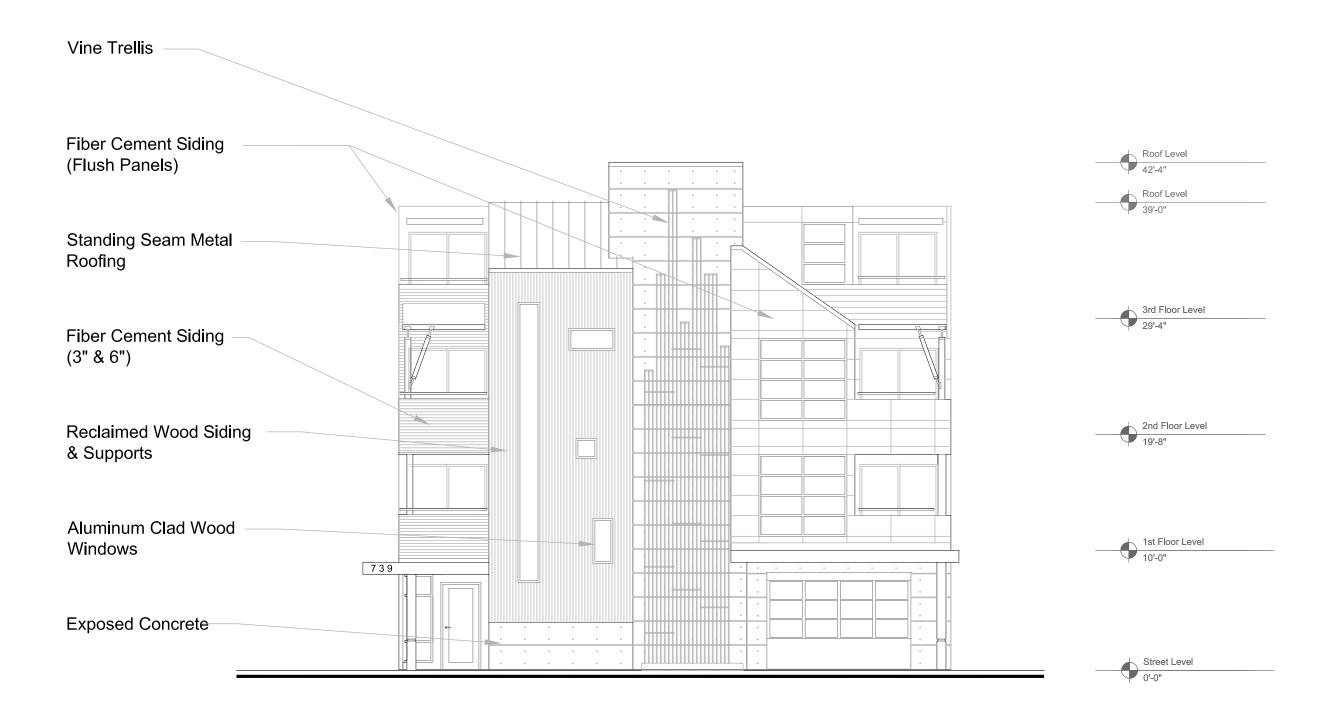


Williamson Street Elevation









Proposed Exterior Elevation - WEST





**WEST ELEVATION** 



**SOUTH ELEVATION** 



**EAST ELEVATION** 



**NORTH ELEVATION** 





North Elevation

West Elevation

# Proposed Exterior Elevations

# **Exterior Materials**

# SIDING:

Fiber cement siding (3" & 6") Smooth face fiber cement panels Reclaimed wood

# WINDOWS

Aluminum clad wood

# ROOFING

Standing-seam metal EPDM (single membrane)









South Elevation

East Elevation

# **Exterior Elevations**

# **Exterior Materials**

# SIDING:

Fiber cement siding (3" & 6") Smooth face fiber cement panels Reclaimed wood

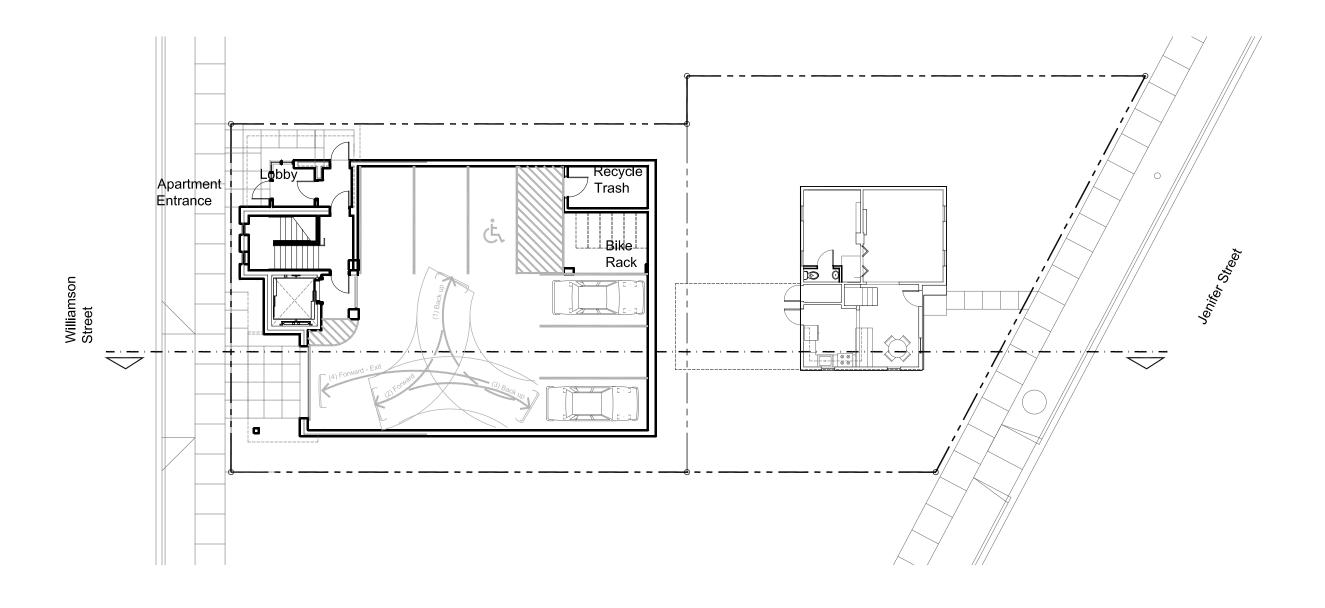
WINDOWS Aluminum clad wood

ROOFING

Standing-seam metal EPDM (single membrane)





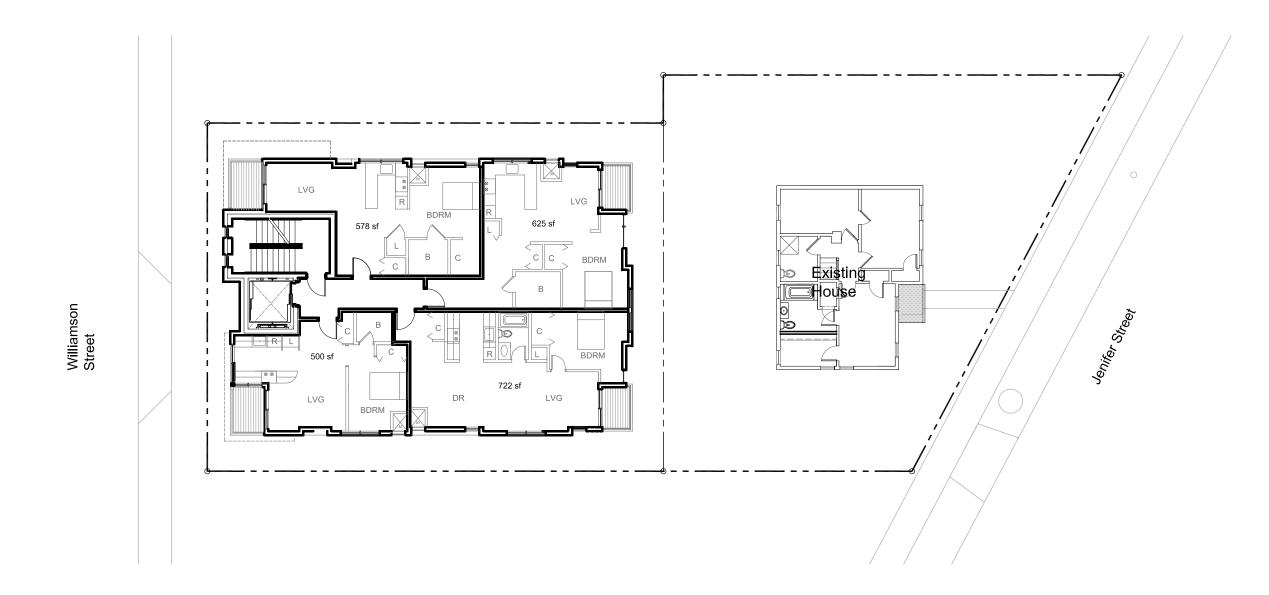


Williamson Street Level Plan







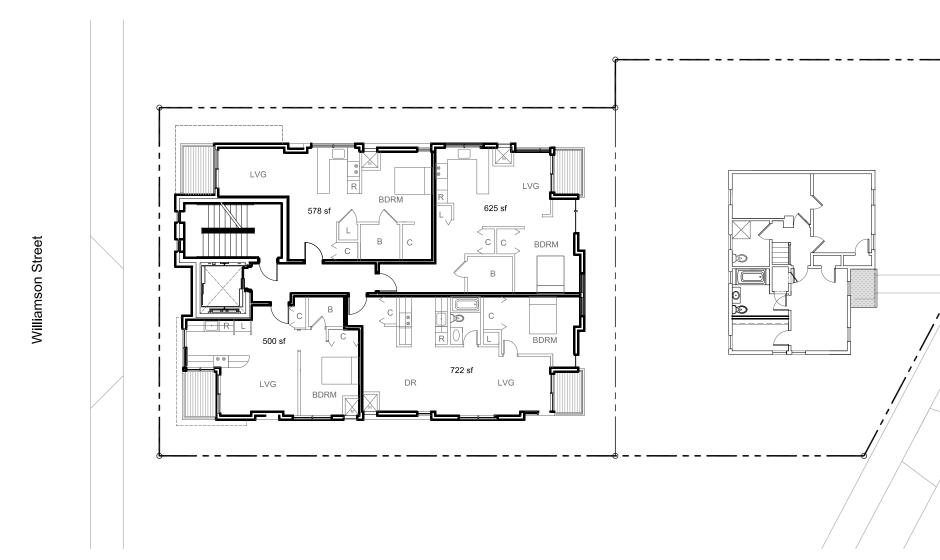


Proposed 1st Floor Plan







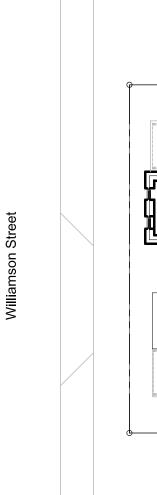


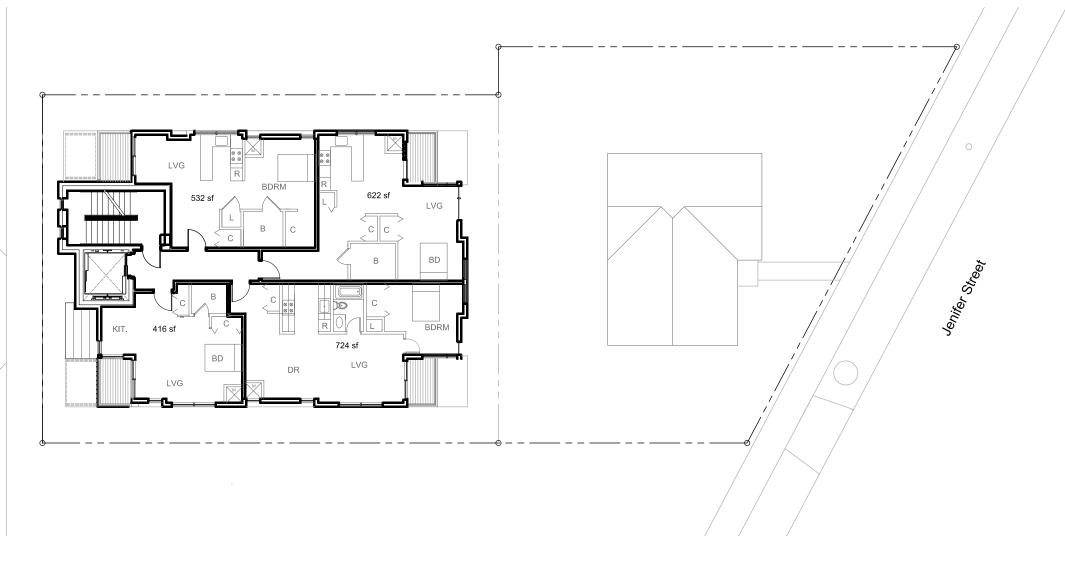
Proposed 2nd Floor Plan









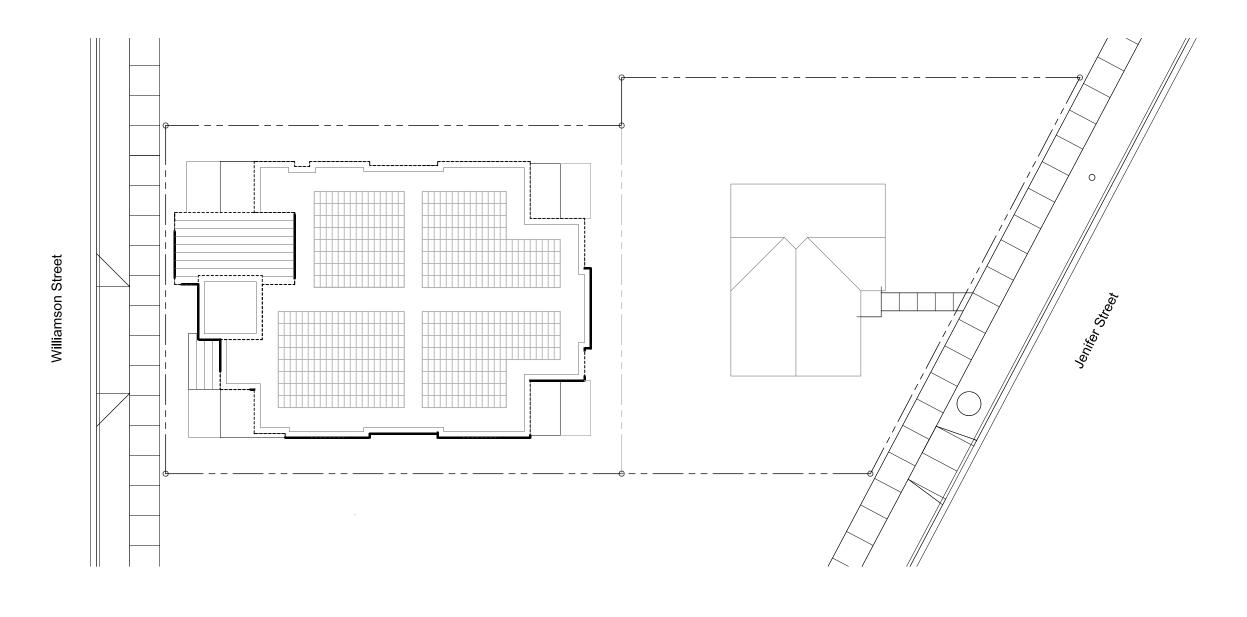


Proposed 3rd Floor Plan









Proposed Roof Plan

















