Board of Public Works

May 7, 2014

County Highway M Cross Country Road to Prairie Hill Road







Project Team



- City of Madison
 - Rob Phillips, P.E. City Engineer
 - Chris Petykowski, P.E. Principal Engineer
 - Brian Smith, P.E. Traffic Engineer



- City of Verona
 - Ron Rieder, Director of Public Works
 - Bill Burns, Administrator
 - Adam Sayre, Director of Planning & Development



- Dane County
 - Pam Dunphy, P.E. Assistant Highway Commissioner





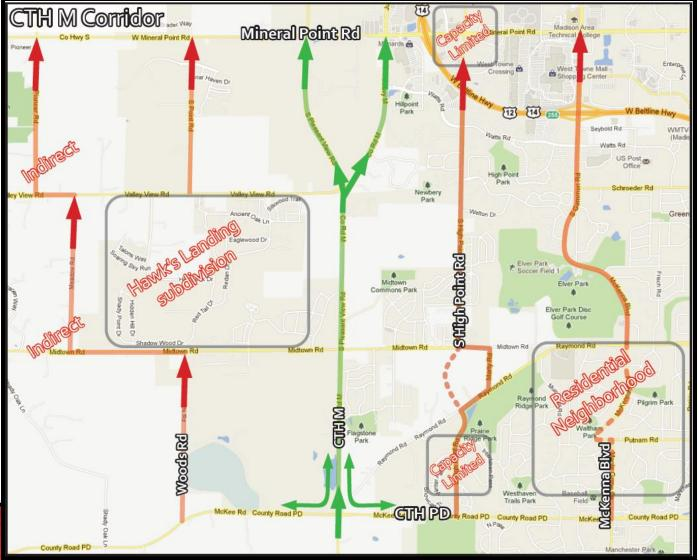
Project Goals

- Provide a safe and convenient corridor for all users, including:
 - Pedestrians
 - Bicyclists
 - Motor vehicles

- Transit
- Provide acceptable operating conditions for existing and future traffic volumes
- > Accommodate planned growth in the area
- Provide well designed intersections that minimize impacts



Corridor Importance





Intersection Improvements

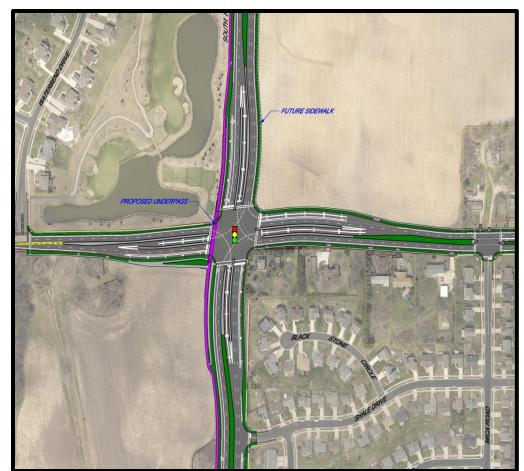
Provide well designed intersections that minimize impacts

Mid Town Road

- Traffic Signal
- 2 lane Roundabout (expandable to 3 lane)

Preferred alternative: Traffic Signal

 Selected & approved after consideration of stated project goals and public comment.

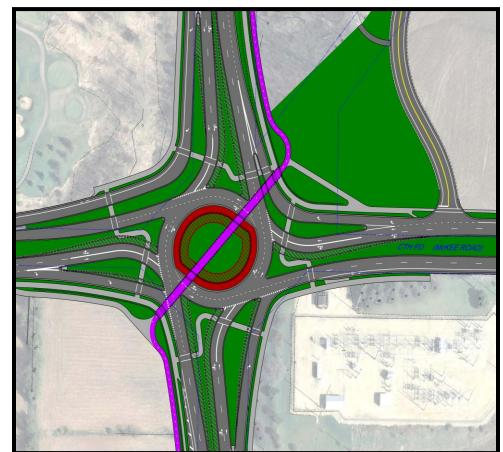


Traffic Signal Alternative - Mid Town Road

Intersection Improvements

Provide well designed intersections that minimize impacts

- County PD (McKee Road)
 - Traffic Signal
 - 2 Lane Roundabout (expandable to 3 lane)
 - Grade Separated Jug Handle
- Preferred alternative
 - Roundabout was selected & approved after consideration of stated project goals and public comment.



Roundabout Alternative – CTH PD

County PD (Mckee Road) Roundabout

New operations analysis tools available

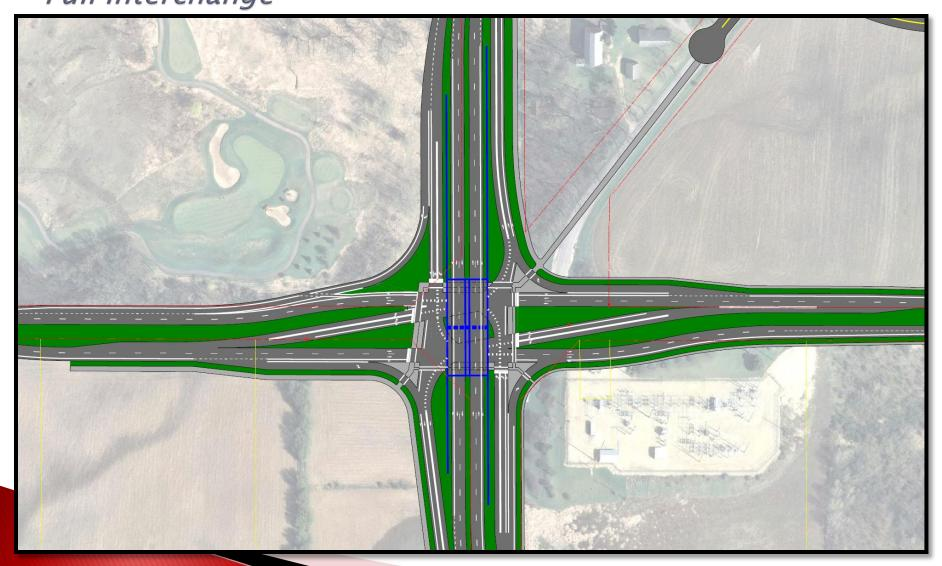
- Proposed County PD roundabout was reanalyzed.
- Analysis showed excessive queuing and delay in the evening peak travel hour.
- Potential for poor operations could result in neighborhood impacts (cut through traffic).
- Updated & higher traffic volume projections
 - Epic expansion

Verona North Neighborhood planning

New Alternatives

- Full Interchange (Tight Diamond)
 - County M 4 lane bridge over the intersection.
 - 4-lane County PD intersection below the bridge.
- Westbound Underpass <u>Recommended</u>
 - At-grade traffic signal intersection no westbound County PD through movement.
 - 6-lane County M and 4-lane County PD.
 - Westbound County PD bypasses intersection under a bridge for County M.

County PD (McKee Road) Full Interchange

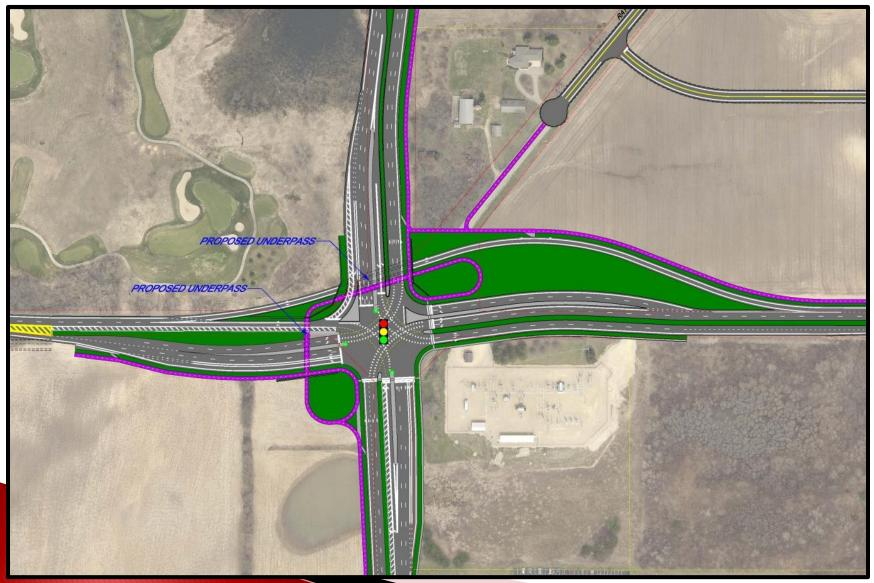


Full Interchange

- Advantages
 - Accommodates design year traffic volumes.
 - Capacity to accommodate increases in volume beyond the design year.
 - Familiar design for drivers.
- Disadvantages

- Merge conditions north & south will impact future access.
- Large bridge high construction cost & visual impact.
- Multi-use path crosses intersection at-grade.
- Greater right-of-way needs than the roundabout.

Westbound County PD Underpass – Recommended



Westbound County PD Underpass – Recommended

Advantages

- Accommodates design year traffic volumes.
- Underpasses for multi-use path.
- Signal controlled crosswalks with countdown timers for pedestrians.
- Familiar design for drivers.

Disadvantages

- Greater right-of-way needs than the roundabout.
- Greater construction cost and visual impact than the roundabout.

Raymond Road

Accommodate planned growth in the area

- CTH PD intersection
 - High traffic volume limits safe and efficient connection
- Neighborhood plan
 - Under review with planned revisions
 - New connections to CTH M and CTH PD considered
- Reconstruction to Hickory Ridge Road
 - New storm and sanitary sewer will follow Raymond Road





Bicycle Facilities

Provide a safe and convenient corridor for all users:

- Bike lanes
 - All arterials
- Multi–Use Path
 - Ice Age Junction Path
 - Military Ridge Trail to West side of Madison
 - Verona Connection
 - Tie Verona North Neighorhood into Ice Age Junction Path





Project Schedule

- Current Status
 - Preliminary design

- Next Steps
 - Finalize the environmental review
 - Develop final plans based on the preferred alternative
 - Complete final plans: Late 2014/Early 2015
 - Begin construction: Late 2015/2016



Construction Costs

▶ 2014-2018 TIP

- Flagstone to Prairie Hill 11.8 M
- Cross Country to Flagstone 10.8 M

Cross Country to Flagstone Increase to 12.8 M

