Third Amendment to Tax Incremental District (TID) No. 32 Project Plan (Upper State St)

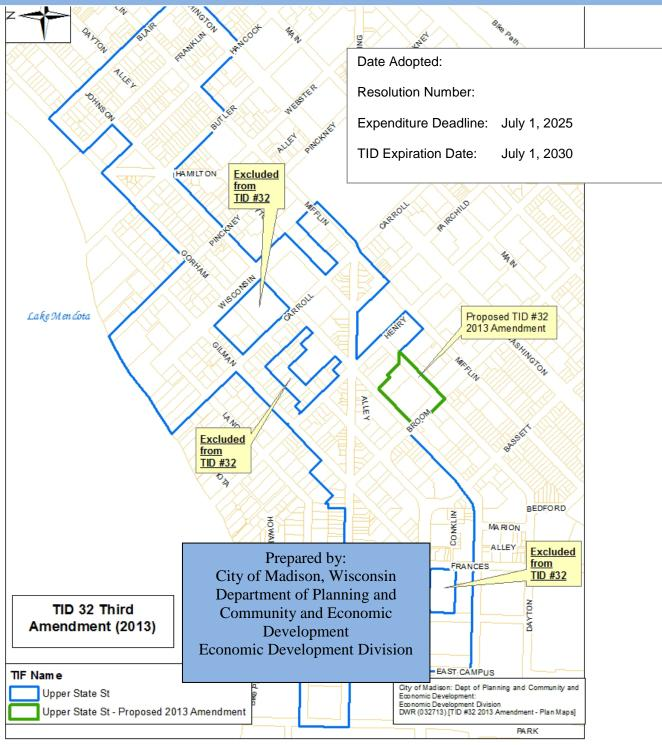


TABLE OF CONTENTS

INTENT AND PURPOSE	1
PROPOSED CHANGES IN ORDINANCES, CODES OR PLANS	2
PROPOSED PUBLIC WORKS IMPROVEMENTS	2
COMMUNITY DEVELOPMENT AUTHORITY REVITALIZATION ACTIVITIES	3
SUMMARY OF TOTAL PROJECT COSTS AND ECONOMIC FEASIBILITY	3
PROMOTION OF ORDERLY LAND DEVELOPMENT	3
EXPECTATIONS FOR DEVELOPMENT	9
METHODS FOR THE RELOCATION OF DISPLACED PERSONS	9
LEGAL DESCRIPTION (ORIGINAL BOUNDARY)10	C
LEGAL DESCRIPTION (BOUNDARY AMENDMENT)12	2

EXHIBITS

- A. DISTRICT BOUNDARY
- B. PROPERTY CONDITIONS
- C. EXISTING ZONING
- D. PROPOSED ZONING
- E. EXISTING LAND USE
- F. PROPOSED LAND USE
- G. OPINION LETTER



THIRD AMENDMENT to TAX INCREMENTAL FINANCE DISTRICT NO. 32 (UPPER STATE ST)

PROJECT PLAN

(NOTE: Sections highlighted in grey are substantive additions or amendments to the Project Plan.)

INTENT AND PURPOSE

On July 1, 2003, the City of Madison created Tax Increment District #32 (the "District") to achieve three objectives:

- 1. Finance public works and improvements.
- 2. Provide assistance to the private sector which will result in the elimination of blighted conditions.
- 3. Stimulate planned commercial, housing and mixed-use development.

In 2012, Hovde Properties ("Hovde") decided it was going to partner with the City of Madison to redevelop the property at 309 West Johnson Street. It is anticipated that this TIF generator will create additional incremental value in territory not included in the original TID #32 boundary as previously amended. As a part of the redevelopment of 309 West Johnson Street, the City will see the completion of a newly remodeled and improved Fire Administration Facility for the Madison Fire Department ("MFD").

Effective October 1, 2004 Wisconsin TIF Law (Wis. Stats. 66.1105) enables the City of Madison to amend a TID boundary for up to four (4) times after its creation. This 2013 amendment is the third amendment to the TID #32 boundary and project plan.

It is the City of Madison's intent in amending TID #32 to provide assistance to Hovde's redevelopment of the property at 309 West Johnson Street. The purpose of these activities will be to further the City's efforts to create additional incremental value through the development of approximately 255 apartment units, 330 parking stalls and 54,000 gross square feet of office and retail uses.

PROPOSED CHANGES IN ORDINANCES. CODES OR PLANS

Code and Plan Changes

The estimated cost of this activity is \$1,500,000. \$0

F:\Recommon\RE Projects\10050 TID #32 Amendment - 2013 Johnson Dayton Amendment\Project Plan

2

The project elements proposed in the Third Amendment conform to the objectives and conceptual recommendations contained in the City of Madison Comprehensive Plan ("Comprehensive Plan") as approved by the Common Council on January 17, 2006 and amended on March 20, 2012. No changes in the City Building Codes or other City Ordinances appear to be necessary to implement the Third Amendment.

Zoning Changes

The Third Amendment is located within a commercial and residential area that is generally zoned for residential and commercial uses. The existing zoning categories in the Third Amendment include PD, DR2, and UMX as shown on Exhibit C. The proposed Hovde project site is currently zoned PD. Proposed zoning changes are shown on Exhibit D.

PROPOSED PUBLIC WORKS IMPROVEMENTS

2013 Amendment Public Improvements

Total Public Improvements

OTHER REVITALIZATION ACTIVITIES

Revitalization Loans

Where necessary or convenient to the implementation of the Third Amendment, TIF assistance in the form of loans may be provided to private development projects that demonstrate that "but for" such TIF assistance, the project would not occur.

TIF Law allows such funds to be used to reduce the cost of site acquisition or site improvements including the construction or razing of buildings, parking facility construction, site preparation, environmental remediation, landscaping and similar types of related activities.

The estimated cost of this activity is

2013 Amendment Revitalization Loans

Small Cap TIF Loans

The Third Amendment contemplates the creation of a Small-Cap TIF Loan program. This program would help those households interested in rehabilitating existing rental property by converting units that may have housed large numbers of tenants to owner-occupied property of one to three units. The Common Council authorized \$300,000 per year over 5 years in the 2010 Capital Improvements Plan (CIP).

2013 Amendment Small Cap TIF Loans

\$0

\$0

\$19,980,000

\$19,000,000.

10% Affordable Housing Set-Aside Loans

City of Madison TIF Policy requires that where practicable, ten percent (10%) of the District's tax increments be set aside to assist affordable housing. For practical purposes, this is estimated as 10% of the net present value of tax increments anticipated over the remaining life of the District, assuming these funds are made available initially as general obligation borrowing. The Third Amendment is not a determinant of where, how or when such projects might be developed.

The estimated cost of this activity is **\$0**.

NOTE: The First Amendment to TID #32, approved in 2006, allocated \$2.2 million in the project plan. No further amount is necessary.

Organizational, Administrative and Professional Costs

This category of project costs includes estimates for administrative, professional, organizational and legal costs. Project costs may include salaries, including benefits, of employees engaged in the planning, engineering, implementing and administering activities in connection with the Third Amendment, supplies and materials, contract and consultant services, and those costs of City departments such as the Comptroller's Office, City Attorney, City Engineering, Parks Division, Planning & Development and the Office of the Mayor.

The estimated cost of this activity is \$350,000. NOTE: The First Amendment to TID #32, approved in 2006, allocated \$500,000 in the project plan. No further amount is necessary.

COMMUNITY DEVELOPMENT AUTHORITY REVITALIZATION ACTIVITIES

In addition to the traditional public improvements such as streets and utilities, the Third Amendment includes a variety of other improvements aimed at improving the total area. In accordance with Section 66.1333 of the State Statutes (Redevelopment Law), the CDA may undertake a variety of revitalization activities, such as land acquisition and bond issuance, as the City's designated development agent within the District. However, the adoption of a TIF Project Plan Amendment and boundary for this Third Amendment does not initiate the creation of a Redevelopment District or otherwise authorize or commit the CDA's use of its eminent domain or bonding powers.

In order to engage in these activities, the CDA must create a Redevelopment District plan and boundary including those properties within that would be assisted by the CDA, conduct a public hearing where persons having a property interest within the proposed Redevelopment District boundary may express their views, and adopt a resolution creating such plan and boundary. The following CDA activities are permitted under Redevelopment Law:

Land Acquisition

In order for the revitalization and development of private property, the acquisition of property and relocation of occupants may be necessary in the Third Amendment. The acquisitions could vary from rights-of-way and air space to entire parcels. Lands acquired by the CDA may be leased or sold at market rate or reduced costs to assist in creating financially feasible, eligible projects. Such acquisitions shall follow requirements set forth in Section 66.1333 (Redevelopment Law) and Chapter 32 (Eminent Domain Law) of the Wisconsin Statutes. At this time, it is uncertain if land will be acquired by the CDA for revitalization purposes.

Inclusion of a cost estimate with respect to land acquisition does not represent an estimated value or imply any plan or intent to acquire property. At such time when the City finds such action to be necessary and appropriate to stimulate redevelopment of the Third Amendment, an accurate estimate of the actual acquisition cost, if any, may be made, funds budgeted and an authorizing resolution adopted by the Common Council to provide such funds to the CDA.

The estimated cost of this activity is \$0.

Bond Issuance

The CDA may use its powers under Redevelopment Law to issue financing in the form of housingrevenue or lease-revenue bonds in order to facilitate development projects.

DETAILED ESTIMATE OF TIMING AND PROJECT COSTS

The following are eligible project costs as provided for under 66.1105 (2)(f), Wisconsin Statutes and the timing in which certain project costs will be incurred. Certain project costs will be subject to the anticipated long-term development expectations as described elsewhere in this Plan. The actual TIF-eligible project costs may vary or may be adjusted or substituted for other TIF-eligible costs without a project plan amendment, so long as the total amount of TIF-eligible costs does not exceed the total TIF-eligible project cost adopted in the Project Plan, as Amended.

Public Improvements	TIF Cost	Assessable Cost	Other Funds	Total Cost	Year
Street Reconstruction	\$5,276,800	\$600,000	\$1,000,000	\$6,876,800	2003-25
Other Public Works Projects	\$10,919,200	\$0	\$0	\$10,919,200	2003-25
Subtotal-Public Improvements	\$16,196,000	\$600,000	\$1,000,000	\$17,796,000	2003-25

TID #32 Project Plan Costs (Including First Amendment)

Other Revitalization:	TIF Cost	Assessable	Other Funds	Total Costs	Year
		<u>Cost</u>			
Revitalization Loans	\$3,000,000	\$0	\$0	\$3,000,000	2003-25
Affordable Housing Set-	\$2,244,000	\$0	\$0	\$2,244,000	2003-25
Aside					
Land Acquisition	\$500,000	\$0	\$0	\$500,000	2003-25
Subtotal-Other	\$5,744,000	\$0	\$0	\$5,744,000	2003-25
Revitalization					

Administrative Cost	TIF Cost	Assessable	Other Funds	Total Costs	Year
		<u>Cost</u>			
Admin. & Professional	\$500,000	\$0	\$0	\$500,000	2003-25
Subtotal-All Categories	\$22,440,000	\$600,000	\$1,000,000	\$24,040,000	2003-25
Financing Costs	\$6,171,000	\$0	\$0	\$6,171,000	2003-25
TOTAL COST	\$28,611,000	\$600,000	\$1,000,000	\$30,211,000	2003-25

ACTUAL & PROJECTED TID #32 Project Plan Expenditures (Including First Amendment)*

*NOTE: These are expenditures incurred through 2009 plus those State St. Infrastructure Costs that have been identified in the 2010-15 CIP

Actual Costs to Date	TIF Cost	Assessable	Other Funds	Total Costs	<u>Year</u>
		Cost			
State St Infrastructure	\$16,286,000	\$600,000	\$1,000,000	\$17,886,000	2003-15
Parks (Lisa Link)	\$650,000	\$0	\$0	\$650,000	2003-09
Parks (Other)	\$10,000	\$0	\$0	\$10,000	2003-09
Area Plan	\$10,000	\$0	\$0	\$10,000	2003-09
Payments to developer	\$3,000,000	\$0	\$0	\$3,000,000	2003-09
(University Square)					
Administrative Cost	\$350,000	\$0	\$0	\$350,000	2003-09
TOTAL COST	\$20,306,000	\$600,000	\$1,000,000	\$21,906,000	2003-09

TID #32 Third Amendment Project Plan Costs

Public Improvements	TIF Cost	Assessable	Other Funds	Total Cost	Year
		Cost			
Gilman Street rehab	\$321,000	\$36,000	\$0	\$357,000	2010-19
Carroll Street rehab	\$375,000	\$42,000	\$0	\$417,000	2010-19
Undergrounding	\$650,000	\$0	\$0	\$650,000	2010-19
Subtotal-Public	\$1,346,000	\$78,000	\$0	\$1,424,000	2010-19
Improvements					

Other Revitalization:	TIF Cost	Assessable	Other Funds	Total Costs	Year
		<u>Cost</u>			
Revitalization Loans*	\$16,000,000	\$0	\$0	\$16,000,000	2010-19
Small CAP TIF Program**	\$1,500,000	\$0	\$0	\$1,500,000	2010-15
Affordable Housing Set- Aside***	\$0	\$0	\$0	\$ 0	2010-19
Land Acquisition	\$0	\$0	\$0	\$0	2010-19
Subtotal-Other Revitalization	\$17,500,000	\$0	\$0	\$17,500,000	2010-19

Administrative Cost	TIF Cost	Assessable Cost	Other Funds	Total Costs	<u>Year</u>
Admin. & Professional	\$0	\$0	\$0	\$0	2010-19
Subtotal-All Categories (Second and Third Amendment)	\$18,846,000	\$78,000	\$0	\$18,924,000	2010-19
Total Actual & Projected Expenditures	\$20,306,000	\$600,000	\$1,000,000	\$21,906,000	2003-09
Sub-Total Project Costs (Actual & Projected and Second and Third Amendment)	\$39,152,000	\$678,000	\$1,000,000	\$40,830,000	2010-19
Financing Costs (Second Amendment)	\$5,182,000	\$0	\$0	\$5,182,000	2010-19
Existing Financing Costs	\$1,641,000	\$0	\$0	\$1,641,000	2010-19
Sub-Total Financing Costs	\$6,823,000	\$0	\$0	\$6,823,000	2010-19
TOTAL COST	\$45,975,000	\$678,000	\$1,000,000	\$47,653,000	2010-19

*NOTE: The Third Amendment to TID #32 proposes to make a \$3.4 million loan to the 309 West Johnson St project utilizing a portion of the already budgeted \$16 million. As such, there is no change to the existing TID #32 budget.

NOTE: Small Cap TIF Program is included in 2010-2015 Capital Improvements Program. *NOTE: **\$2.2 million was included in the First Amendment to TID #32 for the Affordable Housing Set-aside program.**

SUMMARY OF TOTAL PROJECT COSTS AND ECONOMIC FEASIBILITY

Total Project Costs

The total project costs for the Project Plan as amended are estimated at approximately \$40,830,000. Of this total, approximately \$678,000 will be assessable to property owners, \$1,000,000 has been identified for other funding sources, and **\$39,152,000 of eligible costs may be supported by TIF.** It should be noted that there is no change in the proposed budget for TID #32 as a result of the Third Amendment.

TIF Law requires that the City identify those costs that are either assessable to property owners who benefit by those improvements, or are funded through other fees or other funding sources.

In the event that certain assessable project costs are hereafter identified within the expenditure period, the assessments will be determined in accordance with the City's Board of Public Works standard special assessment policies. The balance of the project costs will require financial support by incremental taxes from the District and other financing sources as demonstrated below:

Eligible project costs include the estimated costs of planning, engineering, construction or reconstruction of public works and improvements, revitalization loans, a Small CAP TIF program, financing costs and the cost of CDA revitalization activities. Non-eligible or assessable costs are expected to be paid from revenue sources other than tax increments.

	TIF Costs	Special Assessments	Total Project Costs
Total TID Project Costs	\$39,152,000	\$678,000	\$40,830,000

The City of Madison's decision to authorize expenditures to pay for eligible TIF project costs will be contingent upon development actually occurring or committed to occur. Per TIF Law, the City shall make all expenditures within 22 years of the District's creation date (July 1, 2003). Therefore, all expenditures must be made before July 1, 2025. The maximum life by which the District may collect tax increments to pay for project expenditures is 27 years or until **2030**. Since the vast majority of the project cost is financed with long-term debt, borrowing would be undertaken only when sufficient development actually occurs to support each borrowing segment and the expenditure of such funds.

Each individual cost element of the Amendment will require subsequent approval by the Common Council and/or the CDA. The method of financing and the individual debt issues will also require Common Council approval. It is the City's intent to closely monitor all planned and actual development within the District. The actual City investment in the District therefore may vary from the amounts shown herein.

Economic Feasibility

The District's economic feasibility is best demonstrated by its potential to generate TIF funds from economic growth to pay for eligible project costs. Although the District's economic growth is based upon unpredictable variables, the City may forecast anticipated growth, using conservative, observable appreciation and mill rates and anticipated near-term development projects or **"TIF generators"**.

Upon analysis of these and other factors, the City and other overlying tax jurisdictions (Dane County, Madison Metropolitan School District and Madison Area Technical College) agree to allocate their portion of the tax levy on new economic growth in the District over the remainder of its 27-year life to pay for eligible project costs incurred in the District. These tax revenues or **"tax increments"** flow directly to the City until these costs are paid and the District is closed, and the value growth returned to overlying tax

jurisdictions. The present value (i.e. their value in today's dollars) of the estimated tax increments indicates the amount of TIF funds that may be available in the near-term, which as stated earlier, demonstrates the District's economic feasibility.

The determination of economic feasibility for the District is based on planned development and appreciation of the District's base value until 2030. The base value as of January 1, 2013 of the property added by the Third Amendment is assessed at \$14,960,000. It should be noted that the property located at 309 West Johnson Street is owned by the City and as such, has no assessed value.

TIF Law requires that the base value of the original District is re-calculated whenever territory is added by adding its base value to the equalized assessed value of property located in the Amendment as of January 1 of the year of the amendment. The base value of the existing District, including the First and Second Amendments from 2006 and 2010, was certified by State of Wisconsin Department of Revenue at an equalized assessed value of \$395,471,100. Therefore, the recalculated base value of the combined existing District and the Third Amendment is estimated at \$410,431,100.

The Third Amendment's economic feasibility is best demonstrated by its potential to generate tax increments to pay for improvement costs incurred therein. Therefore, the Third Amendment reflects the impact of growth solely within the amended boundary, and solely upon the \$14,960,000 base value therein.

Financial Status of the Current District

The total estimated cost of public improvements and loans to private development adopted in 2010 as part of the Second Amendment to the District shall not change from \$39,152,000. The planned \$16,000,000 expenditure to assist the Edgewater Project, adopted in the Second Amendment, is no longer anticipated. In aggregate, the Original, First and Second Amendments ("Current District") are generating approximately \$2,700,000 of tax increment to recover a unrecovered cost balance of \$4,487,000.

Projections Concerning the Third Amendment to the District

The forecasted \$63,492,000 of incremental growth in the proposed Third Amendment to the District is predicated upon \$44,246,000 of incremental value of the 309 West Johnson apartment/commercial project and \$19,246,000 of appreciation within the Third Amendment until 2030.

The City plans to provide approximately \$3,400,000 as TIF loan assistance to the 309 West Johnson project located within the proposed Third Amendment. The estimated \$63,492,000 of incremental value generated by 309 West Johnson, appreciating over time, could generate approximately \$930,000 per year of tax increment.

TIF Generators

The City anticipates that Hovde will redevelop the site at 309 West Johnson Street into the following components:

- 255 residential dwelling units;
- 54,000 SF of commercial office space (approximately 30,000 which will be sold to the City of Madison for the use as MFD Administration facilities);
- Approximately 330 parking stalls.

The total finished value of this redevelopment project is projected to be \$44,246,000 at completion. The base value of \$14,960,000 would still be apportioned for tax levy purposes for the remaining life of the District. The incremental value of \$63,492,000 is the difference between the estimated finished value of the project and the base value.

Estimate of Tax Increments

The base value of the existing TID #32 District as of January 1, 2009 is \$395,471,100. The base value of the Third Amendment as of January 1, 2012 is \$14,960,000. The estimated **economic growth** over the life of the Third Amendment, including generators and value appreciation until 2030, is estimated at \$78,452,000. The **value increment**, or the difference between economic growth and base value, is estimated at approximately \$63,492,000. The total of **tax increments** collected on the value increment until **2030** is estimated at approximately \$12,899,000.

PROMOTION OF ORDERLY LAND DEVELOPMENT

The Third Amendment boundary contains two parcels and is generally bounded by Broom St, Dayton St, Johnson St and Henry St.

Survey of Conditions (Blight Study)

The City commissioned a Survey of Conditions ("Blight Study") for the Third Amendment finding 67% of the amended area to be in blighted condition. Copies of the Blight Studies are on file with the Department of Planning and Development. A map showing blighted parcels is shown on Exhibit B.

Conformance to Plans

As stated earlier, the primary intent and purpose of the Third Amendment is to redevelop 309 West Johnson Street. The City of Madison Plan Commission has determined that the 309 West Johnson Street project is consistent with the goals set forth in the City of Madison's <u>Comprehensive Plan</u>. This is is summarized in the following:

City of Madison Comprehensive Plan: Volume II: Page 2-109-111

Downtown Residential Sub-Districts (State Street (b))

- Recommended Land Uses
 - Mixed-use buildings with a combination of retail, dining, entertainment, office or service uses on the ground floor and residential uses on upper floors.
 - Government or institutional uses.
 - Cultural and arts facilities and activities
 - Education facilities
 - o Dining and entertainment.
 - Multi-unit residential buildings
 - Commercial lodging
 - o Structured parking, but not on State Street frontage.
 - Public and private open space.

Downtown Residential Sub-Districts (Broom Street (c))

- Recommended Land Uses
 - Mixed-use high-rise and mid-rise buildings with first floor retail, service, dining, entertainment, or offices, and upper floor residential use.
 - Multi-unit high-density residential (>60 dwelling units per net acre), specific density ranges and dwelling unit types defined in adopted neighborhood or special area plans.
 - Structured parking.
 - Public and private open space.

City of Madison Comprehensive Plan: Volume II: Pages 5-11 and 5-16

Economic Development (Objective 9)

• Redevelop appropriate underutilized, obsolete, abandoned or contaminated sites for commercial and industrial uses.

Economic Development (Objective 16)

• Enhance the economic vitality of Downtown Madison by retaining, expanding and locating private enterprises.

The Third Project Plan Amendment and boundary is also consistent with <u>City TIF Policy</u>. In particular, the 309 West Johnson Street redevelopment creates jobs and incremental value. The 309 West Johnson Street redevelopment conforms to the following TIF Objectives, Strategies and Policies:

Goal 2: Support Neighborhood Revitalization, including Downtown

 Objective 5 – Urban in-fill projects that either increase or decrease density consistent with the City comprehensive plan

EXPECTATIONS FOR DEVELOPMENT

Potential Areas of Development

The primary area for potential commercial and residential development in the Third Amendment to TID #32 is the redevelopment of the 309 West Johnson Street. Existing and proposed land uses are shown on Exhibit E and Exhibit F.

The re-zoning of any existing commercial uses or the integration of other uses into the Third Amendment would be subject to future Plan Commission review and Common Council approval.

Timeframe for Development

The 309 West Johnson Street redevelopment is anticipated to be under construction in 2014 with the project forecasted for completion and full assessment by 2018.

METHODS FOR THE RELOCATION OF DISPLACED PERSONS

Where the relocation of individuals and business operations would take place as a result of the City of Madison's acquisition activities occurring within the Third Amendment, relocation will be carried out in accordance with the relocation requirements set forth in Chapter 32 of the Wisconsin Statutes or the Federal Uniform Relocation Assistance and Real Property Acquisitions Policy Act of 1970 (P.L. 91-646) as applicable.

LEGAL DESCRIPTION (Original Boundary)

Part of the following platted lands located in the part of the Southeast ¼ of Section 14 and part of the Northeast ¼ of Section 23, all in Town 7 North, Range 9 East, City of Madison, Dane County, Wisconsin;

Part of Lot 6, Block 8, Madison Original Plat, Part of Lot 9, Block 40, Madison Original Plat, All of Lots 8,9,10 and 11, Block 53, Madison Original Plat, Part of Lot 6 and all of Lots 7,8,9,10,11 and 12, Block 54, Madison Original Plat, All of Lots 1-14 (inclusive), Block 55, Madison Original Plat, All of Lots 1-3 (inclusive), Block 56, Madison Original Plat, All of Lots 1-3 (inclusive), Block 57, Madison Original Plat, All of Lots 1-14 (inclusive), Block 58, Madison Original Plat, All of Lots 20-24 (inclusive), Block 59, Madison Original Plat, Part of Lot 18, Block 63, Madison Original Plat, All of Lots 1-11 (inclusive) and 14, Block 64, Madison Original Plat, All of Lots 1-3 (inclusive), Block 76, Madison Original Plat, All of Lots 1-3 (inclusive), Block 77, Madison Original Plat, All of Lots 1-10 (inclusive), Block 82, Madison Original Plat, All of Lots 6-10 (inclusive), Block 83, Madison Original Plat, All of Lots 1-7 (inclusive), Davton Building Company Replat. Part of Lot 9, Wells Subdivision of Block 9 of University Addition,

More particularly described as follows:

Beginning at the southernmost point of Block 61, Madison Original Plat at the intersection of North Henry Street and West Gilman Street; thence southeasterly, along the northeasterly line of North Henry Street, 570 feet; thence northeasterly 66 feet more or less to a point on the northeasterly line of Lot 18, Block 63, Madison Original Plat; thence southeasterly, along said northeasterly line, 90 feet to the northwesterly line of West Johnson Street; thence northeasterly, along said northwesterly line of West Johnson Street, 1056 feet to a point on the northeasterly line of Wisconsin Avenue, also being the most southerly point of Block 92, Madison Original Plat; thence southeasterly, along said northeasterly line of Wisconsin Avenue, 396 feet to a point on the southeasterly line of East Dayton Street, also being the most westerly point of Block 90, Madison Original Plat; thence southwesterly, along the southeasterly line of East and West Dayton Street, 462 feet to a point on the northeasterly line of North Carroll Street and the most westerly point of Block 83, Madison Original Plat; thence southeasterly, along the northeasterly line of North Carroll Street, 132 feet to the southernmost point of Lot 1, Block 83, Madison Original Plat; thence northeasterly along the southeasterly line of Lots 1,2,3 and 5, Block 83, 330 feet to the southwesterly line of Wisconsin Avenue; thence southeasterly, along said southwesterly line of Wisconsin Avenue, and the southeasterly prolongation thereof, 232 feet to the southeasterly line of West Mifflin Street; thence southwesterly, along said southeasterly line of West Mifflin Street, 291 feet to the most westerly point of the Capitol Square as platted by the Madison Original Plat; thence southwesterly, 100 feet, more or less, to a point on the southeasterly line of West Mifflin Street and the most northerly point of Block 75. Madison Original Plat: thence southwesterly, along said southeasterly line of West Mifflin Street, 330 feet to a point on the southwesterly line of North Fairchild Street and the most northerly point of Block 66, Madison Original Plat; thence northwesterly along said southwesterly line of North Fairchild Street, 287.72 feet to the south line of State Street; thence westerly along the south line of State Street to the northeasterly line of North Henry Street; thence southeasterly to the southernmost point of Block 65, Madison Original Plat and a point on the northwesterly line of West Mifflin Street; thence southwesterly along the northwesterly line of West Mifflin Street, 198 feet to the southernmost point of Lot 11, Block 53; thence northwesterly 264 feet to the most westerly point of Lot 8, Block 53, also a point on the southeasterly line of West Dayton Street; thence westerly to the southernmost point of Lot 12, Block 54; thence northwesterly 132 feet to the westernmost point of said Lot 12; thence southwesterly, along the southeasterly line of Lot 6, Block 54, 33 feet; thence northwesterly 132 feet to a point on the southeasterly line of West Johnson Street; thence southwesterly along said southeasterly line of West Johnson Street, 429.37 feet to a point on the southwesterly line of North Broom Street; thence northwesterly along the southwesterly line of North Broom Street, 264 feet to a point on the southeasterly line of the northwesterly one-half (1/2) of Lot 9, Block 40, Madison Original Plat; thence southwesterly along the southeasterly line of the northwesterly

one-half (1/2) of Lot 9, 66 feet to a point on the southwesterly line of said Lot 9; thence northwesterly along said southwesterly line of said Lot 9, 66 feet; thence northerly 90 feet, more or less, to the easternmost point of Block 39, Madison Original Plat, also being a point on the southwesterly line of North Broom Street; thence northwesterly along the southwesterly line of North Broom Street, 264 feet to the northernmost point of Block 39, Madison Original Plat, also being a point on the southeastern line of West Gilman Street; thence southwesterly along the southeastern line of West Gilman Street, 198 feet to the westernmost point of Lot 7, Block 39; thence northwesterly 66 feet to a point on the northwesterly line of West Gilman Street; thence continuing northwesterly 10 feet to a point on the west line of Lot 9, Wells Subdivision of Block 9 of University Addition: thence northerly 100 feet to the south line of State Street: thence continuing northerly 66 feet to the north line of State Street and the southwest corner of the east one-half (1/2) of Lot 6, Block 8, Madison Original Plat; thence continuing northerly along the west line of the east one-half (1/2) of Lot 6, Block 8, 132 feet; thence easterly 33 feet to the east line of said Block 8; thence northerly, along the east line of Lot 5, Block 8, to the point of intersection with the southwesterly line of Lot 6, Block 59, Madison Original Plat; thence southeasterly along the southwesterly line of Lot 6 to the westernmost point of Lot 23, Block 59, Madison Original Plat; thence northeasterly along the northwesterly line of Lots 23,22,21 and 20, Block 59, to the northernmost point of said Lot 20; thence southeasterly along the northeasterly line of said Lot 20, 132 feet to the northwesterly line of West Gilman Street; thence northeasterly along the northwesterly line of West Gilman Street, 396 feet to the point of beginning.

City of Madison Parcel Numbers:

251-0709-144-2020-6	251-0709-144-2021-4	251-0709-144-2022-2
251-0709-144-2023-0	251-0709-144-2026-4	251-0709-144-2027-2
251-0709-144-2038-9	251-0709-144-2101-4	251-0709-144-2102-2
251-0709-144-2103-0	251-0709-144-2104-8	251-0709-144-2105-6
251-0709-144-2106-4	251-0709-144-2110-5	251-0709-144-2111-3
251-0709-144-2112-1	251-0709-144-2113-9	251-0709-144-2114-7
251-0709-144-2115-5	251-0709-144-2116-3	251-0709-144-2117-1
251-0709-144-2118-9	251-0709-144-2119-7	251-0709-144-2120-4
251-0709-144-2121-2	251-0709-144-2122-0	251-0709-144-2123-8
251-0709-144-2124-6	251-0709-144-2125-4	251-0709-144-2211-1
251-0709-144-2302-8	251-0709-144-2504-0	251-0709-144-2506-6
251-0709-144-2507-4	251-0709-144-2508-2	251-0709-144-2509-0
251-0709-144-2601-4	251-0709-144-2602-2	251-0709-144-2603-0
251-0709-144-2604-8	251-0709-144-2605-6	251-0709-144-2606-4
251-0709-144-2607-2	251-0709-144-2608-0	251-0709-144-2701-2
251-0709-144-2702-0	251-0709-144-2703-8	
251-0709-144-2704-6	251-0709-144-2705-4	251-0709-144-2706-2
251-0709-144-2707-0	251-0709-144-2708-8	251-0709-144-2709-6
251-0709-144-2710-3	251-0709-144-2711-1	251-0709-144-2713-7
251-0709-144-2801-0	251-0709-144-2802-8	251-0709-144-2803-6
251-0709-144-2804-4	251-0709-144-2805-2	251-0709-144-2806-0
251-0709-144-2807-8	251-0709-144-2808-6	251-0709-231-0101-1
251-0709-231-0102-9	251-0709-231-0103-7	251-0709-231-0104-5
251-0709-231-0105-3	251-0709-231-0106-1	251-0709-231-0107-9
251-0709-231-0108-7	251-0709-231-0109-5	251-0709-231-0110-2
251-0709-231-0301-7	251-0709-231-0302-5	251-0709-231-0303-3
251-0709-231-0304-1	251-0709-231-0305-9	251-0709-231-0306-7
251-0709-231-0307-5	251-0709-231-0308-3	251-0709-231-0309-1
251-0709-231-0310-8	251-0709-231-0312-4	251-0709-231-0314-0
251-0709-231-0401-5	251-0709-231-0402-3	251-0709-231-0403-1
251-0709-231-0404-9	251-0709-231-0405-7	251-0709-231-0408-1
251-0709-231-0409-9	251-0709-231-0410-6	251-0709-231-0506-3
251-0709-231-0601-1	251-0709-231-0602-9	251-0709-231-0603-7
251-0709-231-0604-5	251-0709-231-0701-9	251-0709-232-0201-7
251-0709-232-0202-5	251-0709-232-0203-3	

LEGAL DESCRIPTION (2006) – FIRST Boundary Amendment

A parcel of land located in the SE ¼ and the SW ¼ of the SE ¼, and in the SE ¼ and the SW ¼ of the SW ¼ of Section 14, and located in the NW ¼ and the NE ¼ of the NE ¼, and in the NW ¼ and the NE ¼ of the NW ¼ of Section 23, T7N, R9E of the Fourth Principal Meridian, City of Madison, Dane County, described as follows:

Commencing at the Southeast corner of said Section 14: thence along the South line of the SE ¼ of said Section, West to the intersection of the northeasterly right of way of North Carroll Street, and the Southeasterly right of way of West Mifflin Street, said point also being the point of beginning; thence across said North Carroll Street, southwesterly to the intersection of the southwesterly right of way of said North Carroll Street, and the southeasterly right of way of West Mifflin Street; thence along said southeasterly right of way, southwesterly to the intersection of said southeasterly right of way, and the southwesterly right of way of North Fairchild Street; thence along said southwesterly right of way, northwesterly to the intersection of said southwesterly right of way, and the southerly right of way of State Street; thence along said southerly right of way, westerly to the intersection of said southerly right of way, and the northeasterly right of way of North Henry Street; thence along said northeasterly right of way, southeasterly to the intersection of said northeasterly right of way, and the northwesterly right of way of West Mifflin Street; thence along said northwesterly right of way, southwesterly to the southerly corner of Lot 11, Block 53, City of Madison; thence along the southwesterly line of said Lot 11, northwesterly to the southeasterly line of Lot 2, Certified Survey Map No. 3753; thence along said southeasterly line, northeasterly about 3 feet, to the easterly corner of said Lot 2; thence along the northeasterly line of said Lot 2, northwesterly to the southeasterly right of way of West Dayton Street; thence across said West Dayton Street, westerly to the easterly corner of Lot 13; thence along the northeasterly line of said Lot 13, northwesterly to the northerly corner of said Lot; thence along the northwesterly line of said Lot, southwesterly to the easterly corner of the southwesterly half of Lot 6, Block 54, City of Madison; thence along the northeasterly line of said southwesterly half of Lot 6; northwesterly to a point 128.7 feet southeasterly of the southeasterly right of way of West Johnson Street; thence southwesterly, perpendicular to the northeasterly line of the southwesterly half of said Lot 6, 0.51 feet; thence northwesterly to a point on the southeasterly right of way of West Johnson Street 0.22 feet southwesterly of the northerly corner of the southwesterly half of said Lot 6; thence along said southeasterly right of way of West Johnson Street, southwesterly to the intersection of said southeasterly right of way, and the southwesterly right of way of North Broom Street; thence along said southwesterly right of way, northwesterly to the intersection of said southwesterly right of way and the northwesterly right of way of West Johnson Street; thence along said northwesterly right of way, and along the northerly right of way of said West Johnson Street, southwesterly and westerly to the intersection of said northerly right of way and the centerline of vacated portion of North Murray Street; thence along said centerline, northerly to the intersection of said centerline and the southerly right of way of University Avenue; thence along said southerly right of way, easterly to the southerly elongation of the easterly right of way of Fitch Court; thence along said southerly elongation, northerly to the northerly right of way of University Avenue; thence along said northerly right of way, easterly to the intersection of said northerly right of way and the westerly right of way of North Lake Street: thence along said westerly right of way, northerly to the intersection of said westerly right of way and the southerly right of way of State Street; thence along said southerly right of way, westerly to the intersection of said southerly right of way and the westerly right of way of North Park Street; thence along said westerly right of way, northerly to the intersection of said westerly right of way, and the northerly right of way of Langdon Street; thence along said northerly right of way, easterly to the intersection of said northerly right of way and the easterly right of way of North Lake Street; thence along said easterly right of way, southerly to the northwesterly corner of the southerly 110 feet of Lot 14, Block 7, City of Madison; thence along the northerly line of said southerly 110 feet of Lot 14, easterly to the easterly line of said Lot 14; thence in a perpendicular direction to said easterly line of Lot 14, easterly 8 feet; thence in a parallel direction to said easterly line of Lot 14, southerly 20 feet; thence in a perpendicular direction to said easterly line of Lot 14, westerly 8 feet to said easterly line of Lot 14: thence along said easterly line, southerly to the northerly right of way of State Street; thence along said northerly right of way, easterly to the southwesterly corner of the easterly 30.5 feet of Lot 10, Block 7, City of Madison; thence along the westerly line of said easterly 30.5 feet, northerly to the northerly line of said Lot 10; thence along said northerly line, and along the northerly line of Lot 9, said Block 7, easterly to

the southwesterly corner of the easterly 25 feet of Lot 6, said Block 7; thence along the westerly line of said easterly 25 feet, northerly to the southerly right of way of Langdon Street; thence along said southerly right of way, easterly to the intersection of said southerly right of way, and the easterly right of way of North Frances Street; thence along said easterly right of way, southerly to the intersection of said easterly right of way, and the northerly right of way of State Street; thence along said northerly right of way, easterly to the southwesterly corner of the easterly 35.5 feet of Lot 6, Block 8, City of Madison; thence along the westerly line of said easterly 35.5 feet, northerly to the northerly line of said Lot 6; thence along said northerly line, easterly to the westerly line of Block 59, City of Madison; thence along said westerly line of Block 59, northerly to a point 132 feet southerly of the southerly right of way of Langdon Street, said point also being the westerly corner of that parcel of land, which currently bears the Tax Identification Parcel No. 070914420074; thence along the southwesterly line of said parcel, southeasterly to the southerly corner of said parcel; thence along the southeasterly line of said parcel. and along the southeasterly line of Lots 8 and 9, said Block 59, northeasterly to the northerly corner of Lot 20, said Block 59; thence along the northeasterly line of said Lot 20, southeasterly to the northwesterly right of way of West Gilman Street; thence along said northwesterly right of way, northeasterly to the intersection of said northwesterly right of way, and the northeasterly right of way of North Henry Street; thence along said northeasterly right of way, southeasterly to the westerly corner of the southeasterly 90 feet of Lot 18, Block 63, City of Madison; thence along the northwesterly line of said southeasterly 90 feet, northeasterly to the northerly corner of said southeasterly 90 feet; thence along the northeasterly line of said southeasterly 90 feet, southeasterly to the northwesterly right of way of West Johnson Street; thence along said northwesterly right of way, northeasterly to the intersection of said northwesterly right of way. and the northeasterly right of way of Wisconsin Avenue; thence along said northeasterly right of way, southeasterly to the intersection of said northeasterly right of way and the southeasterly right of way of West Dayton Street; thence along said southeasterly right of way, southwesterly to the intersection of said southeasterly right of way and the northeasterly right of way of North Carroll Street; thence along said northeasterly right of way, southeasterly to the westerly corner of Lot 10, Block 83, City of Madison; thence along the northwesterly line of said Lot 10, and along the northwesterly line of Lot 8, said Block 83, northeasterly to the southerly corner of Lot 3, said Block 83; thence along the southwesterly line of said Lot 3, northwesterly to the westerly corner of the southeasterly 4 feet of said Lot 3; thence along the northwesterly line of said southeasterly 4 feet, and along the northwesterly line of the southeasterly 4 feet of Lot 5, said Block 83, northeasterly to the southwesterly right of way of Wisconsin Avenue; thence in a perpendicular direction to the northeasterly right of way of said Wisconsin Avenue, northeasterly to said northeasterly right of way; thence along said northeasterly right of way, southeasterly to the intersection of said northeasterly right of way and the southeasterly right of way of West Mifflin Street; thence along said southeasterly right of way, southwesterly to the **point of beginning**.

EXCEPT Lots 1 and 2, Certified Survey Map No. 5626, and the northerly 74.78 feet of Lot 2, Certified Survey Map No. 5625.

070914302016	070914427054	070923105071	070923202182
070914302074	070914427062	070923105089	070923202190
070914302131	070914427070	070923105154	070923202207
070914304012	070914427088	070923105162	070923202215
070914304046	070914427096	070923105188	070923203015
070914420206	070914427103	070923105203	070923203023
070914420214	070914427111	070923105211	070923203031
070914420222	070914427137	070923105229	070923203049
070914420230	070914428010	070923105237	070923203057
070914420269	070914428028	070923105245	070923203065
070914420272	070914428036	070923105253	070923203073
070914420389	070914428044	070923105261	070923203081
070914421014	070914428052	070923105279	070923203099
070914421022	070914428060	070923105287	070923203106

Said Parcel of land includes those lands in Dane County that have the following tax parcel numbers:

070914421030	070914428078	070923105295	070923203114
070914421048	070914428086	070923106011	070923203130
070914421056	070923101011	070923106029	070923203205
070914421064	070923101029	070923106037	070923203213
070914421105	070923101037	070923106045	070923203221
070914421113	070923101045	070923107019	070923203239
070914421121	070923101053	070923201019	070923203247
070914421139	070923101061	070923201043	070923203255
070914421147	070923101079	070923201051	070923203263
070914421155	070923101087	070923201069	070923203271
070914421163	070923101095	070923201077	070923203346
070914421171	070923101102	070923201085	070923203354
070914421189	070923103017	070923201118	070923209013
070914421197	070923103025	070923201126	070923209146
070914421204	070923103033	070923201134	070923210151
070914421212	070923103041	070923201142	070923210169
070914421220	070923103059	070923201150	070923211018
070914421238	070923103067	070923201168	070923211042
070914421246	070923103075	070923201259	070923211050
070914421254	070923103083	070923201283	070923211092
070914422111	070923103091	070923201291	070923211109
070914423028	070923103108	070923202017	070923211117
070914425040	070923103124	070923202025	070923211125
070914425066	070923103140	070923202033	070923211175
070914425074	070923104015	070923202041	070923211183
070914425090	070923104023	070923202059	070923211191
070914426014	070923104031	070923202067	070923211208
070914426022	070923104049	070923202075	070923211216
070914426030	070923104057	070923202083	070923211224
070914426048	070923104081	070923202091	070923211258
070914426056	070923104099	070923202108	070923211266
070914426064	070923104106	070923202116	070923211274
070914426072	070923105013	070923202124	070923211282
070914426080	070923105021	070923202132	070923211315
070914427012	070923105039	070923202140	070923211323
070914427022	070923105047	070923202158	070923211331
070914427038	070923105055	070923202166	
070914427046	070923105063	070923202174	

LEGAL DESCRIPTION (2010) – SECOND Boundary Amendment

TID No. 32 (SECOND AMENDMENT) 2010 Legal Description

A parcel of land located in the Northeast 1/4, the Northwest 1/4, the Southwest 1/4, and the Southeast 1/4 of the Southwest 1/4 of Section 13, and in the Northeast 1/4, the Northwest 1/4, the Southwest 1/4, and the Southeast 1/4 of the Southeast 1/4 of Section 14, Township 7 North, Range 9 East of the Fourth Principal Meridian, City of Madison, Dane County, Wisconsin, described as follows:

Beginning at the southerly most corner of Block 61, City of Madison¹, said point being at the intersection of the northeasterly right of way of North Henry Street and the northwesterly right of way of West Gilman Street; thence along said northwesterly right of way, northeasterly to the intersection thereof with the southwesterly right of way of North Carroll Street; thence along said southwesterly right of way, and along the northwesterly elongation thereof, northwesterly to the intersection of said northwesterly elongation with the Dock Line² along the southerly shore of Lake Mendota; thence along said Dock Line, northeasterly to the intersection thereof with the northwesterly elongation of the southwesterly right of way of Wisconsin Avenue, and vacated portion thereof, said point being 330 feet northwesterly of the northwesterly right of way of Langdon Street, as measured along said southwesterly right of way; thence along said northwesterly elongation of the southwesterly right of way of Wisconsin Avenue, southeasterly to the intersection thereof with the Ordinary High Water Mark line of Lake Mendota: thence along said Ordinary High Water Mark line, northeasterly to the intersection thereof with the northwesterly elongation of the northeasterly right of way of North Pinckney Street; thence along said northwesterly elongation, and along said northeasterly right of way of North Pinckney Street, southeasterly to the intersection thereof with the northwesterly right of way of East Gorham Street; thence along said northwesterly right of way, northeasterly to the intersection thereof with the northwesterly elongation of the southwesterly line of vacated portion of North Hancock Street³ (said southwesterly line now being the northeasterly right of way of North Hancock Street between East Gorham Street and East Johnson Street); thence along said northwesterly elongation, and along said current northeasterly right of way of North Hancock Street, southeasterly to the intersection thereof with the northwesterly right of way of East Johnson Street; thence along said northwesterly right of way, northeasterly to the intersection thereof with the southwesterly right of way of North Franklin Street; thence along said southwesterly right of way, northwesterly to the intersection thereof with the northwesterly right of way of East Gorham Street; thence along said northwesterly right of way, northeasterly to the intersection thereof with the northeasterly right of way of North Blair Street; thence along said northeasterly right of way, southeasterly to the intersection thereof with the northwesterly right of way of East Washington Avenue; thence along said northwesterly right of way, southwesterly to the intersection thereof with the southwesterly right of way of said North Blair Street; thence across said East Washington Avenue in a perpendicular direction to the southeasterly right of way thereof, southeasterly to said southeasterly right of way; thence along said southeasterly right of way, southwesterly the intersection thereof with the southwesterly right of way of South Hancock Street; thence along said southwesterly right of way, and along the southwesterly right of way of North Hancock Street, northwesterly to the intersection thereof with the southeasterly right of way of East Mifflin Street: thence along said southeasterly right of way, southwesterly, to the intersection thereof with the southwesterly right of way of North Butler Street; thence along said southwesterly right of way, northwesterly, to the intersection thereof with the easterly right of way of North Hamilton Street; thence across said North Hamilton Street, westerly to the intersection of the westerly right of way of said North Hamilton Street with the southeasterly right of way East Johnson Street; thence along said southeasterly right of way, southwesterly to the intersection thereof with the northeasterly right of way of Wisconsin Avenue; thence along said northeasterly right of way, northwesterly to the intersection thereof with the northwesterly right of way of East Johnson Street, said point also being the southerly most corner of Block 92, City of Madison; thence along said northwesterly right of way of East Johnson Street, southwesterly to the intersection thereof with the southwesterly right of way of Wisconsin Avenue; thence along said southwesterly right of way, northwesterly to the easterly corner of Lot 4, Block 80, City of

¹ <u>Plat of Madison</u> (a.k.a. Pritchette Plat of Madison) recorded on October 10, 1839, in Vol. A of Plats, page 3, as Doc. No. 102.

² Dock Line along southerly shore of Lake Mendota, as established by Madison General Ordinance 14.16.

³ Vacated Portion of North Hancock Street, as vacated by Resolution No. 36435, File No. 4600-189, recorded in Vol. 7644, pg. 1-3, on December 30, 1985, as <u>Doc. No. 1915532</u>.

Madison; thence along the southeasterly lines those parcels of land described in Doc. No. 2163474⁴, Doc. No. 3130262⁵, Doc. No. 2205469⁶, Doc. No. 2296501⁷, and Doc. No. 3300215⁸, (said parcels being said Lot 4, and the northwesterly half, more or less, of Lots 3, 2, and 1, said Block 80), southwesterly to the northeasterly right of way of North Carroll Street; thence along said northeasterly right of way, southeasterly to the intersection thereof with the northwesterly right of way of West Johnson Street; thence along said northwesterly right of way, southwesterly to the southerly corner of Lot 11, Block 63, City of Madison; thence along the southwesterly line of said Lot 11, and along the southwesterly line of Lot 8, said Block 63, northwesterly to the southeasterly right of way of West Gorham Street; thence across said West Gorham Street, northwesterly to the southerly corner of Lot 11, Block 62, City of Madison; thence along the southwesterly line of said Lot 11, northwesterly to the westerly corner thereof, said point also being the easterly corner of Lot 7, said Block 62; thence along the southeasterly line of said Lot 7, and along the southeasterly lines of Lots 6, 5, 4, 3, and 2, said Block 62, southwesterly to the southerly corner of said Lot 2; thence along the southwesterly line of said Lot 2, northwesterly to the easterly corner of the northwesterly 80 feet of Lot 1, said Block 62; thence along the southeasterly line of said northwesterly 80 feet of Lot 1, southwesterly to the northeasterly right of way of North Henry Street; thence along said northeasterly right of way, northwesterly to the point of beginning.

TOGETHER WITH Lots 3, 4, 5, 13, 14, 15, and 16, Block 63, City of Madison, including the entire platted sixty-six (66) feet right-of-way of West Gorham Street lying northwesterly of, and adjacent thereto, said Lots 3, 4, and 5, Block 63. The southwesterly terminus of West Gorham Street right-of-way inclusion being defined by the northwesterly elongation of the southwesterly line of Lot 3, Block 63 to the point of intersection with the northwesterly right-of-way line of West Gorham Street right-of-way inclusion defined by the northwesterly terminus of West Gorham Street, also being the southeasterly line of Block 62 and the northwesterly terminus of West Gorham Street right-of-way inclusion defined by the northwesterly terminus of West Gorham Street right-of-way inclusion defined by the northwesterly terminus of West Gorham Street right-of-way inclusion defined by the northwesterly terminus of West Gorham Street right-of-way inclusion defined by the northwesterly elongation of the southeasterly line of Lot 5, Block 63 to the point of intersection with the northwesterly line of Lot 5, Block 63 to the point of intersection with the northwesterly line of Lot 5, Block 63 to the point of intersection with the northwesterly line of West Gorham Street, also being the southeasterly line of Block 62.

Said Parcel contains the following tax parcels:

0709-133-1301-4	0709-133-2001-9	0709-133-2327-9	0709-144-0714-7
0709-133-1302-2	0709-133-2002-7	0709-133-2328-7	0709-144-0715-5
0709-133-1303-0	0709-133-2003-5	0709-133-2330-2	0709-144-0716-3
0709-133-1304-8	0709-133-2004-3	0709-133-2331-0	0709-144-0801-2
0709-133-1305-6	0709-133-2005-1	0709-133-2332-8	0709-144-0802-0
0709-133-1306-4	0709-133-2006-9	0709-133-2333-6	0709-144-0803-8
0709-133-1307-2	0709-133-2007-7	0709-133-2334-4	0709-144-0804-6
0709-133-1308-0	0709-133-2008-5	0709-133-2335-2	0709-144-0805-4
0709-133-1309-8	0709-133-2009-3	0709-133-2336-0	0709-144-0806-2
0709-133-1310-5	0709-133-2010-0	0709-133-2337-8	0709-144-0807-0
0709-133-1311-3	0709-133-2011-8	0709-133-2338-6	0709-144-0808-8
0709-133-1312-1	0709-133-2013-4	0709-133-2340-1	0709-144-0809-6
0709-133-1313-9	0709-133-2014-2	0709-133-2341-9	0709-144-0810-3
0709-133-1314-7	0709-133-2015-0	0709-133-5501-6	0709-144-0811-1
0709-133-1315-5	0709-133-2101-7	0709-144-0302-0	0709-144-0812-9
0709-133-1316-3	0709-133-2102-5	0709-144-0303-8	0709-144-0813-7
0709-133-1317-1	0709-133-2103-3	0709-144-0304-6	0709-144-0814-5
0709-133-1318-9	0709-133-2104-1	0709-144-0305-4	0709-144-0901-0
0709-133-1401-2	0709-133-2105-9	0709-144-0306-2	0709-144-0902-8
0709-133-1402-0	0709-133-2106-7	0709-144-0307-0	0709-144-0903-6

⁴ <u>Doc. No. 2163474</u>, recorded in Vol. 13345, pg. 64, on September 22, 1989.

⁵ <u>Doc. No. 3130262</u>, recorded on July 2, 1999.

⁶ <u>Doc No. 2205469</u>, recorded in Vol. 14320, pg. 10, on June 15, 1990.

⁷ Doc. No. 2296501, recorded in Vol. 16952, pg. 33, on October 21, 1991.

⁸ Doc. No. <u>3300215</u>, recorded on March 23, 2001.

0709-133-1403-8 0709-133-2107-5 0709-144-050-8 0709-144-0906-2 0709-133-1404-6 0709-133-210-8 0709-144-0502-6 0709-144-0906-2 0709-133-1406-2 0709-133-2110-8 0709-144-0502-0 0709-144-0907-8 0709-133-1406-2 0709-133-2111-6 0709-144-0505-0 0709-144-1202-1 0709-133-1408-8 0709-133-2112-2 0709-144-0506-8 0709-144-1202-1 0709-133-1410-3 0709-133-2112-2 0709-144-0508-4 0709-144-1202-1 0709-133-1410-3 0709-133-2115-8 0709-144-0508-4 0709-144-1205-5 0709-133-1411-1 0709-133-2117-4 0709-144-0601-6 0709-144-1302-9 0709-133-1411-5 0709-133-212-7 0709-144-0602-4 0709-144-1302-9 0709-133-1415-5 0709-133-212-5 0709-144-0606-6 0709-144-1308-7 0709-133-1418-7 0709-133-212-5 0709-144-0607-4 0709-144-1308-7 0709-133-1418-7 0709-133-212-5 0709-144-0607-4 0709-144-1308-7 0709-133-1418-7 0709-133-212-7 0709-144-0607-4 0709-144-180-7 0709-133-1422-8 0709-133-212-7 070				
0709-133-1405-4 0709-133-2109-1 0709-144-0503-4 0709-144-0906-0 0709-133-1406-2 0709-133-2110-8 0709-144-0506-8 0709-144-201-3 0709-133-1408-8 0709-133-2112-4 0709-144-0506-8 0709-144-1202-1 0709-133-1409-6 0709-133-2112-2 0709-144-0507-6 0709-144-1202-5 0709-133-1410-3 0709-133-2115-8 0709-144-0508-4 0709-144-120-7 0709-133-1411-1 0709-133-2115-8 0709-144-0601-6 0709-144-120-5 0709-133-1412-9 0709-133-2115-8 0709-144-0602-4 0709-144-1301-1 0709-133-1415-3 0709-133-212-7 0709-144-0603-2 0709-144-1305-3 0709-133-1415-3 0709-133-212-7 0709-144-0606-6 0709-144-130-5 0709-133-1418-7 0709-133-2125-7 0709-144-0606-8 0709-144-130-5 0709-133-1418-7 0709-133-2125-7 0709-144-0608-2 0709-144-130-2 0709-133-142-8 0709-133-2125-7 0709-144-0610-4 0709-144-1802-9 0709-133-142-8 0709-133-2125-7 0709-144-0612-3 0709-144-180-1 0709-133-142-8 0709-133-2125-7 0709-1	0709-133-1403-8	0709-133-2107-5	0709-144-0501-8	0709-144-0904-4
0709-133-1406-2 0709-133-2110-8 0709-144-0504-2 0709-144-0907-8 0709-133-1408-8 0709-133-2111-6 0709-144-0505-0 0709-144-1202-1 0709-133-1408-8 0709-133-2113-2 0709-144-0507-6 0709-144-1203-9 0709-133-1410-3 0709-133-2115-8 0709-144-0508-4 0709-144-1205-5 0709-133-1412-9 0709-133-2116-6 0709-144-0509-2 0709-144-1201-5 0709-133-1412-9 0709-133-2117-4 0709-144-0603-2 0709-144-1301-1 0709-133-1415-3 0709-133-2118-2 0709-144-0603-2 0709-144-1302-9 0709-133-1416-1 0709-133-2123-1 0709-144-0603-2 0709-144-1305-3 0709-133-1416-1 0709-133-2123-1 0709-144-0603-2 0709-144-1305-3 0709-133-1416-1 0709-133-2123-1 0709-144-0606-6 0709-144-1305-3 0709-133-1416-1 0709-133-2125-7 0709-144-0607-4 0709-144-1302-3 0709-133-1420-0 0709-133-2127-3 0709-144-0610-7 0709-144-1801-3 0709-133-1422-0 0709-133-2127-3 0709-144-0610-7 0709-144-1807-3 0709-133-1424-0 0709-133-2132-0				
0709-133-1407-0 0709-133-2111-6 0709-144-0505-0 0709-144-1201-3 0709-133-1408-8 0709-133-2112-4 0709-144-0506-8 0709-144-1203-9 0709-133-1410-3 0709-133-2114-0 0709-144-0508-4 0709-144-1205-5 0709-133-1411-1 0709-133-2116-6 0709-144-0509-2 0709-144-1201-7 0709-133-1411-5 0709-133-2117-4 0709-144-0601-6 0709-144-1201-7 0709-133-1413-7 0709-134-0602-4 0709-144-1301-1 0709-133-1414-5 0709-133-2118-2 0709-144-0603-2 0709-144-1304-5 0709-133-1415-7 0709-134-0605-8 0709-144-1305-3 0709-133-1417-9 0709-133-142-0 0709-144-0604-0 0709-144-1308-5 0709-133-1417-9 0709-133-2124-9 0709-144-0608-2 0709-144-1301-5 0709-133-142-0 0709-133-2123-7 0709-144-0608-2 0709-144-1301-7 0709-133-1421-0 0709-133-2128-1 0709-144-0610-7 0709-144-1801-5 0709-133-142-6 0709-133-122-3 0709-144-0612-3 0709-144-180-5 0709-133-1422-8 0709-133-213-1 0709-144-0612-3 0709-144-180-5 0709-133-132-130-0 0709-144-180-7				
0709-133-1408-8 0709-133-2112-4 0709-144-0507-6 0709-144-1202-1 0709-133-1409-6 0709-133-2113-2 0709-144-0507-6 0709-144-1204-7 0709-133-1410-3 0709-133-2115-8 0709-144-0509-2 0709-144-1204-7 0709-133-1412-9 0709-133-2116-6 0709-144-0601-6 0709-144-1301-1 0709-133-1412-7 0709-133-2117-4 0709-144-0602-2 0709-144-1301-1 0709-133-1415-3 0709-133-2119-0 0709-144-0602-4 0709-144-1302-9 0709-133-1415-3 0709-133-2123-1 0709-144-0604-0 0709-144-1308-7 0709-133-1415-3 0709-133-2124-9 0709-144-0604-0 0709-144-1308-7 0709-133-1418-7 0709-133-2125-7 0709-144-0608-2 0709-144-1308-7 0709-133-1421-0 0709-133-2127-3 0709-144-0608-2 0709-144-1801-1 0709-133-1422-6 0709-133-2122-9 0709-144-0608-2 0709-144-1802-9 0709-133-1422-6 0709-133-2132-0 0709-144-0611-5 0709-144-1802-9 0709-133-1422-6 0709-133-2132-0 0709-144-0611-5 0709-144-1805-3 0709-133-1422-6 0709-133-2302-7				
0709-133-1409-6 0709-133-2113-2 0709-144-0508-4 0709-144-1204-7 0709-133-1410-1 0709-133-2118-8 0709-144-0508-4 0709-144-1204-7 0709-133-1412-9 0709-133-2116-6 0709-144-0508-4 0709-144-1201-2 0709-133-1412-9 0709-133-2117-4 0709-144-0601-6 0709-144-1302-9 0709-133-1414-5 0709-133-2118-2 0709-144-0603-2 0709-144-1302-9 0709-133-1416-1 0709-133-2123-1 0709-144-0605-8 0709-144-1308-5 0709-133-1416-1 0709-133-2125-7 0709-144-0605-8 0709-144-1309-5 0709-133-1417-9 0709-133-2125-7 0709-144-0607-4 0709-144-1309-5 0709-133-1421-0 0709-133-2126-5 0709-144-0607-4 0709-144-1302-9 0709-133-1421-0 0709-133-2127-3 0709-144-0600-7 0709-144-1802-9 0709-133-1422-8 0709-133-212-9 0709-144-0610-7 0709-144-1803-7 0709-133-1422-8 0709-133-213-6 0709-144-0613-1 0709-144-1805-3 0709-133-1422-8 0709-133-213-2 0709-144-0614-9 0709-144-1805-9 0709-133-1425-2 0709-133-2302-1 <				
0709-133-1410-3 0709-133-2114-0 0709-144-0508-4 0709-144-1204-7 0709-133-1411-1 0709-133-2115-8 0709-144-0509-2 0709-144-1201-5 0709-133-1412-9 0709-133-2117-4 0709-144-0601-6 0709-144-1301-1 0709-133-1414-5 0709-133-2118-2 0709-144-0602-4 0709-144-1302-9 0709-133-1415-3 0709-133-2123-1 0709-144-0605-8 0709-144-1304-5 0709-133-1417-9 0709-133-2124-9 0709-144-0605-6 0709-144-1308-3 0709-133-1417-9 0709-133-2124-9 0709-144-0605-6 0709-144-1308-3 0709-133-1418-7 0709-133-2124-9 0709-144-0605-6 0709-144-1802-9 0709-133-1421-0 0709-133-2128-1 0709-144-0610-7 0709-144-1802-9 0709-133-1422-8 0709-133-2132-1 0709-144-0610-7 0709-144-1802-9 0709-133-1422-8 0709-133-2132-2 0709-144-0610-7 0709-144-1802-9 0709-133-1422-8 0709-133-2132-2 0709-144-0612-3 0709-144-1805-3 0709-133-1426-0 0709-133-230-1 0709-144-0614-9 0709-144-1805-3 0709-133-1426-0 0709-133-230-3				
0709-133-1411-1 0709-133-2115-8 0709-144-0509-2 0709-144-1211-2 0709-133-1412-9 0709-133-2116-6 0709-144-0601-6 0709-144-1211-2 0709-133-1413-7 0709-133-2117-4 0709-144-0602-2 0709-144-1302-9 0709-133-1415-3 0709-133-2118-2 0709-144-0605-8 0709-144-1305-3 0709-133-1416-1 0709-133-2124-9 0709-144-0606-6 0709-144-1308-7 0709-133-1417-9 0709-133-2125-7 0709-144-0608-2 0709-144-1308-7 0709-133-1418-7 0709-133-2126-5 0709-144-0608-2 0709-144-1801-1 0709-133-1421-0 0709-133-2127-3 0709-144-0608-2 0709-144-1802-9 0709-133-1422-6 0709-133-2128-1 0709-144-0610-7 0709-144-1802-9 0709-133-1423-6 0709-144-0612-3 0709-144-1802-9 0709-133-1424-4 0709-133-2130-6 0709-144-0612-3 0709-144-1803-7 0709-133-1425-2 0709-133-2130-0 0709-144-0612-3 0709-144-1808-7 0709-133-1426-6 0709-133-2130-0 0709-144-0616-5 0709-144-1808-7 0709-133-1426-6 0709-144-1808-7 0709-133-1428-6				
0709-133-1412-9 0709-133-2116-6 0709-144-0601-6 0709-144-1211-2 0709-133-1413-7 0709-133-2117-4 0709-144-0602-4 0709-144-1301-1 0709-133-1414-5 0709-133-2118-2 0709-144-0603-2 0709-144-1302-9 0709-133-1415-3 0709-133-2123-1 0709-144-0605-8 0709-144-1308-5 0709-133-1416-1 0709-133-2125-7 0709-144-0606-6 0709-144-1308-7 0709-133-1418-7 0709-133-2125-7 0709-144-0608-2 0709-144-1309-5 0709-133-1418-7 0709-133-2125-7 0709-144-0610-7 0709-144-1801-1 0709-133-1421-0 0709-133-2127-3 0709-144-0610-7 0709-144-1801-1 0709-133-1422-8 0709-133-2127-3 0709-144-0611-5 0709-144-1803-7 0709-133-1422-4 0709-133-2132-2 0709-144-0611-5 0709-144-1805-3 0709-133-1426-0 0709-133-2132-2 0709-144-0615-7 0709-144-1805-3 0709-133-1426-0 0709-133-2302-1 0709-144-0615-7 0709-144-1806-1 0709-133-1426-0 0709-133-2303-9 0709-144-0616-5 0709-144-1808-7 0709-133-1426-0 0709-133-2303-9				
0709-133-1413-7 0709-133-2117-4 0709-144-0602-4 0709-144-1301-1 0709-133-1414-5 0709-133-2118-2 0709-144-0603-2 0709-144-1302-9 0709-133-1415-3 0709-133-2123-1 0709-144-0606-6 0709-144-1305-3 0709-133-1417-9 0709-133-2125-7 0709-144-0606-6 0709-144-1308-7 0709-133-1418-7 0709-133-2125-5 0709-144-0607-4 0709-144-1309-5 0709-133-1412-0 0709-133-2127-3 0709-144-0608-2 0709-144-1801-1 0709-133-1422-8 0709-133-2127-3 0709-144-0610-7 0709-144-1801-1 0709-133-1422-8 0709-133-2128-1 0709-144-0611-5 0709-144-1802-9 0709-133-1422-8 0709-133-2132-0 0709-144-0611-5 0709-144-1805-3 0709-133-1425-0 0709-133-2132-0 0709-144-0613-1 0709-144-1805-3 0709-133-1426-0 0709-133-2132-0 0709-144-0615-7 0709-144-1806-1 0709-133-1427-8 0709-133-2302-3 0709-144-0615-5 0709-144-1806-1 0709-133-1427-4 0709-133-2303-3 0709-144-0615-5 0709-144-1802-1 0709-133-1427-4 0709-133-2303-3				
0709-133-1414-5 0709-133-2118-2 0709-144-0603-2 0709-144-1302-9 0709-133-1415-3 0709-133-2129-0 0709-144-0604-0 0709-144-1304-5 0709-133-1416-1 0709-133-2124-9 0709-144-0607-6 0709-144-1305-3 0709-133-1417-9 0709-133-2125-7 0709-144-0607-4 0709-144-1309-5 0709-133-1418-7 0709-133-2126-5 0709-144-0607-4 0709-144-1801-1 0709-133-1421-0 0709-133-2128-1 0709-144-0610-7 0709-144-1802-9 0709-133-1422-6 0709-133-2129-9 0709-144-0612-3 0709-144-1803-7 0709-133-1424-4 0709-133-2130-6 0709-144-0612-3 0709-144-1803-7 0709-133-1424-4 0709-133-2132-2 0709-144-0613-1 0709-144-1805-3 0709-133-1424-4 0709-133-2132-2 0709-144-0615-7 0709-144-1807-9 0709-133-1426-0 0709-133-2301-3 0709-144-0615-7 0709-144-1807-9 0709-133-1427-8 0709-133-2303-3 0709-144-0615-7 0709-144-1807-9 0709-133-1428-4 0709-133-2303-3 0709-144-0615-7 0709-144-1807-9 0709-133-1428-4 0709-133-2303-3				
0709-133-1415-3 0709-133-2119-0 0709-144-0604-0 0709-144-1304-5 0709-133-1416-1 0709-133-2123-1 0709-144-0605-8 0709-144-1305-3 0709-133-1417-9 0709-133-2125-7 0709-144-0607-4 0709-144-1308-7 0709-133-1419-5 0709-133-2126-5 0709-144-0608-2 0709-144-1301-2 0709-133-1421-0 0709-133-2127-3 0709-144-0610-7 0709-144-1802-9 0709-133-1422-8 0709-133-2128-1 0709-144-0611-5 0709-144-1802-9 0709-133-1422-6 0709-133-2130-6 0709-144-0611-5 0709-144-1805-3 0709-133-1425-2 0709-133-2130-6 0709-144-0613-1 0709-144-1805-3 0709-133-1425-2 0709-133-2132-2 0709-144-0613-1 0709-144-1805-3 0709-133-1426-0 0709-133-230-3 0709-144-0614-9 0709-144-1807-9 0709-133-1428-6 0709-133-230-3 0709-144-0616-5 0709-144-1807-9 0709-133-1428-6 0709-133-230-3 0709-144-0618-1 0709-144-180-2 0709-133-1432-7 0709-133-230-3 0709-144-0618-1 0709-144-182-3 0709-133-1433-5 0709-133-230-5 0				
0709-133-1416-1 0709-133-2123-1 0709-144-0605-8 0709-144-1305-3 0709-133-1417-9 0709-133-2125-7 0709-144-0607-4 0709-144-1308-7 0709-133-1418-7 0709-133-2125-5 0709-144-0607-4 0709-144-1301-2 0709-133-1421-0 0709-133-2127-3 0709-144-0609-0 0709-144-1801-1 0709-133-1422-8 0709-133-2128-1 0709-144-0610-7 0709-144-1802-9 0709-133-1422-8 0709-133-213-6 0709-144-0612-3 0709-144-1807-3 0709-133-1425-2 0709-133-213-6 0709-144-0612-3 0709-144-1807-3 0709-133-1426-0 0709-133-2132-2 0709-144-0614-9 0709-144-1807-3 0709-133-1427-8 0709-133-2132-0 0709-144-0615-5 0709-144-1807-9 0709-133-1427-8 0709-133-2301-3 0709-144-0616-5 0709-144-1807-9 0709-133-1427-8 0709-133-2302-1 0709-144-0617-3 0709-144-1802-1 0709-133-1431-9 0709-133-2302-1 0709-144-0621-4 0709-144-182-7 0709-133-1432-7 0709-133-2305-5 0709-144-0621-4 0709-144-1822-7 0709-133-1433-5 0709-133-2310-4 <	0709-133-1414-5		0709-144-0603-2	0709-144-1302-9
0709-133-1417-9 0709-133-2124-9 0709-144-0606-6 0709-144-1308-7 0709-133-1418-7 0709-133-2125-7 0709-144-0607-4 0709-144-1309-5 0709-133-1421-0 0709-133-2127-3 0709-144-0608-2 0709-144-1301-2 0709-133-1422-0 0709-133-2127-3 0709-144-0610-7 0709-144-1802-9 0709-133-1422-8 0709-133-2129-9 0709-144-0611-5 0709-144-1803-7 0709-133-1425-2 0709-133-2130-6 0709-144-0611-5 0709-144-1805-3 0709-133-1425-2 0709-133-2132-0 0709-144-0613-1 0709-144-1806-1 0709-133-1426-0 0709-133-2133-0 0709-144-0615-7 0709-144-1806-1 0709-133-1428-6 0709-133-2302-1 0709-144-0616-5 0709-144-1807-9 0709-133-1429-4 0709-133-2302-1 0709-144-0618-1 0709-144-1807-9 0709-133-1432-7 0709-133-2303-9 0709-144-0618-1 0709-144-1802-2 0709-133-1432-7 0709-133-2305-5 0709-144-0622-6 0709-144-1822-7 0709-133-1432-7 0709-133-2307-1 0709-144-0622-6 0709-144-1822-7 0709-133-1432-5 0709-133-2312-8	0709-133-1415-3	0709-133-2119-0	0709-144-0604-0	0709-144-1304-5
0709-133-1418-7 0709-133-2125-7 0709-144-0607-4 0709-144-1309-5 0709-133-1419-5 0709-133-2126-5 0709-144-0608-2 0709-144-1310-2 0709-133-1422-8 0709-133-2128-1 0709-144-0609-0 0709-144-1801-1 0709-133-1422-8 0709-133-2128-1 0709-144-0610-7 0709-144-1803-7 0709-133-1423-6 0709-133-2129-9 0709-144-0612-3 0709-144-1803-7 0709-133-1424-4 0709-133-2131-4 0709-144-0612-3 0709-144-1805-3 0709-133-1425-2 0709-133-2132-2 0709-144-0615-7 0709-144-1805-3 0709-133-1426-0 0709-133-2132-2 0709-144-0615-7 0709-144-1807-9 0709-133-1427-8 0709-133-2302-1 0709-144-0615-7 0709-144-1807-9 0709-133-1429-4 0709-133-2302-1 0709-144-0615-1 0709-144-1807-9 0709-133-1429-4 0709-133-2302-1 0709-144-0615-1 0709-144-1802-1 0709-133-1429-4 0709-133-2303-9 0709-144-0615-1 0709-144-1802-1 0709-133-1432-7 0709-133-2306-3 0709-144-0621-4 0709-144-1822-7 0709-133-1507-8 0709-133-2307-1	0709-133-1416-1	0709-133-2123-1		0709-144-1305-3
0709-133-1419-50709-133-2126-50709-144-0608-20709-144-1310-20709-133-1421-00709-133-2127-30709-144-0609-00709-144-1801-10709-133-1422-80709-133-2128-10709-144-0610-70709-144-1802-90709-133-1422-60709-133-2129-90709-144-0611-50709-144-1803-70709-133-1425-20709-133-2130-60709-144-0612-30709-144-1805-30709-133-1425-20709-133-2131-40709-144-0613-10709-144-1805-30709-133-1426-00709-133-2132-20709-144-0615-70709-144-1805-30709-133-1427-80709-133-2132-20709-144-0615-70709-144-1808-70709-133-1428-60709-133-2301-30709-144-0615-50709-144-1808-70709-133-1429-40709-133-2302-10709-144-0618-10709-144-1809-50709-133-1430-10709-133-2303-90709-144-0618-10709-144-1820-10709-133-1432-70709-133-2305-50709-144-0618-10709-144-1821-90709-133-1432-70709-133-2305-50709-144-062-60709-144-1822-70709-133-1432-70709-133-2305-70709-144-0622-20709-144-1822-50709-133-1501-00709-133-2308-90709-144-0622-20709-144-1823-50709-133-1502-80709-133-2310-40709-144-0625-60709-144-1825-10709-133-1502-80709-133-2310-40709-144-0626-40709-144-2216-20709-133-1502-80709-133-2310-40709-144-0628-00709-144-2216-30709-133-1506-00709-133-2315-40709-144-0628-00709-144-2216-30709-133-1506-80709-133-231	0709-133-1417-9	0709-133-2124-9	0709-144-0606-6	0709-144-1308-7
0709-133-1421-00709-133-2127-30709-144-0609-00709-144-1801-10709-133-1422-80709-133-2128-10709-144-0610-70709-144-1802-90709-133-1423-60709-133-2129-90709-144-0611-50709-144-1803-70709-133-1425-20709-133-2131-40709-144-0613-10709-144-1805-30709-133-1425-20709-133-2131-40709-144-0613-10709-144-1805-30709-133-1426-00709-133-2132-20709-144-0615-70709-144-1806-10709-133-1427-80709-133-2132-30709-144-0615-50709-144-1807-90709-133-1428-60709-133-2302-10709-144-0615-50709-144-1808-70709-133-1429-40709-133-2302-10709-144-0618-10709-144-1809-50709-133-1430-10709-133-2303-90709-144-0618-10709-144-1820-10709-133-1431-90709-133-2305-50709-144-0619-90709-144-1822-70709-133-1432-70709-133-2305-50709-144-0620-60709-144-1822-70709-133-1433-50709-133-2305-10709-144-0622-20709-144-1822-70709-133-1435-10709-133-2308-90709-144-0623-00709-144-1822-70709-133-1502-80709-133-2310-40709-144-0622-60709-144-1825-10709-133-1502-80709-133-2310-40709-144-0626-40709-144-2215-30709-133-1502-80709-133-2310-40709-144-0626-40709-144-2215-30709-133-1506-00709-133-2310-60709-144-0628-00709-144-2215-30709-133-1506-00709-133-2315-60709-144-0626-40709-144-2215-30709-133-1506-00709-133-23				
0709-133-1422-80709-133-2128-10709-144-0610-70709-144-1802-90709-133-1423-60709-133-2139-90709-144-0611-50709-144-1803-70709-133-1424-40709-133-2131-40709-144-0612-30709-144-1805-30709-133-1425-20709-133-2132-20709-144-0613-10709-144-1805-30709-133-1426-00709-133-2132-20709-144-0614-90709-144-1806-10709-133-1427-80709-133-2132-00709-144-0615-70709-144-1807-90709-133-1428-60709-133-2301-30709-144-0615-50709-144-1808-70709-133-1428-60709-133-2302-10709-144-0616-50709-144-1809-50709-133-1429-40709-133-2302-10709-144-0618-10709-144-1809-50709-133-1430-10709-133-2303-90709-144-0618-10709-144-1809-50709-133-1430-10709-133-2304-70709-144-0619-90709-144-1820-10709-133-1432-70709-133-2305-50709-144-0620-60709-144-1822-70709-133-1435-10709-133-2306-30709-144-0622-20709-144-1822-50709-133-1501-00709-133-2309-70709-144-0623-00709-144-1825-10709-133-1502-80709-133-2310-40709-144-0623-60709-144-2210-20709-133-1505-60709-133-2312-00709-144-0628-00709-144-2216-20709-133-1505-70709-133-2313-80709-144-0703-00709-144-2216-10709-133-1506-80709-133-2314-60709-144-0703-00709-144-2218-70709-133-1507-80709-133-2317-00709-144-0703-00709-144-2218-70709-133-1510-10709-133-23	0709-133-1419-5	0709-133-2126-5	0709-144-0608-2	0709-144-1310-2
0709-133-1423-60709-133-2129-90709-144-0611-50709-144-1803-70709-133-1424-40709-133-2130-60709-144-0612-30709-144-1804-50709-133-1425-20709-133-2132-20709-144-0613-10709-144-1805-30709-133-1426-00709-133-2132-20709-144-0615-70709-144-1806-10709-133-1427-80709-133-2133-00709-144-0615-70709-144-1807-90709-133-1428-60709-133-2301-30709-144-0615-50709-144-1808-70709-133-1429-40709-133-2302-10709-144-0618-10709-144-1809-50709-133-1430-10709-133-2302-10709-144-0618-10709-144-1802-10709-133-1430-10709-133-2303-90709-144-0618-10709-144-1820-10709-133-1432-70709-133-2305-50709-144-0620-60709-144-1822-70709-133-1435-10709-133-2306-30709-144-0622-20709-144-1822-50709-133-1501-00709-133-2308-90709-144-0623-00709-144-1825-10709-133-1502-80709-133-2310-40709-144-0624-80709-144-2215-20709-133-1503-60709-133-2312-00709-144-0624-60709-144-221-20709-133-1504-40709-133-2312-00709-144-0628-00709-144-2215-30709-133-1505-20709-133-2312-00709-144-0628-00709-144-2215-30709-133-1507-80709-133-2314-60709-144-0704-80709-144-2216-10709-133-1508-60709-133-2314-60709-144-0703-00709-144-2218-70709-133-1508-60709-133-2318-80709-144-0703-00709-144-2503-10709-133-1510-10709-133-231	0709-133-1421-0			0709-144-1801-1
0709-133-1424-40709-133-2130-60709-144-0612-30709-144-1804-50709-133-1425-20709-133-2131-40709-144-0613-10709-144-1805-30709-133-1426-00709-133-2132-20709-144-0614-90709-144-1806-10709-133-1427-80709-133-2132-00709-144-0615-70709-144-1807-90709-133-1428-60709-133-2301-30709-144-0616-50709-144-1808-70709-133-1429-40709-133-2302-10709-144-0618-10709-144-1809-50709-133-1430-10709-133-2303-90709-144-0618-10709-144-1820-10709-133-1431-90709-133-2305-50709-144-0619-90709-144-1820-10709-133-1432-70709-133-2305-50709-144-062-60709-144-1822-70709-133-1435-10709-133-2306-30709-144-062-40709-144-1822-70709-133-1435-10709-133-2307-10709-144-0622-20709-144-1823-50709-133-1501-00709-133-2308-90709-144-0623-00709-144-1825-10709-133-1502-80709-133-2310-40709-144-0623-00709-144-1825-10709-133-1503-60709-133-2311-20709-144-0626-40709-144-2201-20709-133-1505-20709-133-2313-80709-144-0627-20709-144-2215-30709-133-1506-00709-133-2313-80709-144-0701-40709-144-2216-10709-133-1507-80709-133-2315-40709-144-0703-00709-144-2218-70709-133-1507-80709-133-2316-20709-144-0703-00709-144-2218-70709-133-1507-80709-133-2318-80709-144-0703-60709-144-2218-70709-133-1519-90709-133-2318				
0709-133-1425-20709-133-2131-40709-144-0613-10709-144-1805-30709-133-1426-00709-133-2132-20709-144-0614-90709-144-1806-10709-133-1427-80709-133-2133-00709-144-0615-70709-144-1807-90709-133-1428-60709-133-2301-30709-144-0616-50709-144-1808-70709-133-1429-40709-133-2302-10709-144-0617-30709-144-1809-50709-133-1430-10709-133-2303-90709-144-0618-10709-144-1810-20709-133-1431-90709-133-2305-50709-144-0619-90709-144-1820-10709-133-1432-70709-133-2306-30709-144-0621-40709-144-1822-70709-133-1435-50709-133-2307-10709-144-0622-20709-144-1822-70709-133-1435-10709-133-2308-90709-144-0623-00709-144-1824-30709-133-1501-00709-133-2308-90709-144-0623-00709-144-1825-10709-133-1502-80709-133-2310-40709-144-0624-80709-144-2201-20709-133-1503-60709-133-2310-40709-144-0624-80709-144-2201-20709-133-1505-20709-133-2312-00709-144-0624-00709-144-2216-20709-133-1506-00709-133-2313-80709-144-0624-00709-144-2216-30709-133-1507-80709-133-2315-40709-144-0702-20709-144-2218-70709-133-1508-60709-133-2315-40709-144-0703-00709-144-3503-10709-133-1508-60709-133-2316-20709-144-0704-80709-144-3503-10709-133-1508-60709-133-2318-80709-144-0706-40709-144-3503-10709-133-1518-50709-133-23	0709-133-1423-6		0709-144-0611-5	0709-144-1803-7
0709-133-1426-00709-133-2132-20709-144-0614-90709-144-1806-10709-133-1427-80709-133-2133-00709-144-0615-70709-144-1807-90709-133-1428-60709-133-2301-30709-144-0616-50709-144-1808-70709-133-1429-40709-133-2302-10709-144-0617-30709-144-1809-50709-133-1430-10709-133-2303-90709-144-0618-10709-144-1810-20709-133-1431-90709-133-2305-50709-144-0618-10709-144-1820-10709-133-1432-70709-133-2305-50709-144-0620-60709-144-1822-70709-133-1433-50709-133-2306-30709-144-0621-40709-144-1822-70709-133-1435-10709-133-2307-10709-144-0622-20709-144-1823-50709-133-1501-00709-133-2308-90709-144-0623-00709-144-1825-10709-133-1502-80709-133-2309-70709-144-0623-00709-144-1825-10709-133-1502-80709-133-2310-40709-144-0625-60709-144-2201-20709-133-1503-60709-133-2310-40709-144-0627-20709-144-2206-20709-133-1505-20709-133-2312-00709-144-0627-20709-144-2216-10709-133-1505-80709-133-2314-60709-144-0627-20709-144-2216-10709-133-1507-80709-133-2315-40709-144-0703-00709-144-2218-70709-133-1508-60709-133-2315-40709-144-0703-00709-144-2218-50709-133-1509-40709-133-2316-20709-144-0704-80709-144-3503-10709-133-1509-40709-133-2318-80709-144-0708-00709-144-3505-70709-133-1511-90709-133-23	0709-133-1424-4	0709-133-2130-6	0709-144-0612-3	0709-144-1804-5
0709-133-1427-80709-133-2133-00709-144-0615-70709-144-1807-90709-133-1428-60709-133-2301-30709-144-0616-50709-144-1808-70709-133-1429-40709-133-2302-10709-144-0617-30709-144-1809-50709-133-1430-10709-133-2303-90709-144-0618-10709-144-1810-20709-133-1431-90709-133-2304-70709-144-0619-90709-144-1820-10709-133-1432-70709-133-2305-50709-144-0620-60709-144-1821-90709-133-1435-10709-133-2306-30709-144-0622-20709-144-1822-70709-133-1435-10709-133-2307-10709-144-0622-20709-144-1823-50709-133-1501-00709-133-2308-90709-144-0623-00709-144-1825-10709-133-1502-80709-133-2309-70709-144-0624-80709-144-1825-10709-133-1503-60709-133-2310-40709-144-0625-60709-144-2201-20709-133-1505-20709-133-2312-00709-144-0626-40709-144-2206-20709-133-1505-20709-133-2313-80709-144-0628-00709-144-2215-30709-133-1506-00709-133-2314-60709-144-0701-40709-144-2216-10709-133-1507-80709-133-2315-40709-144-0702-20709-144-2218-70709-133-1508-60709-133-2316-20709-144-0703-00709-144-2218-70709-133-1510-10709-133-2318-80709-144-0705-60709-144-3503-10709-133-1510-10709-133-2318-80709-144-0706-40709-144-3505-70709-133-1513-50709-133-2322-30709-144-0708-00709-144-3505-70709-133-1514-30709-133-23	0709-133-1425-2	0709-133-2131-4	0709-144-0613-1	0709-144-1805-3
0709-133-1428-60709-133-2301-30709-144-0616-50709-144-1808-70709-133-1429-40709-133-2302-10709-144-0617-30709-144-1809-50709-133-1430-10709-133-2303-90709-144-0618-10709-144-1810-20709-133-1431-90709-133-2304-70709-144-0619-90709-144-1820-10709-133-1432-70709-133-2305-50709-144-0620-60709-144-1822-70709-133-1433-50709-133-2306-30709-144-0621-40709-144-1822-70709-133-1435-10709-133-2307-10709-144-0622-20709-144-1823-50709-133-1501-00709-133-2308-90709-144-0623-00709-144-1825-10709-133-1502-80709-133-2309-70709-144-0624-80709-144-1825-10709-133-1503-60709-133-2310-40709-144-0626-40709-144-2201-20709-133-1503-60709-133-2311-20709-144-0626-40709-144-2206-20709-133-1505-20709-133-2312-00709-144-0626-40709-144-2215-30709-133-1505-20709-133-2313-80709-144-0628-00709-144-2216-10709-133-1506-00709-133-2313-80709-144-0702-20709-144-2218-70709-133-1507-80709-133-2316-20709-144-0703-00709-144-2218-70709-133-1508-60709-133-2316-20709-144-0704-80709-144-2218-70709-133-1510-10709-133-2317-00709-144-0705-60709-144-3503-10709-133-1511-90709-133-2318-80709-144-0705-60709-144-3503-10709-133-1512-70709-133-2320-30709-144-0708-00709-144-3505-70709-133-1513-50709-133-23	0709-133-1426-0	0709-133-2132-2	0709-144-0614-9	0709-144-1806-1
0709-133-1429-40709-133-2302-10709-144-0617-30709-144-1809-50709-133-1430-10709-133-2303-90709-144-0618-10709-144-1810-20709-133-1431-90709-133-2304-70709-144-0619-90709-144-1820-10709-133-1432-70709-133-2305-50709-144-0620-60709-144-1822-70709-133-1435-10709-133-2306-30709-144-0622-20709-144-1822-70709-133-1501-00709-133-2308-90709-144-0622-20709-144-1823-50709-133-1501-00709-133-2308-90709-144-0623-00709-144-1825-10709-133-1502-80709-133-2309-70709-144-0624-80709-144-1825-10709-133-1503-60709-133-2310-40709-144-0625-60709-144-2201-20709-133-1503-60709-133-2310-40709-144-0626-40709-144-2206-20709-133-1505-20709-133-2312-00709-144-0627-20709-144-2215-30709-133-1505-20709-133-2312-00709-144-0628-00709-144-2216-10709-133-1506-00709-133-2315-40709-144-0628-00709-144-2218-70709-133-1508-60709-133-2316-20709-144-0701-40709-144-2218-70709-133-1509-40709-133-2316-20709-144-0703-00709-144-3503-10709-133-1510-10709-133-2318-80709-144-0704-80709-144-3503-10709-133-1510-10709-133-2318-80709-144-0706-40709-144-3503-10709-133-1512-70709-133-2320-30709-144-0708-00709-144-3505-70709-133-1515-50709-133-2322-90709-144-0708-00709-144-3505-70709-133-1516-90709-133-23	0709-133-1427-8	0709-133-2133-0	0709-144-0615-7	0709-144-1807-9
0709-133-1430-10709-133-2303-90709-144-0618-10709-144-1810-20709-133-1431-90709-133-2304-70709-144-0619-90709-144-1820-10709-133-1432-70709-133-2305-50709-144-0620-60709-144-1821-90709-133-1435-10709-133-2306-30709-144-0621-40709-144-1822-70709-133-1435-10709-133-2307-10709-144-0622-20709-144-1823-50709-133-1501-00709-133-2308-90709-144-0623-00709-144-1824-30709-133-1502-80709-133-2309-70709-144-0625-60709-144-1825-10709-133-1503-60709-133-2310-40709-144-0625-60709-144-2201-20709-133-1503-60709-133-2312-00709-144-0627-20709-144-2206-20709-133-1505-20709-133-2312-00709-144-0628-00709-144-2215-30709-133-1506-00709-133-2314-60709-144-0628-00709-144-2217-90709-133-1507-80709-133-2315-40709-144-0701-40709-144-2218-70709-133-1508-60709-133-2316-20709-144-0703-00709-144-2218-70709-133-1510-10709-133-2317-00709-144-0703-00709-144-3503-10709-133-1511-90709-133-2318-80709-144-0705-60709-144-3503-10709-133-1512-70709-133-2319-60709-144-0706-40709-144-3505-70709-133-1513-50709-133-2321-00709-144-0708-00709-144-3505-70709-133-1514-30709-133-2322-90709-144-0708-00709-144-3507-30709-133-1516-90709-133-2323-70709-144-0710-50709-144-3508-10709-133-1516-50709-133-23	0709-133-1428-6	0709-133-2301-3	0709-144-0616-5	0709-144-1808-7
0709-133-1431-90709-133-2304-70709-144-0619-90709-144-1820-10709-133-1432-70709-133-2305-50709-144-0620-60709-144-1821-90709-133-1433-50709-133-2306-30709-144-0621-40709-144-1822-70709-133-1435-10709-133-2307-10709-144-0622-20709-144-1823-50709-133-1501-00709-133-2308-90709-144-0623-00709-144-1824-30709-133-1502-80709-133-2309-70709-144-0624-80709-144-1825-10709-133-1503-60709-133-2310-40709-144-0625-60709-144-2201-20709-133-1503-60709-133-2311-20709-144-0626-40709-144-2206-20709-133-1505-20709-133-2312-00709-144-0628-00709-144-2215-30709-133-1506-00709-133-2313-80709-144-0628-00709-144-2217-90709-133-1507-80709-133-2315-40709-144-0701-40709-144-2218-70709-133-1508-60709-133-2316-20709-144-0703-00709-144-2218-70709-133-1509-40709-133-2316-20709-144-0703-00709-144-3501-50709-133-1510-10709-133-2318-80709-144-0705-60709-144-3503-10709-133-1512-70709-133-2319-60709-144-0705-60709-144-3505-70709-133-1513-50709-133-232-30709-144-0708-00709-144-3505-70709-133-1514-30709-133-232-30709-144-0708-00709-144-3505-70709-133-1514-50709-133-232-70709-144-0708-80709-144-3508-10709-133-1516-90709-133-232-70709-144-070-80709-144-3508-10709-133-1518-50709-133-2324-5<	0709-133-1429-4		0709-144-0617-3	0709-144-1809-5
0709-133-1432-70709-133-2305-50709-144-0620-60709-144-1821-90709-133-1433-50709-133-2306-30709-144-0621-40709-144-1822-70709-133-1435-10709-133-2308-90709-144-0622-20709-144-1823-50709-133-1501-00709-133-2308-90709-144-0623-00709-144-1824-30709-133-1502-80709-133-2309-70709-144-0624-80709-144-1825-10709-133-1503-60709-133-2310-40709-144-0625-60709-144-2201-20709-133-1503-60709-133-2311-20709-144-0626-40709-144-2206-20709-133-1504-40709-133-2312-00709-144-0627-20709-144-2215-30709-133-1505-20709-133-2313-80709-144-0628-00709-144-2216-10709-133-1507-80709-133-2315-40709-144-0701-40709-144-2217-90709-133-1508-60709-133-2316-20709-144-0702-20709-144-2218-70709-133-1509-40709-133-2316-20709-144-0703-00709-144-2219-50709-133-1510-10709-133-2316-20709-144-0703-00709-144-3501-50709-133-1511-90709-133-2318-80709-144-0705-60709-144-3503-10709-133-1512-70709-133-2319-60709-144-0706-40709-144-3505-70709-133-1513-50709-133-2320-30709-144-0708-00709-144-3505-70709-133-1514-30709-133-2322-90709-144-0708-80709-144-3507-30709-133-1516-90709-133-2323-70709-144-0708-80709-144-3508-10709-133-1518-50709-133-2324-50709-144-0711-30709-144-3509-9	0709-133-1430-1			0709-144-1810-2
0709-133-1433-50709-133-2306-30709-144-0621-40709-144-1822-70709-133-1435-10709-133-2307-10709-144-0622-20709-144-1823-50709-133-1501-00709-133-2308-90709-144-0623-00709-144-1824-30709-133-1502-80709-133-2309-70709-144-0624-80709-144-1825-10709-133-1503-60709-133-2310-40709-144-0625-60709-144-2201-20709-133-1504-40709-133-2311-20709-144-0626-40709-144-2206-20709-133-1505-20709-133-2312-00709-144-0627-20709-144-2215-30709-133-1505-20709-133-2313-80709-144-0628-00709-144-2216-10709-133-1506-00709-133-2315-40709-144-0701-40709-144-2218-70709-133-1507-80709-133-2315-40709-144-0702-20709-144-2218-70709-133-1508-60709-133-2316-20709-144-0703-00709-144-2218-70709-133-1510-10709-133-2317-00709-144-0703-00709-144-3501-50709-133-1511-90709-133-2318-80709-144-0705-60709-144-3503-10709-133-1512-70709-133-2319-60709-144-0707-20709-144-3505-70709-133-1513-50709-133-2321-10709-144-0708-00709-144-3505-70709-133-1514-30709-133-2322-90709-144-0708-00709-144-3507-30709-133-1516-90709-133-2323-70709-144-0710-50709-144-3508-10709-133-1517-70709-133-2324-50709-144-0711-30709-144-3509-9				
0709-133-1435-10709-133-2307-10709-144-0622-20709-144-1823-50709-133-1501-00709-133-2308-90709-144-0623-00709-144-1824-30709-133-1502-80709-133-2309-70709-144-0624-80709-144-1825-10709-133-1503-60709-133-2310-40709-144-0625-60709-144-2201-20709-133-1504-40709-133-2311-20709-144-0626-40709-144-2206-20709-133-1505-20709-133-2312-00709-144-0627-20709-144-2215-30709-133-1506-00709-133-2313-80709-144-0628-00709-144-2216-10709-133-1507-80709-133-2315-40709-144-0701-40709-144-2218-70709-133-1508-60709-133-2315-40709-144-0702-20709-144-2218-70709-133-1509-40709-133-2316-20709-144-0703-00709-144-2218-70709-133-1510-10709-133-2318-80709-144-0703-00709-144-3501-50709-133-1511-90709-133-2319-60709-144-0705-60709-144-3503-10709-133-1512-70709-133-2320-30709-144-0708-00709-144-3505-70709-133-1514-30709-133-2322-90709-144-0708-00709-144-3506-50709-133-1516-90709-133-2323-70709-144-0709-80709-144-3507-30709-133-1517-70709-133-2324-50709-144-0711-30709-144-3509-9				
0709-133-1501-00709-133-2308-90709-144-0623-00709-144-1824-30709-133-1502-80709-133-2309-70709-144-0624-80709-144-1825-10709-133-1503-60709-133-2310-40709-144-0625-60709-144-2201-20709-133-1503-60709-133-2311-20709-144-0626-40709-144-2206-20709-133-1505-20709-133-2312-00709-144-0627-20709-144-2215-30709-133-1505-00709-133-2313-80709-144-0628-00709-144-2216-10709-133-1507-80709-133-2315-40709-144-0701-40709-144-2218-70709-133-1508-60709-133-2316-20709-144-0702-20709-144-2218-70709-133-1509-40709-133-2316-20709-144-0703-00709-144-2219-50709-133-1510-10709-133-2318-80709-144-0705-60709-144-3501-50709-133-1511-90709-133-2319-60709-144-0706-40709-144-3503-10709-133-1513-50709-133-2320-30709-144-0708-00709-144-3505-70709-133-1514-30709-133-2322-90709-144-0708-00709-144-3507-30709-133-1517-70709-133-2323-70709-144-0710-50709-144-3508-10709-133-1518-50709-133-2324-50709-144-0711-30709-144-3509-9				
0709-133-1502-80709-133-2309-70709-144-0624-80709-144-1825-10709-133-1503-60709-133-2310-40709-144-0625-60709-144-2201-20709-133-1504-40709-133-2311-20709-144-0626-40709-144-2206-20709-133-1505-20709-133-2312-00709-144-0627-20709-144-2215-30709-133-1506-00709-133-2313-80709-144-0628-00709-144-2216-10709-133-1507-80709-133-2314-60709-144-0701-40709-144-2217-90709-133-1508-60709-133-2315-40709-144-0702-20709-144-2218-70709-133-1509-40709-133-2316-20709-144-0703-00709-144-2219-50709-133-1510-10709-133-2317-00709-144-0703-00709-144-3503-10709-133-1511-90709-133-2318-80709-144-0705-60709-144-3503-10709-133-1512-70709-133-2319-60709-144-0706-40709-144-3504-90709-133-1513-50709-133-2321-10709-144-0708-00709-144-3505-70709-133-1514-30709-133-2322-30709-144-0708-00709-144-3506-50709-133-1516-90709-133-2323-70709-144-0709-80709-144-3508-10709-133-1518-50709-133-2324-50709-144-0711-30709-144-3509-9				
0709-133-1503-60709-133-2310-40709-144-0625-60709-144-2201-20709-133-1504-40709-133-2311-20709-144-0626-40709-144-2206-20709-133-1505-20709-133-2312-00709-144-0627-20709-144-2215-30709-133-1506-00709-133-2313-80709-144-0628-00709-144-2216-10709-133-1507-80709-133-2314-60709-144-0701-40709-144-2218-70709-133-1508-60709-133-2316-20709-144-0702-20709-144-2218-70709-133-1509-40709-133-2316-20709-144-0703-00709-144-2219-50709-133-1510-10709-133-2317-00709-144-0704-80709-144-3501-50709-133-1511-90709-133-2318-80709-144-0705-60709-144-3503-10709-133-1512-70709-133-2319-60709-144-0706-40709-144-3504-90709-133-1513-50709-133-2320-30709-144-0706-40709-144-3505-70709-133-1514-30709-133-2321-10709-144-0708-00709-144-3506-50709-133-1516-90709-133-2323-70709-144-0710-50709-144-3508-10709-133-1518-50709-133-2324-50709-144-0711-30709-144-3509-9				
0709-133-1504-40709-133-2311-20709-144-0626-40709-144-2206-20709-133-1505-20709-133-2312-00709-144-0627-20709-144-2215-30709-133-1506-00709-133-2313-80709-144-0628-00709-144-2216-10709-133-1507-80709-133-2314-60709-144-0701-40709-144-2217-90709-133-1508-60709-133-2315-40709-144-0702-20709-144-2218-70709-133-1509-40709-133-2316-20709-144-0703-00709-144-2219-50709-133-1510-10709-133-2317-00709-144-0704-80709-144-3501-50709-133-1511-90709-133-2318-80709-144-0705-60709-144-3503-10709-133-1512-70709-133-2319-60709-144-0706-40709-144-3504-90709-133-1513-50709-133-2320-30709-144-0706-40709-144-3505-70709-133-1514-30709-133-2321-10709-144-0708-00709-144-3505-70709-133-1516-90709-133-2323-70709-144-0710-50709-144-3508-10709-133-1518-50709-133-2324-50709-144-0711-30709-144-3509-9				
0709-133-1505-20709-133-2312-00709-144-0627-20709-144-2215-30709-133-1506-00709-133-2313-80709-144-0628-00709-144-2216-10709-133-1507-80709-133-2314-60709-144-0701-40709-144-2217-90709-133-1508-60709-133-2315-40709-144-0702-20709-144-2218-70709-133-1509-40709-133-2316-20709-144-0703-00709-144-2219-50709-133-1510-10709-133-2317-00709-144-0704-80709-144-3501-50709-133-1511-90709-133-2318-80709-144-0705-60709-144-3503-10709-133-1512-70709-133-2319-60709-144-0706-40709-144-3504-90709-133-1513-50709-133-2320-30709-144-0707-20709-144-3505-70709-133-1514-30709-133-2321-10709-144-0708-00709-144-3505-70709-133-1516-90709-133-2323-70709-144-0710-50709-144-3508-10709-133-1518-50709-133-2324-50709-144-0711-30709-144-3509-9				
0709-133-1506-00709-133-2313-80709-144-0628-00709-144-2216-10709-133-1507-80709-133-2314-60709-144-0701-40709-144-2217-90709-133-1508-60709-133-2315-40709-144-0702-20709-144-2218-70709-133-1509-40709-133-2316-20709-144-0703-00709-144-2219-50709-133-1510-10709-133-2316-20709-144-0704-80709-144-3501-50709-133-1511-90709-133-2318-80709-144-0705-60709-144-3503-10709-133-1512-70709-133-2319-60709-144-0706-40709-144-3504-90709-133-1513-50709-133-2320-30709-144-0707-20709-144-3505-70709-133-1514-30709-133-2321-10709-144-0708-00709-144-3506-50709-133-1516-90709-133-2322-90709-144-0709-80709-144-3508-10709-133-1518-50709-133-2324-50709-144-0711-30709-144-3509-9				
0709-133-1507-80709-133-2314-60709-144-0701-40709-144-2217-90709-133-1508-60709-133-2315-40709-144-0702-20709-144-2218-70709-133-1509-40709-133-2316-20709-144-0703-00709-144-2219-50709-133-1510-10709-133-2317-00709-144-0704-80709-144-3501-50709-133-1511-90709-133-2318-80709-144-0705-60709-144-3503-10709-133-1512-70709-133-2319-60709-144-0706-40709-144-3504-90709-133-1513-50709-133-2320-30709-144-0707-20709-144-3505-70709-133-1514-30709-133-2321-10709-144-0708-00709-144-3506-50709-133-1516-90709-133-2323-70709-144-0710-50709-144-3508-10709-133-1518-50709-133-2324-50709-144-0711-30709-144-3509-9		0709-133-2312-0		
0709-133-1508-60709-133-2315-40709-144-0702-20709-144-2218-70709-133-1509-40709-133-2316-20709-144-0703-00709-144-2219-50709-133-1510-10709-133-2317-00709-144-0704-80709-144-3501-50709-133-1511-90709-133-2318-80709-144-0705-60709-144-3503-10709-133-1512-70709-133-2319-60709-144-0706-40709-144-3504-90709-133-1513-50709-133-2320-30709-144-0707-20709-144-3505-70709-133-1514-30709-133-2321-10709-144-0708-00709-144-3506-50709-133-1516-90709-133-2322-90709-144-0709-80709-144-3507-30709-133-1517-70709-133-2323-70709-144-0710-50709-144-3508-10709-133-1518-50709-133-2324-50709-144-0711-30709-144-3509-9			0709-144-0628-0	
0709-133-1509-40709-133-2316-20709-144-0703-00709-144-2219-50709-133-1510-10709-133-2317-00709-144-0704-80709-144-3501-50709-133-1511-90709-133-2318-80709-144-0705-60709-144-3503-10709-133-1512-70709-133-2319-60709-144-0706-40709-144-3504-90709-133-1513-50709-133-2320-30709-144-0707-20709-144-3505-70709-133-1514-30709-133-2321-10709-144-0708-00709-144-3506-50709-133-1516-90709-133-2322-90709-144-0709-80709-144-3507-30709-133-1517-70709-133-2323-70709-144-0710-50709-144-3508-10709-133-1518-50709-133-2324-50709-144-0711-30709-144-3509-9		0709-133-2314-6		0709-144-2217-9
0709-133-1510-10709-133-2317-00709-144-0704-80709-144-3501-50709-133-1511-90709-133-2318-80709-144-0705-60709-144-3503-10709-133-1512-70709-133-2319-60709-144-0706-40709-144-3504-90709-133-1513-50709-133-2320-30709-144-0707-20709-144-3505-70709-133-1514-30709-133-2321-10709-144-0708-00709-144-3506-50709-133-1516-90709-133-2322-90709-144-0709-80709-144-3507-30709-133-1517-70709-133-2323-70709-144-0710-50709-144-3508-10709-133-1518-50709-133-2324-50709-144-0711-30709-144-3509-9				
0709-133-1511-90709-133-2318-80709-144-0705-60709-144-3503-10709-133-1512-70709-133-2319-60709-144-0706-40709-144-3504-90709-133-1513-50709-133-2320-30709-144-0707-20709-144-3505-70709-133-1514-30709-133-2321-10709-144-0708-00709-144-3506-50709-133-1516-90709-133-2322-90709-144-0709-80709-144-3507-30709-133-1517-70709-133-2323-70709-144-0710-50709-144-3508-10709-133-1518-50709-133-2324-50709-144-0711-30709-144-3509-9				
0709-133-1512-70709-133-2319-60709-144-0706-40709-144-3504-90709-133-1513-50709-133-2320-30709-144-0707-20709-144-3505-70709-133-1514-30709-133-2321-10709-144-0708-00709-144-3506-50709-133-1516-90709-133-2322-90709-144-0709-80709-144-3507-30709-133-1517-70709-133-2323-70709-144-0710-50709-144-3508-10709-133-1518-50709-133-2324-50709-144-0711-30709-144-3509-9				
0709-133-1513-50709-133-2320-30709-144-0707-20709-144-3505-70709-133-1514-30709-133-2321-10709-144-0708-00709-144-3506-50709-133-1516-90709-133-2322-90709-144-0709-80709-144-3507-30709-133-1517-70709-133-2323-70709-144-0710-50709-144-3508-10709-133-1518-50709-133-2324-50709-144-0711-30709-144-3509-9				
0709-133-1514-30709-133-2321-10709-144-0708-00709-144-3506-50709-133-1516-90709-133-2322-90709-144-0709-80709-144-3507-30709-133-1517-70709-133-2323-70709-144-0710-50709-144-3508-10709-133-1518-50709-133-2324-50709-144-0711-30709-144-3509-9				
0709-133-1516-90709-133-2322-90709-144-0709-80709-144-3507-30709-133-1517-70709-133-2323-70709-144-0710-50709-144-3508-10709-133-1518-50709-133-2324-50709-144-0711-30709-144-3509-9				
0709-133-1517-70709-133-2323-70709-144-0710-50709-144-3508-10709-133-1518-50709-133-2324-50709-144-0711-30709-144-3509-9				
0709-133-1518-5 0709-133-2324-5 0709-144-0711-3 0709-144-3509-9				
0709-133-1519-3 0709-133-2325-3 0709-144-0712-1				0709-144-3509-9
0709-133-1521-8 0709-133-2326-1 0709-144-0713-9	0709-133-1521-8	0709-133-2326-1	0709-144-0713-9	

LEGAL DESCRIPTION (2013) – THIRD Boundary Amendment

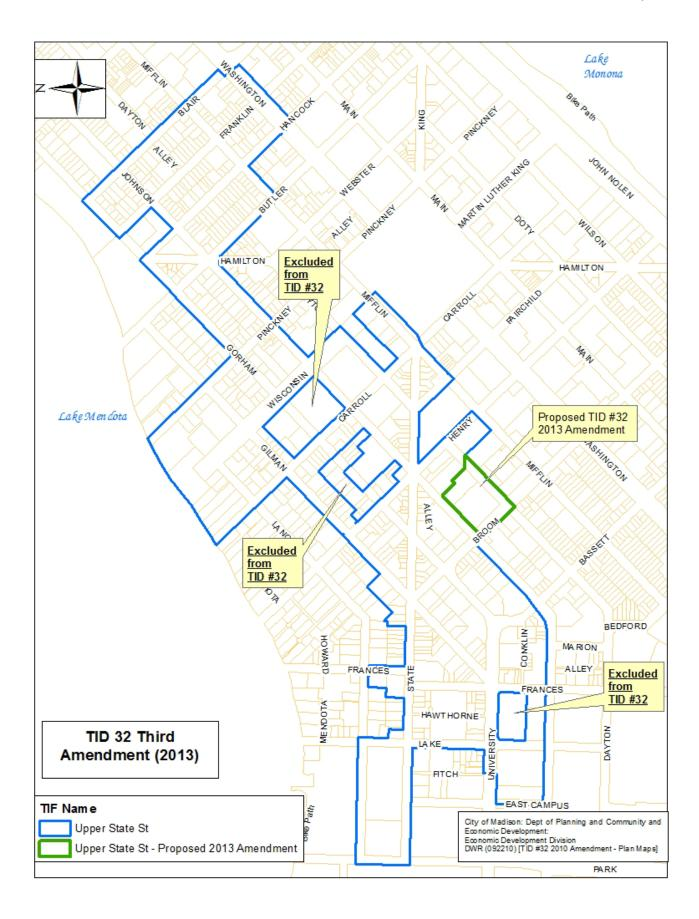
TID No. 32 (THIRD AMENDMENT) 2013 Legal Description Addendum

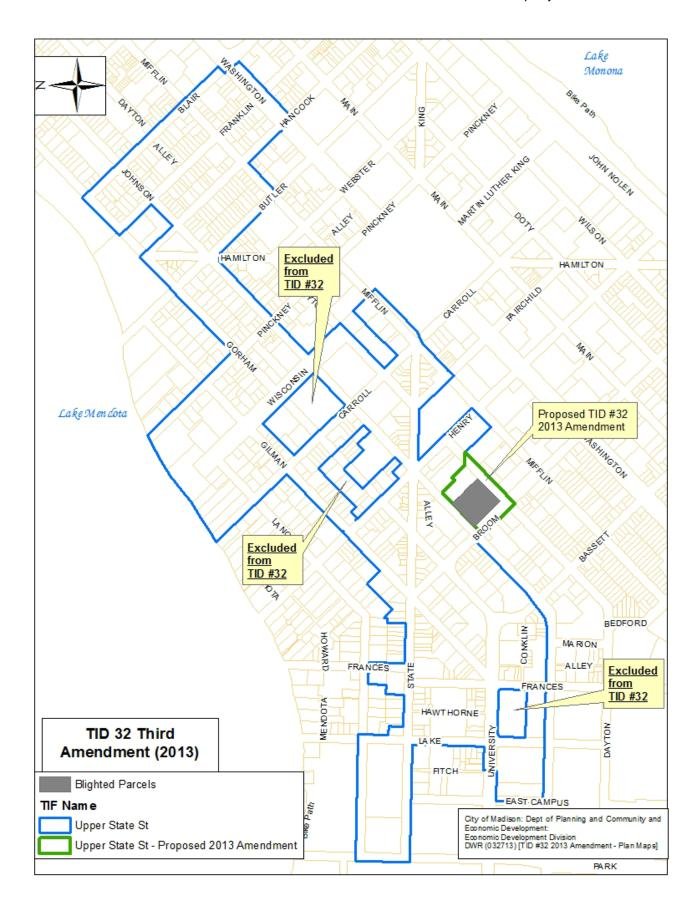
A parcel of land located in the NW ¼ of the NE ¼ of Section 23, T7N, R9E of the Fourth Principal Meridian, City of Madison, Dane County, described as follows:

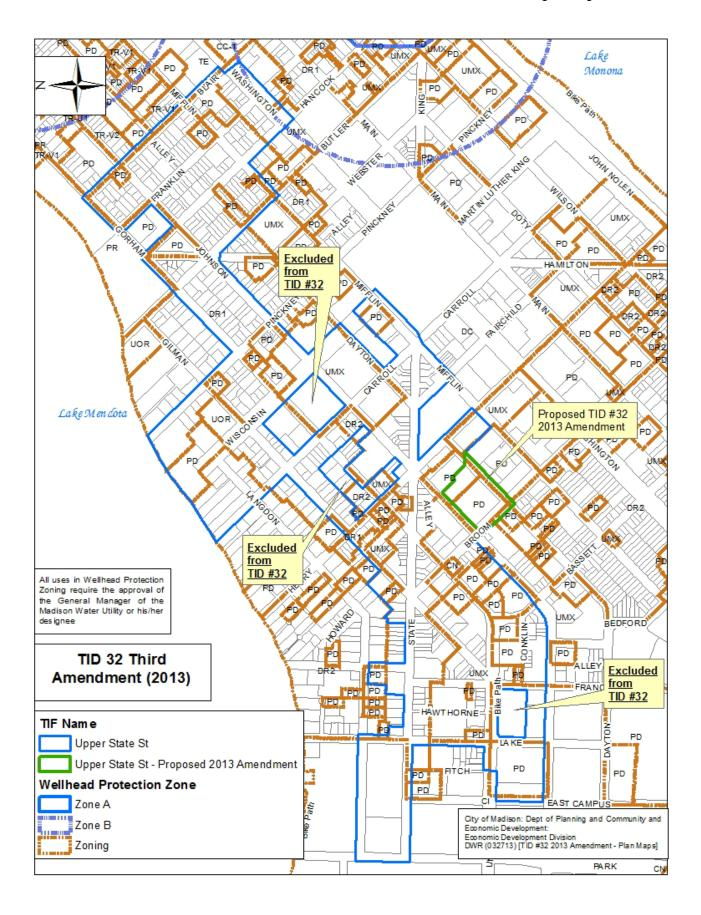
Commencing at the Southeast corner of said Section 14; thence along the South line of the SE ¼ of said Section, West to the intersection of the northeasterly right of way of North Carroll Street, and the Southeasterly right of way of West Mifflin Street: thence across said North Carroll Street, southwesterly to the intersection of the southwesterly right of way of said North Carroll Street, and the southeasterly right of way of West Mifflin Street; thence along said southeasterly right of way, southwesterly to the intersection of said southeasterly right of way, and the southwesterly right of way of North Fairchild Street; thence along said southwesterly right of way, northwesterly to the intersection of said southwesterly right of way, and the southerly right of way of State Street; thence along said southerly right of way, westerly to the intersection of said southerly right of way, and the northeasterly right of way of North Henry Street; thence along said northeasterly right of way, southeasterly to the intersection of said northeasterly right of way, and the northwesterly right of way of West Mifflin Street; thence along said northwesterly right of way, southwesterly to the southerly corner of Lot 11. Block 53. City of Madison: thence along the southwesterly line of said Lot 11, northwesterly to the southeasterly line of Lot 2, Certified Survey Map No. 3753; thence along said southeasterly line, northeasterly about 3 feet, to the easterly corner of said Lot 2; thence along the northeasterly line of said Lot 2, northwesterly to the southeasterly right of way of West Dayton Street, said point also being the point of beginning; thence across said West Dayton Street, westerly to the easterly corner of Lot 13, Block 54; thence along the northeasterly line of said Lot 13, northwesterly to the northerly corner of said Lot; thence along the northwesterly line of said Lot, southwesterly to the easterly corner of the southwesterly half of Lot 6, Block 54, City of Madison; thence along the northeasterly line of said southwesterly half of Lot 6; northwesterly to a point 128.7 feet southeasterly of the southeasterly right of way of West Johnson Street; thence southwesterly, perpendicular to the northeasterly line of the southwesterly half of said Lot 6, 0.51 feet; thence northwesterly to a point on the southeasterly right of way of West Johnson Street 0.22 feet southwesterly of the northerly corner of the southwesterly half of said Lot 6; thence along said southeasterly right of way of West Johnson Street, southwesterly to the intersection of said southeasterly right of way, and the southwesterly right of way of North Broom Street; thence along said southwesterly right of way, southeasterly to the intersection of said southwesterly right of way and the southeasterly right of way of West Dayton Street; thence along said southeasterly right of way, northeasterly to the intersection of the northeasterly line of Lot 2, Certified Survey Map No. 3753 and said southeasterly right of way of West Dayton Street being the point of beginning.

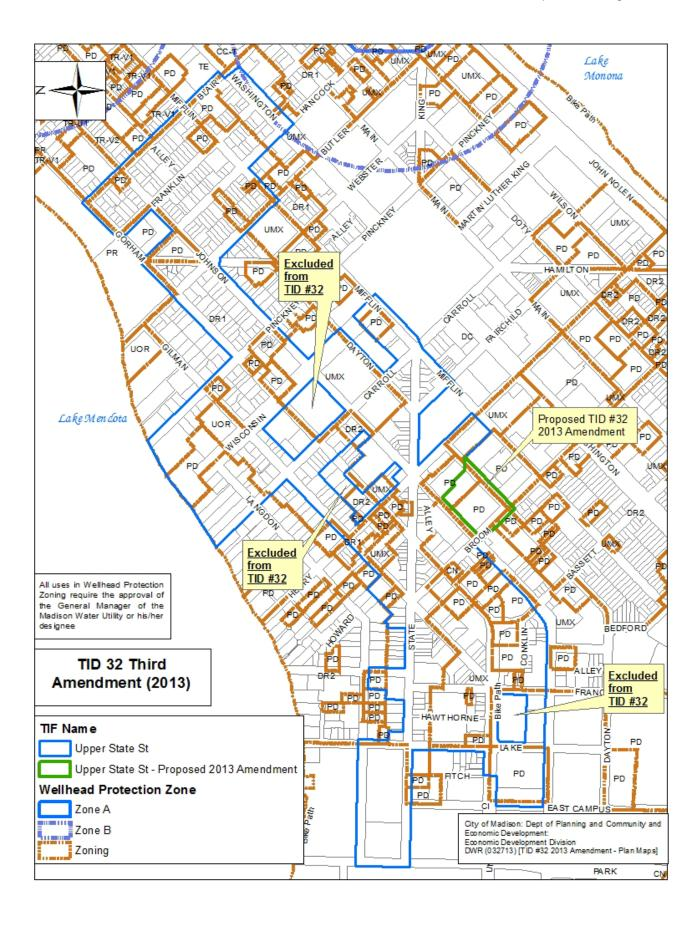
Said Parcel contains the following tax parcels:

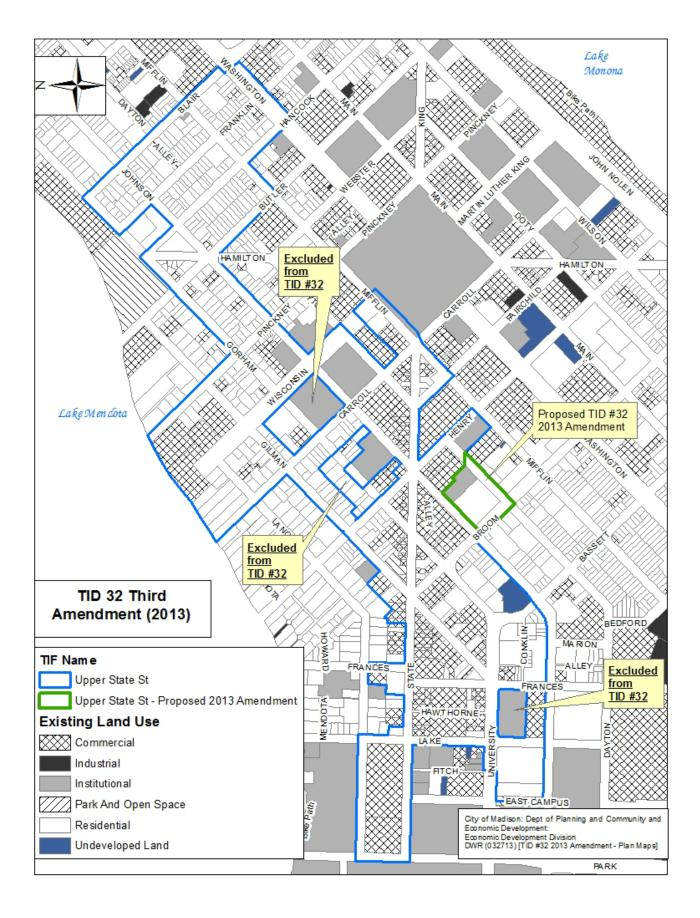
0709-231-0607-9 0709-231-0606-1

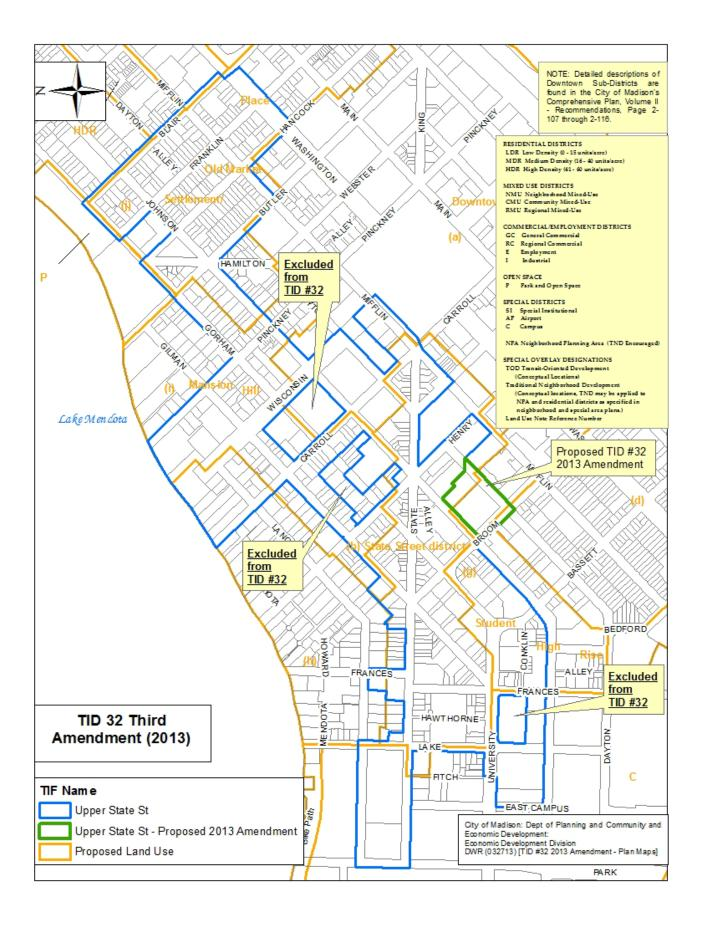












CITY OF MADISON CITY ATTORNEY'S OFFICE Room 401, CCB 266-4511

April 23, 2013

MEMORANDUM

TO: Joseph E. Gromacki, TIF Coordinator

FROM: Anne Zellhoefer, Assistant City Attorney

SUBJECT: THIRD AMENDMENT TO PROJECT PLAN FOR TAX INCREMENTAL FINANCE DISTRICT NO. 32 -- CITY OF MADISON (UPPER STATE STREET)

In my capacity as Assistant City Attorney for the City of Madison, Wisconsin, I have examined the Third Amendment to Project Plan for Tax Incremental Finance District No. 32, City of Madison, Wisconsin, dated April 23, 2013. Based on this examination, I am of the opinion that the Third Amendment to Project Plan is complete and complies with the provisions of Sec. 66.1105(4)(f), Wis. Stats.

I render no opinion with respect to the accuracy or validity of any statement and/or finding contained in the revised Project Plan, but refer you to the appropriate reports of City staff in support of the Plan.

Respectfully submitted,

Une tel

Anne Zellhoefer Assistant City Attorney

AZ:sob