ZONING CODE Sec. 28.101

SUBCHAPTER 28H: OVERLAY DISTRICTS

28.101 APPLICABILITY.

The requirements of the overlay districts shall apply to all zoning lots located in such districts in addition to all requirements in the Madison General Ordinances that apply to the primary zoning district classification of those zoning lots.

In the event of a conflict between the provisions of any overlay district and the underlying primary zoning district, the provisions of the overlay district shall apply, except where otherwise specified.

28.102 WELLHEAD PROTECTION DISTRICTS.

(1) <u>Statement of Purpose</u>.

The Common Council of the City of Madison finds that certain uses can seriously threaten or degrade groundwater quality. To promote the public health, safety, and general welfare of the City of Madison, the Wellhead Protection Districts are created to protect municipal water supplies.

(2) <u>Protection Zones</u>.

Each wellhead shall have two (2) zones of protection around it.

- (a) Zone A is the area around the well in which it has been determined that groundwater and potential contaminants will take five (5) years or less to reach the pumping well.
- (b) Zone B is the smaller of the following:
 - 1. The area around the well in which it has been determined that groundwater and potential contaminants will take one hundred (100) years or less to reach the pumping well, or
 - 2. The area within a twelve hundred (1,200) foot radius around the well, except for the area in Zone A.

(3) Uses.

All uses in Zones A and B of any Wellhead Protection District shall be approved by the Water Utility General Manger or his/her designee. A use may be approved with conditions. Approval by the Water Utility General Manager or his/her designee is in addition to all other approvals required for the proposed use.

- (a) <u>Permitted Uses In Zones A and B</u>. Any use allowed as permitted in the principal zoning district, except those uses not approved pursuant to Sec. 13.22, MGO.
- (b) <u>Conditional Uses in Zones A and B.</u> Any use allowed as a conditional use in the principal zoning district except those uses not approved pursuant to Sec. 13.22.

(4) Existing Uses.

Any lawful use existing at the time of the creation of a Wellhead Protection District may be continued, however, no expansion or enlargement of such use is allowed without approval pursuant to Sec. 13.22 by the Water Utility General Manager or his/her designee.

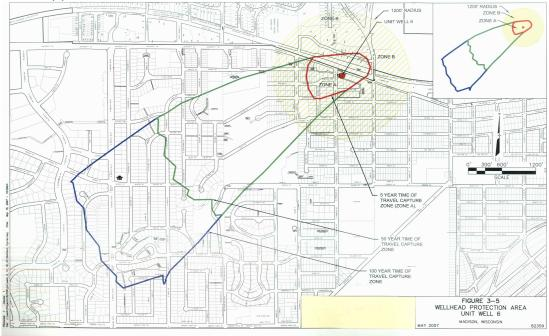
28 - 125 Rev. 12/15/12

Sec. 28.102(5) ZONING CODE

(5) <u>Wellhead Protection District No. 6</u>.

The location of Well No. 6 and the surrounding Zone A and Zone B are shown in Sec. 28.102(12)(a).

(a) Wellhead Protection District No. 6.



(6) <u>Wellhead Protection District No. 7.</u>

The location of Well No. 7 and the surrounding Zone A and Zone B are shown in Sec. 28.102(16)(a).

(a) Map of Wellhead Protection District No. 7.

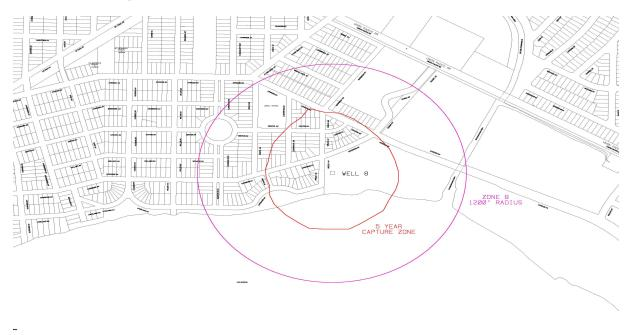


ZONING CODE Sec. 28.102(7)

(7) <u>Wellhead Protection District No. 8</u>.

The location of Well No. 8 and the surrounding Zone A and Zone B are shown in Sec. 28.102(17)(a).

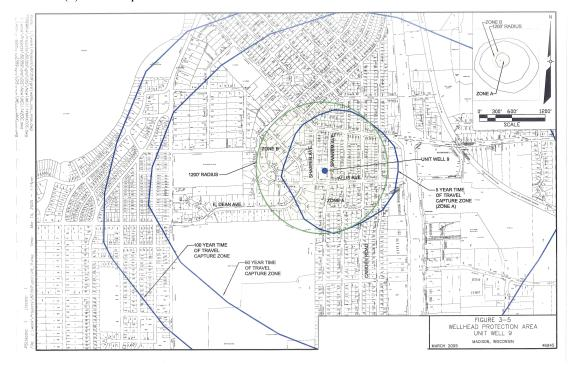
(a) Map of Wellhead Protection District No. 8.



(8) Wellhead Protection District No. 9.

The location of Well No. 9 and the surrounding Zone A and Zone B are shown in Sec. 28.102(9)(a).

(a) Map of Wellhead Protection District No. 9.



28 - 127 Rev. 12/15/12

Sec. 28.102(9) ZONING CODE

(9) Wellhead Protection District No. 10.

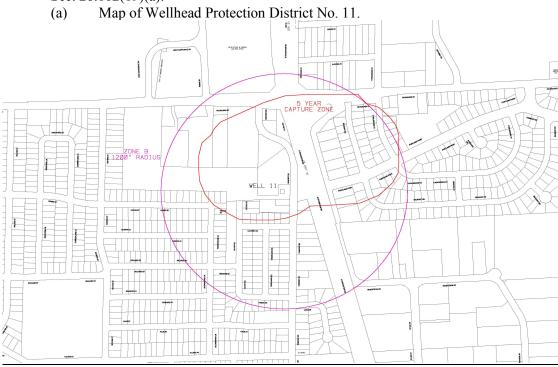
The location of Well No. 10 and the surrounding Zone A and Zone B are shown in Sec. 28.102(18)(a).

(a) Map of Wellhead Protection District No. 10.



(10) Wellhead Protection District No. 11.

The location of Well No. 11 and the surrounding Zone A and Zone B are shown in Sec. 28.102(19)(a).

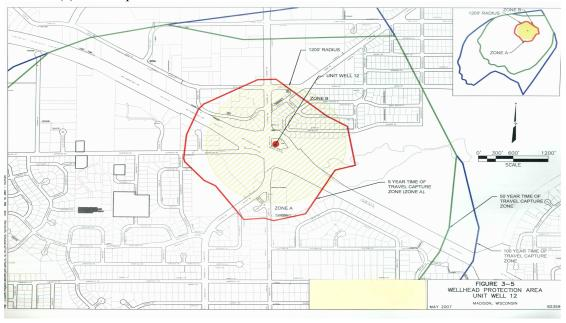


ZONING CODE Sec. 28.102(11)

(11) Wellhead Protection District No. 12.

The location of Well No. 12 and the surrounding Zone A and Zone B are shown in Sec. 28.102(13)(a).

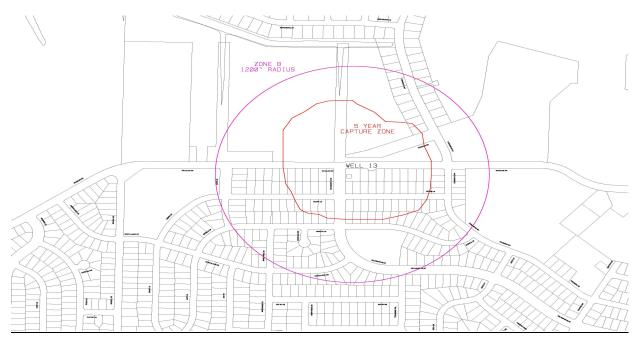
(a) Map of Wellhead District No. 12.



(12) Wellhead Protection District No. 13.

The location of Well No. 13 and the surrounding Zone A and Zone B are shown in Sec. 28.102(20)(a).

(a) Map of Wellhead Protection District No. 13.



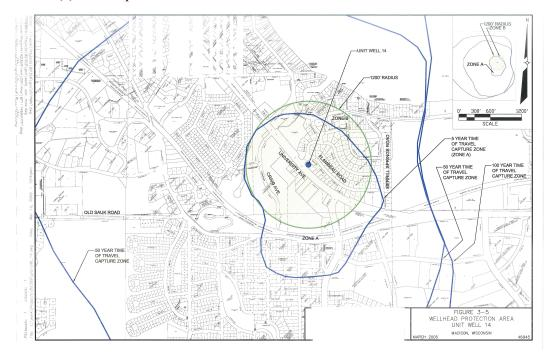
28 - 129 Rev. 12/15/12

Sec. 28.102(13) ZONING CODE

(13) Wellhead Protection District No. 14.

The location of Well No. 14 and the surrounding Zone A and Zone B are shown in Sec. 28.102(10)(a).

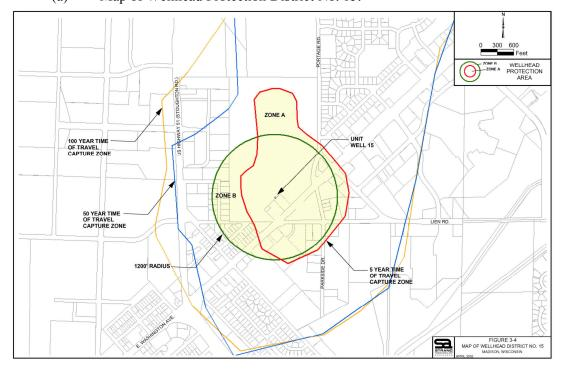
(a) Map of Wellhead Protection District No. 14.



(14) Wellhead Protection District No. 15.

The location of Well No. 15 and the surrounding Zone A and Zone B are shown in Sec. 28.102(7)(a).

(a) Map of Wellhead Protection District No. 15.

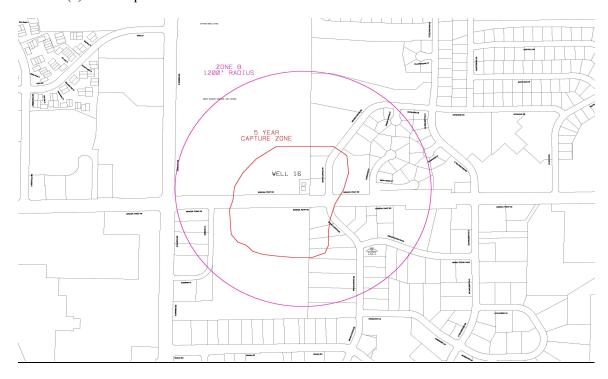


ZONING CODE Sec. 28.102(15)

(15) Wellhead Protection District No. 16.

The location of Well No. 16 and the surrounding Zone A and Zone B are shown in Sec. 28.102(21)(a).

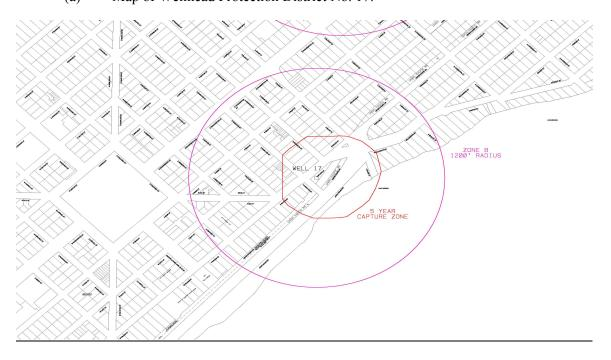
(a) Map of Wellhead Protection District No. 16.



(16) Wellhead Protection District No. 17.

The location of Well No. 17 and the surrounding Zone A and Zone B are shown in Sec. 28.102(22)(a).

(a) Map of Wellhead Protection District No. 17.



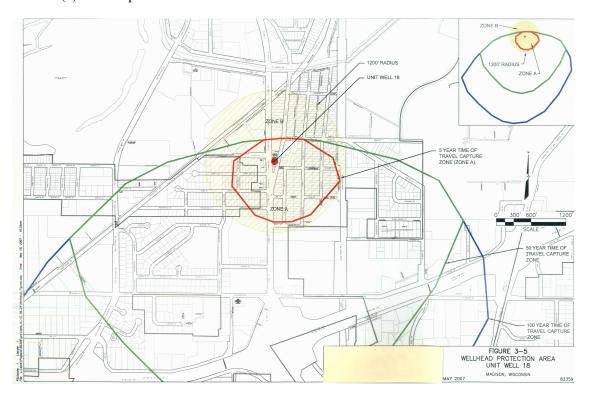
28 - 131 Rev. 12/15/12

Sec. 28.102(17) ZONING CODE

(17) <u>Wellhead Protection District No. 18</u>.

The location of Well No. 18 and the surrounding Zone A and Zone B are shown in Sec. 28.102(14)(a).

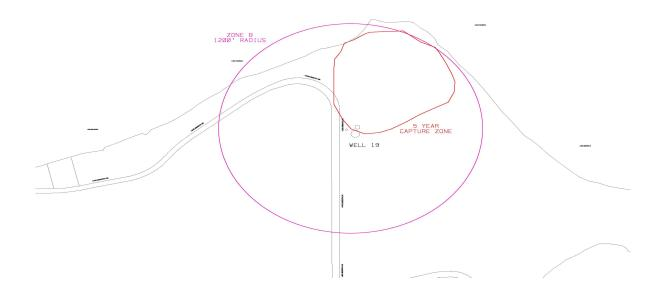
(a) Map of Wellhead Protection District No. 18.



(18) Wellhead Protection District No. 19.

The location of Well No. 19 and the surrounding Zone A and Zone B are shown in Sec. 28.102(23)(a).

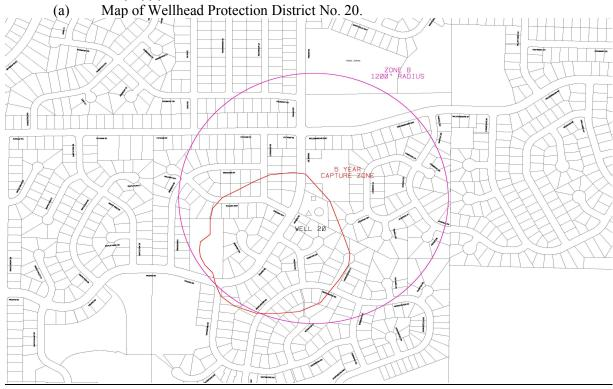
(a) Map of Wellhead Protection District No. 19.



ZONING CODE Sec. 28.102(19)

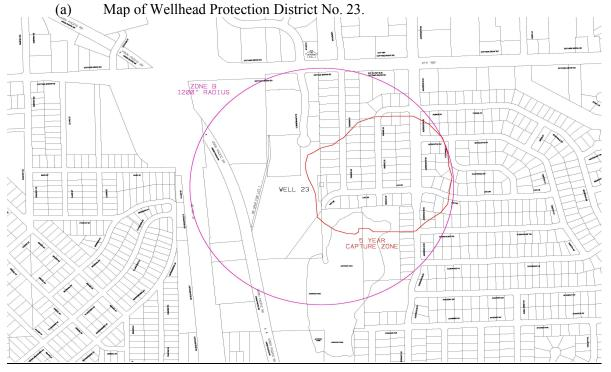
(19) Wellhead Protection District No. 20.

The location of Well No. 20 and the surrounding Zone A and Zone B are shown in Sec. 28.102(24)(a).



(20) Wellhead Protection District No. 23.

The location of Well No. 23 and the surrounding Zone A and Zone B are shown in Sec. 28.102(25)(a).



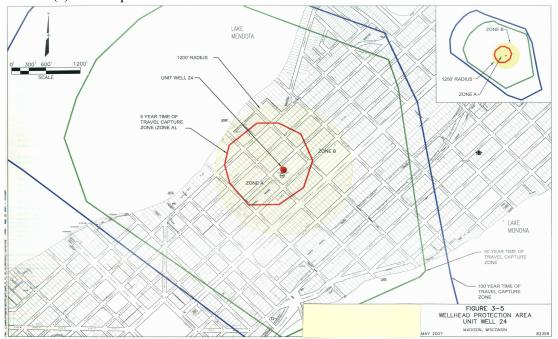
28 - 133 Rev. 12/15/12

Sec. 28.102(21) ZONING CODE

(21) Wellhead Protection District No. 24.

The location of Well No. 24 and the surrounding Zone A and B are shown in Sec. 28.102(15)(a).

(a) Map of Wellhead Protection District No. 24.



(22) Wellhead Protection District No. 25.

The location of Well No. 25 and the surrounding Zone A and Zone B are shown in Sec. 28.102(26)(a).

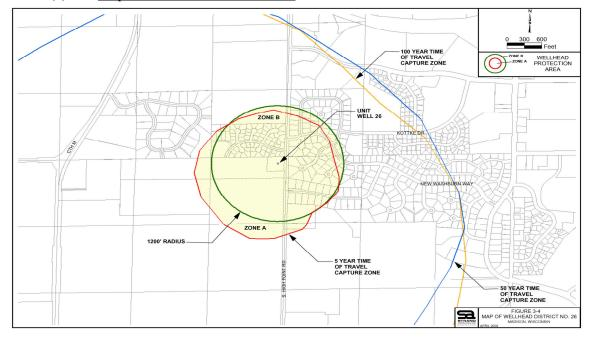
(a) Map of Wellhead Protection District No. 25.



ZONING CODE Sec. 28.102(23)

(23) The location of Well No. 26 and the surrounding Zone A and Zone B are shown in Sec. 28.102(6)(a).

(a) Map of Wellhead District No. 26.



(24) <u>Wellhead Protection District No. 27.</u>

The location of Well No. 27 and the surrounding Zone A and Zone B are shown in Sec. 28.102(27)(a).

(a) Map of Wellhead Protection District No. 27.



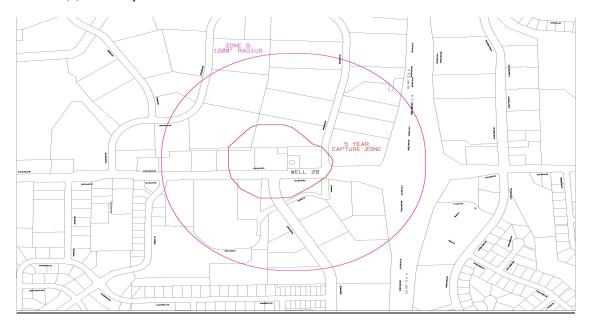
28 - 135 Rev. 12/15/12

Sec. 28.102(25) ZONING CODE

(25) Wellhead Protection District No. 28.

The location of Well No. 28 and the surrounding Zone A and Zone B are shown in Sec. 28.102(28)(a).

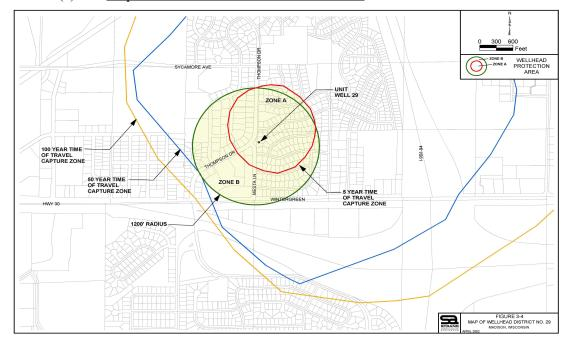
(a) Map of Wellhead Protection District. No. 28.



(26) Wellhead Protection District No. 29.

The location of Well No. 29 and the surrounding Zone A and Zone B are shown in Sec. 28.102(8)(a).

(a) Map of Wellhead Protection District No. 29.

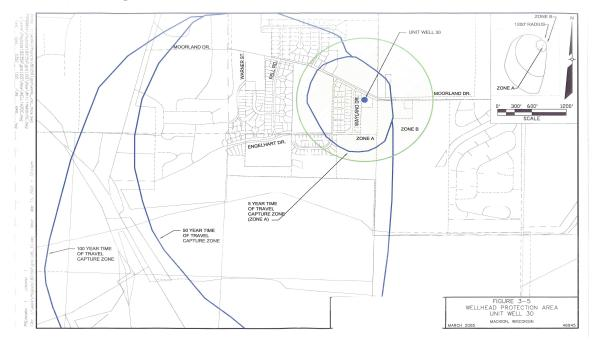


ZONING CODE Sec. 28.102(27)

(27) Wellhead Protection District No. 30.

The location of Well No. 30 and the surrounding Zone A and Zone B are shown in Sec. 28.102(11)(a).

(a) Map of Wellhead Protection District No. 30.



28 - 137 Rev. 12/15/12