

C:\Data\files\1138\Dwg\Survey\Surface_Existing.dwg | 2/22/2012 9:04:38 AM

Preliminary Plat of Survey

Parcel I: Part of the unplatted portion of Section 17, Township 7 North, Range 9 East, in the Village of Shorewood Hills, Dane County, Wisconsin, described as follows:

Commencing at the South ¼ corner of Section 17; thence North 00 degrees 26' 10" East 32.83 feet: thence North 89 degrees 49' 42" West 392.63 feet to the point of beginning of this description; thence North 89 degrees 49' 42" West 125.00 feet; thence North 00 degrees 14' 10" West, 463.43 feet; thence along a curve to the right whose radius is 17,138.55 feet and whose long chord bears North 80 degrees 31' 20" East, 126.63 feet; thence South 00 degrees 14' 10" East, 484.66 feet to the point of beginning.

Parcel II: Part of Section 17, Township 7 North, Range 9 East, in the Village of Shorewood Hills, Dane County, Wisconsin, described as follows:

Commencing at the South ¼ corner of said Section 17; thence North 00 degrees 26' 10" East for a distance of 32.83 feet to the North right of way line of University Avenue; thence North 89 degrees 49'42" West along the said right of way line for a distance of 392.63 feet to the Southeast corner of property of Pyare Square Company; thence North 00 degrees14' 10" West along the East line of aforementioned property a distance of 484.66 feet to a point on the Southerly right of way line of the Chicago, Milwaukee, St. Paul & Pacific Rallroad and the point of beginning of this description; thence Easterly along said right of way by the arc of a circle curving to the right having a radius of 17,138.55 feet a distance of 355 feet more or less to a point which is 40 feet Westerly of the North-South ¼ line of said Section 17; thence South 00 degrees 14' 10" East on a line parallel to and 40 feet from the aforementioned North-South ¼ line, a distance of 65 feet more or less; to a point on the East line of aforementioned property of Pyare Square Company; thence North 00 degrees 14' 10" West a distance of 635 feet, more or less, to a point on the East line of aforementioned property of Pyare Square Company; thence North 00 degrees 14' 10" West a distance of 65 feet more or less, to the point of beginning.

Parcel III: Part of the Southwest ¼ of Section 17, Township 7 North, Range 9 East, in the Village of Shorewood Hills, Dane County, Wisconsin, described as follows: Commencing at the South ¼ corner of said Section 17; thence North 00 degrees 26' 10" East 32.83; feet thence North 00 degrees 14' 10" West 479.63 feet to the point of beginning of this description; thence on a curve to the left which has a radius of 17, 073.55 feet and a long chord South 81 degrees 58'30" West, 40.37 feet; thence North 00 degrees 14' 10" West 65.62 feet; thence along a curve to the right which has a radius of 17,138.55 feet and a long chord North 81 degrees 58' 50" East, 40.37 feet; thence South 00 degrees 14' 10" East 65.62 feet to the point of beginning.

Parcel IV: All that part of the Southeast ¼ of the Southwest ¼ of Section 17, Township 7 North, Range 9 East, in the City of Madison, Dane County, Wisconsin, described as follows: Beginning at a point in the intersection of the South line of the grantor's right of way with the East line of said Southeast ¼ of the Southwest ¼ of Section 17; thence Southwesterly along said grantor's Southerly right of way line a distance of 524 feet: thence Northerly, parallel with the East line of said Southeast ¼ of the Southwest ¼ of Section 17 to a point 25 feet Southerly of, measured radially, the centerline of grantor's maintrack; thence Northeasterly, along a line 25 feet Southerly of, measured radially, the centerline of the grantor's main tract to the East line of said Southeast 1/4 of the Southwest 1/4 of Section 17; thence Southerly along a straight line of the point of beginning. Also described as all of railroad right of way adjacent to and between Parcels 1,2, and 3, and a line 25.00 feet South of and parallel with the railroad centerline and located in the Southwest ¼ of Section 17, Township 7 North, Range 9 East, in the City of Madison, Dane County, to-wit: Commencing at the South ½ corner of said Section 17; thence North 00 degrees 26' 10" East 32.83 feet; thence North 00 degrees 14'10" West 545.25 feet to the South line of the Chicago, Milwaukee, St. Paul & Pacific Railroad right of way, said point being the point of beginning of this description; thence Southwesterly along said South line, on a curve to the left which has a radius of 17,138.55 feet and a chord which bears South 81 degrees 10' 47" West, 523.48 feet; thence North 00 degrees 14' 10" West 25.46 feet to a point on a curve; thence Northeasterly on a curve to the right which has a radius of 5,704.65 feet and a chord which bears North 81 degrees 13' 03" East 523.43 feet; thence South 00 degrees 14' 10" East, 25.11 feet to the point of beginning, excepting therefrom those lands deeded to the Village of Shorewood Hills by Document No. 3262259.

Parcel V: Leasehold Estate created by indenture of lease entered into by and between the Village of Shorewood Hills, as lessor(s) and Lee & Lee Limited Partnership, as lesse(s), dated October 6, 2000, a lease agreement of which was recorded in the Office of the Register of Deeds for Dane County, Wisconsin, on October 30, 2000 as Document No. 3262262 demising premises situated in said County and State and described as follows:

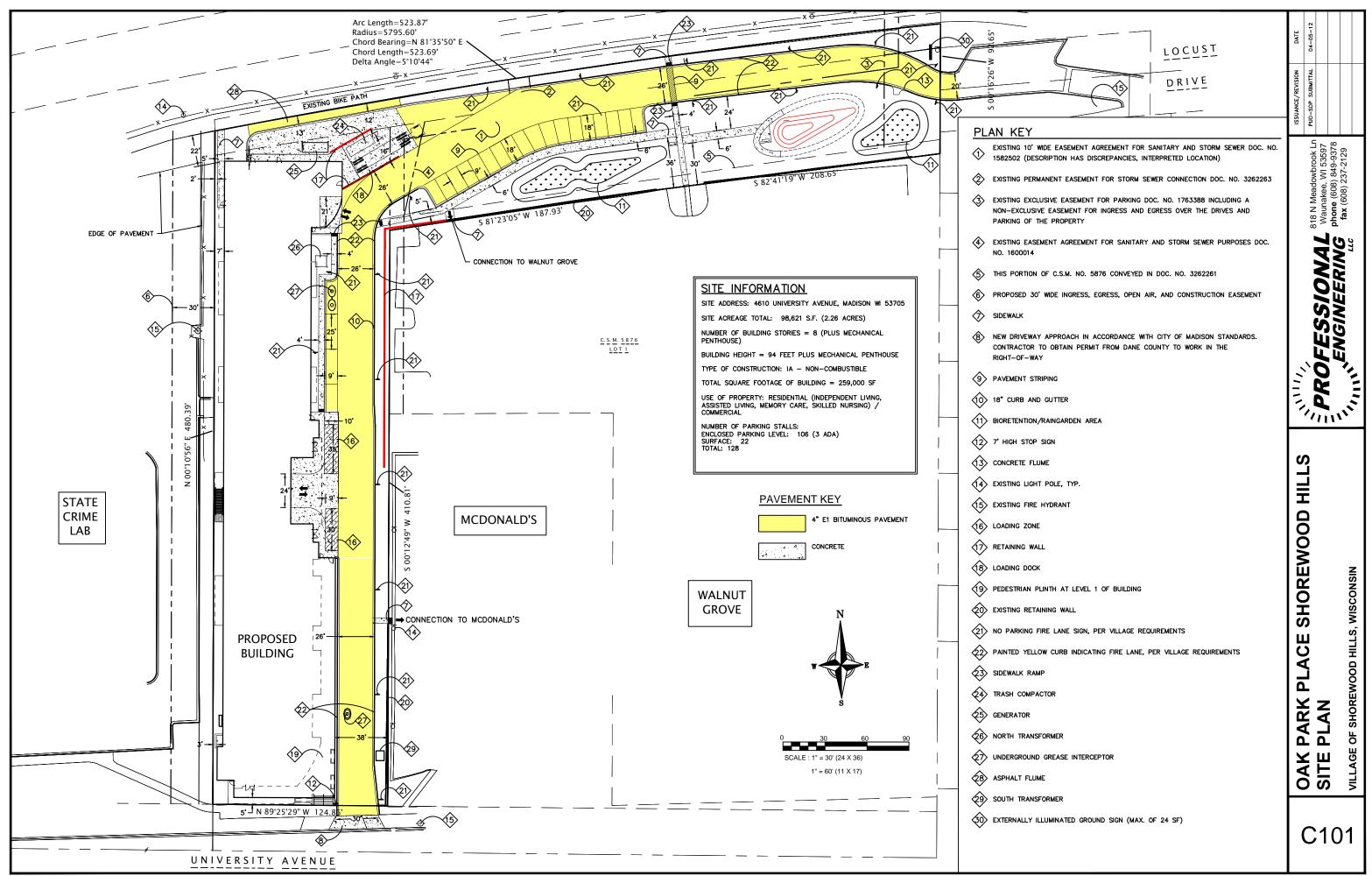
A Parcel of land being the Westerly 150 feet of the Locust Drive right of way in the recorded plat of Garden Homes Addition, located in the Southwest ¼ of the Southeast ¼ of Section 17, Township 7 North, Range 9 East, in the Village of Shorewood Hills, Dane County, Wisconsin, Excepting therefrom, any part thereof which lies within the traveled way at the corner of Maple Terrace and Locust Drive in said plat, and together with any extension thereof, extended Easterly to said traveled way.

Property conveyed from Shorewood Hills to Lee & Lee Limited Partnership of Wisconsin. Part of Lot One (1), Certified Survey Map No. 5876, recorded in Volume 28 of Certified Survey Maps, page 5, as Document No. 2148136, in the Village of Shorewood Hills, Dane County, Wisconsin, to wit:

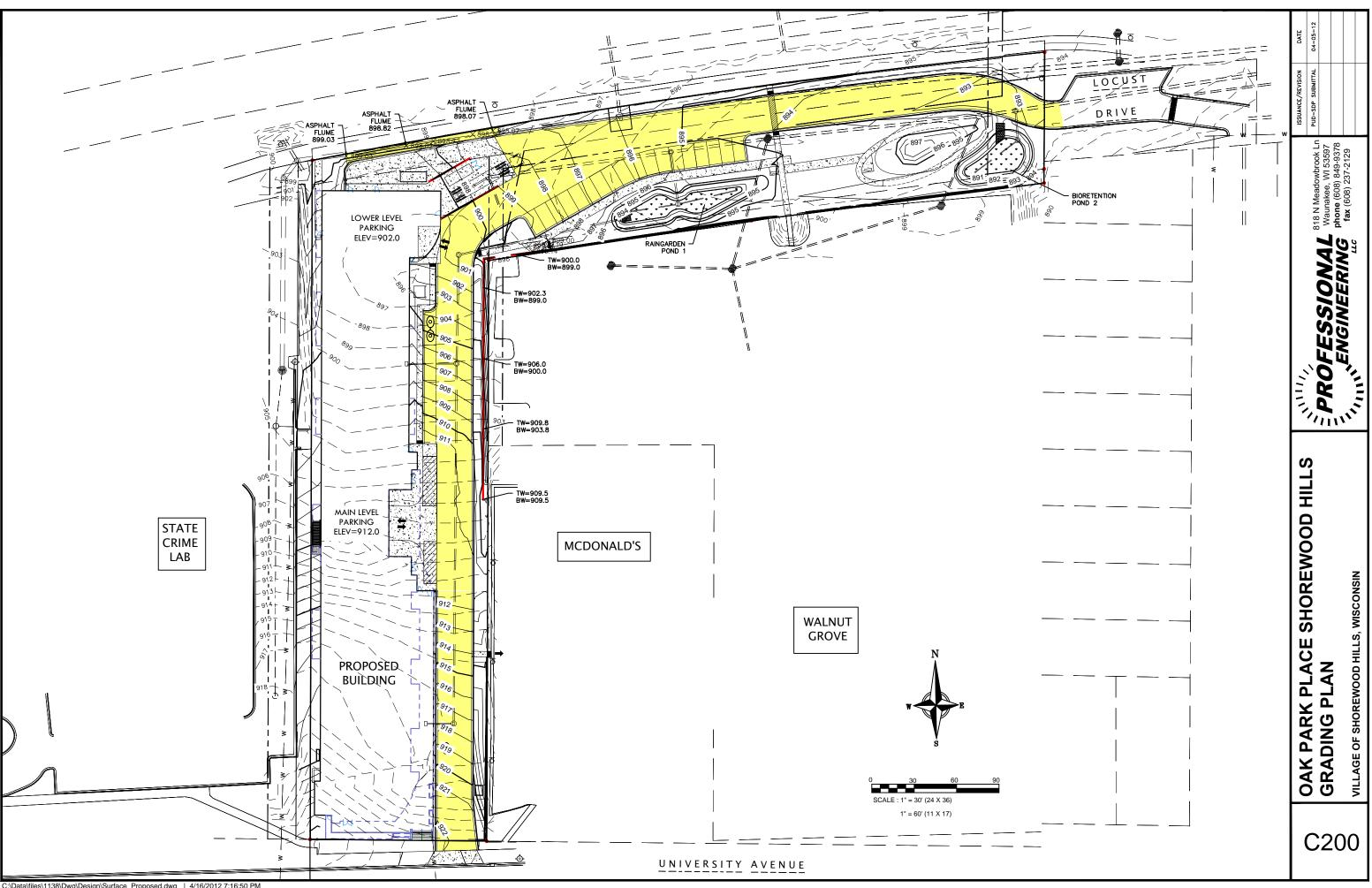
Beginning at the Northwest corner said Lot One (1); thence South 00 degrees 14' 10" East 8.09 feet; thence North 80 degrees 56'46" East, 187.93 feet; thence North 82 degrees 15' 00" East, 208.70 feet; thence North 00 degrees 14' 10" West 10.00 feet to a point on a curve; thence along a curve to the left which has a radius of 17,073.55 feet and a chord which bears South 81 degrees 21' 34" West 396.88 feet to the point of beginning.

SURVEYED FOR: PROFESSIONAL ENGINEERING LLC 818 N. MEADOWBROOK LANE WAUNAKEE, WI 53597 SURVEYED BY: ISTHMUS SURVEYING, LLC 450 NORTH BALDWIN STREET MADISON, WI 53703 (608) 244.1090 www.isthmussurveying.com

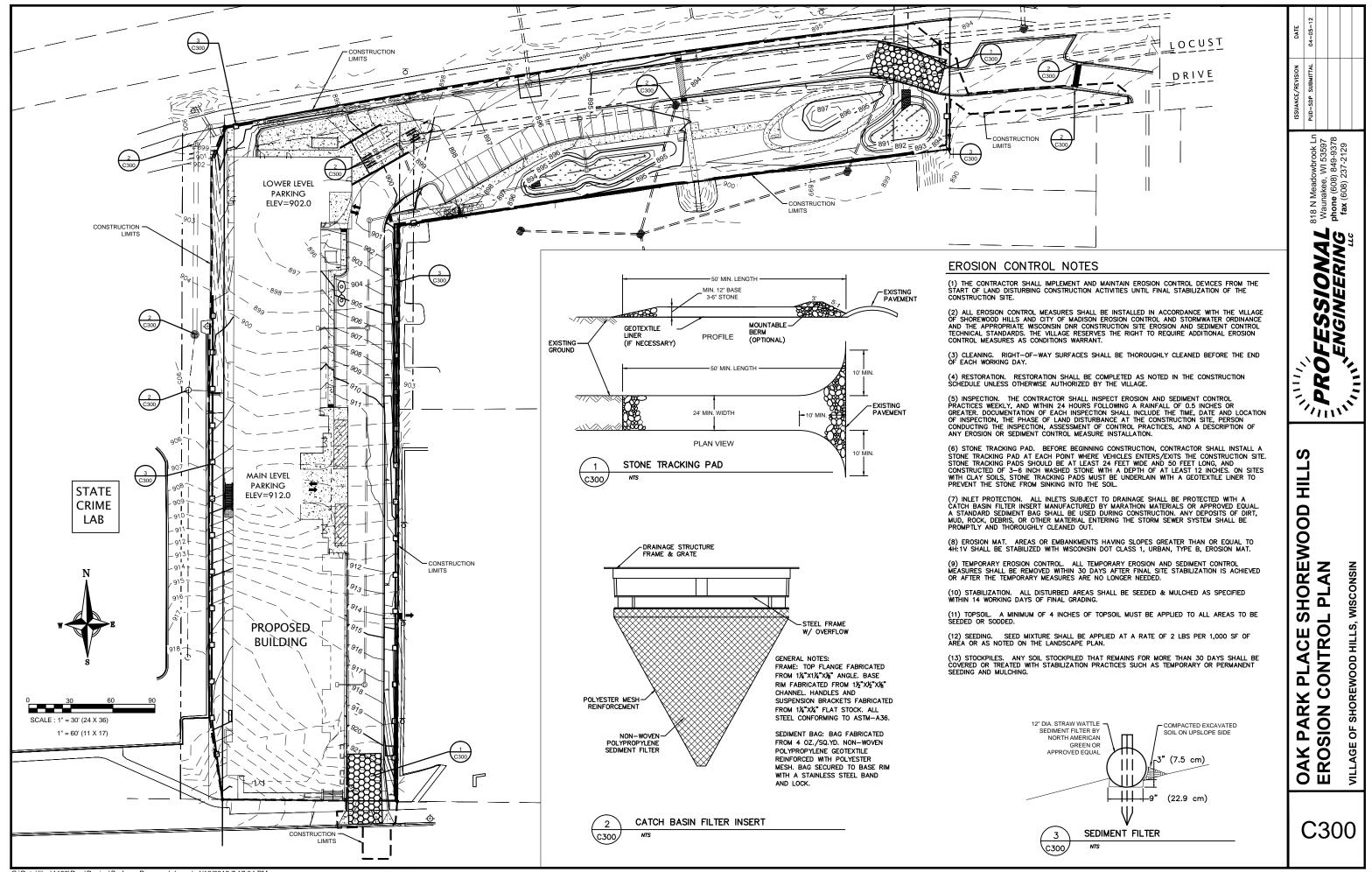
		1111/ ·	ISSUANCE/REVISION	DATE
С		PUD-SDP SUBMITTAL O2-21-12 O2-21-12 O2-21-12	PUD-SDP SUBMITTAL	02-21-12
:1	PRFI IMINARY PI AT OF SURVEY	Z PROFESSIONAL Waunakee, WI 53597		
C		ENCINEEDING phone (608) 849-9378		
)(A (608) 237-2129		
)	VILLAGE OF SHOKEWOOD HILLS, WISCONSIN			



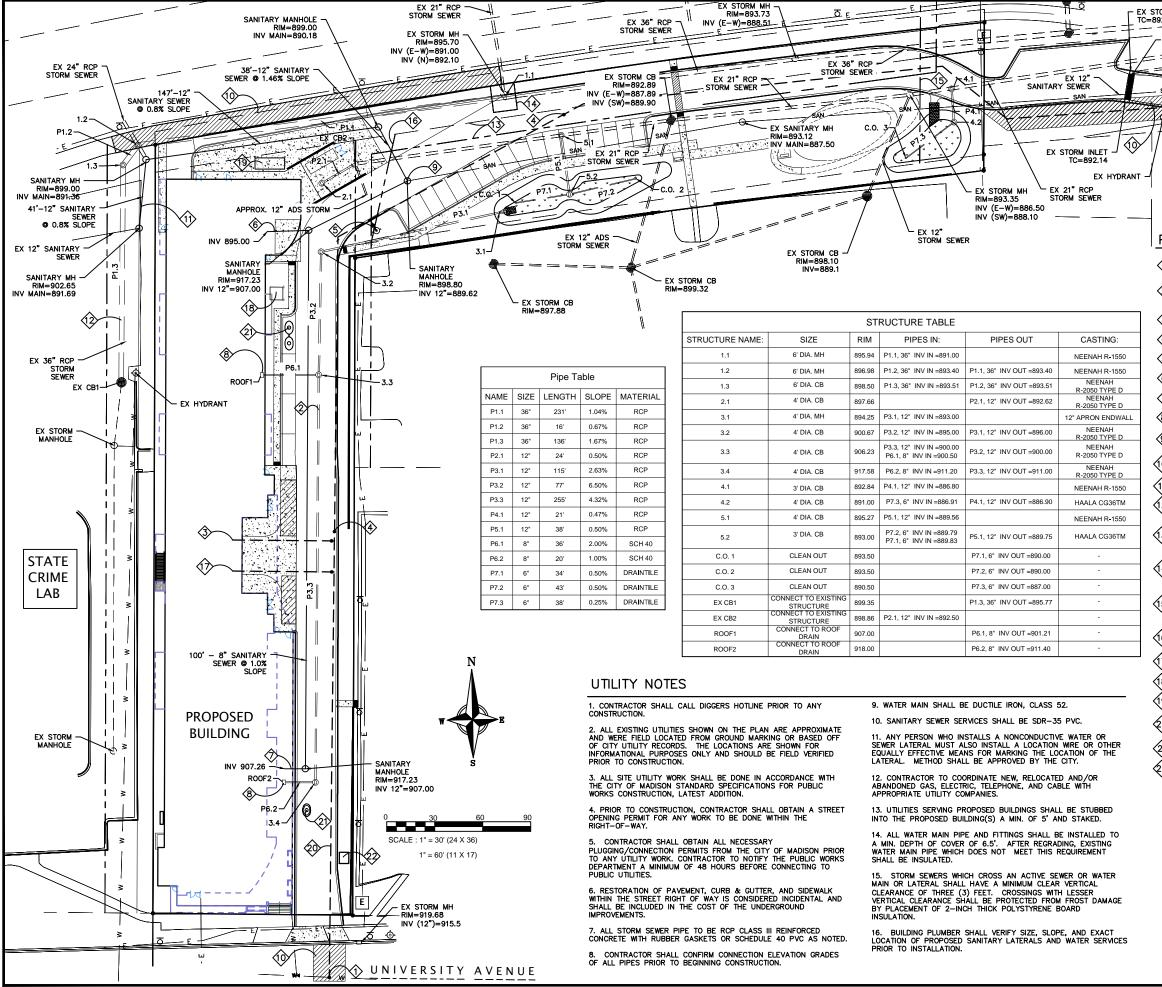
C:\Data\files\1138\Dwg\Architect\Site Plan PE.dwg | 4/16/2012 7:16:29 PM



C:\Data\files\1138\Dwg\Design\Surface_Proposed.dwg | 4/16/2012 7:16:50 PM

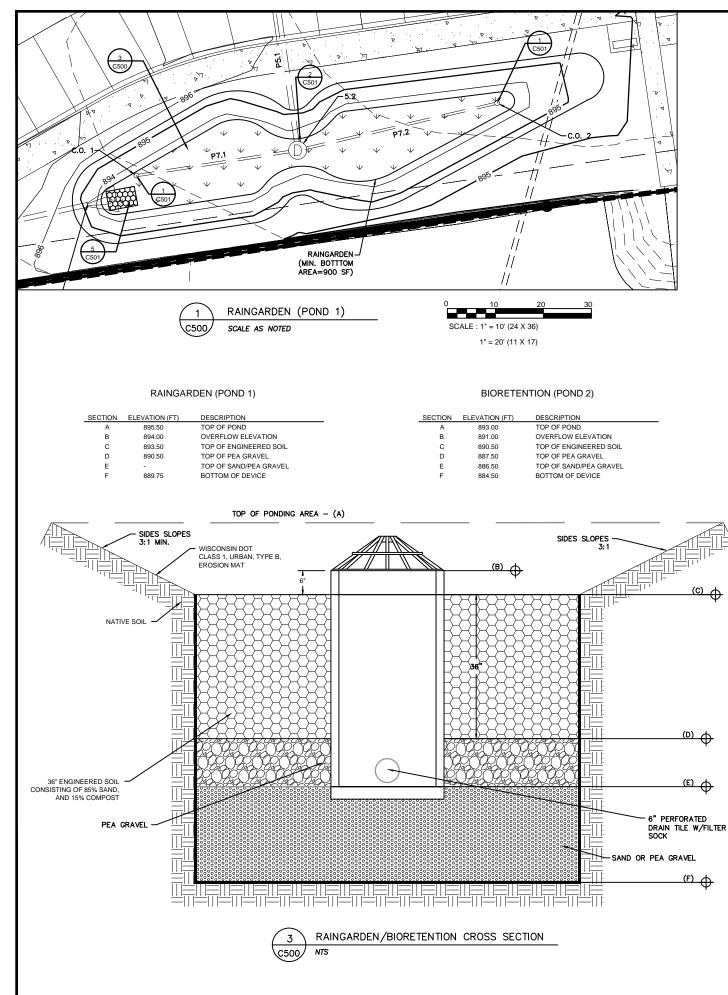


C:\Data\files\1138\Dwg\Design\Surface_Proposed.dwg | 4/16/2012 7:17:04 PM

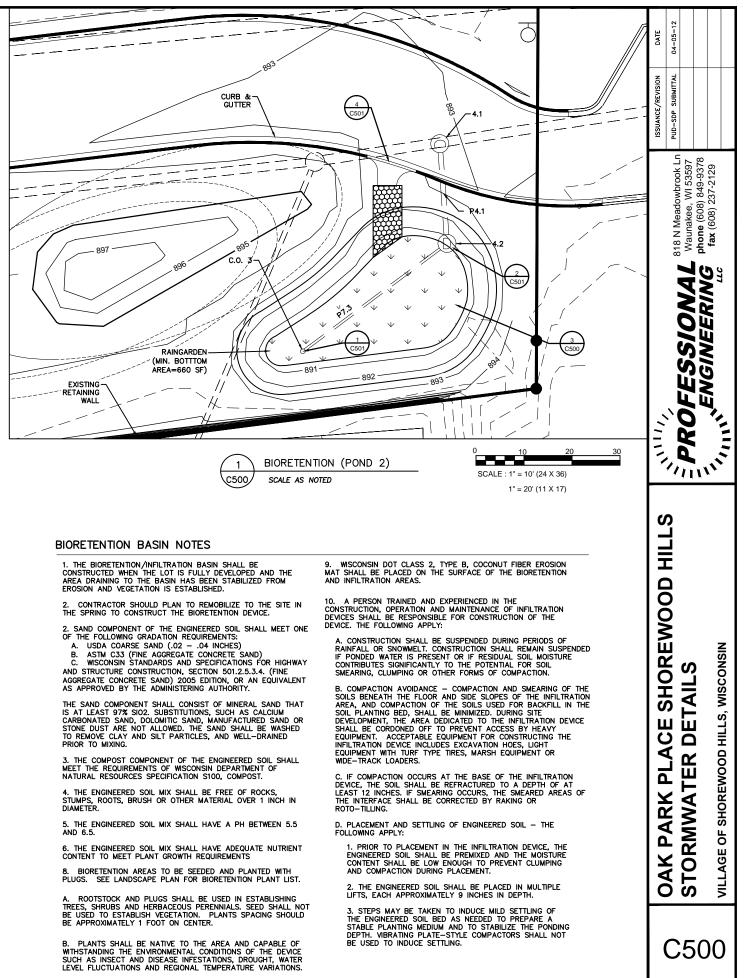


C:\Data\files\1138\Dwg\Design\Surface_Proposed.dwg | 4/16/2012 7:17:36 PM

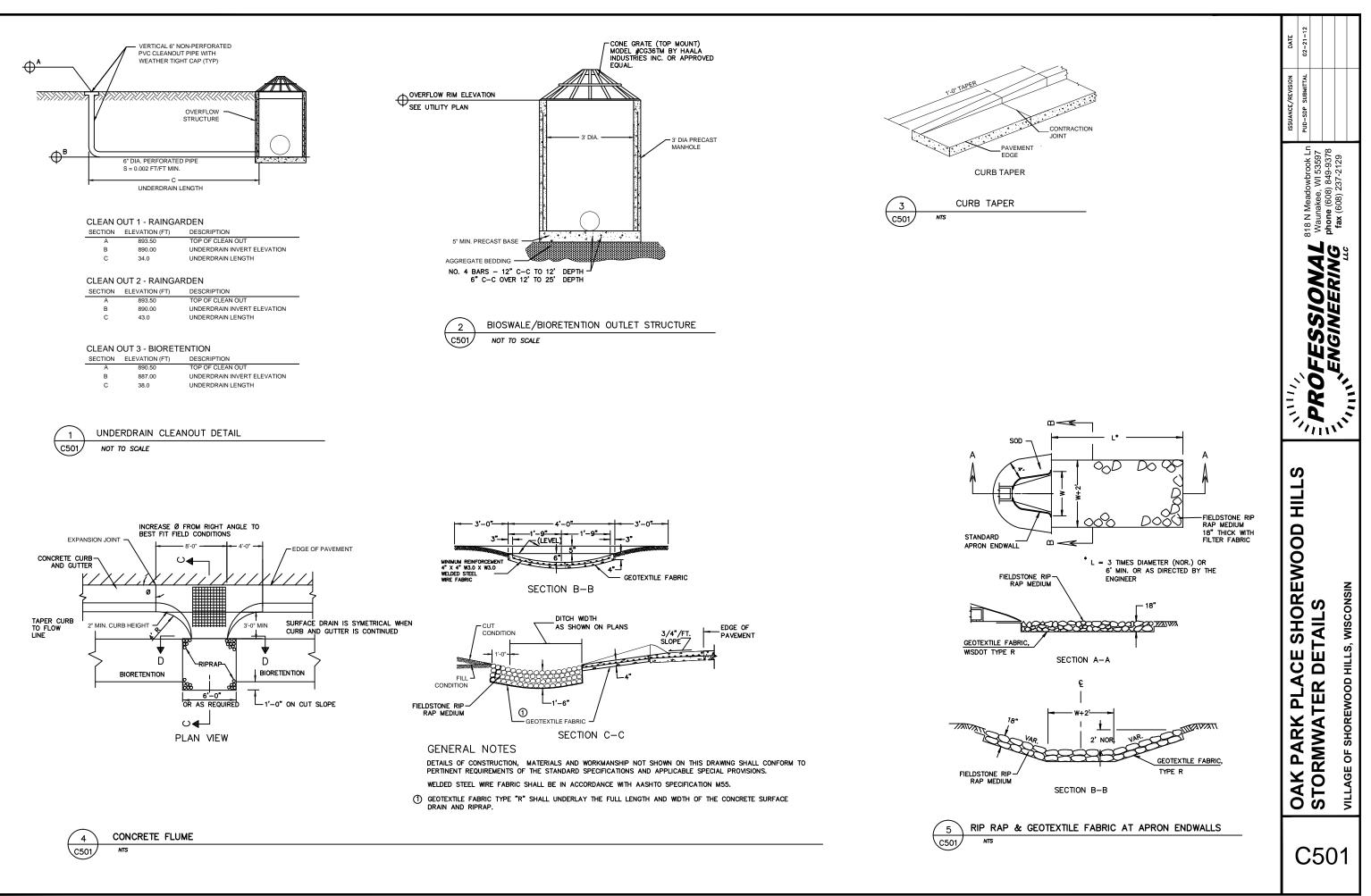
ORM INLET 12.42 <u> </u>	12
	DATE 04-05-12
DRAIN DRAIN ====================================	Ó
DRIVE	EVISION
SAN EX 24" RCP	SL SL
	ISSUANCE PUD-SDP
	SI NA
≤	k Ln 597 378 29
	dowbrook Ln 9, WI 53597 8) 849-9378 237-2129
	Леаdоw akee, W (608) 8 508) 23
	18 N Meadc Waunakee, Jhone (608) fax (608) 2
PLAN KEY	818 N Meadowbrook Ln Waunakee, WI 53597 phone (608) 849-9378 fax (608) 237-2129
\bigoplus connect to existing water main. Coordinate installation with madison water utility	41
1050' – 8" D.I. PUBLIC WATER MAIN PER CITY OF MADISON REQUIREMENTS	
3 65' - 8" D.I. WATER SERVICE WITH VALVE, VERIFY SIZE WITH ARCHITECT	
♦ 8" WATER VALVE	S S
S HYDRANT AND VALVE PER CITY OF MADISON REQUIREMENTS	Sis
6 6" SANITARY LATERAL 25 FT @ 2.0% MIN. SLOPE	
♂ 6" SANITARY LATERAL 13 FT @ 2.0% MIN. SLOPE	
CONNECT TO ROOF DRAINAGE SYSTEM	R
CONNECTION TO EXISTING MANHOLE TO BE INSTALLED WITH A CORED HOLE AND BOOT	E D E
	Think
1) REROUTE EXISTING MMSD SANITARY SEWER AROUND BUILDING AS SHOWN	
2 REROUTE EXISTING CITY OF MADISON STORM SEWER AS SHOWN	S
EXISTING 10' WIDE EASEMENT AGREEMENT FOR SANITARY AND STORM SEWER DOC. NO. 1582502 (DESCRIPTION HAS DISCREPANCIES, INTERPRETED LOCATION)	HILL
EXISTING PERMANENT EASEMENT FOR STORM SEWER CONNECTION DOC. NO. 3262263	DH
EXISTING EXCLUSIVE EASEMENT FOR PARKING DOC. NO. 1763388 5 INCLUDING A NON-EXCLUSIVE EASEMENT FOR INGRESS AND EGRESS OVER THE DRIVES AND PARKING OF THE PROPERTY	8
EXISTING EASEMENT AGREEMENT FOR SANITARY AND STORM SEWER PURPOSES DOC. NO. 1600014	SHOREW wisconsin
🏷 65' - 4" D.I. WATER SERVICE WITH VALVE, VERIFY SIZE WITH ARCHITECT	
NORTH TRANSFORMER	
9 GENERATOR	S »
PROPOSED 20' PUBLIC WATER MAIN EASEMENT - 10' OFFSET FROM CENTER LINE OF WATER MAIN	ULLS CE
2 SOUTH TRANSFORMER	
LEGEND	AK PARK PLACE SHORE FILITY PLAN AGE OF SHOREWOOD HILLS, WISCONSIN
ттт EX TELEPHONE	
SAN EX SANITARY SEWER	
— еее EX ELECTRIC	
w w EX WATER	
G G EX GAS UNDERGROUND	C 400
	C400

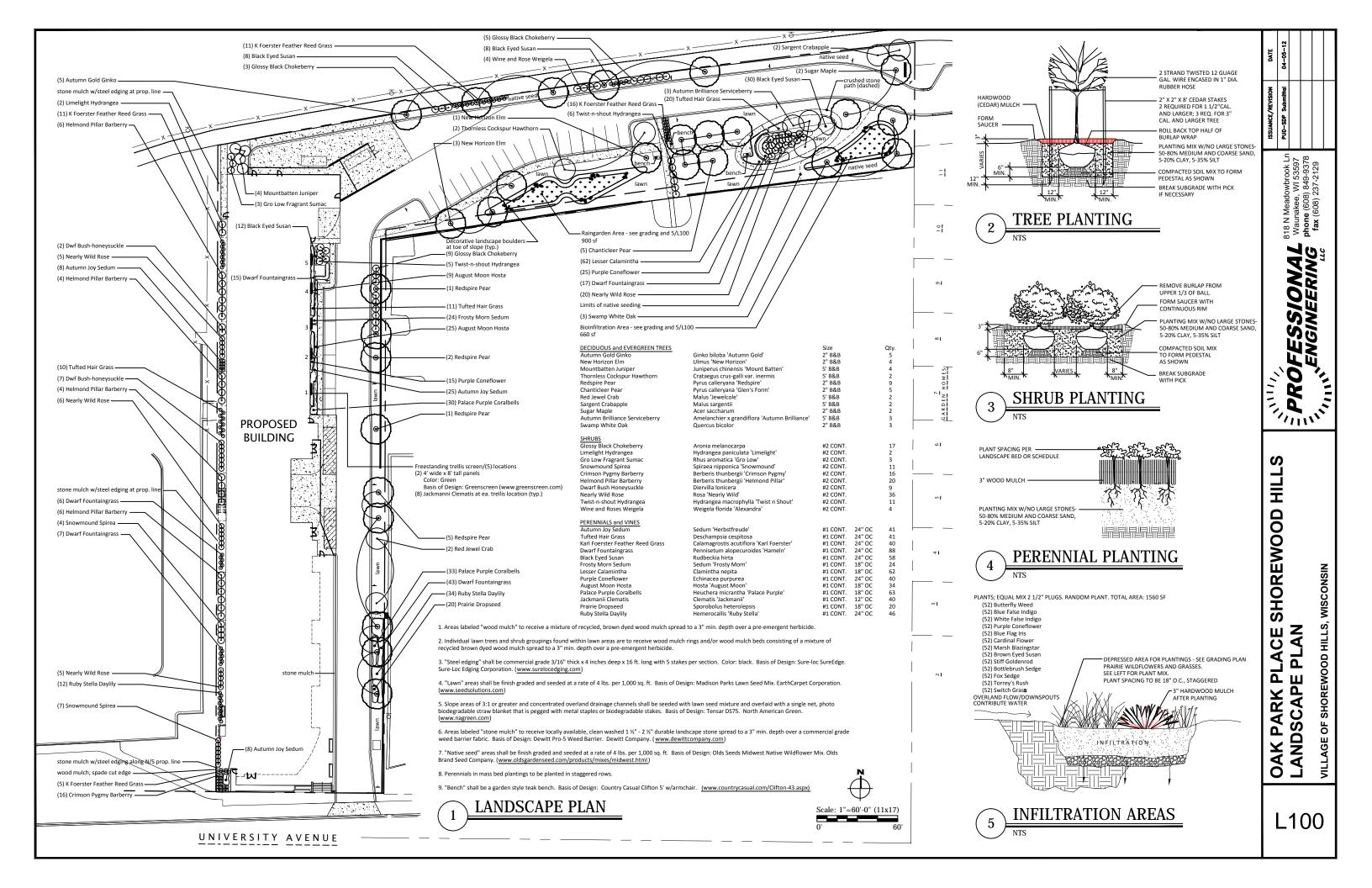


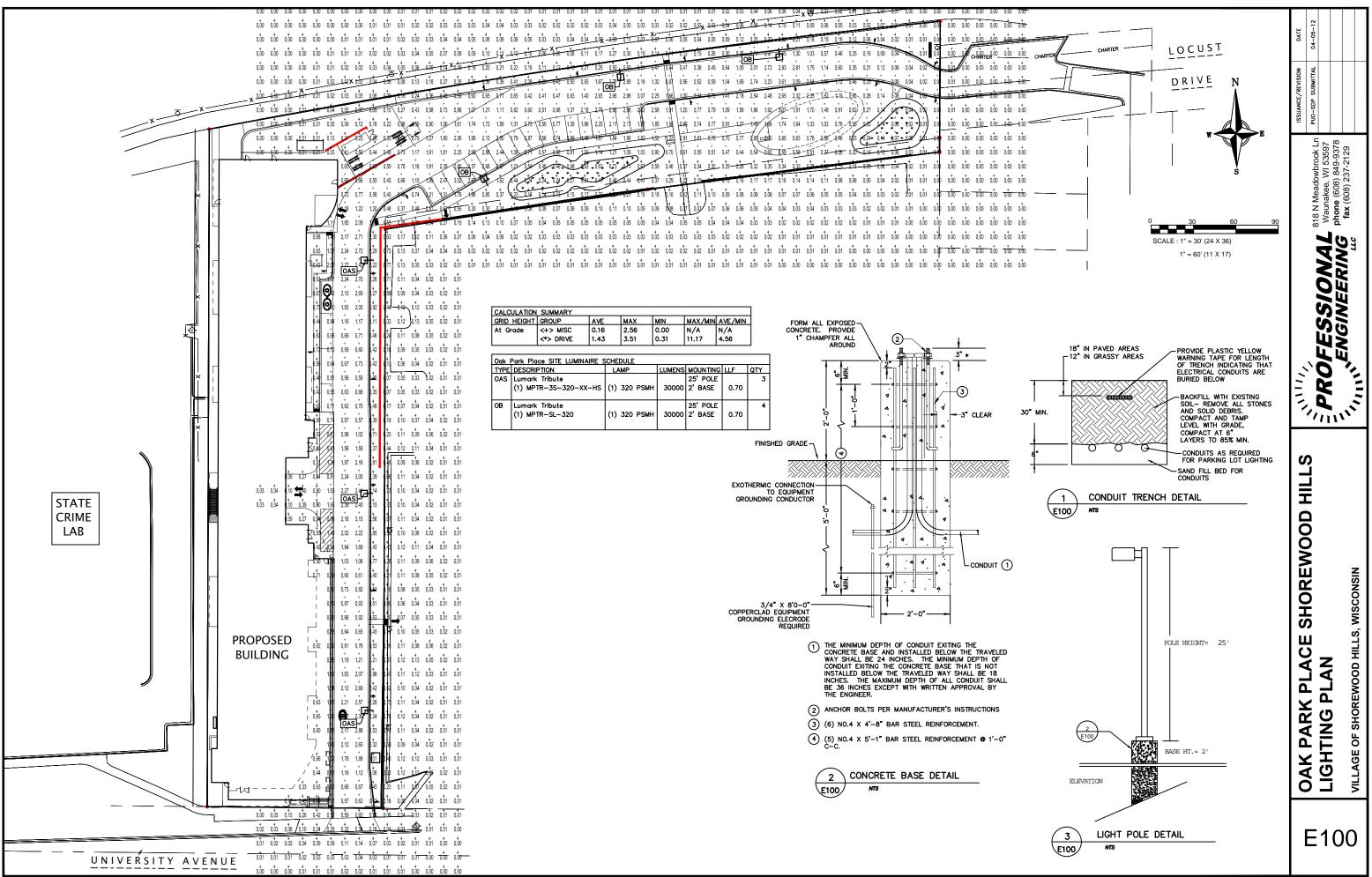
C:\Data\files\1138\Dwg\Design\Surface_Proposed.dwg | 4/16/2012 7:17:53 PM











C:\Data\files\1138\Dwg\Design\Lighting.dwg | 4/16/2012 7:18:34 PM