APPLICATION FOR URBAN DESIGN COMMISSION REVIEW AND APPROVAL

AGENDA ITEM #	•	
Project #		

DATE SUBMITTED: December 12, 2012 UDC MEETING DATE: December 18, 2012	Action Requested Informational Presentation Initial Approval and/or Recommendation Final Approval and/or Recommendation					
PROJECT ADDRESS: 619 Henry St., 625 Henry St., 145 Iota Court, 140 Iota Court						
ALDERMANIC DISTRICT: Bridget R. Maniaci- District #2						
OWNER/DEVELOPER (Partners and/or Principals)	ARCHITECT/DESIGNER/OR AGENT:					
Jeff Houden & Chris Houden	Knothe & Bruce Architects, LLC					
Madison, WI	7601 University Avenue, Suite 201					
	Middleton, Wisconsin 53562					
CONTACT PERSON: J. Randy Bruce/Knothe & Bruce Archit	tects, LLC					
Address: 7601 University Avenue, Suite 201						
Middleton, Wisconsin 53562						
Phone: 608-836-3690						
Fax: <u>608-836-6934</u>						
E-mail address: rbruce@knothebruce.com						
TYPE OF PROJECT: (See Section A For:) X Planned Unit Development (PUD) — General Development Plan (GDP) X Specific Implementation Plan (SIP) — Planned Community Development (PCD) — General Development Plan (GDP) — Specific Implementation Plan (SIP) — Planned Residential Development (PRD) — New Construction or Exterior Remodeling in an Urban Derequired as well as a fee) — School, Public Building or Space (Fee may be required) — New Construction or Addition to or Remodeling of a Reta 50,000 Sq.Ft. — Planned Commercial Site						
(See Section B for:) —— New Construction or Exterior Remodeling in C4 District (Fee required)					
(See Section C for:) R.P.S.M. Parking Variance (Fee required)						
(See Section D for:) — Comprehensive Design Review* (Fee required) — Street Graphics Variance* (Fee Required) — Other						
*Public Hearing Required (Submission Deadline 3 Weeks in Advance of Meeting Date)						

- . - .	
Zoning Request	2
Project Information	2
Applicant	2
Design Team	
Existing Conditions	
Building Conditions	
Project Description	
Conformance with Adopted Plans	
2006 Comprehensive Plan	
2012 Downtown Plan	
2012 Zoning Code Re-Write:	
Downtown Design Districts	6
Downtown District (Pending)	
Conditional Use Standards	7
PUD Standards	9
Bonus Height Justification	10
Zoning Text	13
Exhibit A: Legal Description	
Exhibit B: Deconstruction Photos	
Exhibit C: Existing Building Photos	
Exhibit D: Project Plan Set	

Zoning Request

Planned Unit Development: General Development Plan/Specific Implementation Plan

Project Information

Applicant

JCH Properties, LLC. 6417 Normandy Lane Madison, WI 53719

Phone: (608) 271-8864 Fax: (608) 277-9021

Chris Houden

chrish@selectpub.com

Design Team

Architect:

Knothe Bruce Architects 7601 University Avenue

Suite 201

Middleton, WI 53562

Phone: (608) 836-3690 Fax: (608) 836-6934

Randy Bruce

rbruce@knothebruce.com

Engineer:

Vierbicher & Associates 999 Fourier Drive Ste 201 Madison, WI 53717

Phone: (608) 826-0532 Fax: (608) 826-0530

Dave Glusick

dglu@vierbicher.com

Planner:

Vandewalle & Associates 120 East Lakeside Street Madison, WI 53715

Phone: (608) 255-3988 Fax: (608) 255-0814

Brian Munson

bmunson@vandewalle.com

Landscape Architect:

Ken Saiki Design 303 South Patterson

Suite One

Madison, WI 53703

Phone: (608) 251-3600 Fax: (608) 251-2330

Ken Saiki

ksaiki@ksd-la.com

Additional Team Members:

Schaeffer Consulting LLC. 282 alpine meadow cir

Madison, WI 53575

Phone: (608) 212-5869

Carol Schaeffer

carole@schaefferconsult.com

Michael Best & Friedrich

P O Box 1806

Madison, WI 53701-1806 Phone: (608) 283-2246 Fax: (608) 283-2275

Bill White

wfwhite@mbf-law.com

Existing Conditions

Addresses/PIN: 145 lota Court 0709-144-1004-1

625 North Henry Street 0709-144-1004-1 0709-144-1005-9 140 lota Court 0709-144-1002-5 148 Langdon Street 0709-144-1009-1 0709-144-1009-1

Aldermanic District: District 2

Alder Maniaci

Neighborhood Association: State-Langdon Neighborhood

Alder/Neighborhood Notification: July 24, 2012

Concept Design UDC Presentation: September 5, 2012

Pre-Application Conference: October 8, 2012
Legal Description: See Exhibit A

Lot Area: .91 Acres
Existing Land Use: Residential

Existing Zoning: Downtown Design Zone 4

R6 High Density Residential

Comp. Plan Designation: Langdon District (h)

Surrounding Uses: High Density Residential Development Schedule: 2013-2014 Construction

Building Conditions

A specialized outside consultant team is currently evaluating the existing buildings and will develop a report detailing the existing building conditions and recommendations for the restoration of 150 Langdon Street. This report will be forwarded to the City as soon as it is available.

Project Description

The Waterfront is an 79 unit infill redevelopment student housing project, located in the heart of the Langdon Street district. The primary building consists of a seven story residential project is design to blend the best of modern housing with the character and massing of the surrounding historic district. This project features underground parking for cars, bikes & mopeds, energy efficient & green building techniques, several levels of rooftop terraces, and a carefully designed street level massing and character.

As a part of the redevelopment proposal, the existing Cliff Dwellers building at 140 lota Court will be renovated. The front façade is revised with a clear contemporary architecture and a well-defined building entry an to make the building more attractive. The existing though-the-wall air conditioning sleeves will be removed and replaced with a concealed system. The rear façade is renovated as well with the recessed horizontal strips of balconies replaced with a lighter glass

façade and French balconies. Reinvestment in the building interiors will include all new floor and wall finishes, lighting, cabinetry and counter tops.

As part of the redevelopment proposal, the building at 150 Langdon will be renovated. We have engaged a historic architectural consultant to provide a more detailed description of the building condition and proposed renovations. Generally, it is planned that the exterior facades will be cleaned, masonry tuck-pointed, windows repaired or replaced, original building entries and or window openings re-installed and if possible, fire escapes removed. Interior renovations will include new floor and wall finishes, replacement of inappropriate doors, casing and trim, and restoration of the entry and entry stairway. The mechanical systems will be evaluated and restored as needed.

The streetscape and landscaping plan creates significant improvements to the fire access for this and adjoining properties while formalizing and enhancing the Mid-Block Langdon Street Walkway.

Additional Design Components:

\$30,000,000-35,000,000 of new tax base

79 units (~280-285 bedrooms)

Infill development removes existing surface parking lot

Architecture responds and compliments surrounding neighborhood

Four to five Story building mass at street level broken into multiple building forms to match the scale, mass, rhythm, and setback of adjoining buildings

Complimentary design, materials, colors

Individual unit entrances where feasible

Units vary from one bedroom to six bedroom configurations offering a wide variety of living arrangements

Significant step backs from Henry Street, lota Court, and Langdon alley for upper levels placing the higher levels in a mid-block configuration

Rooftop terraces offer outdoor community gathering places for residents on multiple levels

Enhanced Security

Building features internal and external security systems Additional site lighting improves surrounding properties.

Creation of fire access lane serving adjoining properties Extension & Improvement of the mid-block informal walkway

Integration & Preservation of Existing Buildings

Restoration of 150 Langdon Street

Exterior and interior remodel and upgrade of Cliff Dwellers building

No viewshed impacts

Significant energy efficiency upgrades

Sustainable design opportunities

Green roof systems for stormwater filtration/pre-treatment

Upgrades to lota Court and Henry Street streetscapes

Langdon Street pedestrian scale lighting

Widened sidewalks, benches, bike racks, enhanced terrace treatments & landscaping Permeable pavement & filtration opportunities

Transit/Alternative Transportation Supportive
Integrated Bike Parking/Storage
Moped Parking in building
Community car/shared car parking stall for building residents

Conformance with Adopted Plans

2006 Comprehensive Plan

Designation: Langdon District (h)
Density: 16-60+ du/acre
Height: 2-8 stories

Analysis:

Overall the Comprehensive Plan calls for the creation of greater densities for select locations (Objective 75), an increase in Student Housing located within walking distance of campus (Objective 76, Policy 4), and allow housing rehabilitation and redevelopment to respond to changes in the housing market (Objective 76, Policy 6). It also supports the exploration and creation of City programs to rehabilitate historic downtown residential properties (Objective 75, Policy 7).

The Comprehensive Plan Langdon District calls for a range of multi-family types and densities; as further defined in adopted neighborhood or special area plans. The designation also calls for historic preservation areas in strategic locations; as further defined in adopted neighborhood or special area plans.

Desirable Downtown Characteristics (excerpt)

- Very high quality urban architecture, site design and urban design.
- All development should comply with the Comprehensive Plan, City adopted detailed neighborhood development plans, special area plans and urban design guidelines for the Downtown area and its sub districts.
- Buildings should be spaced close together and placed close to the street.
- Stepbacks are recommended when needed to provide additional space between the upper floors of taller buildings to prevent a "walled in" look, or to maintain adequate access to sunlight along public sidewalks.
- Very high quality pedestrian, bicycle and streetscape amenities.
- Very high quality public open spaces, including smaller squares and plazas maintained on private property.
- Emphasis on historic preservation and neighborhood conservation as defined in City adopted neighborhood, special area, and other special plans, such as historic preservation plans, and/or City zoning regulations and historic and urban design guidelines.
- Emphasis on multi modal travel, especially for pedestrians, bicyclists and transit users.
- Should be developed using Transit Oriented Development standards.
- On street, structured and underground parking encouraged.

2012 Downtown Plan

Designation: Langdon Neighborhood

Bonus Height Zone E (5+2)

Analysis:

The overall Downtown Plan calls for projects that enhance the economic value of downtown, provide a range of transit supporting densities, and preserve and enhance viewsheds & historic neighborhoods while maintaining a quality urban environment.

The Langdon Neighborhood is identified as a traditionally student-oriented section of the downtown featuring a range of housing densities and formats. The majority of the neighborhood is also part of the Langdon Street National Register Historic District with many contributing buildings and several local landmarks. While this is one of the most densely developed areas of the city there are selected sites that can accommodate additional higher-density residential redevelopment while preserving the historic and architectural heritage of the area.

The property is located within the area designated as Height Bonus Area E. This designation allows for the potential addition of two floors of bonus height for projects that exhibit unique circumstances and supply exceptional design.

The property is also adjacent to the Langdon Mid-Block Path, an informal pedestrian path through the neighborhood. The plan encourages that this path be formalized as a public pathway with a coordinated design that will make it safer and more attractive.

2012 Zoning Code Re-Write:

Downtown Design Districts

Designation: Zone 4
Height: 5 Stories
Floor Area Ratio: 3.0 Max

Yard Requirements:

Front Yard: 12' Minimum

Side Yard: 12' Minimum on one side, 10' for balance

Rear Yard: 20' Minimum

Analysis: The Downtown Design Zone 4, while technically still in place, has

largely been replaced by the Downtown Plan and the adopted gap language removing the height and floor area maximums. The yard requirements are met for the project, as shown on the

proposed plans.

Downtown District (Pending)

Designation: Downtown Residential 2 (DR-2)

Bonus Height Zone E (5+2)

Analysis:

General Requirements

Parking: Parking is located under the building, including 65 vehicle stalls,

24 exterior bicycle stalls, 229 interior bicycle parking stalls, 31

moped stalls, and one community car designated stall.

Entrances: The primary building entrance fronts onto Henry Street, with

individual unit entrances for some of the first floor units located

along lota Court and the Langdon "alley".

Façade Articulation: The façade features a variety of materials, stepbacks, breaks and

height variations.

Height: Ground Floor Height: 9.0'

Upper Floor Heights: 9.0'

Articulation: Ground Floor and upper floors exceed 15% window openings.

(30% Average)

Materials: Brick & Stone predominate material for floors 1-5

Metal panels used for floor 6-7

Yard Requirements: Met

Lot Coverage: 59%

Useable Open Space:

625 North Henry 11,052 square feet

150 Langdon none

140 lota Court 1,126 square feet

Residential Point System: 2.13 average point value

Conditional Use Standards

1. That the establishment, maintenance or operation of the conditional use will not be detrimental to or endanger the public health, safety, or general welfare. (Am. by Ord. 13,232, 2-11-03)

The project strives to improve the public heath, safety, and general welfare through supplying modern, energy efficient apartments that meet market demand; while improving the overall environment with enhanced landscaping, lighting, security. Implementation of the project will directly benefit adjoining properties through the creation of a fire access lane serving several adjoining sites.

2. That the City be able to provide municipal services to the property where the conditional use is proposed, given due consideration of the cost of providing such services. (Cr. by Ord. 13,012, 2-26-02)

The site is currently fully served with municipal services and implementation of the project will create opportunities for greater efficiency through public streetscape and access enhancements.

3. That the uses, values and enjoyment of other property in the neighborhood for purposes already established shall be in no foreseeable manner substantially impaired or diminished by the establishment, maintenance or operation of the conditional use.

The proposed high density residential use is compatible with the adjoining medium to high density residential buildings.

4. That the establishment of the conditional use will not impede the normal and orderly development and improvement of the surrounding property for uses permitted in the district.

The proposed project will improve access to adjoining properties and will not impede their on-going use or future redevelopment.

5. That adequate utilities, access roads, drainage, parking supply, internal circulation improvements, including but not limited to vehicular, pedestrian, bicycle, public transit and other necessary site improvements have been or are being provided.

The project is well served by municipal utilities and roads and will enhance the pedestrian and vehicular circulation on site.

6. That measures, which may include transportation demand management (TDM) and participation in a transportation management association have been or will be taken to provide adequate ingress and egress, including all off-site improvements, so designed as to minimize traffic congestion and to ensure public safety and adequate traffic flow, both onsite and on the public streets. (Am. by Ord. 13,422, 10-24-03)

The project includes accommodations for vehicular and bicycle access to the site and will encourage transit alternatives through the use of a community car and proximity to existing transit.

7. That the conditional use shall conform to all applicable regulations of the district in which it is located.

The project is being submitted as a PUD; however it meets the standards of Downtown Residential District 2 (DR-2).

8. That when applying the above standards to an application by a community living arrangement the City Plan Commission shall:

Not applicable.

- 9. That when applying the above standards to any new construction of a building or an addition to an existing building the City Plan Commission:
- a. Shall bear in mind the statement of purpose for the zoning district such that the proposed building or addition at its location does not defeat the purposes and objective of the zoning district, and
- b. May require the applicant to submit plans to the Urban Design Commission for comments and recommendations, and
 - c. May consider the use of the proposed building as it relates to the City's Land Use Plan.

The proposed project is consistent with the residential nature of the underlying zoning and City Land Use Plan.

PUD Standards

- 1. Character And Intensity Of Land Use. In a planned unit development district the uses and their intensity, appearance and arrangement shall be of a visual and operational character which:
 - a. Are compatible with the physical nature of the site or area.

The design and configuration of the project is compatible architecturally and physically with the surrounding area. The overall design approach has been developed to create a building the respects the historic nature of the neighborhood and matches the massing guidelines called for in the Downtown Plan.

b. Would produce an attractive environment of sustained aesthetic desirability, economic stability and functional practicality compatible with the general development plan.

The project's use of compatible architecture and durable materials results in a redevelopment project that fits the neighborhood aesthetic while stabilizing and enhancing the tax base and offering students a full range of housing choices and amenities.

c. Would not adversely affect the anticipated provision for school or other municipal service unless jointly resolved.

The project will create positive tax base growth in support of school and municipal services and will have comparable impacts to the existing development pattern.

d. Would not create a traffic or parking demand incompatible with the existing or proposed facilities to serve it unless jointly resolved. A traffic demand management plan and participation in a transportation management association may provide a basis for addressing traffic and parking demand concerns. (Am. by Ord. 13,422, 10-24-03)

The project encourages multi-modal transportation by creating transit supportive density with ample bike and moped parking. The project also includes a parking stall designated for a community car.

2. Economic Impact. Planned unit development district shall not adversely affect the economic prosperity of the City or the area of the City where the planned unit development is proposed, including the cost of providing municipal services. (Am. by Ord. 12,415, 7-23-99; Am. by Ord. 13,012, 2-26-02)

The proposed project will generate approximately \$30-35,000,000 of additional tax base for the area while implementing the goals of the Comprehensive and Downtown Plans.

3. Preservation And Maintenance Of Open Space. In a planned unit development district adequate provision for the improvement and continuing preservation and maintenance of attractive open space shall be made.

The project includes rooftop terraces for project residents and implements the Mid-Block Langdon Walkway, per the Downtown Plan.

4. Implementation Schedule. A planned unit development district shall include suitable assurances that each phase could be completed in a manner which would not result in an adverse effect upon the community as a result of termination at that point.

The project will be implemented as one phase with commencement in 2013 and completion in 2015.

Bonus Height Justification

The project includes a request for two additional floors of residential uses, consistent with the designation of the site within the Height Bonus Area F. In addition to meeting the Conditional Use and PUD Standards, as stated above, the project exhibits exceptional design in the following components:

- 1) Compatibility with the existing or planned (if the recommendations in the Downtown Plan call for changes) character of the surrounding area, including but not limited to the scale, mass, rhythm, and setbacks of buildings and relationships to street frontages and public spaces.
- 2) A demonstrated higher quality building than could be achieved without the bonus stories, including bonus stories that enhance the near and long views cited above.

Architectural

The design of the building has been developed to compliment the surrounding area through the creation of compatible architecture broken into several smaller scale masses through use of setbacks, materials, and style changes. It reflects the existing setbacks along Henry Street and slightly increases the setbacks along lota Court.

Additional Architectural Components:

- Four to five Story building mass at street level broken into multiple building forms match the scale, mass, rhythm, and setback of adjoining buildings
- Complimentary design, materials, colors
- Individual unit entrances where feasible
- Units vary from one bedroom to six bedroom configurations offering a wide variety of living arrangements
- Significant step backs from Henry Street, lota Court, and Langdon alley for upper levels placing the higher levels in a mid-block configuration
- Rooftop terraces offer outdoor community gathering places for residents on multiple levels
- Infill development removes existing surface parking lot
- No viewshed impacts

Site Design

The project proposes a new streetscape along Henry Street and lota Court featuring pedestrian scale lighting, pervious pavement, benches, and urban landscape treatments. It also creates a new corridor for pedestrian and fire access along the Langdon "alleyway" to the east of the site. This new corridor will function as enhanced access and an extension of the Langdon Area Mid-Block path.

Additional Site Design Components:

- Langdon Street pedestrian scale lighting
- Widened sidewalks, benches, bike racks, enhanced terrace treatments & landscaping
- Permeable pavement & filtration opportunities
- Coordinated site plan improvements along several street frontages that were previously disconnected to address existing site maintenance (snow removal, cleaning) and safety issues

Vandewalle & Associates 10

to

Additional Enhancements

The project design also features a series of enhancements targeted at the overall livability and quality of the built environment within and adjacent to the project.

Enhanced Security
 Building features internal and external security systems
 Additional site lighting improves surrounding properties.

- Transit/Alternative Transportation Supportive
 Integrated Bike Parking/Storage
 Moped Parking in building
 Community car/shared car parking stall for building residents
- Significant energy efficiency upgrades
 Sustainable design opportunities
 Green roof systems for stormwater filtration/pre-treatment
- 3) Ensure that the scale, massing and design of new buildings compliment and positively contribute to the setting of any landmark buildings within or adjacent to the project and create a pleasing visual relationship with them.

The project strives to create a building that fits into the surroundings with compatible architecture and site features. The greater project will also include the exterior restoration of the 150 Langdon Street building, a building noted as contributing to the district, and an exterior restoration to the Cliff Dwellers building, a building noted as non-contributing.

Integration & Preservation of Existing Buildings
 Restoration of 150 Langdon Street
 Exterior and exterior remodel and upgrade of Cliff Dwellers building

Zoning Text

Floor Area Ratio: As shown on approved plans.

Permitted Uses:

625 N Henry 79 Apartment Units

Leasing/Maintenance Office

150 Langdon13 Apartment Units140 Iota Court37 Apartment Units

Height As shown on approved plans.

Yard Requirements: Yard areas will be provided as shown on approved plans.

Landscaping: Site landscaping areas will be provided as shown on approved

plans.

Accessory Off-Street Parking & Loading: Accessory off-street parking and loading will be

provided as shown on approved plans.

Lighting: Site lighting will be provided as shown on approved plans.

Signage: Signage for the project shall be limited to the maximum

permitted in the R6 zoning district for the residential uses and as per the in the C2 zoning district for the commercial uses and as approved by the Urban Design Commission and

Zoning Administrator.

Alterations and Revisions: No alterations or revisions of this planned unit development

shall be permitted unless approved by the City Plan

Commission, however, the Zoning Administrator may issue permits for minor alterations or additions which are approved

by the Director of Planning and Development and the

alderperson of the district and are compatible with the concept

approved by the City Plan Commission.

General Project Components

<u>Community Car</u> One parking stall within the building will be designated for use

by a shared "community car".

Exhibit A: Legal Description

Lot Four (4), Hanks' Replat of Lots 1 and 2 and the Southwest 82 feet of Lots 3, 4 and 5, Block Sixty (60), in the City of Madison, Dane County, Wisconsin. The Northeast 5 feet of Lots Five (5) and Six (6), EXCEPT the Southeast 8 feet thereof of said Hanks' Replat of Lots 1 and 2 and the Southwest 82 feet of Lots 3, 4 and 5, Block Sixty (60), in the City of Madison, Dane County, Wisconsin. (145 lota Court, Tax Parcel No. 251/0709-144-1003-3).

TOGETHER WITH Lot Seven (7), and the Southeast 8 feet of Lot Six (6), Hanks' Replat of Lots 1 and 2 and the Southwest 82 feet of Lots 3, 4 and 5, Block Sixty (60), in the City of Madison, Dane County, Wisconsin. (619 N. Henry Street, Tax Parcel No. 251/0709-144-1005-9).

TOGETHER WITH Lots Five (5) and Six (6), EXCEPTING THEREFROM the Northeast 5 feet thereof and the Southeast 8 feet of Lot Six (6), Hanks' Replat of Lots 1 and 2 and the Southwest 82 feet of Lots 3, 4 and 5, Block Sixty (60), in the City of Madison, Dane County, Wisconsin. (625 N Henry Street, Tax Parcel No. 251/0709-144-1004-1).

TOGETHER WITH Part of Lot Six (6), Block Sixty (60), Original Plat of the City of Madison, in the City of Madison, Dane County, Wisconsin, described as follows: Beginning at a point on the Southwest line of said lot and distant thereon 310 feet Northwest from the most southerly corner of said lot; thence Northeast parallel with the Southeast line of said lot, 60 feet; thence Northwest parallel with the Southwest line of said lot to low water mark of Lake Mendota; thence Southwesterly along said lot water mark to the Southwest line of said lot; thence Southeast along the said Southwest line to the point of beginning.

TOGETHER WITH Lot Ten (10), Hanks' Replat of Lots 1 and 2 and the Southwest 82 feet of Lots 3, 4 and 5, Block Sixty (60), in the City of Madison, Dane County, Wisconsin. (140 lota Court, Tax Parcel No. 251/0709-144-1002-5).

TOGETHER WITH part of Lot Six (6) Block Sixty (60), Original Plat, City of Madison, Dane County, Wisconsin described as follows: Commencing at a point on the Southwest line of said Lot 6, which is 232 feet Northwesterly of South corner of said Lot 6; thence Northeasterly on a line parallel to Langdon Street a distance of 50 feet; thence Southeasterly on a line parallel to Northeast line of said Lot 6 a distance of 32 feet; thence Northeasterly to a point which is6 ½ feet Southwest of the Northeast line of said Lot 6; thence Northwesterly along a line parallel to the lot line between Lots 6 and 7, 110 feet; thence Southwesterly parallel to Langdon Street to the Southwest line of said Lot 6; thence Southeasterly along said Southwest line 78 feet to the point of beginning.

TOGETHER WITH right of way and easement as contained in instrument recorded December 11, 1924, in Volume 65 of Misc., Page 160, as Document No. 441969. (148 Langdon Street, Tax Parcel No. 251/0709-144-1010-8).

TOGETHER WITH the Northwest 100 feet of the Southeast 232 feet of the Southwest 50 feet of Lot Six (6), Block Sixty (60), Original Plat of the City of Madison, in the City of Madison, Dane County, Wisconsin.

The Waterfront Letter of Intent

December 12, 2012

TOGETHER WITH a non-exclusive right-of-way as set forth in Agreement recorded December 11, 1924, in Volume 65 of Misc., Page 160, as Document No. 441969. (150 Langdon Street, Tax Parcel No. 251/0709-144-1009-1).

Exhibit B: Deconstruction Photos









































IOTA COURT PROJECT **E**XISTING **C**ONDITIONS MADISON, WISCONSIN



























257-RENT (7369)

IOTA COURT PROJECT **E**XISTING **C**ONDITIONS

MADISON, WISCONSIN

































Exhibit C: Existing Building Photos 150 Langdon Street 140 lota Court



NORTHWEST ELEVATION



SOUTHEAST ELEVATION



SOUTHEAST ELEVATION





COMMON STAIR



TYPICAL CORRIDOR

TYPICAL UNIT KITCHEN



TYPICAL UNIT LIVING







NORTHWEST ELEVATION

SOUTHEAST ELEVATION

140 Iota Court






TYPICAL CORRIDOR



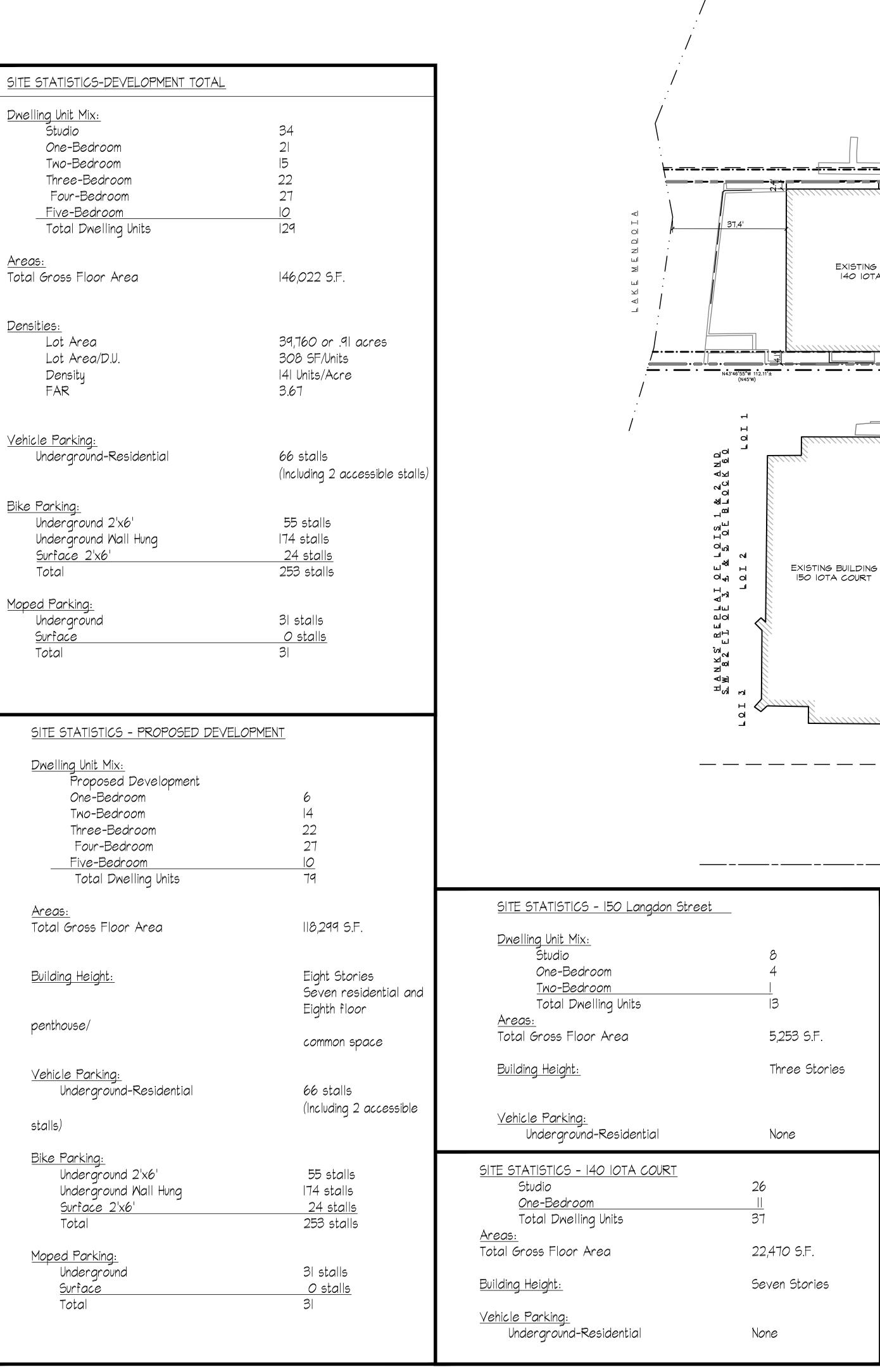
TYPICAL UNIT KITCHEN

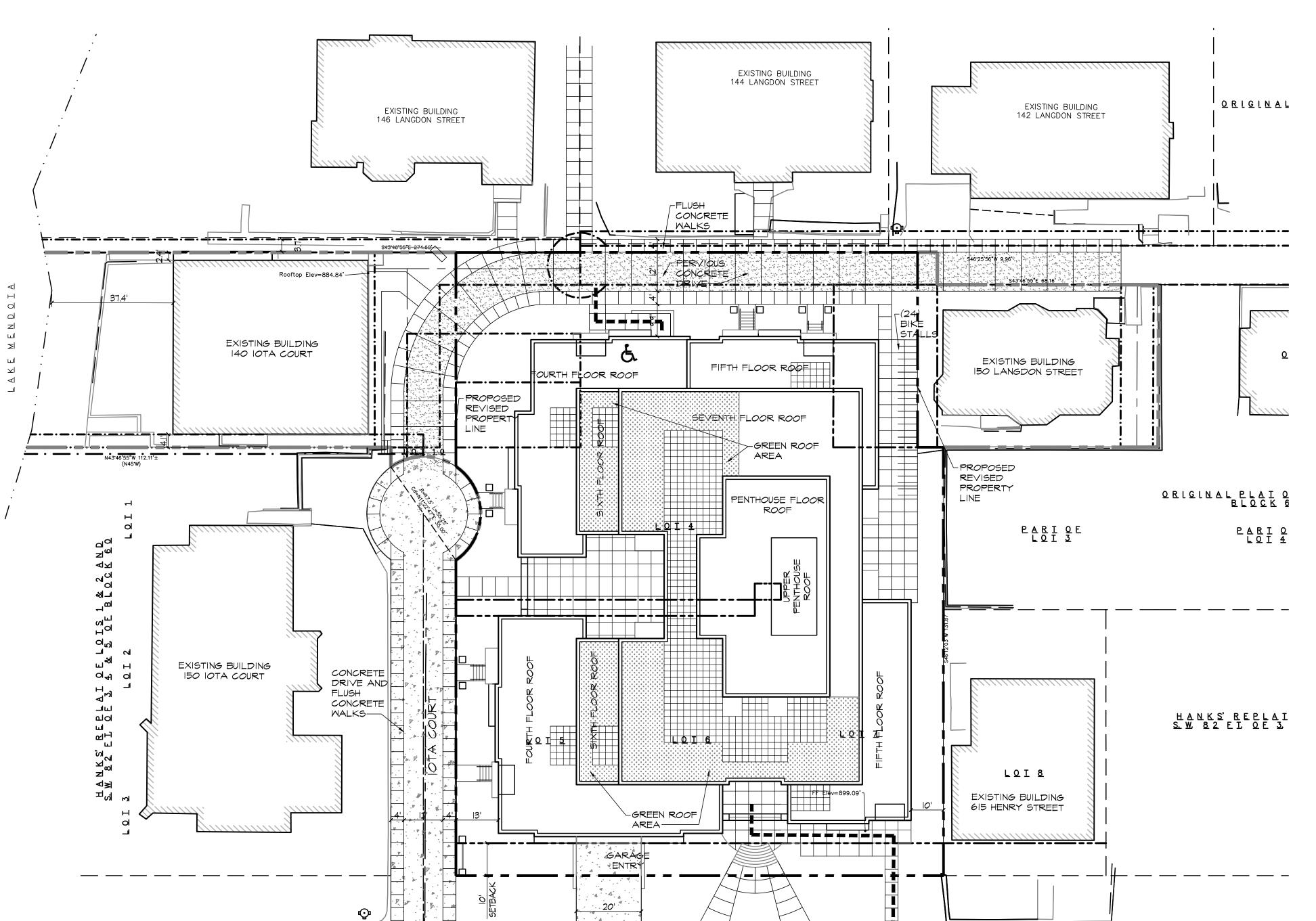
TYPICAL UNIT BATH



TYPICAL UNIT

Exhibit D: Project Plan Set
635 North Henry
150 Langdon Street
140 lota Court





.. 4.

A SITE PLAN

HENRY STREET

0 10 20

NEW DRIVE-WAY

STANDARDS-

APPROACH PER CITY

KNOTHE SBRUCE

7601 University Avenue Suite 201 Middleton, Wisconsin 53562 608-836-3690 Fax 836-6934

Consultant

Note

- I. A SIDE WALK WITH A PITCH GREATER THAN 1:20 IS A RAMP. THE MAXIMUM PITCH OF ANY RAMP OR WALK SHALL BE 1:12. RAMPS OVERCOMING MORE THAN 6" CHANGE IN ELEVATION TO HAVE HANDRAILS ON BOTH SIDES.
- 2. ALL DRIVEWAYS, CURB ADJACENT TO DRIVEWAYS, AND SIDEWALK CONSTRUCTION WITHIN THE PUBLIC RIGHT-OF-WAY, SHALL BE COMPLETED IN ACCORDANCE WITH CITY OF MADISON STANDARD SPECIFICATIONS FOR PUBLIC WORKS CONSTRUCTION BY A CONTRACTOR CURRENTLY LICENSED BY THE CITY
- 3. ALL TRASH AND RECYCLING TO BE COLLECTED IN TRASH ROOM IN THE BUILDING.
- SEE SITE GRADING AND UTILITY PLANS FOR ADDITIONAL INFORMATION.
- BIKE STALLS TO BE IN ACCORDANCE TO MADISON GENERAL ORDINANCE 28.11, (SEE SUBSECTIONS (3)(e) AND (3)(h)2d.) - SEE A-1.PI FOR BIKE RACK INFORMATION
- 6. EXTERIOR STAIRS TO HAVE SINGLE ALUMINUM HANDRAILS EACH SIDE $\mid \frac{1}{2} \mid \text{DIA}.$
- POWDER COAT FINISH COLOR TBD - RETURN ENDS TO GRADE W/ FLOOR FLANGE
- SEE DETAIL II/A-3.II FOR TYP. RAILING EXTENSIONS AT TOP AND BOTTOM
- 7. ALL CITY SIDEWALK, CURB, AND GUTTER WHICH IS DAMAGED DURING CONSTRUCTION OR THAT THE CITY ENGINEER DETERMINES TO BE NECESSARY

SHALL BE REPLACED.

8. ANY DAMAGE TO STREET PAVEMENT WILL REQUIRE RESTORATION IN ACCORDANCE WITH THE CITY'S PATCHING CRITERIA.

Revisions

Land Use Application - October 17, 2012 UDC Submittal - October 31, 2012 UDC Submittal - December 12, 2012

Project Title
Houden - lota Court

625 N. Henry St. Drawing Title

Overall Site Plan

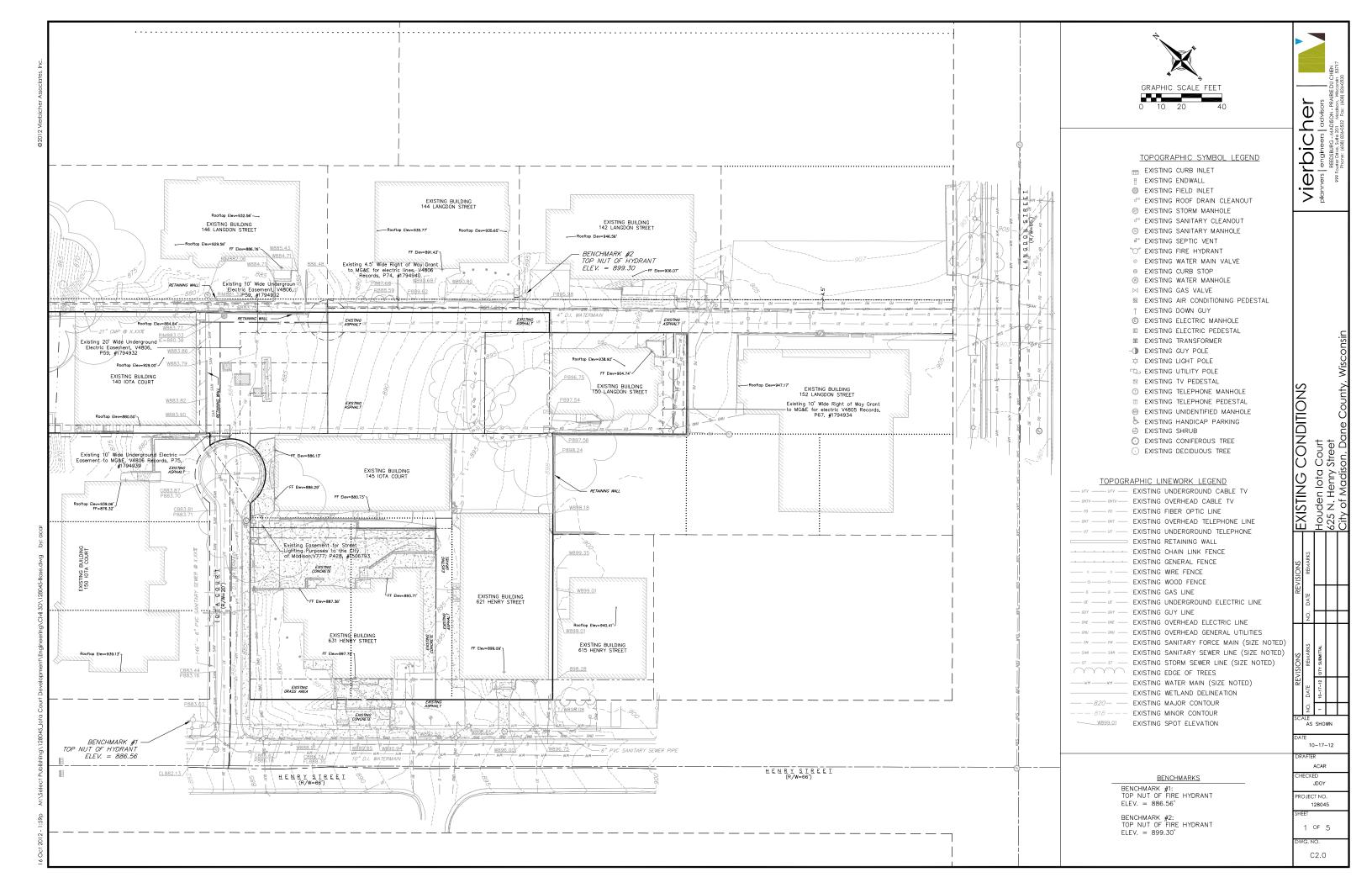
0804

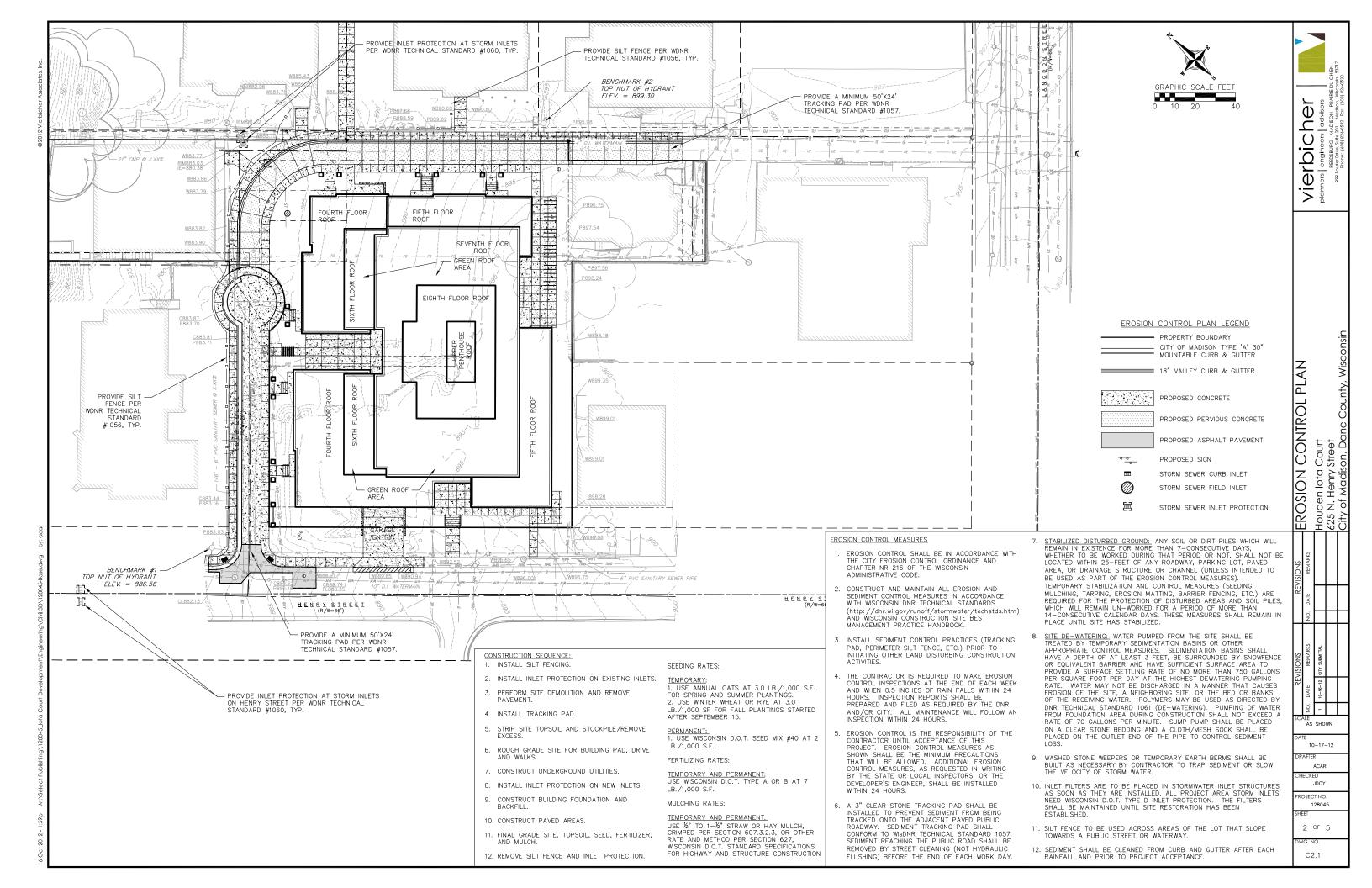
Project No.

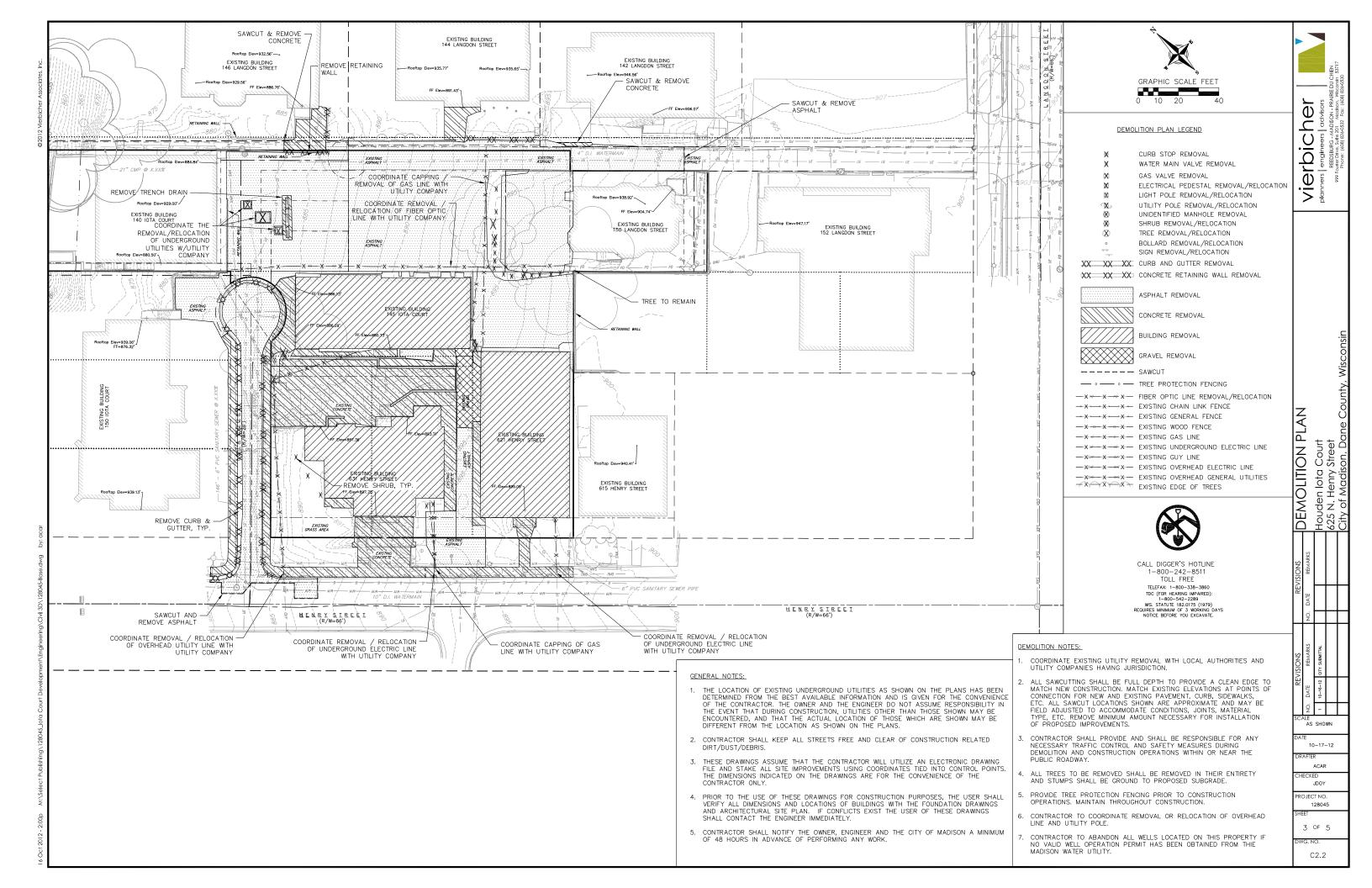
C-1.0

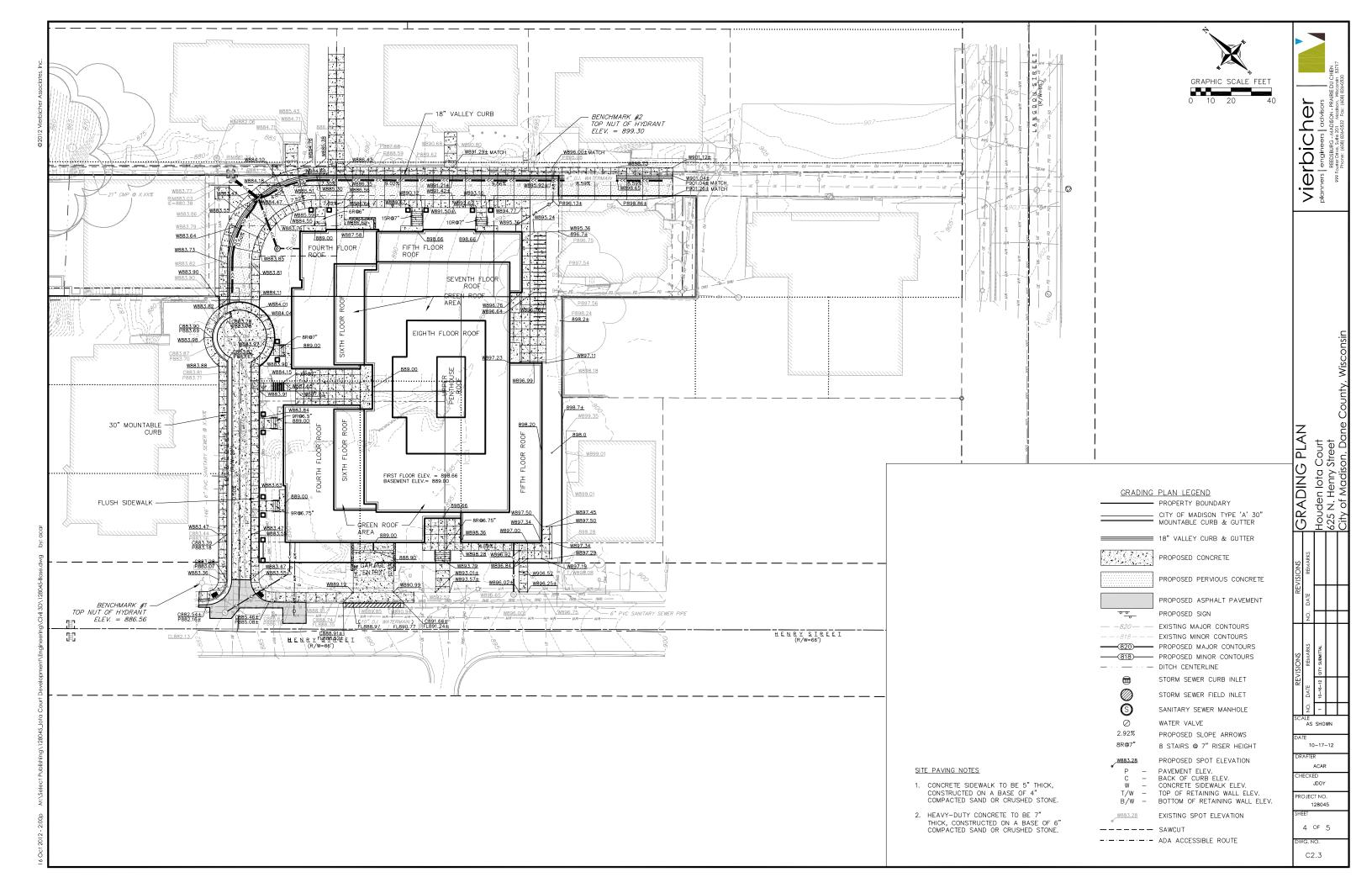
Drawing No.

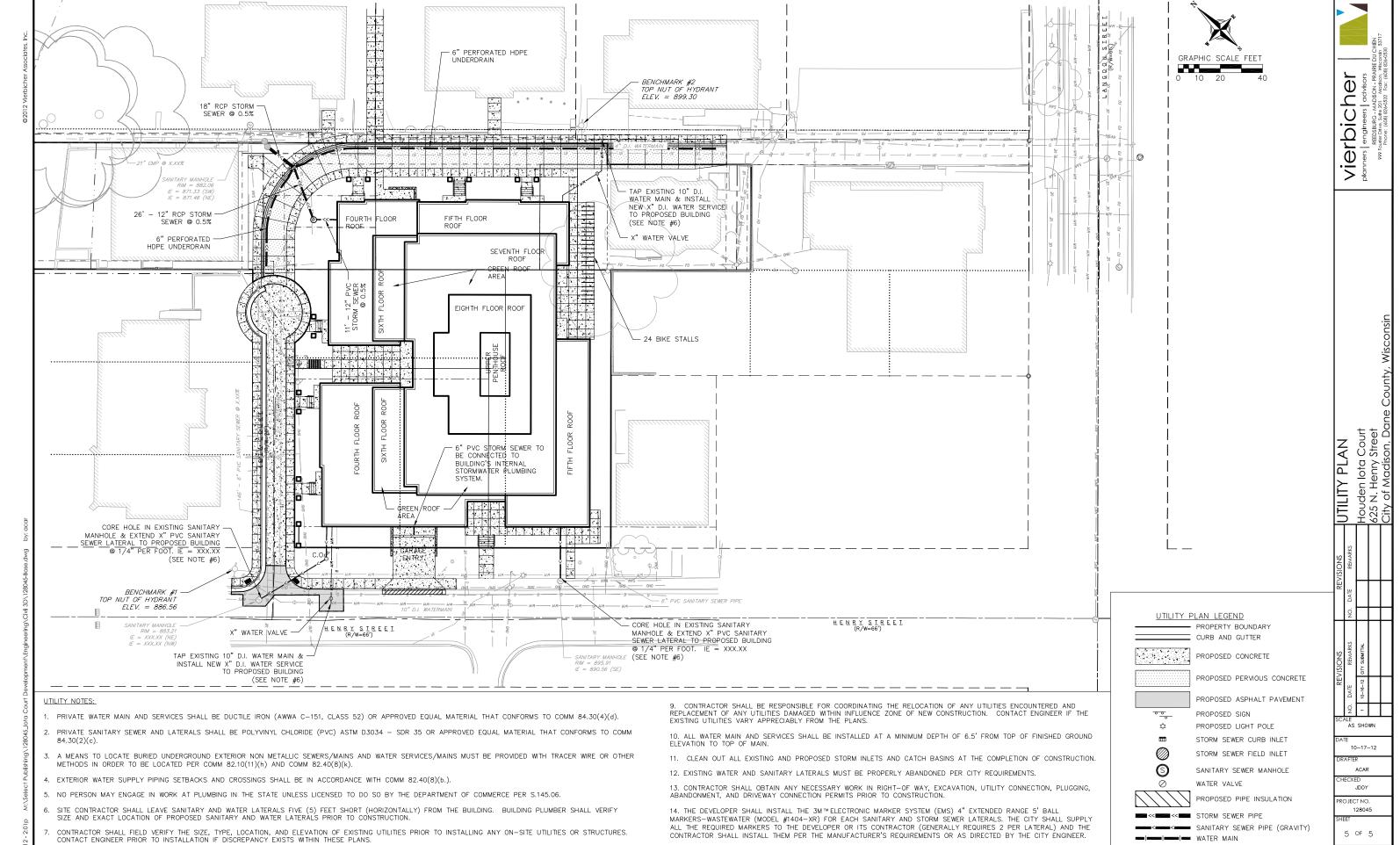
This document contains confidential or proprietary information of Knothe & Bruce Architects. Neither the document nor the information herein is to be reproduced, distributed, used, or disclosed, either in whole or in part, except as specifically authorized by Knothe & Bruce Architects. Knothe & Bruce Architects is a limited liability Company of Wisconsin









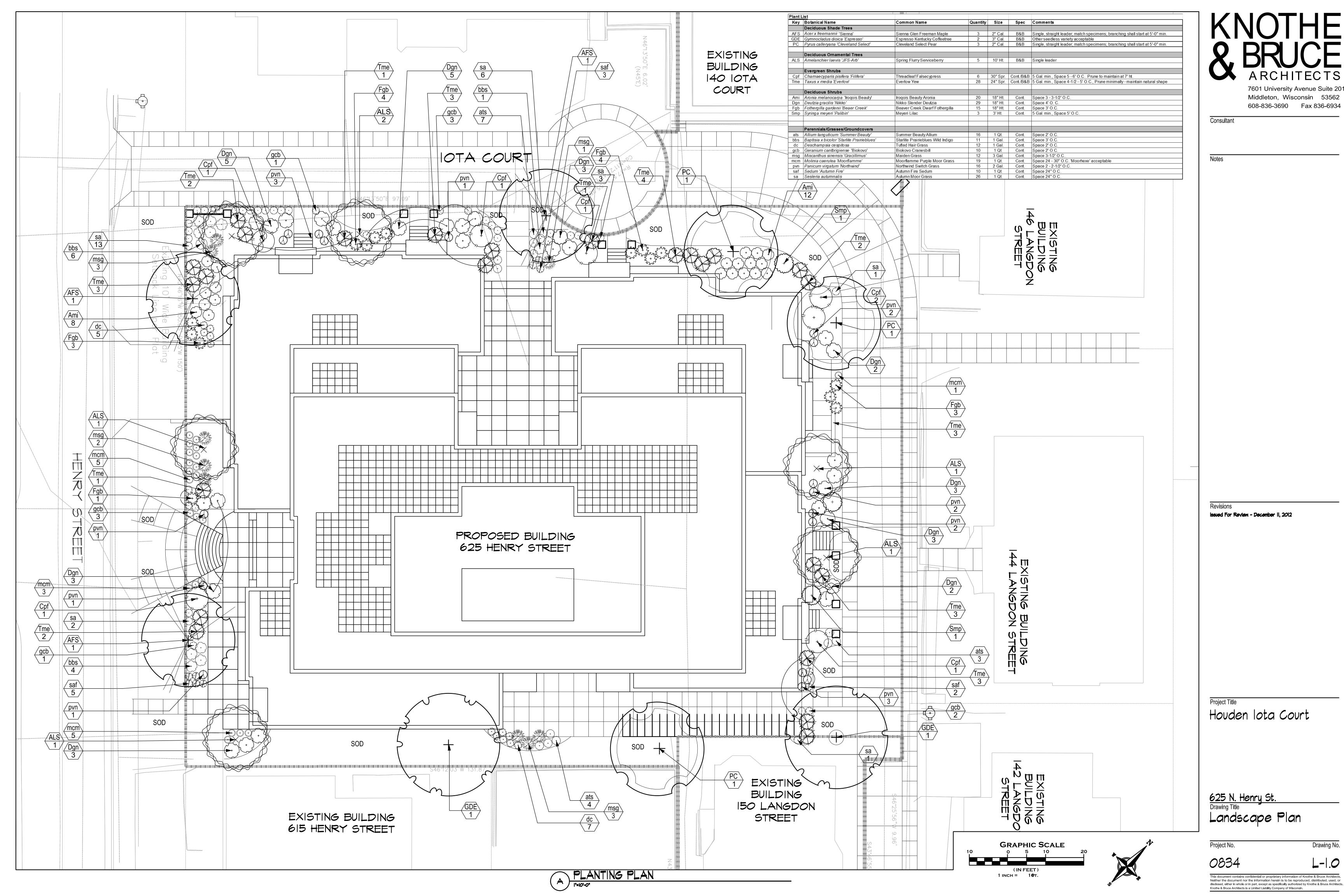


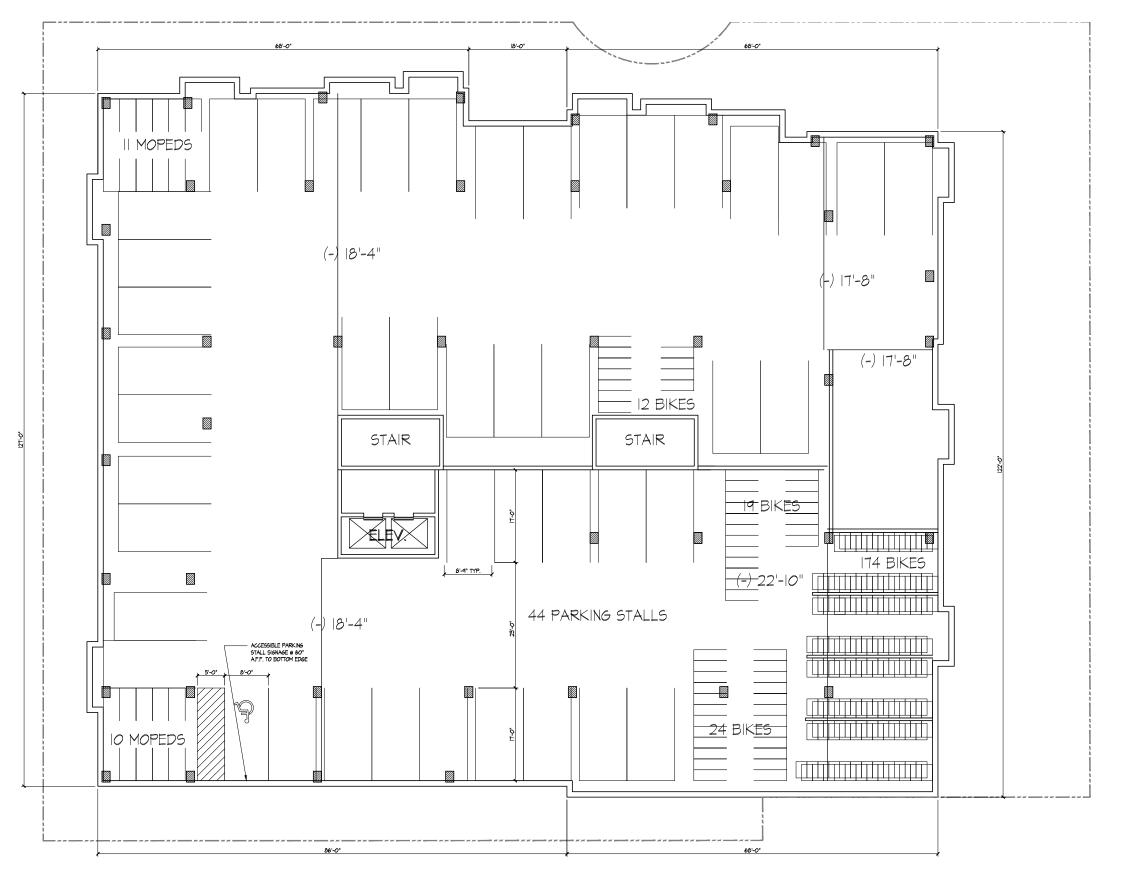
15. CONTRACTOR TO PROVIDE CITY OF MADISON A PUMPING PLAN DESIGNED AND STAMPED BY A PROFESSIONAL ENGINEER OR MASTER PLUMBER TO ACCOMMODATE THE 100 YEAR STORM EVENT.

C2.4

PROPOSED UTILITY SERVICE LINES AS SHOWN ARE APPROXIMATE. COORDINATE THE EXACT LOCATIONS WITH THE PLUMBING DRAWINGS. COORDINATE THE LOCATIONS

WITH THE PLUMBING CONTRACTOR AND/OR OWNER'S CONSTRUCTION REPRESENTATIVE PRIOR TO INSTALLATION OF ANY NEW UTILITIES.









Middleton, Wisconsin 53562 608-836-3690 Fax 836-6934

Consultant

Revisions

Land Use Application - October 17, 2012 Issued Unit Plans To Planning - Nov. 26, 2012

Project Title

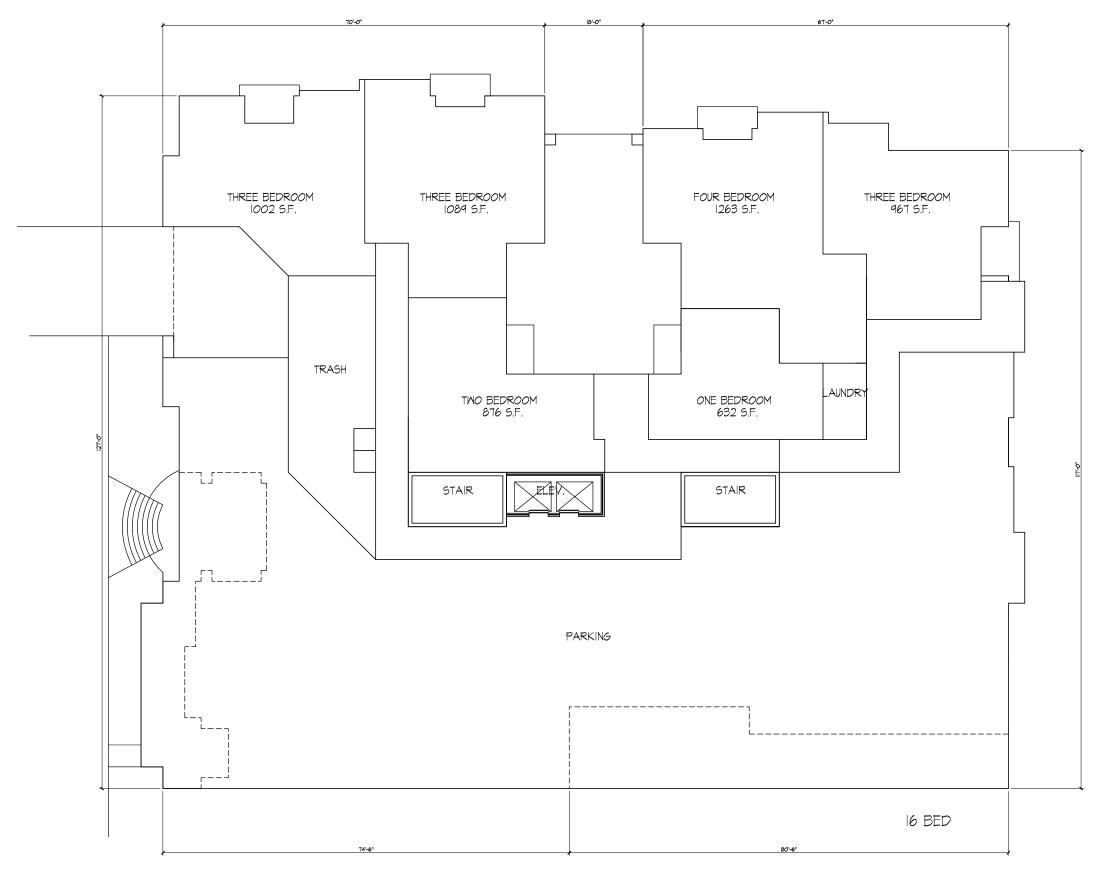
The Waterfront Apartments

625 N. Henry St. Drawing Tide Parking Level | Plan

0804

A-1.P1

Drawing No.







Consultant

Notes

Revisions

Land Use Application - October 17, 2012 Issued Unit Plans To Planning - Nov. 26, 2012

Project Title

The Waterfront Apartments

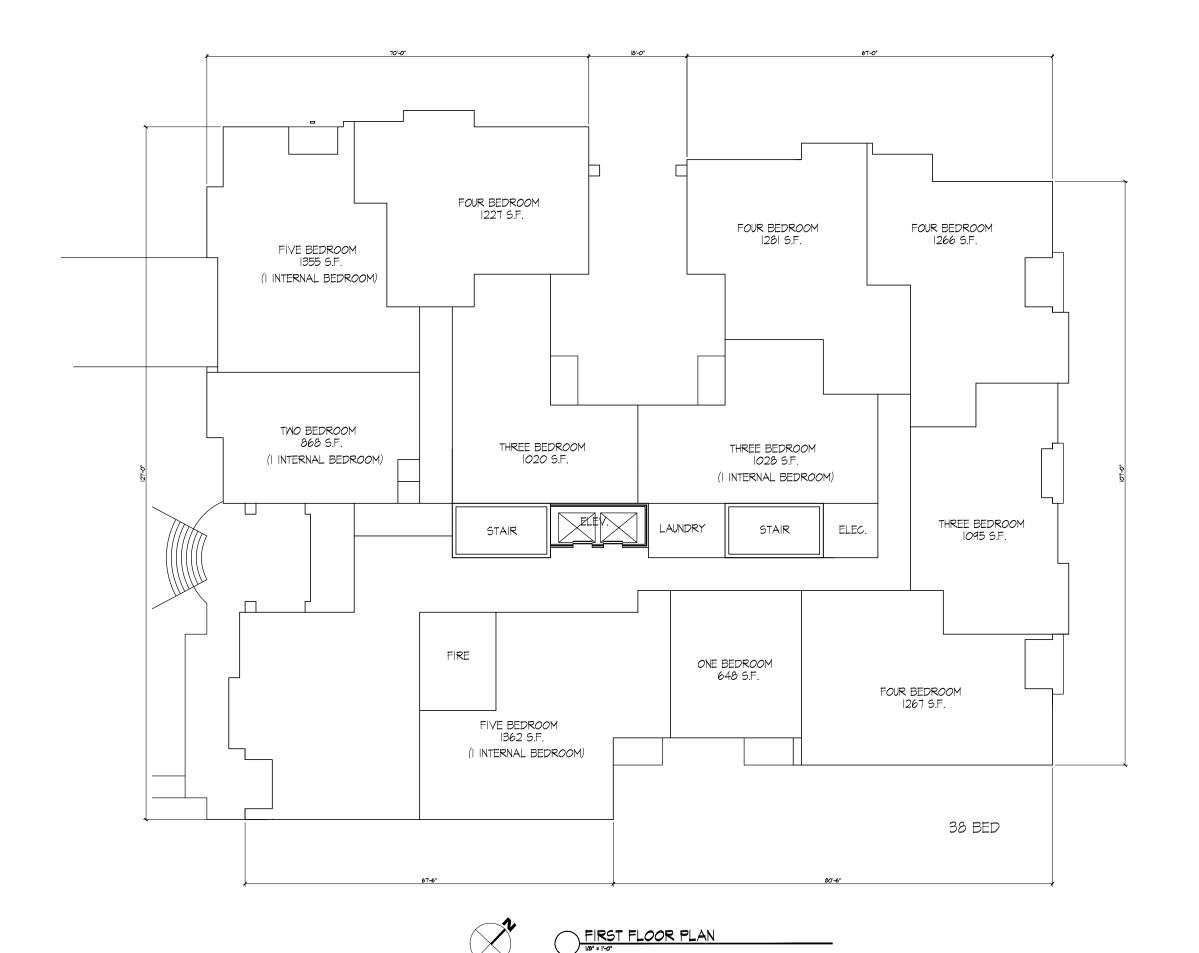
625 N. Henry St.

Ground Floor Plan

Project No.

0804 A-1.0

Drawing No.





Consultant

Notes

Revisions

Land Use Application - October 17, 2012 Issued Unit Plans To Planning - Nov. 26, 2012

Project Title

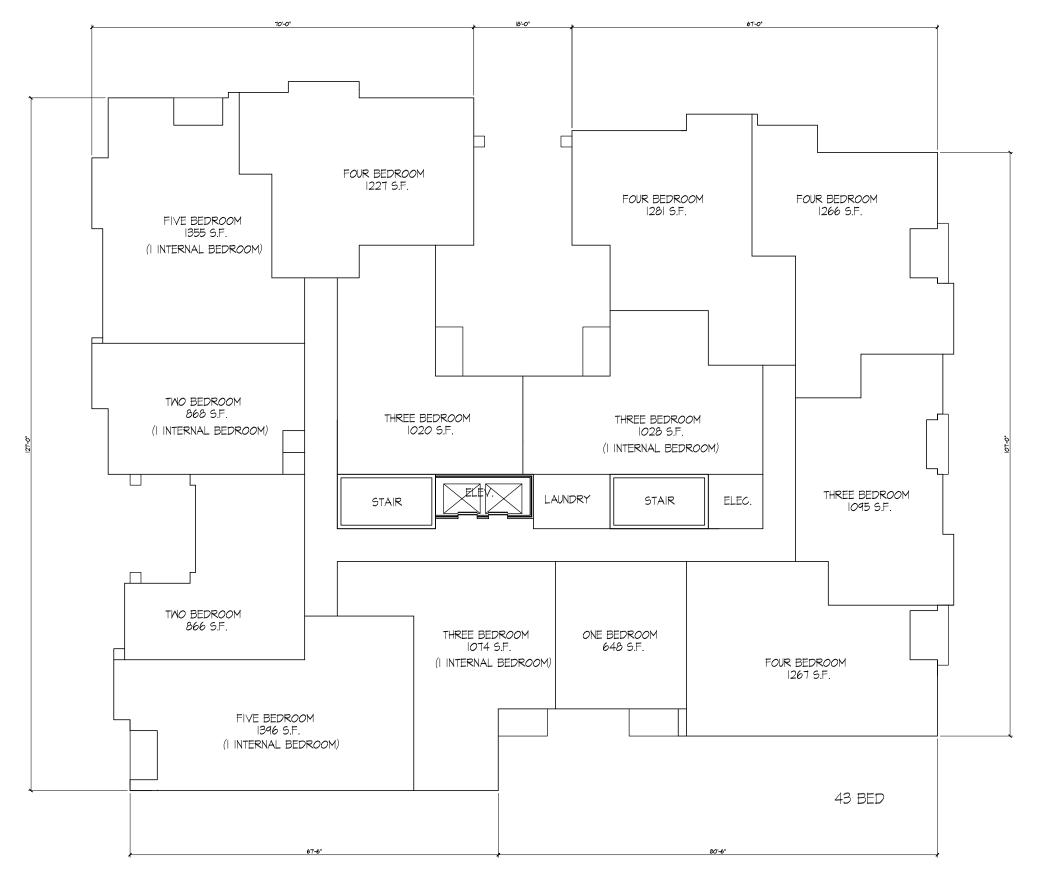
The Waterfront Apartments

625 N. Henry St. Drawing Tide First Floor Plan

Project No. 0804

Drawing No.

A-I.I







Consultant

Notes

Revisions

Land Use Application - October 17, 2012 Issued Unit Plans To Planning - Nov. 26, 2012

Project Title

The Waterfront Apartments

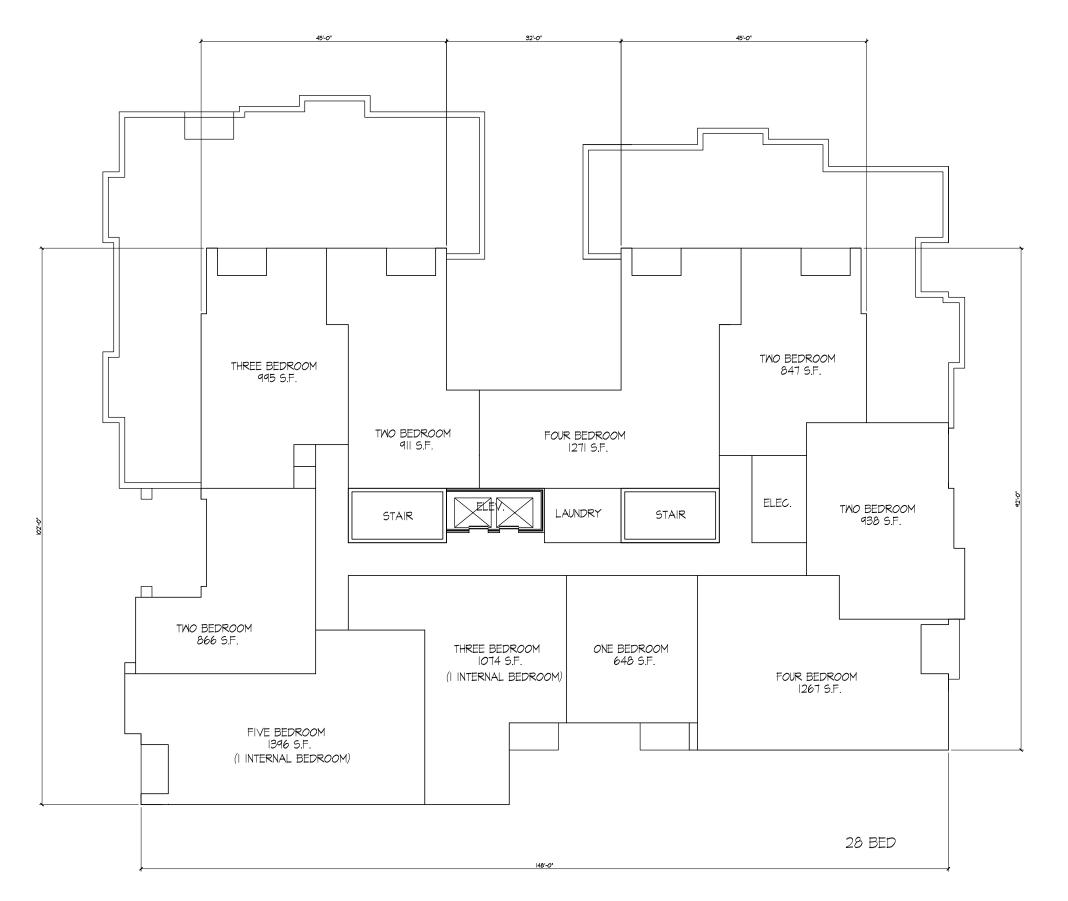
625 N. Henry St. Drawing Title

Second - Fourth Plan

Project No.

Drawing No.
A-1.2

s document contains confidential or proprietary information of Knothe & Bruce Archi idler the document nor the information herein is to be reproduced, distributed, use closed, either in whole or in part, except as specifically authorized by Knothe & Bruce Arch othe & Bruce Architects is a Limited Liabilty Company of Wisconsin.









Consultant

Notes

Revisions

Land Use Application - October 17, 2012 Issued Unit Plans To Planning - Nov. 26, 2012

Project Title

The Waterfront Apartments

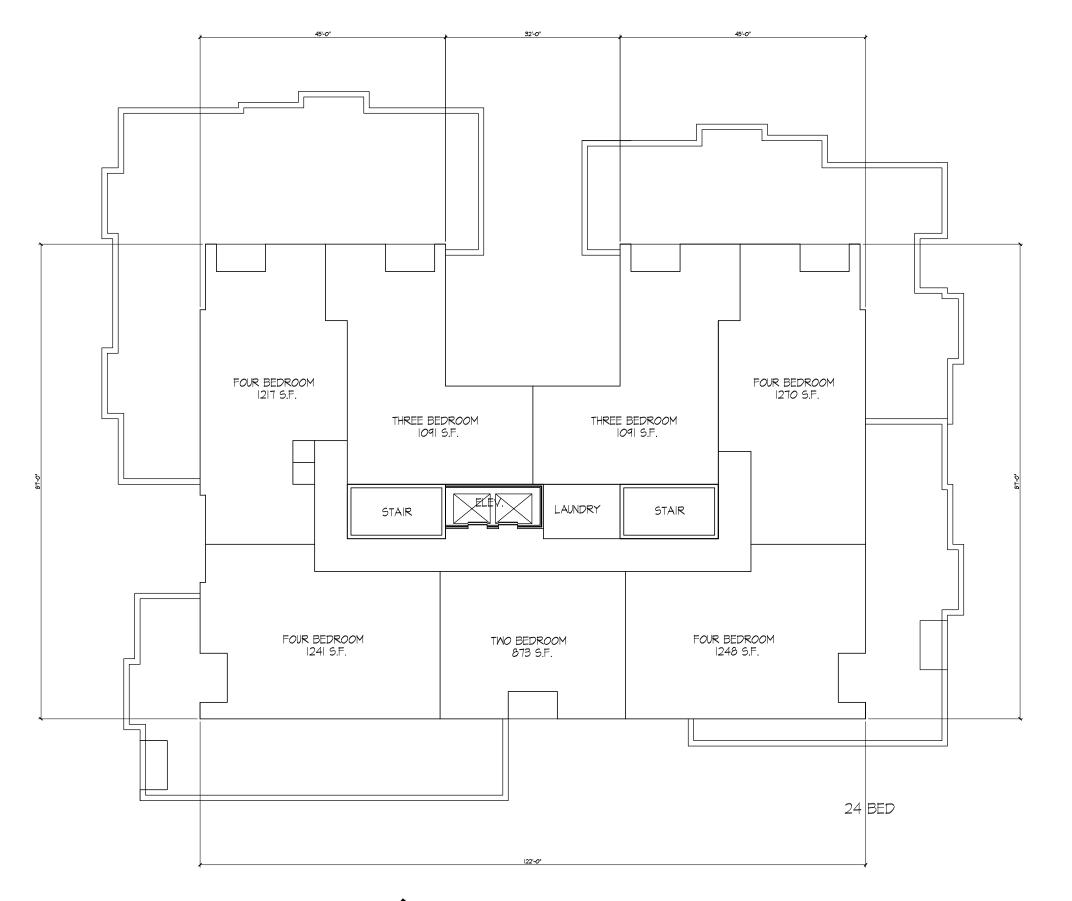
625 N. Henry St. Drawing Title Fifth Floor Plan

Project No.

0804

A-1.3

Drawing No.





Consultant

Notes

Revisions

Land Use Application - October 17, 2012 Issued Unit Plans To Planning - Nov. 26, 2012

Project Title

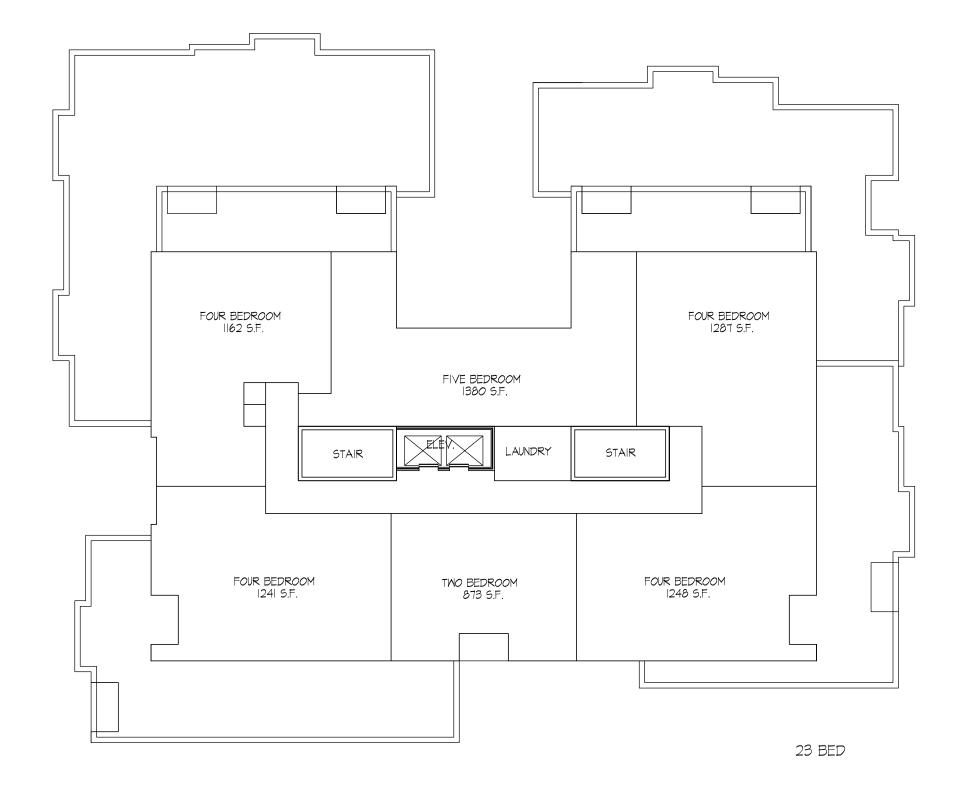
The Waterfront Apartments

625 N. Henry St. Drawing Title Sixth Floor Plan

Project No.

Drawing No. 0804 A-I.4







Consultant

Notes

Revisions

Land Use Application - October 17, 2012 Issued Unit Plans To Planning - Nov. 26, 2012

Project Title

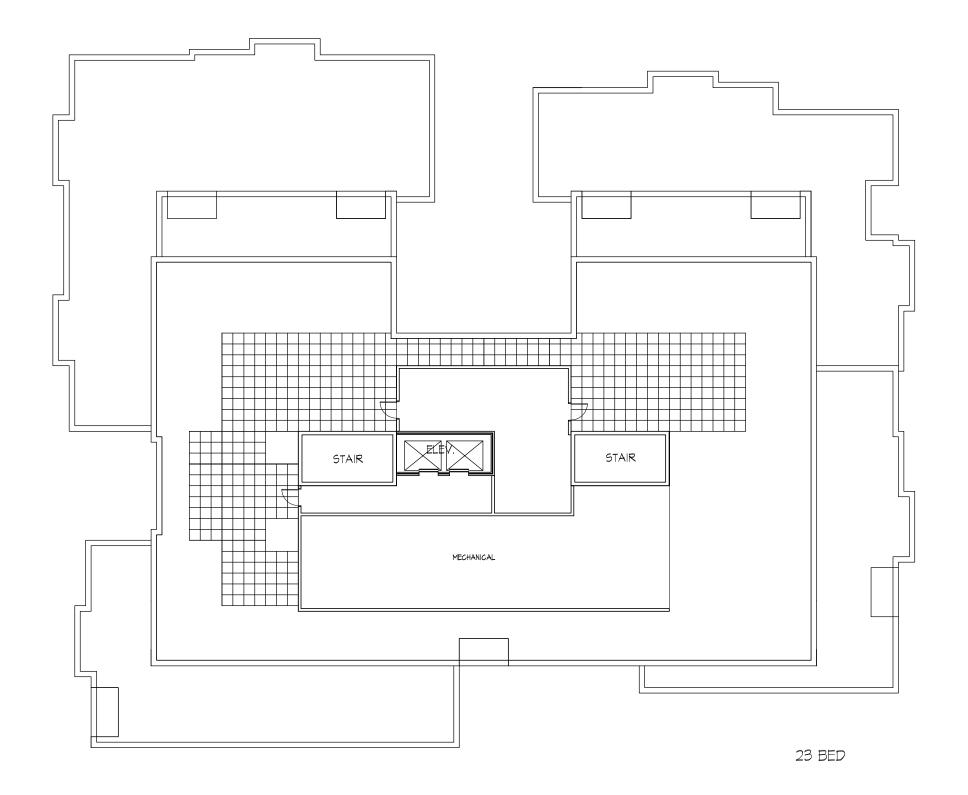
The Waterfront Apartments

625 N. Henry St. Drawing Tide Seventh Floor Plan

Project No. Drawing No.

0804 A-1.5







Consultant

Revisions

Land Use Application - October 17, 2012 Issued Unit Plans To Planning - Nov. 26, 2012

Project Title

The Waterfront Apartments

625 N. Henry St. Drawing Tide Penthouse Floor Plan

Project No.

0804 A-1.6

Drawing No.





Consultant

Notes

Land Use Application - October 17, 2012 UDC Application - December 12, 2012

Project Title

Houden - lota Court

625 N. Henry St. Drawing Title

Elevation along Henry Street

Drawing No.

A-2.1

0804

ELEVATION ALONG HENRY STREET



ELEVATION ALONG IOTA COURT

KNOTHE SBRUCE

7601 University Avenue Suite 201 Middleton, Wisconsin 53562 608-836-3690 Fax 836-6934

Consultant

Notes

Revisions

Land Use Application - October 17, 2012 UDC Application - December 12, 2012

Project Title

Houden - lota Court

625 N. Henry St. Drawing Title

Elevation along lota Court

Project No.

0804

Drawing No.

A-2.2

his document contains confidential or proprietary information of Knothe & Broce Archite leither the document nor the information herein is to be reproduced, distributed, used, lactosed, either in whole or in part, except as specifically authorized by Knothe & Bruce Archite nothe & Bruce Architects is a Unived Liabitey Company of Visconsin.



Consultant

Notes



NORTHEAST ELEVATION

Revisions

Land Use Application - October 17, 2012 UDC Application - December 12, 2012

Project Title

Houden - lota Court

0804

625 N. Henry St. Drawing Title NorthEast Elevation

Project No.

A-2.3

Drawing No.



Middleton, Wisconsin 53562 608-836-3690 Fax 836-6934

Notes

Consultant

Revisions

Land Use Application - October 17, 2012 UDC Application - December 12, 2012

SOUTHEAST ELEVATION

Project Title

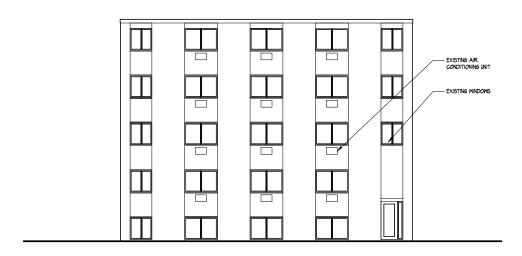
Houden - lota Court

625 N. Henry St. Drawing Tide SouthEast Elevation

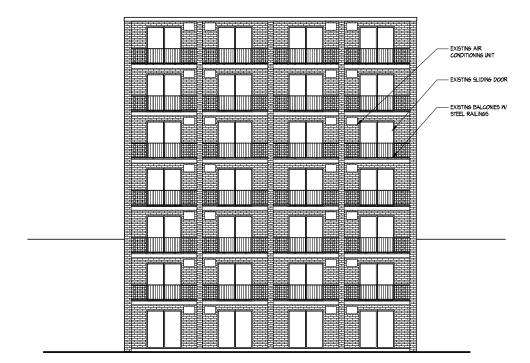
Project No.

Drawing No.

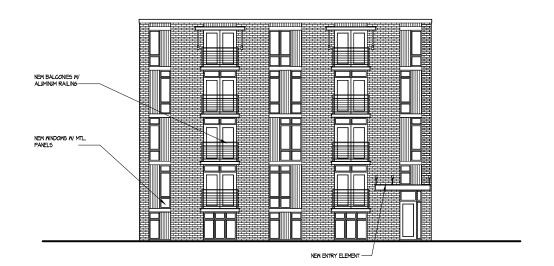
A-2.4 0804



EXISTING SOUTHEAST ELEVATION



EXISTING NORTHWEST ELEVATION



NEW SOUTHEAST ELEVATION

Ĭ		
CHANNEL CTEEL DAY COM		
ADDITION W ALLIMINUM AND CABLE RAILING		
NEW MINDOWANCE		
SYSTEM		

NEW NORTHWEST ELEVATION

7601 University Avenue Suite 201

Middleton, Wisconsin 53562 608-836-3690 Fax 836-6934

Consultant

Notes

Revisions

Land Use Application - October 17, 2012 UDC Application - December 12, 2012

Project Title

Houden - lota Court

625 N. Henry St. Drawing Tide 140 lota Ct Elevations

Project No.

Drawing No.

A-2.6 0804