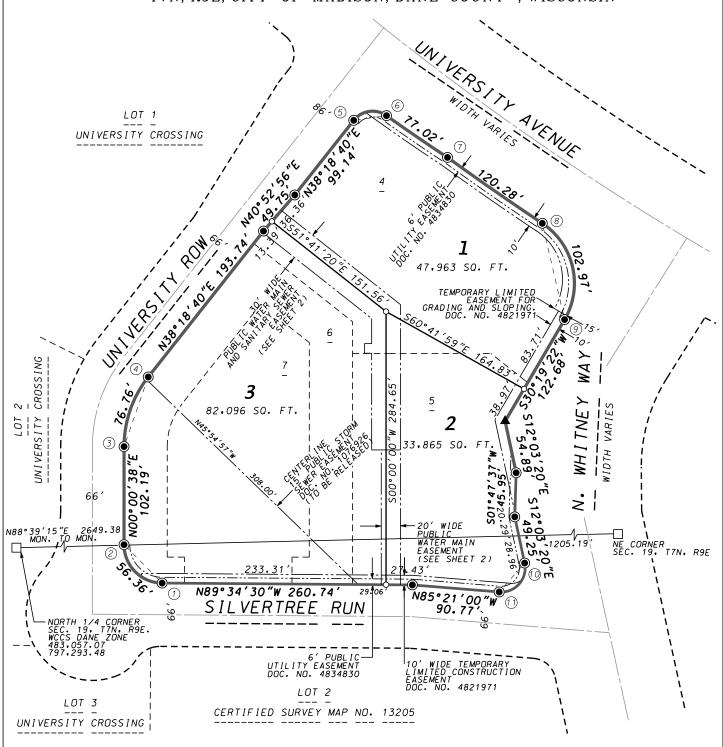
LOTS 4, 5, 6 AND 7, UNIVERSITY CROSSING, LOCATED IN GOVERNMENT LOT 3 OF SECTION 18 AND IN THE NE 1/4 AND NW 1/4 OF THE NE 1/4 OF SECTION 19, T7N, R9E, CITY OF MADISON, DANE COUNY, WISCONSIN

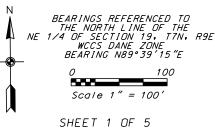


LEGEND

- ☐ Found City of Madison Concrete Monument w/4" Brass cap.
- Found 3/4" Rebar
- ▲ Found Railroad Spike
- O Placed 3/4" X 18" Rebar, weighing 1.50 lbs/ft.



7530 Westward Way, Madison, WI 53717 Phone: 608.833.7530 • Fax: 608.833.1089 YOUR NATURAL RESOURCE FOR LAND DEVELOPMENT



DATE: 02-08-12

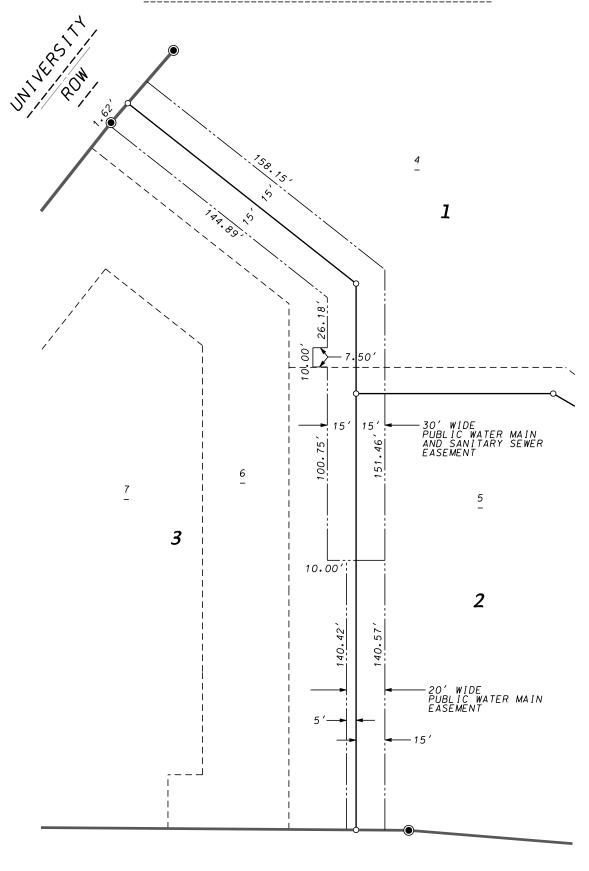
F.N.: 12-07-100

C.S.M. NO. ______

DOC. NO. _____

VOL. ____ SHEET

PUBLIC WATER MAIN AND SANITARY SEWER EASEMENT DETAIL

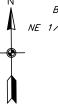


SILVERTREE RUN



7530 Westward Way, Madison, WI 53717 Phone: 608.833.7530 • Fax: 608.833.1089

YOUR NATURAL RESOURCE FOR LAND DEVELOPMENT



Scale 1" = 50

SHEET 2 OF 5

DATE: 02-08-12 F.N.: 12-07-100 C.S.M. NO.

DOC. NO. ___

VOL • _____ SHEET_

CURVE TABLE

CURVE NUMBER	RADIUS (FEET)	CHORD (FEET)	ARC (FEET)	CHORD BE AR I NG	CENTRAL ANGLE	TANGENT BEARING
1-2	40.00	56.36	62.54	N44°46′56″W	089°35′08″	
3-4	117.00	76.76	78.21	N19°09′39″E	038°18′02″	
5-6	25.00	34.47	38.03	N81°53′32″E	087°09′44″	6-S54°31′36″E
6-7	2057.00	77.02	77.03	S55°35′58″E	002°08′44″	7-S56°40′20″E
7-8	2930.00	120.28	120.29	S55°11′56″E	002°21′08″	7-S54°01′22″E 8-S56°22′30″E
8-9	75.00	102.97	113.49	S13°01′34″E	086°41′52″	8-336-22 30 E
9-10	25.00	40.12	46.52	S41°17′50″W	106°42′20″	

NOTES

- 1. All distances shown along curves are chord lengths.
- 2. Notes affecting this CSM shown on the University Crossing Plat
 - A. Lots 4-7 shall be subject to a Private Stormwater Management Easement which shall be recorded subsequent to this plat. (Doc. No. 4836350)
 - B. Any development on Lots 1-7 of this plat shall conform to the recorded Planned Unit Development zoning approved for this property by the Common Council on October 4, 2011 unless an amended PUD is approved by the Plan Commission or Common Council.
 - C. Prior to the final approval of a specific implementation plan for any new construction on Lots 1-3 and 4-7, the developer shall provide any reciprocal cross-access and shared parking easements or agreements required by the Plan Commission or its Secretary or the Common Council to ensure implementation of the approved University Crossing General Development Plan. This requirement shall be disclosed to all future property owners within the development.

SURVEYOR'S CERTIFICATE

I, Brett T. Stoffregan, Registered Land Surveyor, S-2742, hereby certify that this Certified Survey Map is in full compliance with Chapter 236.34 of Wisconsin State Statutes and the Subdivision Regulations of the City of Madison, Dane County, Wisconsin, and under the direction of the Owners listed below, I have surveyed, divided and mapped the land described herein and that the map is a correctly dimensioned representation of all the exterior boundaries of the land surveyed and the subdivision thereof made.

D-+ +	d C	2012
Dated this	day of	,2012.

Brett T. Stoffregan, Registered Land Surveyor S-2742

LEGAL DESCRIPTION

Lots 4, 5, 6 and 7, University Crossing, recorded in Volume 59-100B of Plats on Pages 460-461 as Document Number 4834830, Dane County Registry, located in Government Lot 3 of Section 18 and in the NE 1/4 and NW 1/4 of the NE 1/4 of Section 19, T7N, R9E, in the City of Madison, Dane County, Wisconsin, Containing 163,924 Sq. Ft.

D'ONOFRIO KOTTKE AND ASSOCIATES, INC.
7530 Westward Way, Madison, WI 53717

Phone: 608.833,7530 • Fax: 608.833,1089

YOUR NATURAL RESOURCE FOR LAND DEVELOPMENT

DATE: 02-08-12 F.N.: 12-07-100

C.S.M. NO. __

DOC. NO. _____ SHEET____

OWNER'S CERTIFICATE University Crossing, LLC, a Wisconsin Limited Liability Company duly organized, and existing under and by virtue of the laws of the State of Wisconsin, as owner, does hereby certify that said limited liability company caused the land described on this Certified Survey Map to be surveyed, divided, mapped and dedicated as represented on this Certified Survey Map. University Crossing, LLC, does further certify that this map is required by \$236.34 Wisconsin Statutes to be submitted to the City of Madison for approval. In witness whereof, said University Crossing, LLC, has caused these presents to be signed by its Limited Liability Company Manager listed below at Madison, Wisconsin _. 2012 ____day of Paul G. Lenhart, Manager STATE OF WISCONSIN) COUNTY OF DANE Personally came before me this _____ day of ______, 2012, the above named manager of the above named University Crossing, LLC, to me known to be the person(s) who executed the foregoing instrument and acknowledged the same. My commission expires_ Notary Public, Dane County, Wisconsin MORTGAGEE CERTIFICATE First Business Bank, a corporation duly organized and existing under and by virtue of the laws of the State of Wisconsin, mortgagee of lands contained in this Certified Survey Map, does hereby consent to the above Dwner's Certificate and to the surveying, dividing, mapping and dedication of the lands described in this Certified Survey Map. In witness whereof, said First Business Bank, has caused these presents to be signed by its corporate officer(s) listed below, and its corporate seal hereunto affixed on this_ _day of__ , 2012. State of Wisconsin) County of Dane) Notary Public, Dane County, Wisconsin MADISON PLAN COMMISSION CERTIFICATE Approved for recording per the Sectretary of the City of Madison Plan Commission. _ Date: By:

D'ONOFRIO KOTTKE AND ASSOCIATES, INC.
7530 Westward Way, Madison, WI 53717 Phone: 608.833.7530 • Fax: 608.833.1089

YOUR NATURAL RESOURCE FOR LAND DEVELOPMENT

DATE: 02-08-12
F.N.: 12-07-100
C.S.M. NO._____

DOC. NO._____ SHEET______

"Resolved that approved by Resadopted on this further provides aid map to the	solution Numbersday ed for the acce	of eptance of those son for public (, File I.D. , 2012 e lands dedicate	Number, and that sailed and rights	id Enactment conveyed by
Dated this	day of		, 2012.		
Maribeth Witze	l-Benl, City Cl	lerk, City of M	adison, Dane Co	unty, Wisconsi	<u>'n</u>
	EDS CERTIFICATE				
Received for re	ecording this_ ecorded in Volu as Documer	day of ume nt Number	of Certified	, 2012, at Survey Maps o	oʻcloo on Pages
Vriati Chlabau	ok: Dana Caund	ty Posister of			
Kristi Chlebows	ski. Dane Count	ty Register of L	Deeds		

D'ONOFRIO KOTTKE AND ASSOCIATES, INC.
7530 Westward Way, Madison, WI 53717
Phone: 608.833.7530 • Fax: 608.833.1089

YOUR NATURAL RESOURCE FOR LAND DEVELOPMENT

DATE: 02-08-12
F.N.: 12-07-100
C.S.M. NO.______
DOC. NO._____

VOL._____SHEET__

SHEET 5 OF 5